

# Sherabad Solar PV Project, Uzbekistan Critical Habitat Assessment

**Prepared for Masdar** 

December 2022

Rev01



# TURNSTONE ECOLOGY LIMITED

Project Number	TT3601
Title	Sherabad Solar PV Project
Document Reference	CHA-Rev01
Client	Masdar

Masdar

Issue Date

24 December 2022

Prepared by:

Mark Gash Director

14/12/2022

Checked and Approved for Issue by:

Stephen Wilson Director

14/12/2022

This report has been prepared by Turnstone Ecology Ltd, with all reasonable skill, care and diligence within the terms of the Contract with the client.

We disclaim any responsibility to the client and others in respect of any matters outside the scope of the above.

This report may contain detailed information about protected species and is confidential to the client. We accept no responsibility of whatsoever nature to third parties to whom this report, or any part thereof, is made known. Any such party relies on the report at their own risk.



# Contents

1	Intr	oduct	tion
	1.1	Pur	pose of Report
	1.2	Proj	ject Background
2	Ass	essm	ent Framework and Methodologies7
	2.1	Frai	meworks7
	2.1.	1	International Finance Corporation (IFC) Performance Standard (PS) 67
	2.1. (PR	_	European Bank for Reconstruction and Development (EBRD) Performance Requirement 7
	2.2	Ass	essment Methods
	2.2.	1	General
	2.2.	2	Literature review and stakeholder consultation
	2.2.	3	Determination of Ecologically Appropriate Area of Analysis
	2.2.	4	Assessment against Critical Habitat criteria
	2.2.	5	Assessment against Priority Biodiversity Feature criteria
3	Bas	eline	Ecological Information
	3.1	Sur	vey Timings and Methods
	3.1.	1	General
	3.1.	2	Habitats and Flora
	3.1.	3	Birds
	3.1.	4	Mammals 15
	3.1.	5	Reptiles and Amphibians
	3.2	Res	ults
	3.2.	1	General Site Description16
	3.2.	2	Protected Areas
	3.2.	3	Habitats and Flora
	3.2.	4	Fauna
4	Crit	tical H	Habitat Assessment
	4.1	Intr	oduction
	4.2	Det	ermination of Critical Habitat
	4.2.	1	General
	4.2.	2	Southern Even-fingered Gecko (Alsophylax laevis)
	4.2.	3	Tajikistan (Sogdian) Toadhead Agama (Phrynocephalus sogdianus)



CRITICAL H	HABITAT ASSESSMENT-REV01
4.3	Priority Biodiversity Features

	4.3	Prio	rity Biodiversity Features	44
	4.3	3.1	Criterion 1 Threatened habitat	44
	4.3	3.2	Criterion 2 Vulnerable species	45
	4.3	3.3	Criterion 3 Significant feature as identified by stakeholders or governments	45
	4.3 of		Criterion 4 Ecological structure and functions that are vital to maintaining the viabili y biodiversity features	•
5	M	itigatio	n and future management	46
	5.1	Gen	eral	46
	5.2	Miti	gation, Monitoring and Evaluation Program	46
6	Su	ımmary	/	48



# 1 INTRODUCTION

# 1.1 Purpose of Report

This report details the Critical Habitat Assessment (CHA) for the Sherabad Solar PV Project, which has been completed in line with IFC Performance Standard 6 (PS 6) and EBRD Performance Requirement 6 (PR 6) and the corresponding Guidance Notes (GN) as well as the ADB Safeguarding Policy Statement to identify if sections of the Project area are considered as Critical Habitat.

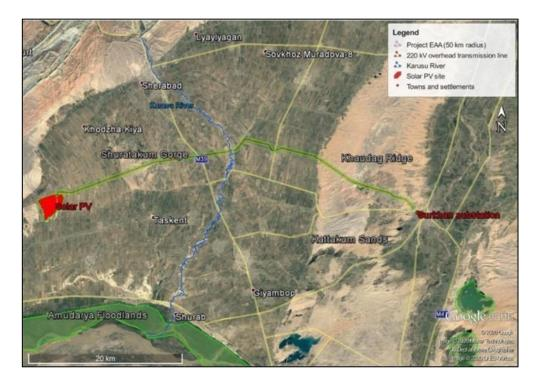
This CHA aims to:

- identify Critical Habitat qualifying species or habitats, Priority Biodiversity Features and Natural Habitat associated with the Project.
- Highlight future actions for the Project where applicable, including identification and filling of data gaps and the need for additional field surveys as well as outline details to be included in a Biodiversity Management Plan (BMP).

# 1.2 Project Background

The Sherabad Project Site consists of a Solar PV Site and Overhead Line (OHL) and is located in the Sherabad district of Surkhandarya Province. The new Overhead Line will run across Sherabad, Kizirik and Jarkurgan districts of Surkhandarya province, while the existing Surkhan substation is located in the Jarkurgan district. The Solar PV Site boundary and route of the associated Overhead Line is shown in *Figure 1*.

*Figure 1. Layout of the Project Site comprising the proposed Solar PV Site with a 50 m buffer and Overhead Line with 200 m buffer (green lines)* 





Sherabad Solar PV Project is designed for a total 456.7 MWac installed power capacity and the Solar PV Site covers an area of approximately 631 ha.

Evacuation of the energy produced shall be made to the existing Surkhan substation located 51km from the Project generation substation.

This report has been carried out on a location where there are large gaps in available data due to the rarity of species and lack of historic local, regional, and national survey data. In certain specific cases the report ensures that a precautionary approach is taken when dealing with these species. In particular where wider population levels are unknown a precautionary assumption of low population levels is used and where species are not recorded within the survey area, but habitat is present that is suitable the species is considered to have potential to use the site over the lifetime of the project and is screened in.



# 2 ASSESSMENT FRAMEWORK AND METHODOLOGIES

# 2.1 Frameworks

#### 2.1.1 International Finance Corporation (IFC) Performance Standard (PS) 6

In accordance with IFC PS 6, habitats are divided into modified habitats, natural habitats, and critical habitats. Critical Habitats (CH) are a subset of either modified or natural habitats supporting high biodiversity value, including:

- Habitat of significant importance to critically endangered and/or endangered species (International Union for Conservation of Nature and Natural Resources (IUCN) Red List)
- Habitat of significant importance to endemic and/or restricted-range species
- Habitat supporting globally significant concentrations of migratory species and/or congregatory species
- Highly threatened and/or unique ecosystems
- Areas associated with key evolutionary processes

Since habitat destruction is recognised as a major threat to the maintenance of biodiversity and to assess likely significance of impacts, IFC PS 6 requires the following depending on habitat status:

**Modified Habitat:** exercise care to minimise any conversion or degradation of such habitat, depending on scale of project, identify opportunities to enhance habitat and protect and conserve biodiversity as part of operations.

**Natural Habitat:** developer will not significantly convert or degrade such habitat unless no financial/technical feasible alternatives exist, or overall benefits outweigh cost (including those to biodiversity), and conversion or degradation is suitably mitigated. Mitigation must achieve no net loss of biodiversity where feasible; offset losses through creation of ecologically comparable area that is managed for biodiversity, compensation of direct users of biodiversity.

**Critical Habitat:** in areas of CH, the Developer will not implement project activities unless there are no measurable adverse impacts on the ability of the critical habitat to support established populations of species described or on the functions of the critical habitat; no reduction in population of a recognised critically endangered or endangered species and lesser impacts mitigated as per natural habitats.

# 2.1.2 European Bank for Reconstruction and Development (EBRD) Performance Requirement (PR) 6

The EBRD PR 6 sets objectives to protect and conserve biodiversity using a precautionary approach, utilise the mitigation hierarchy to achieve no net loss/net gains where appropriate, maintain ecosystem services, and promote good practice in the management and use of natural resources.



In addition to the Critical Habitat noted above, the PR 6 also builds on the requirements to preserve important areas of natural habitats, defining these as "Priority Biodiversity Features" (PBF), with a criterion-based qualitative approach also used to determine their significance.

# 2.2 Assessment Methods

## 2.2.1 General

The CHA comprises several steps in order to ensure the process is robust:

- Initial Screening which involves making stakeholder consultation and/or an initial literature review *e.g.* Important Bird Areas in Uzbekistan; Red Data Book of Plants and Animals; IUCN Red List of Threatened Species and; World Database of Key Biodiversity Areas.
- Establishment of baseline which includes field data collection and verification of available information *e.g.* Habitat Survey; Bird Survey; Bat Survey; Invertebrate Survey; Reptile Survey.
- Critical habitat determination:
  - a) Determination of Ecologically Appropriate Area of Analysis.
  - b) Assessment against Critical Habitat criteria.

## 2.2.2 Literature review and stakeholder consultation

A literature review was performed in order to understand the baseline conditions of the Project as well as informing the CHA. Primary sources of Project-related information included reports / articles / books related to the site and on-line resources including but not limited to:

- Field data collection and verification of available information *e.g.* Habitat, flora and fauna surveys
- Red Data Book of Uzbekistan
- IUCN Red List of Threatened Species
- BirdLife International Important Bird and Biodiversity Areas (IBAs)
- World Database of Key Biodiversity Areas

Consultation with stakeholders has taken place and is ongoing. Where relevant, the outcomes of these discussions will be updated accordingly. Stakeholders consulted has included:

• Samarkand Regional Ecology Department (included the respective Heads from the Regional Department of Ecology, Biodiversity Division, Expertise Division and Air Protection Division) [26th November 2021].

#### 2.2.3 Determination of Ecologically Appropriate Area of Analysis

IFC PS 6 requires identification of Ecologically Appropriate Area of Analysis (EAAA) to determine the presence of critical habitat for each species with regular occurrence in the Project's area of influence, or ecosystem, covered by Criteria 1-4. The boundaries of an EAAA are determined by taking into account the distribution of species or ecosystems (within and sometimes extending beyond the project's area of influence) and the ecological patterns, processes, features, and functions that are necessary for

maintaining them. This approach ensures that all important biodiversity within the project footprint and linked surrounding habitats are taken into consideration.

Criteria used to define CH under EBRD PR 6 are closely aligned to the IFC guidance and these require that the study area be defined by comparable parameters to the above. In essence any CH assessment must encompass all direct and indirect impacts within a broad landscape unit which is large enough to include features and functions relevant to the species being considered.

# 2.2.4 Assessment against Critical Habitat criteria

## Criteria

The CH determination refers to the evaluation of the area in question with respect to each of the five CH criteria defined in IFC PS 6 GN and the six defined in EBRD PR 6 GN. Each criterion is described in detail in paragraphs GN70–GN83 of IFC PS 6 GN and Section 3.7 of EBRD PR 6 GN as summarised in Tables 1 and 2 below. Definitions and quantitative thresholds for each criterion of the assessment in both guidance notes follow those set out in the IFC guidance as this is considered the most appropriate source by both IFC and EBRD at the time of writing:

# Table 1 – Critical Habitat Criteria as defined by IFC PS 6

Critical Habitat Criteria as defined by IFC PS 6	PS 6 Criterion Number
Critically Endangered (CR) and/or Endangered (EN) species	1
Endemic or restricted-range species	2
Migratory or congregatory species	3
Highly threatened and/or unique ecosystems	4
Key evolutionary processes	5

Table 2 – Critical Habitat Criteria as defined by EBRD PR 6

Critical Habitat Criteria as defined by EBRD PR 6	PR 6 Criterion Number
Highly threatened and/or unique ecosystems	i
Habitats of significant importance to endangered or Critically Endangered species	ii
Habitats of significant importance to endemic or range restricted species	iii
Habitats supporting globally significant concentrations of migratory or congregatory species	iv
Areas associated with key evolutionary processes	V
Ecological functions that are vital in maintaining the viability of biodiversity features described (as critical habitat features)	vi

## PS 6 Criterion 1 and PR 6 Criterion ii: Critically Endangered (CR) and/or Endangered (EN) Species

Species or areas supporting species threatened with global extinction and listed as Critically Endangered (CR) and Endangered (EN) on the IUCN Red List or local equivalent trigger CH under these criteria. The principal thresholds for triggering CH are:

- a) the EAAA contains "globally important concentrations" of an IUCN CR or EN species, defined as at least 0.5% of the global population AND over 5 reproductive units.
- b) areas that support globally important concentrations of an IUCN Red-listed Vulnerable (VU) species, the loss of which would result in the change of the IUCN Red List status to EN or CR and meet the thresholds in (a).
- c) is as appropriate, areas containing important concentrations of a nationally or regionally listed EN or CR species.

# *PS* 6 Criterion 2 and *PR* 6 Criterion iii: Endemic and/or Restricted-Range Species and Supporting Habitats

IFC GN6 - Paragraph 74 (2019) defines "endemic" as synonymous with "restricted range" species, and for terrestrial vertebrate and plant species, this criterion refers to species with a global range size of  $\leq$  50,000 km<sup>2</sup>. In order to trigger CH under these criteria, the EAAA must contain  $\geq$ 10% of the global population of such a species AND at least 10 reproductive units.

# PS 6 Criterion 3 and PR 6 Criterion iv: Migratory or Congregatory Species and Supporting Habitats

Migratory species are defined as any species of which a significant proportion of its members cyclically and predictably move from one geographical area to another (including within the same ecosystem). Congregatory species are defined as species whose individuals gather in large groups on a cyclical or otherwise regular and/or predictable basis. Examples of Congregatory species are:

- Species that form colonies.
- Species that form colonies for breeding purposes and/or where large numbers of individuals of a species gather at the same time for non-breeding purposes (for example, foraging and roosting).
- Species that utilize a bottleneck site where significant numbers of individuals of a species occur in a concentrated period of time (for example, for migration).
- Species with large but clumped distributions where a large number of individuals may be concentrated in a single or a few sites while the rest of the species is largely dispersed (for example, wildebeest or Argali distributions).
- Source populations where certain sites hold populations of species that make an inordinate contribution to recruitment of the species elsewhere (especially important for marine species) (IFC PS 6 GN76-77).

Thresholds for these criteria as per IFC PS 6 GN78 are the following:

a) areas known to sustain, on a cyclical or otherwise regular basis,  $\geq 1$  percent of the global population of a migratory or congregatory species at any point of the species' lifecycle.



b) areas that predictably support  $\geq 10$  percent of the global population of a species during periods of environmental stress.

#### PS 6 Criterion 4 and PR 6 Criterion i: Highly Threatened or Unique Ecosystems

As per IFC PS 6 GN79, it is necessary to use the Red List of Ecosystems where formal IUCN assessments have been performed. Where formal IUCN assessments have not been performed, assessments may be made using systematic methods at the national/regional level, carried out by governmental bodies, recognized academic institutions and/or other relevant qualified organizations (including internationally recognized NGOs).

Thresholds for these criteria as per IFC PS 6 GN80 are the following:

- a) areas representing ≥5 percent of the global extent of an ecosystem type meeting the criteria for IUCN status of CR or EN.
- b) other areas, not yet assessed by IUCN, but determined to be of high priority for conservation by regional or national systematic conservation planning.

#### PS 6 Criterion 5 and PR 6 Criterion v: Key Evolutionary Processes

According to the GN81 of IFC PS 6, the structural attributes of a region, such as its topography, geology, soil, temperature, and vegetation, and combinations of these variables, can influence the evolutionary processes that give rise to regional configurations of species and ecological properties. In some cases, spatial features that are unique or idiosyncratic of the landscape have been associated with genetically unique populations or subpopulations of plant and animal species. Physical or spatial features have been described as surrogates or spatial catalysts for evolutionary and ecological processes, and such features are often associated with species diversification. By conserving species diversity within a landscape, the processes that drive speciation, as well as the genetic diversity within species, ensures the evolutionary flexibility in a system, which is especially important in a rapidly changing climate.

It should be noted that the IFC PS 6 GN provides qualitative guidance for assessing the projects against these criteria rather than quantitative thresholds, unlike PS 6 Criteria 1-4.

*EBRD PR 6 Criterion vi: Ecological Functions that are Vital to Maintaining the Viability of the Biodiversity Features Described.* 

EBRD PR 6 describes this as "ecological functions without which critical biodiversity features could not persist." Examples of these are given as riparian zones and rivers, dispersal or migration corridors, hydrological regimes, seasonal refuges or food sources, keystone or habitat-forming species.

As with PR 6 Criterion v this item holds a qualitative threshold rather than a quantitative one, and as such the likelihood of triggering CH should be informed by survey data and the use of relevant expert opinions.

#### 2.2.5 Assessment against Priority Biodiversity Feature criteria

Four criteria relating to the determination of PBF are presented within EBRD PR 6. As noted above there are no quantitative thresholds stated within the guidance for the determination of PBF and as such



background data, field data and expert opinion is used to complete a qualitative assessment. *Table 3* shows the criteria for defining PBFs with examples of each feature taken from the EBRD PR 6 guidance note.

Table 3 – Priority Riodiversi	tv Feature (PRF) Crit	eria as Defined by EBRD PR 6
I dole 5 I Honly Diodiversi	y I calli c (I DI ) ci ll	That as Defined by LDRD I R 0

Feature	PR 6 PBF Criterion Number
Threatened Habitats	1
Vulnerable Species	2
Significant biodiversity features identified by stakeholders or governments (e.g. IBAs or KBAs)	3
Ecological structure and functions that are vital to maintaining the viability of priority biodiversity features	4

Examples of threatened habitats are given as: Habitats considered under pressure by national, regional or international assessments. They include natural and priority habitats identified under Annex I of the EU Habitats Directive.

Examples of Vulnerable species are given as: Species listed by the IUCN or any other national/regional lists (e.g., national Red Lists or Red Data Books) as Vulnerable or equivalent (N.B. in Uzbekistan the Vulnerable tier is split into Vulnerable: Rare and Vulnerable: Declining). These include animal and plant species of community interest identified under the EU Habitats Directive (Annex II).

Examples of Significant biodiversity features are given as: Key Biodiversity Areas and Important Bird and Biodiversity Areas

Examples of Ecological structure and functions needed to maintain the viability of priority biodiversity features are given as: Locations essential for priority biodiversity features, riparian zones and rivers, dispersal or migration corridors, hydrological regimes, seasonal refuges or food sources, keystone or habitat-forming species.



# 3 BASELINE ECOLOGICAL INFORMATION

# 3.1 Survey Timings and Methods

## 3.1.1 General

Ecological field visits were originally undertaken between 3rd-13th March 2020 to support the Critical Habitat and Impact Assessment report prepared by Suntrace for the Asia Development Bank (ADB). The following ecological survey reports were produced:

- Ten, A. et al. (2020). Ecological Survey/Season Bird Survey Report: prepared by Ten, A., Abduraupov, T., Beshko, N. and Soldatov, V.. Sherabad Solar IPP Project in Uzbekistan, Surkhandra Region - Annex 3 of the Critical Habitat and Assessment Report (Suntrace, 2020);
- Beshko, N. Yu. (2020). Evaluation of the Current State of the Flora and Vegetation in the Sherabad Solar IPP Project Territory Annex 4 of the Critical Habitat Assessment Report (Suntrace, 2020); and
- Abduraupov, T.V. (2020). Evaluation of the Current State of Reptiles in the Sherabad Solar IPP Project Territory Annex 5 of the Critical Habitat and Assessment Report (Suntrace, 2020).

Further ecological baseline surveys (habitat identification, floral survey, terrestrial fauna, and avifauna survey) within the Project site were completed by AECOM ecologists and local biodiversity specialists during a field survey visit on 29th & 30th November and 1st and 2nd December 2021 (referred to as the 'Winter 2021 Baseline Survey' herein). A second ecological baseline (habitat identification, floral survey, terrestrial fauna (including reptiles) and avifauna survey visit was undertaken within the Project site between April 1st-5th 2022 by local biodiversity specialists (referred to as the 'Spring 2022 Baseline Survey' herein). These surveys included:

- Walkover transect surveys for birds, reptiles, mammals, habitat categorization and rare and endemic species of plants within the Solar PV site. The area was traversed in a regular pattern in order to reduce the chances of missing any important biotic features.
- Drive-over and point count surveys for the aforementioned ecological features along the Overhead Line
- Walked transects at the Karasu River ravine for birds, reptiles, mammals, habitat categorization and rare and endemic species of plants for the Overhead Line route at the river crossing.
- Walked transects at the Khaudag Ridge Overhead Line crossing for birds, reptiles, mammals, habitats and rare and endemic species of plants for the Overhead Line route.

The Project Area of Influence (AOI) detailed within the Critical Habitat and Impact Assessment report is defined as a 50m buffer surrounding the Solar PV Site and new substation, with a 200m buffer around the Overhead Line route centre line.

Baseline ecological data was gathered by Aecom within a 50km radius from the Project Site; only faunal and habitat data considered to be of potential relevance to the aforementioned AOI has been included within this document.

# 3.1.2 Habitats and Flora

Habitat and floral surveys were undertaken by Beshko (2020) between the: 6th-9th March 2020. The results of the surveys were ground-truthed by local botanical specialists during the AECOM baseline surveys which were undertaken in 1st-5th April 2022, which therefore coincided with the spring growth season.

The aims of the Spring 2022 Baseline Survey, which was undertaken by local botanical specialists, are as follows:

- Determine the habitat type and plant species present at and around the proposed Project site and highlight any IUCN threatened species and/or species listed in the Red Data Book of Uzbekistan. The vegetation was sampled by the local botanical specialists along a transect route using 10mx10m quadrats, using the Drude method for assigning vegetation cover and describing the vegetation type formations.
- Identify any exotic (non-native) or potentially invasive flora species.
- Identify the potential direct or indirect impacts, whether they are beneficial, adverse or neutral, on the current vegetation communities or protected species as a result of the construction and operation of the proposed Project.
- Identify feasible mitigation strategies as counter measures for the potential impacts.

Plant species were identified, and distributions were checked using relevant literature. The conservation status of each of the plant species documented was researched using the IUCN databases. This was cross checked against the Uzbekistan Red List to determine the presence of species of conservation importance. The ground-truthing survey was undertaken in April 2022 and therefore within the optimal survey season (April-September) for undertaking habitat surveys.

The results of the April 2022 Baseline Survey were appraised by an experienced botanist/ habitat surveyor from the AECOM team involved with the Winter 2021 Baseline Survey visit.

# 3.1.3 Birds

Ornithological surveys were undertaken for ADB by Ten et al. (2020) between 6th-13th March 2020 and reported in the Critical Habitat and Impact Assessment report (Suntrace, 2020).

AECOM completed surveys during winter 2021 (November / December) and the 2022 spring migration period (2<sup>nd</sup> to 4<sup>th</sup> April) with early breeding activity recorded during the April surveys. AECOM also completed Asian Houbara surveys between 6<sup>th</sup> and 9<sup>th</sup> April 2022.

The aims of the Winter 2021 Baseline Survey and Spring 2022 Baseline Survey for birds were to:

• Carry out field work to identify the micro-habitats within the proposed Project's footprint and identify the avifauna that may reside or frequent the area.



- Provide the IUCN rating for each of the fauna species determined to be present and protected status in Uzbekistan for each of the avifauna species determined to be present or potentially occurring at the Project site.
- Identify direct or indirect impacts to the local avifauna that could be the result of the construction and operation of the proposed Project.
- Determine relevant mitigation measures.

There are numerous factors that could influence the presence of avian species within the region such as season, weather conditions, and food availability. In order to account for this the bird distributions were researched to formulate an index similar to that used for terrestrial fauna species. In addition, the breeding and migratory habits were researched using Bird Life International databases to derive the species' lists. Birds that could potentially frequent the proposed Project site have been classified according to their migratory, breeding and resident statuses. This scale uses the following terms:

- Resident: These birds reside and breed within the local areas on a more or less permanent basis though may move within their distribution zone
- Non-breeding migrant: These birds do not breed in this area however may be found in the region during certain periods/ seasons as they either use this area as a temporary or seasonal home range. This includes Eurasian wintering migrants.
- Breeding migrant: These birds frequent the region specifically to breed and raise their young, however following the breeding season will move on to other areas.

## 3.1.4 Mammals

Mammal surveys of the Solar PV Site have been completed during the 2020 Suntrace surveys and the AECOM baseline surveys undertaken in 2021 and 2022. AECOM also completed baseline mammal surveys at the Karasu River Overhead Line crossing point in April 2022.

The aims of the faunal study were to:

- Carry out field survey work to identify the terrestrial fauna that may reside or range within the region of the proposed Project site.
- Where possible, interview local residents regarding faunal species that may have been observed in the Project Site.
- Provide the IUCN Red Data rating and protected status in Uzbekistan for each of the fauna species determined to be present or potentially occurring at the Project site.
- Identify of any direct or indirect impacts, whether they are beneficial, adverse or neutral, on the current terrestrial biodiversity and provide relevant mitigation measures.

Considering that the activity patterns of many terrestrial species are hugely variable (i.e. many are nocturnal), it is possible that certain small species (particularly small mammals, reptiles, and amphibians) could have been overlooked during the daily site surveys.

# 3.1.5 Reptiles and Amphibians

As well as surveys completed in 2020, reptile surveys were undertaken at the Project Site by local herpetologist R. A. Nazarov between 1st-5th April and 22nd-26th April 2022; the findings are reported in Nazarov, R.A. (May 2022). The purpose of the surveys was to confirm presence/absence of reptile species of international and national conservation concern and an estimation of population density within the Project Site, to inform the ecological baseline, impact assessment and mitigation for this assessment.

The surveys were undertaken in April and therefore within the active season for reptiles and therefore easier to detect.

The surveys involved the surveyor walking a 12.4km line transect within the Solar PV Site and the Overhead Line route during the daytime and also on a single occasion during the night-time; observations of tortoises, tortoise burrows and tortoise signs were recorded within distance bands so that population densities could be calculated.

The diurnal species were counted at the routes with a varying width of the survey band. For the width calculation, the perpendicular distance from the transect line to the individual reptile was recorded.

The nocturnal species were counted using headlamps on a band with a fixed width. The census of representatives of the genus *Teratoscincus* were conducted by reddish reflections of the eyes, which were taken into account. Some individuals can be seen from over 100 m; however, a census conducted on a too wide registration band may lead to an underestimation of the population density. Therefore, the registration band was limited from 5 to 15 m in accordance with the relief and vegetation cover at the each location. Reptiles found outside these boundaries were not counted.

For the detection such cryptic species as Smooth Even-fingered Gecko (*Alsophylax laevis*) a method of recording of acoustic signals was used. The males of this species are able to produce the vocal signals for marking his territory and attracting females. Moreover, in some cases the male's respond to the vocal signals of the other males and electronic playback. This method was allowed to determine presence of this species in survey locations and make estimations of population density.

# 3.2 Results

# 3.2.1 General Site Description

The Project Site (the Solar PV Site and the 52km OHL grid connection) is located in the Surkhandarya region of Uzbekistan.

The Solar PV Site is situated in the Karakyr Upland, at the foot of the Kelif-Sherabad Ridge; the landscape is characterised by shallowly sloping sandy and loamy (mixed with stones, salt or gypsum) deposits which are intersected with localised shallow gullies formed by erosion. The Solar PV site is



bordered by a network of canals which separate the Karakyr Upland from irrigated agricultural lands; from the west, the territory is bordered by a shallow gully. A saltwort (Salsola) sub-shrub community has developed on historically cultivated land.

*Plate 1. Western side of the Solar PV site showing widespread historic agriculture (ridge and furrow plough-lines)* 



Plate 2. Irrigation canal on southern boundary



The Overhead Line is routed from the on-site substation at the Solar PV to the existing Surkhan substation in the Jarkurgan district to the east. It follows an existing overhead line across agrolandscapes (cotton, what, alfalfa fields, orchards, vegetable gardens, tree lines, roads and network of drainage canals, households/settlements), Shuratakum Gorge, the Karasu River and the Khaudag Ridge.



The approximate lengths and distances from the PV site for the Overhead Line in terms of the landscape areas are as follows:

- Agro-landscape (0km at the Solar PV site to 9km).
- Shuratakum Gorge (9km to 13.3km).
- Agro-landscape (13.3km to 23.5km at Karusu River).
- Agro-landscape (23.5km to 36.2km).
- Khaudag Ridge (36.2km to 50.5km at Surkhan substation).

Habitat typical of the agro-landscapes along the Overhead Line, around the Shuratakum Gorge / Karasu River and the Khaudag Ridge are shown in the following Plates.

*Plate 3. Transmission line route from the Solar PV Site (agro-landscape)* 





Plate 4. Crossing point over the Shuratakum Gorge and Karasu River



Plate 5. Eastern side of the Khaudag Ridge



#### 3.2.2 Protected Areas

The ecological survey findings identify one legally protected area in the region of analysis, the Surkhanskiy State Nature Reserve (IUCN Management Category Ia). This protected area is separated into two components, namely a small piece along the Amudarya flood-lands bordering Afghanistan 30 km south-east of the proposed solar site and a larger piece on the Kugitang Ridge located 22 km northwest of the solar site bordering Türkmenistan. The Kugitang State Nature Reserve exists in Türkmenistan adjacent to the northern component of the Surkhanskiy State Nature Reserve. These two components of the Surkhanskiy State Nature Reserve are located in fundamentally different habitats and



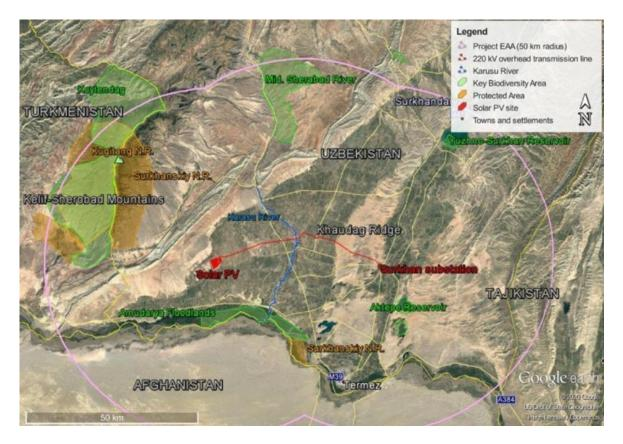
support different species compositions and ecological processes. Limited biodiversity movement or ecological connectivity is expected between these areas.

Overall, five Key Biodiversity Areas (KBAs) occur within 50km of the Project Site as follows:

- The Kugitang and Baysuntay Mountains KBA ->40km from the Project Site at its closest point;
- The Amudarya flood-lands KBA >10km from the Project Site at its closest point;
- The Koyendag KBA occurs within Türkmenistan and overlaps the Kugitang State Nature Reserve;
- Aktepe reservoir >10km from the Project Site at its closest point; and
- Yuzhno Surkhan reservoir ->45km from the Project Site at its closest point.

The project AOI does not intersect any of these protected areas / KBAs. These protected areas are associated with either mountainous terrain or wetlands, and therefore support ecosystems that differ substantially from ecosystems within the study area. These protected areas are therefore not expected to be influenced by the proposed development and are not considered critical habitat features associated with the project.

Figure 2. Location of the proposed Solar PV Site and Transmission Line in southern Uzbekistan relative to Protected Areas, Key Biodiversity Areas Designated Site Search Area, defined by a 50 km radius (pink line) from the Project Site





## The Amudarya Floodlands IBA

The Amudarya Floodlands IBA (near Termez) is sited in the first floodplain terrace of the Amudarya river between Kaptarhona and Sholiker villages (on the border with Afghanistan) and approximately 10km from the nearest part of the Project Site. Approximately 230 bird species have been recorded, including the globally threatened Dalmatian Pelican (*Pelecanus crispus*), Lesser White-fronted Goose (*Anser erythropus*), Ferruginous Duck (*Aythya nyroca*), Greater Spotted Eagle (*Aquila clanga*), Imperial Eagle (*Aquila heliaca*) and Black Grouse (*Tetrax tetrax*). Pygmy Cormorant (*Phalacrocorax pygmaeus*), Black Stork (*Ciconia nigra*), White Stork (*Ciconia ciconia*), White-tailed Eagle (*Haliaeetus albicilla*), Golden Eagle (*Aquila chrysaetos*) and Steppe Eagle (*Aquila nipalensis*) are included in the National Red Data Book. This site is internationally important for wintering and migratory waterbirds. The dominant species are: Greylag Goose (*Anser anser*), Mallard (*Anas platyrhynchos*), Common Crane (*Grus grus*) and Northern Lapwing (*Vanellus vanellus*). Marbled Duck (*Marmaronetta angustirostris*) has also been recorded.

Mammals recorded in the area include Golden Jackal (*Canis aureus*), wild cats (*Felis chaus* and *Felis manul*), Wild Boar (*Sus scrofa*) and the globally endangered Bukhara Deer (*Cervus hanglu bactrianus*). There are House Mice (*Mus domesticus*) and Green Toads (*Bufo viridis*) in the fields. Dice Snake (*Natrix tessellata*) can be seen in the canals. There are catfish, Crucian Carp (*Carassius carassius*), Common Carp (*Cyprinus carpio*) and the introduced Snakehead (*Channidae sp.*). There are also 2 rare species of Shovelnose Sturgeon (*Acipenseridae sp.*). There are reeds and tamarisk bushes on the banks. Wild poplar and clematis are reminders of former tugai forests. There are bushes of Iriantus along the canals and Karelinia in wet places. The majority of the site is covered with cultivated rice and winter wheat fields. Uncultivated fields are overgrown with reed and wormwood.

#### Middle reaches of the Sherabad River IBA

The IBA is situated in the southern part of Uzbekistan in the valley of the Sherobad River and includes the adjacent mountains, 25 km to the north of Sherobad and approximately 25km from the nearest part of the Project Site. There is good habitat for breeding raptors and the IBA is situated on a branch of a migration flyway. Numerous migrating flocks of Common Crane (*Grus grus*) and Demoiselle Crane (*Grus virgo*) have been observed flying north along the Sherobad valley and above the eastern slopes of the Kugitang range. Three species European Roller (*Coracias garrulus*), Lesser Kestrel (*Falco naumanni*) and Saker Falcon (*Falco cherrug*) are included in the IUCN list of threatened species. Five species; See-see Partridge (*Ammoperdix griseogularis*), Eastern Rock Nuthatch (*Sitta tephronota*), Finsch's Wheatear (*Oenanthe finschii*), Plain Leaf Warbler (*Phylloscopus neglectus*) and Grey-necked Bunting (*Emberiza buchanani*) are representatives of the Iranian-Turanian mountians biome. *Ammoperdix griseogularis* can only be found in this region of Uzbekistan.

#### Flyways

A number of important flyways cross Uzbekistan with the Project site lying on the Central Asian Flyway (CAF). Uzbekistan's natural and artificial wetlands are important for migrating and overwintering waterfowl (Lanovenko 2006). More than 50 migratory waterbird species have been recorded on Uzbek



wetlands, including at least nine which are globally threatened: Dalmatian Pelican, Lesser White-fronted Goose, White-headed Duck (*Oxyura leucocephala*), Ferruginous Duck, White-tailed Eagle, Redbreasted Goose (*Branta ruficollis*), Marbled Teal, Pallas's Sea Eagle (*Haliaeetus leucoryphus*) and Pygmy Cormorant. Notable migratory species potentially using the flyway in the vicinity of the project area include the IUCN Critically Endangered Sociable Lapwing (*Vanellus gregarious*).

The CAF is a broad front are there are no specific features within 20 km of the site which could attract migrating birds, with the exception of the Karasu River. The closest feature is the Amudarya Floodlands IBA approximately 10km from the site, which is attractive to migrating and wintering waterfowl, but the Project site does not contain any similar features that may attract such species. The Middle reaches of the Sherabad River IBA is situated on a branch of a migration flyway (e.g. northward spring movement of Common Crane and Demoiselle Crane).

In summary, the proposed Project site is not located on a major bottle neck or geographical feature that would concentrate migrating species. The Karasu river valley has a north-south orientation and therefore there is potential that this geographical feature functions as a migratory corridor linking the Amudarya River (including the Amudarya Floodlands IBA), to the south, with the Middle reaches of the Sherabad River IBA, to the north; the latter supports migratory flyway ornithological features. However, the narrow and shallow river valley, which dissects an extensive flat plain, is not a geographical feature which is likely to coerce northward or southward migrating raptors, storks and cranes into concentrated migration along the Karasu Valley; migration is therefore likely to be on a broad front across the plain between the Amudarya River (flows along the Uzbekistan-Afghanistan border) and the Kelif-Sherabad Ridge upland area to the north.

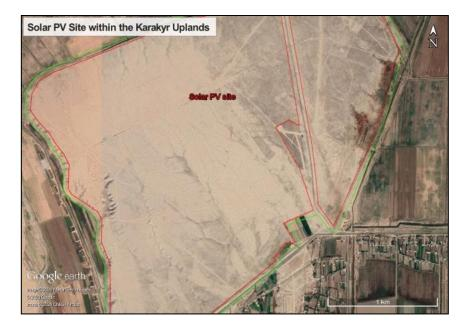
# 3.2.3 Habitats and Flora

The GN6 states that the level of anthropogenic impact should be determined with respect to the greater landscape (GN27). Although patches of virgin lands are noted within the Karakyr Uplands, the area is disturbed and small patches of natural habitat are not recognised as the ecological functions there are heavily disturbed.

All habitats associated with the Solar PV Site has been classified as modified habitats in accordance with the PS6. This finding is consistent with a statement within the Ecology Survey Report (April 2020) that the Surkhan-Sherabad valley is an ancient agricultural oasis that has been used by human beings for many centuries, with many human settlements (mainly villages) located in the area. All areas suitable for farming are used to cultivate crops or as gardens, causing most of the study area consists of anthropogenic landscapes (agro-landscapes, residential and industrial landscape).



*Figure 3. Proposed Solar PV site within the Karakyr Uplands showing evidence of disturbance from past cultivation and abundant pathways* 



Habitats associated with the Overhead Line are set out in the table below which shows the route is made up of modified and small areas of degraded natural habitats.

Habitat	Description	PS6 Habitat
		Classification
Agro-landscapes	The affected part of the shallow Sherabad valley	Modified Habitat
	features an anthropogenic landscape of cotton, wheat	
	and alfalfa fields, orchards, vegetable gardens, tree	
	lines, roads, networks of irrigation canals and villages.	
	Beshko (2020)1 states that there is a low diversity of	
	plant species within the Sherabad valley, with a total of	
	48 plant species, including cultivated plants and	
	synanthropic weeds. Secondary associations of ruderal	
	and segetal weeds are very localised along roads,	
	canals and field borders.	
	No naturally occurring IUCN listed threatened species	
	or RDB of Uzbekistan threatened plant species	
	recorded during baseline field surveys.	
Shuratakum Gorge	As noted by Beshko (2020)1 and confirmed during the	Modified Habitat
	AECOM surveys, this sandy loam habitat is not	and
	suitable for agriculture, but actively used for livestock	Natural Habitat (degraded)
	grazing. The habitats observed during the 2021/22	
	AECOM field surveys are a predominantly a	
	patchwork of fields which have been subject to historic	
	cultivation and irrigation (modified habitat). There are	
	localised areas of fixed sand dunes which form a hill in	

Table 4. Assessment of habitats within the Overhead Line route



Habitat	Description	PS6 Habitat
Habitat	Discription	Classification
	the northern part (degraded natural habitat). Asphalt	
	and dirt roads dissect the area and groundwater open	
	collectors have been excavated. The vegetation is	
	degraded as a result of overgrazing. This habitat area is	
	in close proximity to Khtay village.	
	The CHIA classifies the habitat of the Shruratakum	
	Gorge as Modified in terms of PS6 criteria. Although	
	AECOM observed that Modified habitat is evident in	
	the areas where there are historic fields and plough-	
	lines (with irrigation channels), the localised areas of	
	raised fixed dunes (which are unlikely to have been	
	subject to agricultural modification) are considered a	
	better fit to a Natural Habitat which has been heavily	
	degraded by overgrazing.	
	No IUCN listed threatened species and/or URDB	
	threatened plant species were recorded during field	
	surveys of the Khaudag.	
Karasu River	Secondary associations of ruderal and segetal weeds	Natural Habitat (degraded)
	occupy small areas along roads, canals and field	
	borders. Riparian and halophytic (tamarisk,	
	camelthorn, reed) associations were recorded	
	fragmentarily on the floodplain of the Karasu River.	
	The Karasu riverbank is rich with clay cliffs, which are	
	places for nesting birds and habitat for many reptiles	
	e.g. Saw-scaled Viper (Echis carinatus). This habitat	
	has been modified in some areas by mining for brick	
	production, although the riparian habitat at the	
	Overhead Line Karasu river crossing is considered to	
	be a better fit to a degraded natural habitat rather than	
	the modified habitat categorisation as detailed in the	
	CHIA.	
	No IUCN listed threatened species and/or URDB	
	threatened plant species were recorded during field	
	surveys of the Khaudag.	
Khaudag	As detailed in Beshko (2020)1, the Khaudag ridge is a	Natural Habitat (degraded)
	low hill (553 m above sea level) with rare outcrops of	
	the parent rock surrounded by the dune sand habitat of	
	Kattakum. Habitats are generally natural landscapes	
	degraded by grazing. Residents pasture their livestock	
	and dispose of their rubbish here in an uncontrolled	
	way. A small quarry pit exists at the existing power	
	Overhead Line, providing raw material for a cement	
	plant. Overgrazing is the main anthropogenic impact	
	on the vegetation. Forty plant species were recorded,	



Habitat	Description	PS6 Habitat
		Classification
	with 17 aboriginal weeds and a single adventitious	
	plant – ruderal weed Xanthium spinosum.	
	As detailed in Beshko (2020)1, the vegetation forms a	
	mosaic in relation to the spatial distribution of fixed	
	sands and loose sand substrate. Plant associations	
	include:	
	• The bindweed-ephemeral-ephemeroid community	
	(Convolvulus hamadae, Carex pachystylis, Carex	
	physodes, Poa bulbosa, Bromus tectorum, Hordeum	
	murinum subsp. leporinum and the psammophyte	
	Carex physodes).	
	The Saltwort-bindweed-ephemeroid community	
	(Convolvulus hamadae, Salsola orientalis, Carex	
	pachystylis, Carex physodes, Poa bulbosa)	
	associations, with small areas covered abundantly with	
	camelthorn (Alhagi kirghisorum) and Hulthemia	
	persica. There is no clear distinction (in terms of	
	species structure and composition) between the	
	aforementioned bindweed-ephemeral-ephemeroid and	
	saltwort-bindweed-ephemeroid associations, with the	
	exception in the relative proportions of Salsola	
	orientalis and Convolvulus hamadae.	
	• The ephemeral-ephemeroid-Calligonum community	
	(Calligonum microcarpum, Carex physodes, Poa	
	bulbosa, Bromus tectorum, Hordeum murinum subsp.	
	leporinum). The shrub Calligonum microcarpum is a	
	constant species forming a 50-100cm shrub canopy.	
	• The ephemeral-bindweed-Calligonum (Calligonum	
	microcarpum, Convolvulus hamadae, Poa bulbosa,	
	Bromus tectorum, Hordeum murinum subsp.	
	leporinum) associations are locally common.	
	• Halophytes are abundant in the lower parts of the area	
	at the foot of Khaudag and are represented by a	
	Saltwort-tamarisk association, whose species	
	composition, with occasional annual Saltworts,	
	Climacoptera sp., Salsola sp., Suaeda sp.) or a general	
	absence of vegetation in the most heavily salinised	
	areas, such as the flat valley bottom solonchaks which	
	occasionally intersect the Khaudag hill landscape.	
	The desert pasture vegetation occurring on the higher	
	elevations of the Khaudag is degraded by varying	
	intensities of overgrazing, with Harmala-ephemeral-	
	ephemeroid and Harmala-Saltwort-ephemeroid	
	associations ( <i>Peganum harmala, Salsola orientalis,</i>	



Habitat	Description	PS6 Habitat
		Classification
	Carex pachystylis, Poa bulbosa, Bromus tectorum and	
	Hordeum murinum subsp. leporinum).	
	The xerophytic communities observed during the	
	AECOM surveys included camel thorn (Alhagi	
	pseudoalhagi), perennial saltworts (Salsola	
	arbusculiformis), bindweed (Convolvulus olgae), forbs	
	in the pea and poppy family (Astralegus sp.and	
	Hypecoum parviflorum), broad-leaved grasses and	
	Siberian lily (Ixiolirion tataricum). There are localised	
	salt lakes (solanchaks) which support halophytic	
	species such as Salicornia spp.	
	No IUCN listed threatened species and/or URDB	
	threatened plant species were recorded during field	
	surveys of the Khaudag.	
1 Beshko, N. Yu	1. (2020). Evaluation of the Current State of the Flora and Vegeta	tion in the Sherabad Solar
IPP Project Terr	itory - Annex 4 of the Critical Habitat Assessment Report (Suntr	race, 2020)
2Critical Habitat	t and Impact Assessment report (Suntrace, 2020).	
3 Nazarov, R.A.	(May 2022). A Report on Potentially Affected Reptiles at the Pr	oject site in the Sherabad
Region.		

## 3.2.4 Fauna

The following faunal species of conservation concern were recorded on surveys undertaken to inform the ESIA. Some of the species listed below are considered to be potentially present in the Project AoI and this assessment has considered known ranges of each species as well as their specific habitat requirements.

Table 5. Species of conservation concern present or possibly present on the Solar PV Site and/or Overhead Line route

English Name Birds	Scientific Names	Global Threat Status (IUCN)	National Threat Status (URDB)	Solar PV Site	Overhead Line
Marbled Teal	Marmaronetta angustirostris	VU	EN:D	Possible flying over the site	Not recorded on surveys and no suitable habitat on site. Records from the Amudarya River approx. 18km south of Project AoI. Possible transit over
Common Pochard	Aythya ferina	VU	Not Listed	Possible flying over the site	Not recorded on surveys and no suitable habitat on site. Suitable habitat along



English Name	Scientific Names	Global Threat Status (IUCN)	National Threat Status (URDB)	Solar PV Site	Overhead Line
					Amudarya River and
White-headed Duck	Oxyura leucocephala	EN	EN:1	Possible flying over the site	possible transit over Not recorded on surveys and no suitable habitat on site. Possible presence along the Amudarya River, including previously breeding. Winter records fluctuate significantly (UzRDB)
Steppe Eagle	Aquila nipalensis	EN	VU:D	Possible flying over only	Recorded flying over during the Suntrace (2020) ecological surveys in very small numbers
Saker Falcon	Falco cherrug	EN	NT	Possible flying over only	Not recorded but listed as breeding species for IBA <30km from Project Site
Egyptian Vulture	Neophron percnopterus	EN	VU	Possible flying over only	Peak of 4 peak. Various locations
Eastern Imperial Eagle	Aquila heliaca	VU	VU	Possible flying over only	1 Shuratakum gorge
Eurasian Griffon Vulture	Gyps fulvus	LC	VU	Possible flying over only	2 Kattakum sands near OHL plus carcass under OHL
Pallas's Fish Eagle	Halieetus leucoryphus	EN	Not Listed	Possible flying over the site	No suitable habitat on site and not recorded during surveys but site within non-breeding range and Amudarya River suitable. Possible transit over the site.
Bearded Vulture	Gypaetus barbatus	NT	VU	Possible flying over only	1 Kattakum sands near OHP TL
Little Bustard	Tetrax tetrax	LC	VU	Possible flying over only	Probable signs (footprints/droppings) found in Khaudag
Asian Houbara	Chlamydotis macqueenii	VU	VU:D	Not recorded on specific surveys completed	Not recorded on specific surveys completed during core lekking period and site



English Name	Scientific Names	Global Threat Status (IUCN)	National Threat Status (URDB)	Solar PV Site	Overhead Line
				during core lekking period. Possible flying over only	habitat unsuitable. Within breeding/migratory range and possible transit over site
Great Bustard	Otis tarda	VU	CR	OHL are not i and site and C	g over, however site and n core wintering areas OHL RoW are poor ts for this species.
Mammals			1		
Brandt's Hedgehog	Paraechinus hypomelas	LC	NT	Possible	Karasu River crossing
Marbled Polecat	Vormela peregusna	VU	VU	Possible	Possible
Reptiles and amp					
Southern Even- fingered Gecko	Alsophylax laevis	CR	VU:D	Absent	Possible in habitat around Karasu River crossing
Tajikistan (Sogdian) Toadhead Agama	Phrynocephalus sogdianus	EN	Not listed	Absent	Up to 30 present at Khaudag Ridge
Central Asian Tortoise	Testudo horsfieldii	VU	VU	Present	Possible
Boettiger Caspian Toad- headed Agama	Phrynocephalus raddei boettgeri	LC	VU:D	Absent	Present
Black Ocellated Racerunner	Eremias nigrocellata	LC	VU:D	Present	Present
Transcaspian Desert Monitor	Varanus griseus caspius	LC	VU:D	Possible	Present
Indian Gamma (Common Tree) Snake	Boiga trigonata melanocephala	LC	VU:R	Absent	Present
Afghan Awl- headed Snake	Lytorhynchus ridgewayi	LC	VU:R	Possible	Possible
Northern (Barred) Wolf Snake	Lycodon striatus bicolor	LC	VU:R	Absent	Possible
Tartar Sand Boa	Eryx tataricus speciosus	Spp. not listed	NT	Present	Present



# 4 CRITICAL HABITAT ASSESSMENT

# 4.1 Introduction

A Critical Habitat and Impact Assessment (CHA report) was prepared in August 2020 (Suntrace/ADB, August 2020), and has been further developed in this document.

The first stage of the CHA is to undertake a screening exercise where the species of conservation concern that have been recorded within the Project AoI or those considered to be potentially present are rapidly assessed against the thresholds for determination of CH. CHA screening has been undertaken for all species considered present or potentially present within the Project AoI that are of global conservation concern; Critically Endangered, Endangered and Vulnerable. Species with a global conservation status of Near Threatened have been excluded from the CHA screening unless they have a significant national or regional conservation status.

The species for which the screening exercise has been completed as well as the results of the screening are shown in *Table 5* below. Those species which are considered, at the screening stage, to potentially meet the CH thresholds or are of high international conservation concern are discussed later in this section.



# Table 5. CHA Screening: Species requiring detailed consideration as part of CHA process

Common			Status		Status PS / PR 6 Criterion				
Name	Status	Status		1 / ii	2 / iii	3 / iv	4 / i	5 / v	
Avifauna	•								
Marbled Teal	NT (Global) VU (Europe)	EN:D	Breeding and migratory in Uzbek. Previously common along the Amudarya River	<ul> <li>Global population is 10,000 – 42,000 individuals.</li> <li>Possible 200 breeding pairs in country and up to 500 individuals in the winter, although poorly recorded in recent years.</li> <li>Total assumed national population is between 1.1 and 5% of global population however this species was not recorded on any surveys.</li> <li>Habitats in AoI not suitable for this species. Possible transit of the OHL AoI but numbers highly unlikely to exceed 10% of global population (threshold for VU / NT species) and as such threshold for CH not met.</li> </ul>	Global population resulting in a large EOO so not range restricted. Criterion 2 not considered	<ul> <li>Global population is 10,000 – 42,000 individuals.</li> <li>Possible 200 breeding pairs in country and up to 500 individuals in the winter, although poorly recorded in recent years.</li> <li>Total assumed national population is between 1.1 and 5% of global population however this species was not recorded on any surveys.</li> <li>Habitats in AoI not suitable for this species. Possible transit of the OHL AoI but numbers highly unlikely to exceed 10% of global population (threshold for VU / NT species) and as such threshold for CH not met.</li> </ul>			
Common Pochard	VU	Not Listed	Resident	Global population is 760,000- 790,000 individuals. Project AoI does not support	Global population resulting in a large EOO so not range restricted.	Global population is 760,000-790,000 individuals. Project AoI does not support habitat suitable			
				habitat suitable for large	Criterion 2 not considered	for large aggregations of this species however			



Common	IUCN	National		Status						
Name	Status	Status	Status		PS / PR 6 C	Criterion				
Maine	Status	Status		1 / ii	2 / iii	3 / iv	4/i	5 / v		
				aggregations of this species		transit through AoI is possible. No recorded				
				however transit through AoI is		on any surveys and considered that any				
				possible. Not recorded on any		transitory movements highly unlikely to be of				
				surveys and considered that any		significant numbers.				
				transitory movements highly		EAAA for a migratory species set at 50km <sup>2</sup>				
				unlikely to be of significant		around the project site which supports				
				numbers.		waterbodies however not considered to be of				
						importance for this species.				
				EAAA for a migratory species set						
				at 50km <sup>2</sup> around the project site		Thresholds for CH not met.				
				which supports waterbodies						
				however not considered to be of						
				importance for this species.						
				Thresholds for CH not met.						
				Global population of between		Global population of between 5,300 and				
				5,300 and 8,700 individuals.		8,700 individuals.				
				Project AoI does not support		Project AoI does not support habitat suitable				
				habitat suitable for this species		for this species however transit through AoI				
			Breeding and	however transit through AoI is	Global population resulting	is possible. Not recorded on any surveys and				
White-headed			wintering	possible. Not recorded on any	in a large EOO so not range	considered that any transitory movements				
Duck	EN	EN:1	species in	surveys and considered that any	restricted.	highly unlikely to be of significant numbers.				
Duck			Uzbek	transitory movements highly						
			CLOCK	unlikely to be of significant	Criterion 2 not considered	EAAA for a migratory (wintering) species set				
				numbers.		at 50km <sup>2</sup> around the project site which				
						supports suitable waterbodies however these				
				EAAA for a migratory (wintering)		are outside of core wintering area for this				
				species set at 50km <sup>2</sup> around the		species (UzRDB)				
				project site which supports suitable						



Common	IUCN	National	Status		Status PS / PR 6 Criterion				
Name	Status	Status	Status	1 / ii	2 / iii	3 / iv	4 / i	5 / v	
				waterbodies however these are outside of core wintering area for this species (UzRDB) Thresholds for CH not met.		Thresholds for CH not met.			
Egyptian Vulture	EN	VU	Resident in IBA (listed on citation)	Global population of 12,400 – 36,000 meaning 62 – 211 individuals required to meet criteria. Currently 135 pairs in country and not recorded breeding in Project AoI. Peak of 4 individuals recorded on surveys. EAAA set at 50km <sup>2</sup> around project site and EAAA population will therefore not meet trigger in any season.	Global population resulting in a large EOO so not range restricted. Criterion 2 not considered	Global population of 12,400 – 36,000 meaning minimum of 31 pairs within EAAA required to meet congregatory criteria (with respect to colonial breeding), and between 62 and 211 individuals to meet congregatory criteria (with respect to migration). Peak of 4 birds recorded within Project AoI and breeding not recorded. EAAA population will therefore not meet trigger in breeding season as AoI unlikely to be supporting breeding of this species (no suitable habitats), although breeding within EAAA possible but not in significant numbers. The species is also not recorded in significant migratory numbers, to trigger the CH level. Criterion 3 is not triggered.	-	-	
Saker Falcon	EN	NT	Breeding in IBA (listed on citation) but not recorded in Project AoI.	Global Population of 12,200- 29,800 individuals meaning 61 individuals or 21 pairs required to meet criteria. Not recorded on surveys but known EAAA population of up to 5 pairs within Koytendag IBA.	Global population resulting in a large EOO so not range restricted. Criterion 2 not considered	<ul> <li>Global Population of 12,200-29,800</li> <li>individuals meaning 61 individuals or 21</li> <li>pairs required to meet criteria.</li> <li>Not recorded in Project AoI and therefore not considered to migrate in significant numbers</li> </ul>	-	-	



Common	IUCN	National	Status		Statt PS / PR 6 C			
Name	Status	Status		1 / ii	2 / iii	3 / iv	4 / i	5 / v
				EAAA population will therefore not meet trigger in any season.		sufficient to trigger CH level. Threshold for Criterion 3 is not met.		
Steppe Eagle	EN	VU:D	Recorded on site in low numbers during migration	<ul> <li>Global population of 50-75,000 meaning 250 individuals required to meet criteria.</li> <li>Recorded '<u>flying over the site in</u> <u>very low numbers</u>'(Suntrace surveys).</li> <li>EAAA population unlikely to meet trigger in any season.</li> </ul>	Global population resulting in a large EOO so not range restricted. Criterion 2 not considered.	Global population of 50-75,000 meaning 500 individuals required to meet migratory criteria. This species was ' <i>recorded flying over the</i> <i>site in very low numbers</i> ' will therefore not meet trigger in any season-		-
Pallas' Fish Eagle	EN	Not listed	Possible migration but not in core global EOO	This species is irregular in Uzbek and was not recorded on any of the survey. Project AoI does not support suitable habitat for this species, although waterbodies are present in the EAAA (50km <sup>2</sup> ) for a migratory species. Highly unlikely that irregular movement will result in significant populations of birds transiting AoI or EAAA and as such EAAA population unlikely to trigger CH in any season.	Global population resulting in a large EOO so not range restricted. Criterion 2 not considered	This species is irregular in Uzbek and was not recorded on any of the survey. Project AoI does not support suitable habitat for this species, although waterbodies are present in the EAAA (50km <sup>2</sup> ) for a migratory species. Highly unlikely that irregular movement will result in significant populations of birds transiting AoI or EAAA and as such EAAA population unlikely to trigger CH in any season.		



Common				Status PS / PR 6 Criterion						
Name	Status	Status		1/ii	2 / iii	3 / iv	4/i	5 / v		
Asian Houbara	VU	VU:D	Resident (breeding and wintering)	Global population 33,000-67,000. Site potentially suitable for Asian Houbara, although presence was considered unlikely. Surveys were completed for this species during peak lekking period, and no birds were recorded. Thresholds for triggering CH would require >10% of global population to be present in EAAA and this is not considered likely. Thresholds for CH not met.						
Great Bustard	VU	CR	Wintering / migration. Presence in Uzbek is irruptive and highly dependent on winter temperatures throughout wintering range	Global population of Great Bustard considered to be 31,000–36,000 birds however Central Asian population is significantly lower than this at around 1,000 to 1,500 individuals. Project AoI and EAAA (50km <sup>2</sup> for migratory birds) is not considered to be within the core wintering range of this species within Uzbek.		Global population of Great Bustard considered to be 31,000–36,000 birds however Central Asian population is significantly lower than this at around 1,000 to 1,500 individuals. Project AoI and EAAA (50km <sup>2</sup> for migratory birds) is not considered to be within the core wintering range of this species within Uzbek. Surveys completed during November / December did not record this species within the AoI or wider area.				



Common IUCN National			Status							
Name	Status	Status	Status		PS / PR 6 C	riterion				
Name	Status	Status		1 / ii	2 / iii	3 / iv	4/i	5 / v		
				Not recorded during baseline		Considered unlikely given location of AoI				
				surveys completed in November /		and EAAA that Great Bustard would be				
				December.		present in numbers that would meet				
						thresholds for CH to be triggered.				
				Considered unlikely given location						
				of AoI and EAAA that Great		Threshold for CH is not met.				
				Bustard would be present in						
				numbers that would meet						
				thresholds for CH to be triggered.						
				Threshold for CH is not met.						
No other bird species of global conservation (CR / EN) concern were recorded. Eastern Imperial Eagle, Eurasian Griffon, Bearded Vulture and Little Bustard are either IUCN VU or of national										
conservation cond	ern (or both	). All of these	e species were howe	ever recorded in very low numbers (Litt	le Bustard only possible droppi	ngs recorded) and are therefore excluded from the	CHA.	All		
are considered as	PBFs									
Mammals										
	:£:	-1	(CD/EN)	i	und and the Durit of A. J. J.	Marbled Polecat (IUCN: VU) is a PBF and is disc				
accordingly in fol	0		on (CR/EN) concern	are considered present, or potentially p	resent within the Project Aoi.	wardled Polecat (IUCN: VU) is a PBF and is disc	ussea			
	lowing secu	0115.								
Reptiles										
			PV Project site	EAAA calculated from closest						
			is outside	known population (1950 - 1960s						
			species EAAA	records) and encompasses						
			based on habitat	'suitable' habitat along river	IUCN published range of					
Southern Even-			types. Possible	corridor. EAAA is 2km <sup>2</sup> and EOO	this species is over					
fingered Gecko	CR	VU:D	presence in	(IUCN known range) is 84,750km <sup>2</sup> .	50,000km so does not		-	-		
Illigered Gecko		suitable habitat		qualify as range restricted						
			Karasu river	Total EOO is unlikely to be	under Criterion 2					
			crossing.	occupied by this species due to						
			Closest known	habitat suitability and species only						
			population from	known from a few sites within this						

#### CRITICAL HABITAT ASSESSMENT-REV01



Common Name	IUCN Status		Status		Statt PS / PR 6 C			
Ivaille	Status	Status		1 / ii	2 / iii	3 / iv	4 / i	5 / v
			7km south of	range. Assuming that only 1% of				
			the OHL route	EOO is occupied the AOO is				
			(1950/1960)	847.5km <sup>2</sup> . Using range sizes as				
				proxy for population sizes EAAA				
				supports 0.2% of global population				
				(AOO) and Criterion 1 would				
				therefore not be triggered.				
				Whilst CH is not triggered, due to				
				the conservation importance of this				
				species it is discussed in more				
				detail below.				
				Endemic of south-eastern	Unknown, but occurs in			
				Uzbekistan and south-western	Türkmenistan, southern			
				Tajikistan. In Uzbekistan lives	Kazakhstan, Uzbekistan,			
				only in the south of Surkhandarya	northeast Iran and northeast			
				region. IUNC Range (EOO) is	Afghanistan.			
			Up to 30 found	30,000km <sup>2</sup> .				
			along adjacent		According to IUCN known			
Tajikistan			to OHL route at	EAAA calculated as area of	global range of this species			
Toadhead	EN	VU:R	Khaudag Ridge.	contiguous suitable sandy habitat	(EOO) is $30,000$ km <sup>2</sup> and is		_	-
Agama	211	v e.it	Habitats on site	around the OHL route at Khaudag	therefore considered to be			
7 Iguilla			are suitable and	Ridge. EAAA is 250km <sup>2</sup> .	range-restricted.			
			contiguous to					
			this population.	Using range sizes as proxy for	EAAA is 0.83% of EOO			
				population, EAAA is 0.83% of	and using range size as			
				global range / population (EOO)	proxy for global range /			
				and therefore Criterion 1 would be	population size Criteria 2 is			
				triggered.	not triggered.			



Common Name	IUCN Status	National Status	Status	Status PS / PR 6 Criterion					
				1 / ii	2 / iii	3 / iv	4 / i	5/	
				AOO is likely to be significantly	AOO is likely to be				
				smaller than this, although	significantly smaller than				
				assessing EAAA against AOO	this, although assessing				
				doesn't change the outcome of the	EAAA against AOO				
				assessment.	doesn't change the outcome				
					of the assessment.				
Central Asian	VU	VU	A single	Based on the results of the surveys				─	
Tortoise			individual	and interviews with local residents,					
			(female) was	Nazarov suggests tortoises are very					
			recorded within	rare and that the habitats with the					
			the Solar PV	Solar PV site are unfavourable in					
			site on both of	terms of the supporting a					
			the April 2022	sustainable population for this					
			survey visits	species. Therefore, the population					
			(Nazarov,	density of tortoises within the Solar			-	-	
			2022).	PV site is assessed as very low.					
				Project AoI will not support					
				populations that if lost could result					
				in Central Asian Tortoise moving					
				from IUCN VU to EN or CR and					
				therefore does not trigger CH under					
				this criterion.					



# 4.2 Determination of Critical Habitat

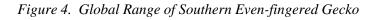
#### 4.2.1 General

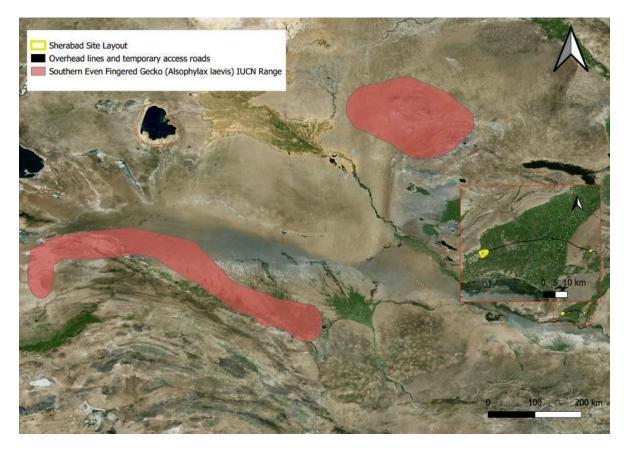
Based on the results of the CH Screening Exercise it has been determined that the only species for which CH is triggered is the Tajikistan Toadhead Agama which meets the IFC PS6 Criterion 1 thresholds and EBRD PR6 Criterion ii. All other species of conservation concern considered present, or potentially present, in the Project AoI do not meet the thresholds for CH. Due to the high conservation status of the Southern Even-fingered Gecko this species is discussed in more detail below.

## 4.2.2 Southern Even-fingered Gecko (Alsophylax laevis)

#### Determination of EAAA

The Southern Even-fingered Gecko is listed by the IUCN as Critically Endangered and has over recent years suffered significant population declines across its ranges mainly due to rapid expansion of urban areas and agricultural practices. Within Uzbekistan this species is sporadically distributed and is included on the Uzbek Red Data Book as Vulnerable. The global range (as mapped by the IUCN) includes populations within Uzbekistan and Turkmenistan and its global range is estimated to be 84,750km<sup>2</sup> (*Figure 4*). The published global range of this species does however not overlap with the Project AoI.





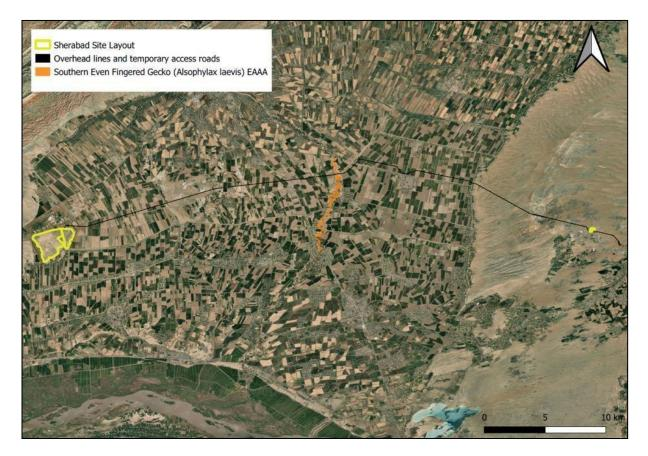


According to Showler (2018) 'Much further south, it has been recorded at one locality in southern Surkhandarya approximately 15km NE of Termez city near the Surkhan Darya river at the following very approximate geographic coordinates: 37°21'N 67°27'E. In Surkhandarya (this species) inhabits takyr habitat in the sand desert zone at estimated elevations of 152m to 190m'. The aforementioned location, to the east of the Surkhan Darya river, is approximately 19km to the SSE of the Project AOI at its closest point at the Surkhan substation; this location is therefore remote from the Project site. The Suntrace reptile report (2020) also states that six specimens of this species were obtained by O.P. Bogdanov (1955, 1956, 1960) by the Karasu (river), on the road from Termez to Sherabad, approximately 18km from Sherabad and 7km south of the nearest part of the Overhead Line.

Smooth Even-fingered Gecko was not recorded during any of the daytime or nocturnal reptile surveys and is likely absent from the Project area however there are difficulties detecting this elusive species. Nazarov (2020) suggested that the most suitable habitat for this species, within the AOI of the Project site, is the riparian habitat at the Karasu river valley crossing. The EAAA has therefore been assumed to cover all areas of potentially suitable riparian habitat from the closest known population (7km to the south), along the river corridor to the Overhead Line route and extending north in areas of contiguous riparian habitat. The EAAA to the north of the Project site stops where large areas of agricultural fields are present within the riparian corridor. It should however be noted that the closest known population of this species dates back to the 1955 – 1960 and that considerable urbanisation and agricultural intensification has occurred along the river corridor. Based on these assumptions the extent of the EAAA is calculated as being  $2 \text{km}^2$  and is shown in *Figure 5*.



# Figure 5. EAAA for Southern Even-fingered Gecko



Assessment against CH Criteria

The only eligible criterion for this species is Criterion 1 – Critically Endangered or Endangered species.

Population estimates for Southern Even-fingered Gecko are not available, either within Uzbekistan or across its global range and as such Area of Occupancy (global range) and the size of the EAAA have been used as proxies for determining whether this species meets the thresholds for CH, as set out in IFC PS6 GN.

The known global range is considered to be 84,750km<sup>2</sup> however not all of the global range is likely to support this species due to habitat suitability within this range. A precautionary approach has been taken which has assumed that only 1% of the EOO is likely to be occupied. This results in an AOO of 847.5km<sup>2</sup>. The EAAA covers an area of 2km<sup>2</sup>, and as such makes up 0.2% of the assumed and precautionary AOO. The threshold for triggering PS6 Criterion 1 and PR6 Criterion ii (0.5% of global population or in this case range) is not met.

Surveys completed to inform the ESIA did not record this species within the Project AoI and even if future surveys record this species within the Project site it is unlikely that CH would be triggered, however this species is a PBF species, and No Net Loss of this feature would need to be demonstrated.



#### 4.2.3 Tajikistan (Sogdian) Toadhead Agama (Phrynocephalus sogdianus)

#### Determination of EAAA

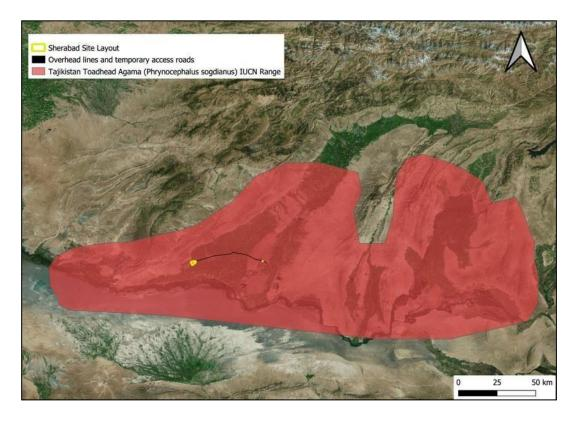
Sogdian Toadhead Agama is listed as Tajikistan Toadhead Agama by the IUCN and as Endangered but is not included in the Uzbek Red Data Book. Population estimates are not available, either within Uzbekistan or across its global range, although it is stated on the IUCN RED List that up to 10 individuals per kilometre have been recorded in Tajikistan (T. Sattorov, unpubl. data) and agricultural development has led to the loss of more than 50% of its habitat within the last 10 years (T. Sattorov pers. comm. 2016), potentially corresponding to a comparable population decline.

Bondarenko D. A., Ergashev U. H. 2022. Reptiles of the Southwestern Tajikistan desert plains: Spatial distribution, population density and communities structure. [in Russian] Current Studies in Herpetology 22 (1-2): 17 Population density of reptiles in four desert areas of southwestern Tajikistan was estimated in spring 2018–2019. The structure of reptile communities in seven typical landscapes was described. The highest species diversity and population density were observed in sandy landscapes. Seven species of psammobionts formed the basis of these reptile communities. Among them Phrynocephalus interscapularis (56.4), Crossobamon eversmanni (27.8), Eremias lineolata (15.6), Eremias scripta (13.0) had the highest distribution and high population density (individuals/hectare). The relationship of cohabitating species was considered. The highest total population density of reptiles (89.0 ind./ha) was discovered on sandy ridges along the Amu Darya. On the loamy plain the population density of four species was 8.4 ind./ha, and on the foothill plain 2.4 ind./ha. Eremias nigrocellata (2.0 ind./ha) dominated in reptile communities on solid ground. In total, 25 species of reptiles inhabit the desert plains of Southwestern Tajikistan. 17 out of 25 (68%) species are included in the national Red Data Book. The level of endemism and similarity of reptile fauna in desert areas were high. Fauna similarity indices calculated according to Sørensen were 0.9–0.8. These values indicate close contact and connection between desert communities. The formation of the reptile fauna in southwestern Tajikistan occurred as a result of dispersal of Turanian species across the left bank of the Amu Darya River from Turkmenistan. They moved to the right bank due to the changes in the riverbed at the Pleistocene Epoch. The absence of some reptile species (Teratoscincus scincus, C. eversmanni, Phrynocephalus mystaceus, E. lineolata, Eremias grammica, E. scripta, etc.) in Northern Afghanistan along the border with Tajikistan is explained by the lack of herpetological study of this territory. Their habitat in the area is highly probable. Isolation and autonomy of desert areas in the Amu Darya valley create the opportunity for formation of new taxonomic forms.

The known global range of this species is considered to be approximately 30,000km<sup>2</sup> (*Figure 6*). This species therefore meets the threshold, as set out in IFC PS6 GN and EBRD PR6 GN, for consideration as Range-Restricted as it has an Extent of Occurrence (EOO) of less than 50,000km<sup>2</sup>.



Figure 6. Global Range of Tajikistan Toadhead Agama

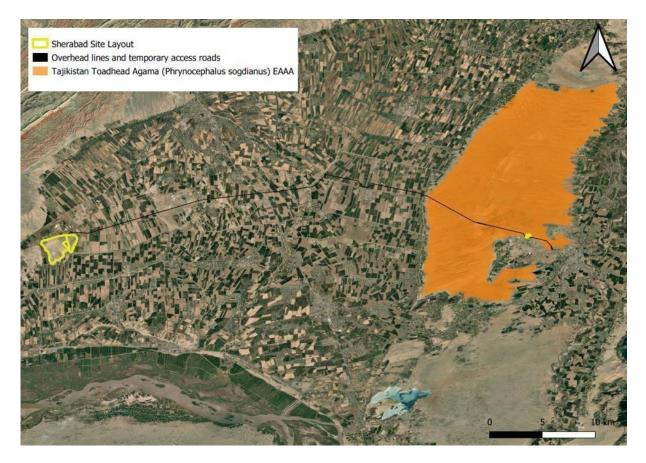


Tajikistan Toadhead Agama is a typical representative of psammophilic reptiles and lives only in sand dunes and semi-fixed sands. None were recorded in or around the Solar PV Site and habitats in this area are considered unsuitable. However, up to 30 individuals were found in sand dune/semi-fixed sand habitat in the vicinity of the Overhead Line route at the Khaudag Ridge during reptile surveys completed in April 2022. Habitats within the Overhead Line route in the Khaudag Ridge area are considered suitable for this species and are contiguous to the area where individuals were recorded in 2022.

The EAAA has therefore been determined to include areas of suitable habitat that are likely contiguous with the OHL route which are not separated or modified by agriculture or urbanisation. The extent of the EAAA is shown in *Figure 7* and is calculated to be  $250 \text{km}^2$ .



# Figure 7. Extent of EAAA for Tajikistan Toadhead Agama



Assessment against CH Criteria

Tajikistan Toadhead Agama is listed as IUCN Endangered but not included in the Uzbek Red Data Book. Due to its limited EOO (less than 50,000km<sup>2</sup>) it is considered as Range-Restricted. Therefore, this species is assessed against PS6 Criterion 1 and 2, and PR6 Criterion ii and iii.

There are no population estimates available for this species either within Uzbekistan or an estimated population figure across its range and as such Global Range (EOO) and size of EAAA have been used as a proxy for meeting the thresholds for CH under IFC Criterion 1 and Criterion 2, and EBRD Criterion ii and iii which are:

- Areas that regularly hold ≥0.5% of the global population size AND ≥5 reproductive units of a species. In absence of population data the area of the EAAA for this species has been assessed against the known global range of this species.
- The EAAA makes up 0.83% of the global range of this species and with 30 individuals recorded during surveys immediately adjacent to site it is therefore concluded that CH has been triggered under IFC Criterion 1 and EBRD Criterion ii for Tajikistan Toadhead Agama. CH under IFC Criterion 2/EBRD Criterion iii is not triggered on account of not more than 10% of population and 10 reproductive units not being exceeded.

The Area of Occurrence is likely to be significantly lower than the EOO, however assessing EAAA against AOO does not change the outcome of the assessment.

# 4.3 **Priority Biodiversity Features**

#### General

All species/habitats within the background data search and recorded on site, or those considered to be potentially present, have been assessed against the PBF guidelines as set out in EBRD PR6 GN, which provide a qualitative approach to the assessment. All criteria were considered for each species/habitat.

Species meeting the criteria for inclusion as Priority Biodiversity Features are presented in *Table 8* and discussed in subsequent sections.

Species	Status (IUCN / UzRBD)	<b>Criterion Reached</b>	
White-headed Duck	EN/EN:D	Criterion 2	
Common Pochard	VU / Not Listed	Criterion 2	
Marbled Teal	NT or VU / EN	Criterion 2	
Saker Falcon	EN / EN	Criterion 2	
Pallas's Fish Eagle	EN / Not Listed	Criterion 2	
Steppe Eagle	EN / VU:D	Criterion 2	
Egyptian Vulture	EN / VU:D	Criterion 2	
Eastern Imperial Eagle	VU / VU:D	Criterion 2	
Eurasian Griffon Vulture	LC / VU:D	Criterion 2	
Little Bustard	LC / VU:D	Criterion 2	
Bearded Vulture	NT / VU:R	Criterion 2	
Asian Houbara	VU / VU:D	Criterion 2	
Great Bustard	VU / CR	Criterion 2	
Marbled Polecat	VU / VU:D	Criterion 2	
Southern Even-fingered Gecko	IUCN CR, UzRBD VU:D	Criterion 2	
Central Asian Tortoise	VU / VU:D	Criterion 2	
Boettiger Caspian Toad-headed Agama	LC / VU:D	Criterion 2	
Black Ocellated Racerunner	LC /VU:D	Criterion 2	
Transcaspian Desert Monitor	LC / VU:D	Criterion 2	
Indian-Gamma (Common Tree) Snake	LC / VU:R	Criterion 2	
Afghan Awl-headed Snake	LC / VU:R	Criterion 2	
Northern (Barred) Wolf Snake	LC / VU:R	Criterion 2	
Tartar Sand Boa	LC / NT	Criterion 2	

#### Table 8. Species considered to be Priority Biodiversity Features

## 4.3.1 Criterion 1 Threatened habitat

No habitat types or ecosystems were present or identified as being potentially present, that would be considered as priority habitats as such Criterion 1: Threatened Habitat has not been triggered.



#### 4.3.2 Criterion 2 Vulnerable species

### Plant Species

No plant species were recorded which would be considered as Priority Biodiversity Features under PBF Criterion 2.

## Bird Species

White-headed Duck, Pallas's Fish Eagle, Egyptian Vulture, Saker Falcon and Steppe Eagle are listed as Endangered by the IUCN and whilst none of these species meet the thresholds for triggering Critical Habitat, they are all considered to be PBFs. An additional seven bird species that are IUCN Vulnerable are considered to qualify as PBF under Criterion 2 and these are Common Pochard, Eastern Imperial Eagle, Eurasian Griffon Vulture, Bearded Vulture, Little Bustard, Asian Houbara and Great Bustard.

#### Mammal Species

Marbled Polecat are present within and due to its national conservation status qualifies as a Priority Biodiversity Feature under PBF Criterion 2.

## **Reptile Species**

Central Asian Tortoise was the only IUCN Vulnerable species recorded within the Project AoI however a number of other species which are of national conservation concern (VU) are considered to be present and are identified as being PBFs. These are; Boettiger Caspian Toad-headed Agama, Transcaspian Desert Monitor, Black Ocellated Racerunner Indian Gamma (Common Tree) Snake, Afghan Awlheaded Snake, Northern (Barred) Wolf Snake and Tartar Sand Boa.

## 4.3.3 Criterion 3 Significant feature as identified by stakeholders or governments

The Project AOI does not fall within any significant biodiversity features, nor is it within close proximity to nationally protected or internationally designated sites.

# **4.3.4** Criterion 4 Ecological structure and functions that are vital to maintaining the viability of priority biodiversity features

The Project Site does not contain areas of structure or function (e.g., major dispersal or migration corridors) vital for the maintenance of viable populations of Priority Biodiversity Features and as such Criterion 4 has not been triggered.



# 5 MITIGATION AND FUTURE MANAGEMENT

# 5.1 General

Direct impacts from the construction of the Project are likely to be limited to habitat loss within the PV site, although this is loss of modified and degraded habitat, and within the Overhead Line route as well as possible direct impacts on reptile and mammal species during the construction phase of the project.

Operational impacts of the project are likely limited to potential direct impacts on soaring species of birds (vultures and eagles) and as such mitigation measures set out in the ESIA (e.g bird deflectors along whole length of OHL) will be adhered to. Operational monitoring for reptiles and bird carcasses will also be completed along the route of the Overhead Line for a minimum of three years post construction. Due to the presence of PBF bird species the Projects BAP / BMP will set out an adaptive management strategy in case impacts on any PBF bird species are recorded.

Tajikistan Toadhead Agama (IUCN EN) is present within the Project EAAA and whilst it has not been recorded in the Solar PV Site, habitats along the Khaudag Ridge section of the Overhead Line are considered suitable with up to 30 individuals recorded in the same adjacent habitat. This is the only CH qualifying species, , the Project will commit to achieving net gain over the lifespan of the project.

For the bird, mammal and reptile species that qualify as PBFs, the Project is committed to achieve at least no net loss for PBFs over the lifespan of the scheme.

## 5.2 Mitigation and Monitoring

#### 5.2.1 Biodiversity Management Plan (BMP)

All CH qualifying species and PBFs will need to be included in the Biodiversity Management Plan (BMP). The BMP will fully detail all relevant construction mitigation measures (Construction BMP) and habitat restoration and operation mitigation and enhancement measures (Operation BMP) which will be completed during and after the construction period to achieve the objectives of Net Gain for Tajikistan Toadhead Agama and No Net Loss for PBFs.

As a minimum, for the Critical Habitat qualifying species, Tajikistan Toadhead Agama, further preconstruction surveys will be required and if present in working areas, a translocation (taking into account any local permits or restrictions which may be required) away from working areas to a suitable receptor site will also be required.



#### 5.2.2 Biodiversity Monitoring and Evaluation Program (BMEP)

The BMEP should validate the accuracy of predicted impacts and risks to biodiversity values posed by the Project, and the predicted effectiveness of biodiversity management actions and should include the following:

- Baseline: measures of the status of biodiversity values prior to the Project's impacts
- Process: monitoring of the implementation of mitigation measures and management controls
- Outcomes: monitoring of the status of biodiversity values during the life of the project, compared to the baseline.

The BMEP should include a practical set of indicators (metrics) for the biodiversity values requiring mitigation and management. Specific thresholds (e.g. KPIs) should be set for monitoring results that will trigger a need to adapt the management plan(s) to address any deficiencies in performance.

Monitoring of populations of CH and PBF species known to be present on site will be undertaken to ensure that there are no long-term negative impacts as a result of the Project. On-going monitoring and reporting will be completed throughout the construction and operation phases of the Project in accordance with the relevant monitoring plans.



# 6 SUMMARY

Tajikistan Toadhead Agama is the only species that occurs or possibly occurs within the Project AOI that triggers CH due to its global conservation status as well as its global range / population. Although the species was not recorded within the Project Site, habitats at the eastern end of the Overhead Line route are suitable for this species and they were confirmed as present in the same habitat immediately adjacent to the route.

Southern Even-fingered Gecko was assessed against IFC Criterion 1 and EBRD Criterion ii, as this is an IUCN Critically Endangered species, however the threshold for CH was not met and it is likely the thresholds would not be met even if future surveys show that this species is present on the Project Site.

Pre-construction surveys, at appropriate times of the year, will need to be completed to establish presence/absence in proposed works areas and if found to be present in these areas or considered likely to occur in these areas during construction, additional mitigation (e.g. limited translocation to a suitable receptor site) will be required.

There are additional species of reptile and bird and mammal species that are considered to be PBFs and mitigation and monitoring for these species will be included in the BMP and BMEP.

It is considered that the Project has met the requirements as set out in IFC PS6 Paragraph 17 and the measures detailed above will be included in the BMEP and BMP documents. These documents will also set out measures designed to achieve No Net Loss for those species defined as PBFs and Net Gains for the CH qualifying Tajikistan Toadhead Agama.