

Existing Carriageway & Right of Way (RoW)



Sr.	Design (Chainage	Length	Existing Carri	ageway (Mtr)	Existing RoW
No.	From	To	(Mtr)	Left	Right	(Mtr)
1	0+000	0+100	100	5	5	16.3
2	0+100	0+200	100	5	5	16.4
3	0+200	0+300	100	4.9	5	15.9
4	0+300	0+400	100	4.8	4.8	15
5	0+400	0+500	100	4.6	4.7	21.3
6	0+500	0+600	100	4.6	4.7	22.6
7	0+600	0+700	100	4.3	4.3	21.8
8	0+700	0+800	100	4	4.1	21.4
9	0+800	0+900	100	3.8	3.7	21.5
10	0+900	1+000	100	3.7	3.7	21.3
11	1+000	1+100	100	3.6	3.6	18.2
12	1+100	1+200	100	3.6	3.6	14
13	1+200	1+300	100	3.6	3.6	12.1
14	1+300	1+400	100	3.6	3.5	13.3
15	1+400	1+500	100	3.7	3.6	8.5
16	1+500	1+600	100	3.6	3.6	12.1
17	1+600	1+700	100	3.6	3.5	9.3
18	1+700	1+800	100	3.5	3.6	9
19	1+800	1+900	100	(GREENFIELD ARE	EA
20	1+900	2+000	100	(GREENFIELD ARE	EA
21	2+000	2+100	100	(GREENFIELD ARE	EA
22	2+100	2+200	100	(GREENFIELD ARE	EA
23	2+200	2+300	100	(GREENFIELD ARE	EA
24	2+300	2+400	100	(GREENFIELD ARE	EA
25	2+400	2+500	100	(GREENFIELD ARE	EA
26	2+500	2+600	100	(GREENFIELD ARE	EA
27	2+600	2+700	100	(GREENFIELD ARE	EA
28	2+700	2+800	100	(GREENFIELD ARE	EA
29	2+800	2+900	100	(GREENFIELD ARE	EA
30	2+900	3+000	100	(GREENFIELD ARE	EA
31	3+000	3+100	100	3.6	3.6	11.3
32	3+100	3+200	100	3.6	3.6	11.1
33	3+200	3+300	100	3.6	3.6	12.2
34	3+300	3+400	100	4	4	12
35	3+400	3+500	100	4	4	12.5
36	3+500	3+600	100	3.6	3.6	11.2
37	3+600	3+700	100	3.6	3.6	11
38	3+700	3+800	100	3.6	3.6	12
39	3+800	3+900	100	3.2	3.3	9.5
40	3+900	4+000	100	3.3	3.3	12.3
41	4+000	4+100	100	3.1	3.1	11.3





Sr.	Design (Chainage	Length	Existing Carri	ageway (Mtr)	Existing RoW
No.	From	To	(Mtr)	Left	Right	(Mtr)
42	4+100	4+200	100	3.2	3.2	13.1
43	4+200	4+300	100	3	3.1	11.7
44	4+300	4+400	100	3.1	3.1	9.8
45	4+400	4+500	100	3	3.1	9.9
46	4+500	4+600	100	2.8	3	13.9
47	4+600	4+700	100	2.9	3	14.7
48	4+700	4+800	100	2.9	2.9	13
49	4+800	4+900	100	2.8	2.8	12.5
50	4+900	5+000	100	2.8	2.8	11.8
51	5+000	5+100	100	2.8	2.8	9.8
52	5+100	5+200	100	2.8	2.8	12
53	5+200	5+300	100	2.8	2.8	11.9
54	5+300	5+400	100	3	2.8	13.6
55	5+400	5+500	100	2.9	2.9	9
56	5+500	5+600	100	3.1	3.2	12.6
57	5+600	5+700	100	3.2	3.2	14.2
58	5+700	5+800	100	3.3	3.3	13.8
59	5+800	5+900	100	3.3	3.4	13.1
60	5+900	6+000	100	3.4	3.2	12.8
61	6+000	6+100	100	3.3	3.2	13.2
62	6+100	6+200	100	3.2	3.2	13.2
63	6+200	6+300	100	3.2	3.2	13.5
64	6+300	6+400	100	3.2	3.2	13
65	6+400	6+500	100	3.2	3.2	12.2
66	6+500	6+600	100	3.2	3.2	11.5
67	6+600	6+700	100	3.2	3.2	11.3
68	6+700	6+800	100	3	3.1	10.5
69	6+800	6+900	100	3.1	3.1	10.8
70	6+900	7+000	100	3.1	3.1	12
71	7+000	7+100	100	3.1	3.1	11.8
72	7+100	7+200	100	3.1	3.1	12.7
73	7+200	7+300	100	3.1	3.1	10.3
74	7+300	7+400	100	3.1	3.1	9.8
75	7+400	7+500	100	3.1	3.1	12
76	7+500	7+600	100	3.1	3.1	11.9
77	7+600	7+700	100	3.1	3.1	13.6
78	7+700	7+800	100	3.1	3.1	10
79	7+800	7+900	100	3.1	3.1	10.6
80	7+900	8+000	100	3.3	3.1	11.2
81	8+000	8+100	100	3.2	3.3	10.7
82	8+100	8+200	100	3.2	3.3	11.7
83	8+200	8+300	100	3.2	3.3	11.3





Sr.	Design C	Chainage	Length	Existing Carri	ageway (Mtr)	Existing RoW
No.	From	To	(Mtr)	Left	Right	(Mtr)
84	8+300	8+400	100	3.2	3.2	11.4
85	8+400	8+500	100	3.2	3.2	11.9
86	8+500	8+600	100	(REENFIELD ARE	EA
87	8+600	8+700	100	(GREENFIELD ARE	EA
88	8+700	8+800	100	(GREENFIELD ARE	EA
89	8+800	8+900	100	(REENFIELD ARE	EA
90	8+900	9+000	100	(REENFIELD ARE	EA
91	9+000	9+100	100	(GREENFIELD ARE	EA
92	9+100	9+200	100	(GREENFIELD ARE	EA
93	9+200	9+300	100	(GREENFIELD ARE	EA
94	9+300	9+400	100	(GREENFIELD ARE	EA
95	9+400	9+500	100	(GREENFIELD ARE	EA
96	9+500	9+600	100	(GREENFIELD ARE	EA
97	9+600	9+700	100	(GREENFIELD ARE	EA
98	9+700	9+800	100	(GREENFIELD ARE	EA
99	9+800	9+900	100	3	3.1	12.7
100	9+900	10+000	100	3	3.1	12.4
101	10+000	10+100	100	3	3.1	12.2
102	10+100	10+200	100	3	3	12.3
103	10+200	10+300	100	3	3	12
104	10+300	10+400	100	3	3	12.5
105	10+400	10+500	100	3	3	12.9
106	10+500	10+600	100	3	2.9	12.6
107	10+600	10+700	100	3	3	12.7
108	10+700	10+800	100	2.9	3	12.8
109	10+800	10+900	100	3	3	12.8
110	10+900	11+000	100	3	3	13.5
111	11+000	11+100	100	2.8	2.9	13.8
112	11+100	11+200	100	3	3	12.7
113	11+200	11+300	100	3	3	12.8
114	11+300	11+400	100	3	3	13
115	11+400	11+500	100	2.9	3	12.9
116	11+500	11+600	100	3	3	13
117	11+600	11+700	100	3	3	13.3
118	11+700	11+800	100	3	2.8	13.5
119	11+800	11+900	100	3	3	13.6
120	11+900	12+000	100	3 3 13.7		13.7
121	12+000	12+100	100	2.8 3 13.2		
122	12+100	12+200	100	3 3 13.3		
123	12+200	12+300	100	3	2.9	12.3
124	12+300	12+400	100	3	3	12.5
125	12+400	12+500	100	3	3	12.5





Sr.	Design (Chainage	Length	Existing Carri	ageway (Mtr)	Existing RoW
No.	From	To	(Mtr)	Left	Right	(Mtr)
126	12+500	12+600	100	3	3	12.3
127	12+600	12+700	100	2.9	3	11.9
128	12+700	12+800	100	3	3	12.4
129	12+800	12+900	100	3	2.9	12.7
130	12+900	13+000	100	3	2.9	13
131	13+000	13+100	100	3	2.9	13.3
132	13+100	13+200	100	3	2.9	13.5
133	13+200	13+300	100	3	2.9	13.4
134	13+300	13+400	100	3	2.9	12.8
135	13+400	13+500	100	3	2.9	12.7
136	13+500	13+600	100	3	2.9	13
137	13+600	13+700	100	3	2.9	12.8
138	13+700	13+800	100	3	2.9	12.4
139	13+800	13+900	100	3	2.9	12.7
140	13+900	14+000	100	3	2.9	12.2
141	14+000	14+100	100	3	2.9	12.8
142	14+100	14+200	100	3	2.9	12.5
143	14+200	14+300	100	3	2.9	12.1
144	14+300	14+400	100	3	2.9	12.3
145	14+400	14+500	100	3	2.9	12.5
146	14+500	14+600	100	3	2.9	12.9
147	14+600	14+700	100	3	2.9	12.2
148	14+700	14+800	100	3	2.9	12.8
149	14+800	14+900	100	3	2.9	12.8
150	14+900	15+000	100	3	2.9	12.9
151	15+000	15+100	100	3	2.9	12.2
152	15+100	15+200	100	3	2.9	12.3
153	15+200	15+300	100	3	2.9	12.5
154	15+300	15+400	100	3	2.9	12.2
155	15+400	15+500	100	3	2.9	12.5
156	15+500	15+600	100	3	2.9	12.9
157	15+600	15+700	100	3	2.9	12.4
158	15+700	15+800	100	3	2.9	12.5
159	15+800	15+900	100	3	2.9	12.4
160	15+900	16+000	100	3	2.9	12.6
161	16+000	16+100	100	3	2.9	12.3
162	16+100	16+200	100	3	2.9	12.1
163	16+200	16+300	100	3	2.9	11.9
164	16+300	16+400	100	-	-	-
165	16+400	16+500	100	-	-	-
166	16+500	16+600	100	-	-	-
167	16+600	16+700	100	-	-	-





Sr.	Design (Chainage	Length	Existing Carri	ageway (Mtr)	Existing RoW
No.	From	To	(Mtr)	Left	Right	(Mtr)
168	16+700	16+800	100	-	-	-
169	16+800	16+900	100	-	-	-
170	16+900	17+000	100	-	-	11.9
171	17+000	17+100	100	2.8	2.9	11.5
172	17+100	17+200	100	2.8	2.9	11.5
173	17+200	17+300	100	2.8	2.9	11.5
174	17+300	17+400	100	2.8	2.9	11.5
175	17+400	17+500	100	2.8	2.9	11.5
176	17+500	17+600	100	2.8	2.9	-
177	17+600	17+700	100	2.8	2.9	-
178	17+700	17+800	100	2.8	2.9	-
179	17+800	17+900	100	2.8	2.9	11.8
180	17+900	18+000	100	2.8	2.9	12
181	18+000	18+100	100	2.8	2.9	12
182	18+100	18+200	100	2.8	2.9	12
183	18+200	18+300	100	2.8	2.9	12
184	18+300	18+400	100	2.8	2.8	12
185	18+400	18+500	100	2.8	2.8	12
186	18+500	18+600	100	2.8	2.8	12
187	18+600	18+700	100	2.8	2.8	12
188	18+700	18+800	100	2.8	2.8	12
189	18+800	18+900	100	2.8	2.8	12
190	18+900	19+000	100	2.8	2.8	11.2
191	19+000	19+100	100	2.8	2.8	11.2
192	19+100	19+200	100	2.8	2.8	11.2
193	19+200	19+300	100	2.8	2.8	11.2
194	19+300	19+400	100	2.8	2.8	11.2
195	19+400	19+500	100	2.8	2.8	11.2
196	19+500	19+600	100	2.8	2.8	11.2
197	19+600	19+700	100	2.8	2.8	11.6
198	19+700	19+800	100	2.8	2.8	11.6
199	19+800	19+900	100	2.8	2.8	11.6
200	19+900	20+000	100	2.8	2.8	11.6
201	20+000	20+100	100	2.8	2.8	11.6
202	20+100	20+200	100	2.8	2.8	11.6
203	20+200	20+300	100	2.8	2.8	11.6
204	20+300	20+400	100	2.8	2.8	11.6
205	20+400	20+500	100	2.8	2.8	11.6
206	20+500	20+600	100	2.8	2.8	11.6
207	20+600	20+700	100	2.8	2.8	12.6
208	20+700	20+800	100	2.8	2.8	12.2
209	20+800	20+900	100	2.8	2.8	12





Sr.	Design (Chainage	Length	Existing Carri	ageway (Mtr)	Existing RoW
No.	From	To	(Mtr)	Left	Right	(Mtr)
210	20+900	21+000	100	2.8	2.8	12.7
211	21+000	21+100	100	2.8	2.8	12.6
212	21+100	21+200	100	2.8	2.8	12.8
213	21+200	21+300	100	2.8	2.8	11.4
214	21+300	21+400	100	2.8	2.8	11.6
215	21+400	21+500	100	2.8	2.8	11.6
216	21+500	21+600	100	2.8	2.8	11.6
217	21+600	21+700	100	2.8	2.8	11.6
218	21+700	21+800	100	2.8	2.8	11.6
219	21+800	21+900	100	2.8	2.8	11.6
220	21+900	22+000	100	2.8	2.8	11.6
221	22+000	22+100	100	2.8	2.8	11.6
222	22+100	22+200	100	2.8	2.8	11.6
223	22+200	22+300	100	2.8	2.8	11.6
224	22+300	22+400	100	2.8	2.8	11.6
225	22+400	22+500	100	2.8	2.8	11.6
226	22+500	22+600	100	2.8	2.8	11.6
227	22+600	22+700	100	2.8	2.8	11.6
228	22+700	22+800	100	2.8	2.8	11.6
229	22+800	22+900	100	2.8	2.8	11.6
230	22+900	23+000	100	2.8	2.8	11.6
231	23+000	23+100	100	2.8	2.8	11.6
232	23+100	23+200	100	2.8	2.8	11.6
233	23+200	23+300	100	2.8	2.8	11.6
234	23+300	23+400	100	2.8	2.8	11.6
235	23+400	23+500	100	2.8	2.8	11.6
236	23+500	23+600	100	3	3	11.6
237	23+600	23+700	100	3	3	11.6
238	23+700	23+800	100	3	3	11.6
239	23+800	23+900	100	3	3	11.6
240	23+900	24+000	100	3	3	11.6
241	24+000	24+100	100	3	3	11.6
242	24+100	24+200	100	3	3	11.6
243	24+200	24+300	100	3	3	11.6
244	24+300	24+400	100	3	3	11.6
245	24+400	24+500	100	3	3	11.6
246	24+500	24+600	100	3	3	11.6
247	24+600	24+700	100	3	3	12
248	24+700	24+800	100	3	3	12
249	24+800	24+900	100	3	3	12
250	24+900	25+000	100	3	3	12
251	25+000	25+100	100	3	3	12





Sr.	Design (Chainage	Length	Existing Carri	ageway (Mtr)	Existing RoW
No.	From	To	(Mtr)	Left	Right	(Mtr)
252	25+100	25+200	100	3	3	12
253	25+200	25+300	100	3	3	12
254	25+300	25+400	100	3	3	12
255	25+400	25+500	100	3	3	12
256	25+500	25+600	100	3	3	12
257	25+600	25+700	100	3	3	12
258	25+700	25+800	100	3	3	12
259	25+800	25+900	100	3	3	12
260	25+900	26+000	100	3	3	12
261	26+000	26+100	100	3	3	12
262	26+100	26+200	100	3	3	12
263	26+200	26+300	100	3	3	12
264	26+300	26+400	100	3	3	12
265	26+400	26+500	100	2.7	2.7	11.4
266	26+500	26+600	100	2.7	2.7	11.4
267	26+600	26+700	100	2.7	2.7	11.4
268	26+700	26+800	100	2.7	2.7	11.4
269	26+800	26+900	100	2.7	2.7	11.4
270	26+900	27+000	100	2.7	2.7	11.4
271	27+000	27+100	100	2.7	2.7	11.4
272	27+100	27+200	100	2.7	2.7	11.4
273	27+200	27+300	100	2.7	2.7	11.4
274	27+300	27+400	100	2.7	2.7	11.4
275	27+400	27+500	100	2.7	2.7	11.4
276	27+500	27+600	100	2.7	2.7	11.4
277	27+600	27+700	100	2.7	2.7	11.4
278	27+700	27+800	100	2.7	2.7	11.4
279	27+800	27+900	100	2.7	2.7	11.4
280	27+900	28+000	100	2.7	2.7	11.4
281	28+000	28+100	100	2.7	2.7	11.4
282	28+100	28+200	100	2.6	2.6	11.4
283	28+200	28+300	100	2.6	2.6	11.3
284	28+300	28+400	100	2.6	2.6	11.3
285	28+400	28+500	100	2.6	2.6	11.3
286	28+500	28+600	100	2.6	2.6	11.3
287	28+600	28+700	100	2.6	2.6	11.3
288	28+700	28+800	100	2.6	2.6	11.3
289	28+800	28+900	100	2.6	2.6	11.3
290	28+900	29+000	100	2.6	2.6	11.3
291	29+000	29+100	100	2.6	2.6	11.3
292	29+100	29+200	100	2.6	2.6	11.3
293	29+200	29+300	100	2.6	2.6	11.3





Sr.	Design (Chainage	Length	Existing Carri	ageway (Mtr)	Existing RoW
No.	From	To	(Mtr)	Left	Right	(Mtr)
294	29+300	29+400	100	2.6	2.6	11.3
295	29+400	29+500	100	2.6	2.6	11
296	29+500	29+600	100	2.6	2.6	11
297	29+600	29+700	100	2.6	2.6	11
298	29+700	29+800	100	2.6	2.6	11
299	29+800	29+900	100	2.6	2.6	11
300	29+900	30+000	100	2.6	2.6	11
301	30+000	30+100	100	2.6	2.6	11
302	30+100	30+200	100	2.7	2.6	11
303	30+200	30+300	100	2.7	2.6	11
304	30+300	30+400	100	2.7	2.6	11
305	30+400	30+500	100	2.7	2.6	11
306	30+500	30+600	100	2.7	2.6	11
307	30+600	30+700	100	2.7	2.6	11
308	30+700	30+800	100	2.7	2.6	11
309	30+800	30+900	100	2.7	2.6	11
310	30+900	31+000	100	2.7	2.6	11
311	31+000	31+100	100	2.7	2.6	11
312	31+100	31+200	100	2.7	2.6	11
313	31+200	31+300	100	2.7	2.6	11
314	31+300	31+400	100	2.7	2.6	11
315	31+400	31+500	100	2.7	2.6	11
316	31+500	31+600	100	2.7	2.6	11
317	31+600	31+700	100	2.7	2.6	11
318	31+700	31+800	100	2.7	2.6	11
319	31+800	31+900	100	2.7	2.6	11
320	31+900	32+000	100	2.7	2.6	11
321	32+000	32+100	100	2.7	2.6	11.4
322	32+100	32+200	100	2.7	2.6	11.4
323	32+200	32+300	100	2.7	2.6	11.4
324	32+300	32+400	100	2.7	2.6	11.4
325	32+400	32+500	100	2.7	2.6	11.4
326	32+500	32+600	100	2.7	2.6	11.4
327	32+600	32+700	100	2.6	2.6	11.4
328	32+700	32+800	100	2.6	2.6	11.4
329	32+800	32+900	100	(GREENFIELD ARE	EA
330	32+900	33+000	100	(GREENFIELD ARE	EA
331	33+000	33+100	100	(GREENFIELD ARI	EA
332	33+100	33+200	100	2.6	2.6	11.4
333	33+200	33+300	100	2.6	2.6	11.4
334	33+300	33+400	100	2.6	2.6	11.4
335	33+400	33+500	100	2.6	2.6	11.4





No. From To (Mtr) Left Right 336 33+500 33+600 100 2.6 2.6 337 33+600 33+700 100 2.7 2.7 338 33+700 33+800 100 2.7 2.7	(Mtr) 11.4 11.4 11.6 11.6
337 33+600 33+700 100 2.7 2.7	11.4 11.6
	11.6
338 33+700 33+800 100 2.7 2.7	
	11.6
339 33+800 33+900 100 2.7 2.7	11.0
340 33+900 34+000 100 2.7 2.7	11.6
341 34+000 34+100 100 2.7 2.7	11.6
342 34+100 34+200 100 2.7 2.7	11.6
343 34+200 34+300 100 2.7 2.7	11.6
344 34+300 34+400 100 2.7 2.7	11.6
345 34+400 34+500 100 2.7 2.7	11.6
346 34+500 34+600 100 2.7 2.7	11.6
347 34+600 34+700 100 2.7 2.7	11.6
348 34+700 34+800 100 2.7 2.7	11.6
349 34+800 34+900 100 2.7 2.7	11.6
350 34+900 35+000 100 2.7 2.7	11.6
351 35+000 35+100 100 2.7 2.7	11.6
352 35+100 35+200 100 2.7 2.7	11.6
353 35+200 35+300 100 2.6 2.6	11.6
354 35+300 35+400 100 2.6 2.6	11.6
355 35+400 35+500 100 2.6 2.6	11.6
356 35+500 35+600 100 2.6 2.6	12
357 35+600 35+700 100 2.6 2.6	12
358 35+700 35+800 100 2.5 2.6	12
359 35+800 35+900 100 2.5 2.6	12
360 35+900 36+000 100 2.5 2.6	12
361 36+000 36+100 100 2.5 2.6	11.4
362 36+100 36+200 100 2.5 2.6	11.4
363 36+200 36+300 100 2.5 2.6	11.4
364 36+300 36+400 100 GREENFIELD AREA	
365 36+400 36+500 100 GREENFIELD AREA	
366 36+500 36+600 100 GREENFIELD AREA	
367 36+600 36+700 100 GREENFIELD AREA	
368 36+700 36+800 100 GREENFIELD AREA	
369 36+800 36+900 100 GREENFIELD AREA	
370 36+900 37+000 100 GREENFIELD AREA	
371 37+000 37+100 100 GREENFIELD AREA	
372 37+100 37+200 100 GREENFIELD AREA	
373 37+200 37+300 100 GREENFIELD AREA	
374 37+300 37+400 100 GREENFIELD AREA	
375 37+400 37+500 100 GREENFIELD AREA	
376 37+500 37+600 100 2.5 2.6	11.5
377 37+600 37+700 100 2.6 2.6	11.5





Sr.	Design (Chainage	Length	Existing Carr	iageway (Mtr)	Existing RoW
No.	From	To	(Mtr)	Left	Right	(Mtr)
378	37+700	37+800	100	2.6	2.6	11.5
379	37+800	37+900	100	2.6	2.6	11.5
380	37+900	38+000	100	2.6	2.6	11.5
381	38+000	38+100	100	2.6	2.6	11.5
382	38+100	38+200	100	2.6	2.6	11.5
383	38+200	38+300	100	2.6	2.6	11.5
384	38+300	38+400	100	2.6	2.6	11.5
385	38+400	38+500	100	2.6	2.7	11.5
386	38+500	38+600	100	2.6	2.7	11.5
387	38+600	38+700	100	2.6	2.7	11.5
388	38+700	38+800	100	2.6	2.7	11.2
389	38+800	38+900	100	2.6	2.7	11.2
390	38+900	39+000	100	2.6	2.7	11.2
391	39+000	39+100	100	2.6	2.7	11.2
392	39+100	39+200	100	2.6	2.7	11.2
393	39+200	39+300	100	2.6	2.7	11.2
394	39+300	39+400	100	2.6	2.7	11.2
395	39+400	39+500	100	2.6	2.7	11.2
396	39+500	39+600	100	2.6	2.7	11.2
397	39+600	39+700	100	2.6	2.7	11.2
398	39+700	39+800	100	2.6	2.7	11.2
399	39+800	39+900	100	2.6	2.7	11.2
400	39+900	40+000	100	2.6	2.7	11.2
401	40+000	40+100	100	2.6	2.7	11.2
402	40+100	40+200	100	2.6	2.7	11.2
403	40+200	40+300	100	2.6	2.7	11.2
404	40+300	40+400	100	2.6	2.7	11.2
405	40+400	40+500	100	2.6	2.7	11.2
406	40+500	40+600	100	2.6	2.7	11.2
407	40+600	40+700	100	2.6	2.7	11.2
408	40+700	40+800	100	2.6	2.7	11.2
409	40+800	40+900	100	2.6	2.7	11.2
410	40+900	41+000	100	2.6	2.7	11.2
411	41+000	41+100	100	2.6	2.7	11.2
412	41+100	41+200	100	2.6	2.7	11.2
413	41+200	41+300	100	2.6	2.7	11.2
414	41+300	41+400	100	2.6	2.7	11.2
415	41+400	41+500	100	2.6	2.7	11.2
416	41+500	41+600	100	2.6	2.7	11.2
417	41+600	41+700	100	2.6	2.7	11.2
418	41+700	41+800	100	2.6	2.7	11.2
419	41+800	41+900	100	2.6	2.7	11.2





Sr.	Design (Chainage	Length	Existing Carri	ageway (Mtr)	Existing RoW
No.	From	To	(Mtr)	Left	Right	(Mtr)
420	41+900	42+000	100	2.6	2.7	11.2
421	42+000	42+100	100	2.6	2.7	11.2
422	42+100	42+200	100	2.6	2.7	11.2
423	42+200	42+300	100	2.6	2.7	11.2
424	42+300	42+400	100	2.6	2.7	11.2
425	42+400	42+500	100	2.6	2.7	11.2
426	42+500	42+600	100	2.6	2.7	11.2
427	42+600	42+700	100	2.6	2.7	11.2
428	42+700	42+800	100	2.6	2.7	11.2
429	42+800	42+900	100	2.6	2.7	11.2
430	42+900	43+000	100	2.6	2.7	11
431	43+000	43+100	100	2.6	2.7	11
432	43+100	43+200	100	2.6	2.7	11
433	43+200	43+300	100	2.6	2.7	11
434	43+300	43+400	100	2.6	2.7	11
435	43+400	43+500	100	2.6	2.7	11
436	43+500	43+600	100	2.6	2.7	11
437	43+600	43+700	100	2.6	2.7	11.1
438	43+700	43+800	100	2.6	2.7	11.1
439	43+800	43+900	100	2.6	2.7	11.1
440	43+900	44+000	100	2.6	2.7	11.1
441	44+000	44+100	100	2.6	2.7	11.1
442	44+100	44+200	100	2.6	2.7	11.1
443	44+200	44+300	100	2.6	2.7	11.1
444	44+300	44+400	100	2.6	2.7	11.1
445	44+400	44+500	100	2.6	2.7	11.1
446	44+500	44+600	100	2.6	2.7	11.1
447	44+600	44+700	100	2.6	2.7	11.1
448	44+700	44+800	100	2.6	2.7	11.1
449	44+800	44+900	100	2.6	2.7	11.1
450	44+900	45+000	100	2.6	2.7	11.1
451	45+000	45+100	100	2.6	2.7	11.1
452	45+100	45+200	100	2.6	2.7	11.1
453	45+200	45+300	100	(GREENFIELD ARE	EΑ
454	45+300	45+400	100	(GREENFIELD ARE	EΑ
455	45+400	45+500	100	(GREENFIELD ARE	EA
456	45+500	45+600	100	2.7	2.7	11.5
457	45+600	45+700	100	2.7	2.7	11.5
458	45+700	45+800	100	2.7	2.7	11.5
459	45+800	45+900	100	2.7	2.7	11.5
460	45+900	46+000	100	2.7	2.7	11.5
461	46+000	46+100	100	2.7	2.7	11.5



Consultancy Services for Preparation of Detailed Project Report for Improvement and Upgradation of SH & MDRs under Axom Mala – Moran to Disang Kinar Bangali – A30_1 (L:46.598 Km) District: Charaideo & Dibrugarh – Social Impact Assessment & Resettlement Action Plan Report (Draft)



Sr.	Design (Chainage	Length	Existing Carri	ageway (Mtr)	Existing RoW
No.	From	To	(Mtr)	Left	Right	(Mtr)
462	46+100	46+200	100	2.7	2.7	11.5
463	46+200	46+300	100	2.7	2.7	11.5
464	46+300	46+400	100	2.7	2.7	11.5
465	46+400	46+500	100	2.7	2.7	11.5
466	46+500	46+598	98	2.7	2.7	11.5
		TOTAL	46598			





Typical Cross Sections



Sr. No.	Chair	nage	Length (m)	Proposed carriage way (m)	Pav should		Drai	n(m)		ility dor(m)	TCS	Remark	PROW (m)	PR.Road Type
	From	To		CW	Left	Right	Left	Right	Left	Right				
1	0+000	1+820	1820	7	1.5	1.5	1.5	1.5	1	1	I	Built-up Area	20	BT
2	1+820	3+030	1210			RO	В					Out of Scope		
3	3+030	8+550	5520	7	1.5	1.5	1	1	1	1	II	Open Area	20	BT
4	8+550	9+800	1250	7	1.5	1.5	1	1	1	1	III	Open Area	20	BT
5	9+800	13+150	3350	7	1.5	1.5	1	1	1	1	II	Open Area	20	BT
6	13+150	13+500	350	7	1.5	1.5	1	1	1	1	II	Open Area	20	BT
7	13+500	14+600	1100	7	1.5	1.5	1	1	1	1	II	Open Area	20	BT
8	14+600	15+050	450	7	1.5	1.5	1	1	1	1	II	Open Area	20	BT
9	15+050	15+100	50			Brid	lge						50	
10	15+100	15+450	350	7	1.5	1.5	1	1	1	1	II	Open Area	20	BT
11	15+450	15+750	300	7	1.5	1.5	1	1	1	1	III	Open Area	20	BT
12	15+750	16+400	650	7	1.5	1.5	1	1	1	1	II	Open Area	20	BT
13	16+400	16+950	550	7	1.5	1.5	1	1	1	1	III	Open Area	20	BT
14	16+950	17+250	300	7	1.5	1.5	1	1	1	1	II	Open Area	20	BT
15	17+250	18+150	900	7	1.5	1.5	1	1	1	1	III	Open Area	20	BT
16	18+150	20+150	2000	7	1.5	1.5	1	1	1	1	II	Open Area	20	BT
17	20+150	20+650	500	7	1.5	1.5	1	1	1	1	II	Open Area	20	BT
18	20+650	24+000	3350	7	1.5	1.5	1	1	1	1	II	Open Area	20	BT
19	24+000	24+600	600	7	1.5	1.5	1	1	1	1	II	Open Area	20	BT
20	24+600	26+536	1936	7	1.5	1.5	1.5	1.5	1	1	I	Built-up Area	20	BT
21	26+536	29+600	3064	7	1.5	1.5	1	1	1	1	II	Open Area	20	BT
22	29+600	29+900	300	7	1.5	1.5	1	1	1	1	II	Open Area	20	BT
23	29+900	32+550	2650	7	1.5	1.5	1	1	1	1	II	Open Area	20	BT
24	32+550	33+110	560	7	1.5	1.5	1	1	1	1	III	Open Area	20	BT



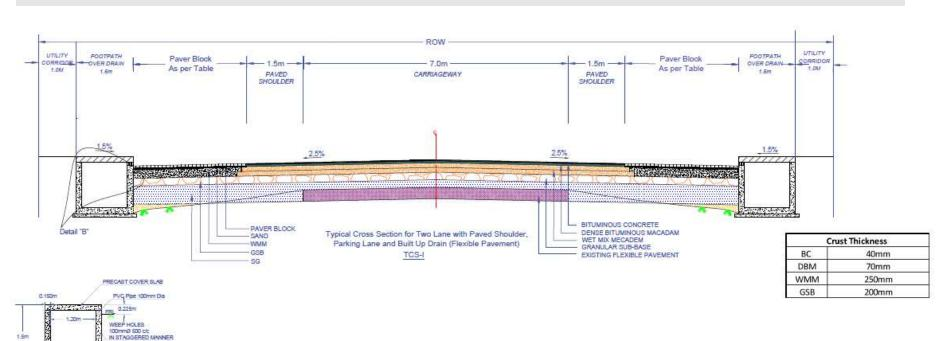
Consultancy Services for Preparation of Detailed Project Report for Improvement and Upgradation of SH & MDRs under Axom Mala – Moran to Disang Kinar Bangali – A30_1 (L:46.598 Km) District: Charaideo & Dibrugarh – Social Impact Assessment & Resettlement Action Plan Report (Draft)



Sr. No.	Chai	nage	Length (m)	Proposed carriage way (m)	Pav should		Drai	in(m)		llity lor(m)	TCS	Remark	PROW (m)	PR.Road Type
	From	To		CW	Left	Right	Left	Right	Left	Right				
25	33+110	33+510	400	7	1.5	1.5	1	1	1	1	II	Open Area	20	ВТ
26	33+510	35+200	1690	7	1.5	1.5	1	1	1	1	II	Open Area	20	ВТ
27	35+200	36+540	1340	7	1.5	1.5	1.5	1.5	1	1	I	Builtup Area	18	ВТ
28	36+540	36+600	60	7	1.5	1.5	1	1	1	1	III	Open Area	20	ВТ
29	36+600	38+950	2350	7	1.5	1.5	1	1	1	1	II	Open Area	20	ВТ
30	38+950	39+800	850	7	1.5	1.5	1	1	1	1	II	Open Area	20	ВТ
31	39+800	40+300	500	7	1.5	1.5	1	1	1	1	II	Open Area	20	ВТ
32	40+300	42+850	2550	7	1.5	1.5	1	1	1	1	II	Open Area	20	ВТ
33	42+850	42+900	50	7	1.5	1.5	1	1	1	1	II	Open Area	20	ВТ
34	42+900	44+500	1600	7	1.5	1.5	1	1	1	1	II	Open Area	20	ВТ
35	44+500	44+650	150	7	1.5	1.5	1	1	1	1	II	Open Area	20	BT
36	44+650	45+200	550	7	1.5	1.5	1	1	1	1	II	Open Area	20	BT
37	45+200	45+700	500	7	1.5	1.5	1	1	1	1	III	Open Area	20	BT
38	45+700	46+581	881	7	1.5	1.5	1	1	1	1	II	Open Area	20	BT
		Total	46581											



TCS TYPE-I






Detail "B"

Consultancy Services for Preparation of Detailed Project Report for Improvement and Upgradation of SH & MDRs under Axom Mala – Moran to Disang Kinar Bangali – A30_1 (L:46.598 Km) District: Charaideo & Dibrugarh – Social Impact Assessment & Resettlement Action Plan Report (Draft)

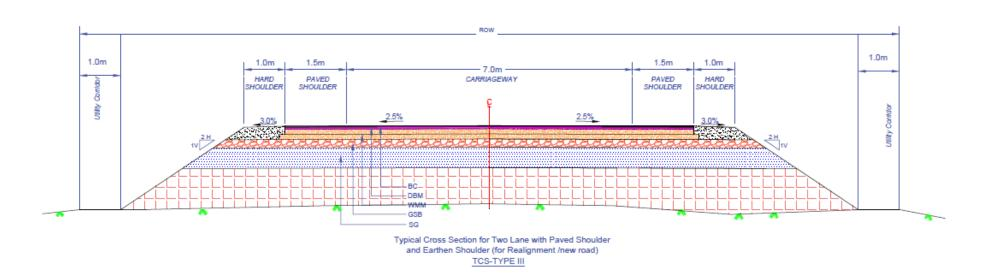








TCS TYPE-III



	Crust Thickness
BC	40mm
DBM	70mm
WMM	250mm
GSB	200mm





Questionnaire for Collecting Information







		Pa	art – A	- Ce	ensus	s Sı	urv	ey (Quest	ionn	aire					
Date														14-		
Date	2	0 2 0	st	ructu	re ID N	lo.		\vdash	Τ,	/Illage	ID.		5	lde	Nun	ber
								_	_							
Chainag		_	Hou	-cabe	-tellin i	No.		<u> </u>	_ \	/Illage	ID		S	lde	Nun	ber
Start	Er	d	по	Jsend	old ID I	NO.										
								_		_						
Name of Project																
Name of Agency																
Name of Investig	gator															
Supervisor Name	9															
Respondent Nan	ne (One	that can	Provide	the r	maximu	um	Info	rmat	ion							
about the family)																
Name of Owner of	of Land/	Property	/Structur	9												
Father Name of 0	Owner o	f Land/P	roperty/8	truct	ure											
Address, Phone	Number	and LA	IDMARK													
Name of the Pres	sent Lan	d/Proper	ty/Struc	ture I	Holderi	/Occ	uple	ır								
Father Name of t			•				_		pler							
Address, Phone	Number	and LA	IDMARK													
If Tenant; Name,	Addres	and Pi	none Nur	nber	of the	Own	ner									
ID Proof (AADHA Licence, any ON				er Id,	PANC	Card,	, Dri	ving								
Year of Construc	ction															
Type of Construc	ction															
No. of years in th	ne Settle	ment														
Year of Establish	nment								\neg							
Whether License	d by Mu	nicipal (orporati	on					\neg							
Usage of Structu									$\neg \uparrow$							
Type & Nature of		,							-							-
Type a matare of																
Type of the Use																
Residential	1	Comn	nerdal			2	Re	sider	ntial cun	Comr	nerdal	П	3			
Open Land/Plot	4	Planta	ation/ Orc	hard		5	Gr	avey	ard				6	Г	No of St	orevs
Educational Prope	erty 7	PHC/	Hosp./Dis	pens	ary.	8	Ind	lustri	al			\neg	9	\vdash	G	1
Mazar	10	Temp	le			11	Ма	sjid				\neg	12	-		$\overline{}$
Church	13	Shrine	9						Commu			\neg			G+1	2
Agriculture	16	Waste	e/ Grazing	ı/ Bar					yat/Gov (specify			\dashv	15 99	L	G+2	3
A. IDENTIFICA	ATION															
A.1 General Ider	nțificatio	n.														
State		Dist	rict			В	ock	Pan	chayat				Town	WVIII:	age	
A.2 Type of Prop	perty															
Private	Gover	nment			Trust				Comn	•			O	thers		
1		2			3				4		<u> </u>			5		
A.3 Ownership Owner 1 T	enant		.3.1 sholder	1	Encre	oach	пег	2	Squa	tter	3	Sha		4	Other	5
A.3.2 IMPACT OF		nd only	т.	Sti	ructure	9	2		·		Structu			\vdash	3	-





OI	lities on the P					1	1			55			
SI. No	Ut	ilities	T	otal I	mpacted	SI.No		Utilities		To	tal	Impa	cte
1.	Trees		- 1	otal I	Inpacted	8.	Cattle Si	ned			tai	impo	010
2.	Dug wells					9		ipply pipeli	ne		-		
3.	Tube wells			- 1	-	10		y/Compou			-		
4.	Lift Irrigation	n Points	- 4		-	11	Barbed v	wire fence		4.5	50		
5.	Water Tap	1 1 111		-	-	12	Pond				- *		
6.	Water Tank			4.		13	Others (Specify)		- 18	- 0		
7.	Hand Pump)		34	3	1				- 8	- 33		
A.5 Wh	at are the typ	es of trees	s that are	likely to	be affect	ted		93					
Tre/N													
No		3		-			3		- 8			58.	
1. Coco	onut, 2. Banar	na, 3. Bete	l nut, 4. N	leem, 5.	Bamboo,	6. Babo	ol, 7. Mang	go, 9. Other	s (spe	cify).		9	
RIAS	SET DETAILS									30.755			
	ow old is the		2				0/						
				from th	n eta ieture	3							
	n the Year sin			100000000000000000000000000000000000000	***************************************		9.00		Ť		•		
B.1.2 N	lature of struc	ture:	Movabl	е	1		Imr	novable	٠,		2		
B.1.3 M	Market value	of the stru	cture (Ap	prox.):									
B.1.4 LIVELII	IMPACT ON		Yes	Sir .	1	No	Ĭ		2	2			
If Yes,	teratory:		Losin	-	1	Losing	-	20023 22700 237	Busin		3	3	
B.1.5 N	leasurement (Business d: (In mts		15	Rent		space	and inc	ome	6		
L	ength:	W	Vidth:		Are	ea:	Di	stance	-	2002	1	14-20	
Total		Total	TO SECURE	es 12	ACCOUNT.	yene		n Centre		tart inage	١.,	End Chaina	
Total	Affected	Total	Affect	ed	Total	Affect	ed	Line:	Cita	mage	3	CHaine	ige
B.1.6 N	leasurement (of the Stru	cture: (In	mts.)	3	20	- 1		9		ØS		
L	ength:	W	Vidth:		Are		Di	stance		art		End	
Total	Affected	Total	Affect	ed	Total / A			n Centre Line:	1000	inage	1	Chaina	
	200000000000000000000000000000000000000	COLUMN TEA	3000000	5100 K		No.		Line.	8	111	6		
B.1.7	Is the remaini	ng part of t	the Structi	re suffic	cient to cor	ntinue to I	Live / do bu	ısiness		Yes	1	No	2
B.1.8	Migration duri	ing rainy se	eason	3. Y	es- (If yes	please m	ention) Loc	ation/ Survi	ival/ Du	ration/	Need	ds are	
alecentre'	1. Yes				ken care b								
	2. No												
D 4 2		oward were			Marian Maria	CALLED THE CO.		501 - CONT	vacor.				
B.1.9	After the rainy							area- Yes;	NO				
	return back to	ine same	area					in- Yes; No struction- Y	es No				
							nouse con s are mana		us, NO				
- 1	pology of the	Structura						3.03 -					
B2 Tyr	Joingy of the	ou detaile:	<u> </u>	emi-	f	5560	Ť	2002	- 20	9	Ť	129	
a project de la	DOPORT	Temporary 1				2		Perr	nanent	t		3	
a project de la	porary	113	Perm	*******									
a project de la	porary Roof	11	Pern		Vall			Boundar	у		88	No o	
Tem	Roof	45	400	1	Section 1		Brick	Boundar	T)			Roon	
Tem	Roof	1	Brick	١	1		Brick Barbed Wi		1		-		
Tem RCC/R Thatche	Roof	1 2	Brick Wood	1	1 2	9 1)	Barbed Wi		1 2				
Tem RCC/R Thatche Mud	Roof BC ed	1 2 3	Brick Wood Mud	l Plastic	1 2 3		Barbed Wi Wood		1 2 3				
a project de la	Roof BC ed	1 2	Brick Wood	l Plastic	1 2		Barbed Wi		1 2				





		usilicas	are yo	u do	ing, In c	ase	of com	mercia	l use?							
1.000	Stall			_			Shop			- 1	15.	Blacks	smith			
2. Groc	ery/Gene	ral/Kirana	Store	1 10	9. Ed	luca	tional In	stitution	1	-	16.	Butch	er/mea	t		
-10	tables/ Fr			100	10. Ho	tel/	Restaura	ant Mote	el	-	17.	Barbe	r Shop			
-	/Garment			100	11. El	ectri	ical		aud.		18.		ine Sho			
5. Tailo	rshop	200		100	12 Fu	mit	ure			- 10	19	Wine				
200	Cigarette	Shop		100	13 Pe	trol	Pump			-	20		- 000000	copy sh	OD	
12.0	ge//Lubric		n	_	2000	2000	crafts			-	99.	A		ease sp	30.5	
			5/0	1.70												
B.3.1 – Ow	The second second second		0			8	Yes		1			No	6)	1	2	
B.3.2 – If N B.3.3 - Hov				mnle	wed2											
B.3.4 When			-	_	-	1		-	istance	in Km	e from	n curre	nt locat	ion		
(Residentia						0	utside V					Village			t Requ	red
location?	0.00150000000	William Callant		10000	200	_		1				2			3	
B.3.5 Do y	ou have a	alternativ	e land/s	truct	ure?	2	Yes	Ĭ	1			No	T.		2	
	Land	************			Struct	ure	ii .					Plac	e			
		1 11//	- 10					3								
B.4. AGR	Contract Contract	Was constituted	727.057.00	d		1	- Yes /	2 – No		(01	y In a	icres)				
Type of lan			100000000000000000000000000000000000000	Yer	minatod	2 .	Waste			3	**********	204000	if _v)			
	(A)	Irrigated	12925	****	rrigated	-5				200	-	r (Speci	пуј			
B.4.2 Do y	a. T	100	10050.000	on received	1	- Yes /	0.0000000		36	55 (2:00-00	acres)	0.4807				
Type of lan	And the first of t						Othe	r (Speci	ify)							
B.4.3 Dura	tion of le	ase						B.4.4.	Amoun	t of Le	ease					
B.4.5 For h	ow many	y years y	ou/you	r and	cestors	are	cultivat	ing thi	s land	(no	s. in	years)			ore.	
B.4.6 Crop Grown	1.	Paddy	2. Ma	aize	3. B	ajra	4	Jowar	5. WI	heat	6. E	Barley	ev / Hamboo			hei
	4	- 3			3		36		13		3		2		(Spe	city
Qty per ac	re	9	((2)	V		43 C						(Spe	city
	26	aricultu	ral land	i oni	v. is the	ren	maining	part of	land is	viable		107	6	T		
In case of	Loss of a		ral land	i onl	y, is the	ren	maining	part of	land is	viable		Yes	1	No		2
In case of	Loss of a	ion?		i oni	y, is the	ren	naining	part of	land is	viable		107	6	No		
Qty per ac In case of to continu B4.7: LIVE TYPE	Loss of a e cultivat STOCK D	ion?				ren	***********	part of Goat	8700-870-800	viabl o		107	1	No		
In case of to continue B4.7: LIVE TYPE	Loss of a e cultivat STOCK D	ion? DETAILS				2,0502	***********		8700-870-800	10010000		Yes	1	No		
In case of to continu B4.7: LIVE TYPE Nos.	Loss of a	ion? DETAILS Pig	Buf			2,0502	***********		8700-870-800	10010000		Yes	1	No		
In case of to continu B4.7: LIVE TYPE Nos.	Loss of a e cultivat STOCK D	DETAILS DETAILS	Buf		Sł	neep) (Fi	10010000		Yes	1 try		Other	2
In case of to continu B4.7: LIVE TYPE Nos.	Loss of a e cultivat STOCK D	DETAILS DETAILS	Buf		Sł	2,0502) (8700-870-800	10010000		Yes	1 try			2
In case of to continu B4.7: LIVE TYPE Nos.	Loss of a e cultivat STOCK D	DETAILS DETAILS	Buf		Sł	neep) (Fi	10010000		Yes	1 try		Other	2
In case of to continu B4.7: LIVE	Loss of a e cultivat STOCK D	DETAILS DETAILS	Buf S Hindu		St	uslii) (Fis	10010000		Yes Pouli	1 try		Other	2 ecif
In case of to continue B4.7: LIVE TYPE Nos. C.1. HOU: C.1.1. Religi	Loss of a e cultivat STOCK D	DETAILS DETAILS	Buff S Hindu 1 ST		St	uslii 2 SC) (Sikh 3 OBC	10010000		Yes Pouli Christ 4 Gene	1 try		Other ers (spe	2 ecif
In case of to continue B4.7: LIVE TYPE Nos. C.1. HOU: C.1.1. Relie	Loss of a e cultivat STOCK D	DETAILS DETAILS	Buff S Hindu 1 ST	falo	St	uslii 2 SC	D (Sikh	10010000		Yes Poult Christ	1 try		Other	2 ecif
In case of to continue B4.7: LIVE TYPE Nos. C.1. HOU: C.1.1. Relie C.1.2. Soci	Loss of a e cultivat STOCK E SEHOLD gion	DETAILS DETAILS Name	Buff S Hindu 1 ST 1 e of Tri	falo	Sh M	uslii 2 SC 2	m		Sikh 3 OBC	10010000		Pouli Christ 4 Gene	1 try	Othe	Other ers (spe	2 ecif
In case of to continue B4.7: LIVE TYPE Nos. C.1. HOU: C.1.1. Religion Category C.1.3. Moti	Loss of a e cultivat STOCK E SEHOLD gion	DETAILS DETAILS Name	Buff S Hindu 1 ST 1 e of Tri	falo	Sh M	uslii 2 SC 2 Ban	m m ip:		Sikh 3 OBC 3	10010000		Poult Christ 4 Gene 4 Englis	1 try	Othe	Other Others 9 Others 9	2 ecif
In case of to continue B4.7: LIVE TYPE Nos. C.1. HOU: C.1.1. Relie C.1.2. Soci Category C.1.3. Moti Tongue	SEHOLD gion	DETAILS Pig DETAILS Nam A	Buff S Hindu 1 ST 1 e of Tri	falo	M M	uslii 2 SC 2	m m ip:		Sikh 3 OBC	10611400		Pouls Christ 4 Gene 4 Englis	1 try	Othe	Other ers (spe	2 ecif
In case of to continue B4.7: LIVE TYPE Nos. C.1. HOU: C.1.1. Relie C.1.2. Soci Category C.1.3. Moti Tongue C.1.4 Whele C.1.4 W	SEHOLD glon	DETAILS Pig DETAILS Nam A	Buff S Hindu 1 ST 1 e of Tri	ibal/E	M M	uslii 2 SC 2 Ban	m m ip:		Sikh 3 OBC 3	10611400	e	Yes Poult Christ 4 Gene 4 Englis 4	1 try	Othe	Other Others 9 Others 9	2 ecif
In case of to continue B4.7: LIVE TYPE Nos. C.1. HOU: C.1.1. Religion C.1.2. Soci Category C.1.3. Moti Tongue C.1.4 Wheel Headed House C.1.4 Wheel	Loss of a e cultivat STOCK E	DETAILS Pig DETAILS Nam A	Buff S Hindu 1 ST 1 e of Tri	ibal/E	M M	uslii 2 SC 2 Ban	m m ip:		Sikh 3 OBC 3	10611400	e	Pouls Christ 4 Gene 4 Englis	1 try	Othe	Other Others 9 Others 9	2 ecif
In case of to continue B4.7: LIVE TYPE Nos. C.1. HOU: C.1.1. Relie C.1.2. Soci Category C.1.3. Moti Tongue C.1.4 Whele Headed House C.1.5 VULI GROUPS	SEHOLD gion al	DETAILS Pig DETAILS Nam A	Buff S Hindu 1 ST 1 e of Tri	ibal/E	M M	uslii 2 SC 2 Ban	m (p:		Sikh 3 OBC 3 Hindi 3	10611400	e e	Yes Poult Christ 4 Gene 4 Englis 4 No	1 try	Othe	Others 9 Others 9	2 ecif
In case of to continue B4.7: LIVE TYPE Nos. C.1. HOU: C.1.1. Relie	SEHOLD gion al	DETAILS Pig DETAILS Nam A	Buff S Hindu 1 ST 1 e of Tri ssames	falo falo falo falo falo	M M Ethnic G	uslii 2 SC 2 Frou 2	m (p:	Goat ns/Dest	Sikh 3 OBC 3 Hindi 3	3	e e	Yes Poult Christ 4 Gene 4 Englis 4 No	1 try	Other	Others 9 Others 9	cify
In case of to continue B4.7: LIVE TYPE Nos. C.1. HOU: C.1.1. Relief C.1.2. Soci Category C.1.3. Moti Tongue C.1.4 Wheel Headed House C.1.5 VULI GROUPS C.1.6 Type	SEHOLD gion al	DETAILS Pig DETAILS Nam A	Buff S Hindu 1 ST 1 e of Tri ssames 1 BPL	falo falo falo falo falo	M M Ethnic G	uslii 2 SC 2 Frou Ban 2	m (p: gali)	Goat ns/Dest	Sikh 3 OBC 3 Hindi 3	3	e e	Poult Christ 4 Gene 4 Englis 4 No 2	1 try ian ral	Other	Other 9 Others 9 Others 9 ors (spe	2 cif





C. 2. Family Profile:

Member Number	1	2	3	4	5	6	7	8	9	10	11	12	
C.2.1 Name													Write down the names of all persons who live and eat together in this household starting with head exclude persons under the age of 14 years.
C.2.2 Relationship	нн								5 B				Codes as given above
	Is the I	NAME	male o	r fema	le?		0. 0	G	50 5	1.5	50 0	V.	M.
C.2.3 Sex	M	M	M	M	M	M	M	M	M	M	M	M	
	F	F	F	F	F	F	F	F	F	F	F	F	8
	How o	d was	NAME	on the	last b	irthda	y?	77	34 3	7	24 - 3	25	760
C.2.4 Age													Record the age on last birthday
	0	1	1	0	1	0	1	1	0	①	0	1	Married
C.2.5 Marital	2	2	2	2	2	2	0	2	2	0	(2)	0	Unmarried
Status	3	3	3	3)	3	3	3	3	(3)	(3)	(3)	3	Divorced
Status	4	(4)	(4)	(4)	④	(4)	4	4	(4)	4	4	(4)	Separated
	(3)	(3)	(5)	(5)	(3)	(5)	3	(\$)	(3)	(3)	(3)	(3)	Widow/Widower
	The cla	ass till	which	the pe	rson h	as bee	n edu	cated.			A		ACTION AND AND AND AND AND AND AND AND AND AN
	0	1	0	0	0	1	0	1	1	0	1	0	Illiterate
	0	0	0	0	0	(D)	0	(I)	0	0	1	0	Literate
C.2.6	②	0	2	0	2	2	(2)	2	0	(2)	2	2	Primary (class 1-5)
Education	3	3	3	3	3)	3	3	3	3	3	3	3	Secondary (Class 6- 12)
	4	(4)	(4)	4	(4)	(4)	(4)	(4)	4	4	4	(4)	Higher (graduate)
	(5)	(3)	(3)	(3)	(3)	(3)	(5)	(5)	(3)	(3)	(3)	(3)	Technical
	6	6	6	6	6	6	6	6	6	6	6	6	Vocational
	0	0	0	0	0	0	0	1	0	0	0	1	Handicap by birth
C.2.7 Health	2	0	0	2	2	0	2	0	0	2	0	2	Handicap later due to other reasons
nealth	3	3	3)	3	(3)	3	(3)	3	3	(3)	3	3	Any other chronic health problems

Codes for Relationship

1	Head of the House Hold	2	Wife	3	Husband	4	Son
5	Daughter	6	Son-in-law	7	Daughter-in-law	8	Grandfather
9	Grandmother	10	Grandson	11	Grand daughter	12	Grandson-in-law
13	Grand daughter-in-law	14	Brother	15	Sister	16	Brother-in-law
17	Sister-in-law	18	Father	19	Mother	20	Father-in-law
21	Mother-in-law	22	Uncle	23	Aunt	24	Cousin
25	Nephew	26	Niece	27	Any other (specify)		

C.3. Employment Status of the Family Members

C.3.1	Is the N	AME w	orking	?	7.	8 -10	х	0; (0	X	9 8		0 0	
Employment	(1)	0	1	1	1	(I)	(I)	1	0	0	1	1	Yes
Status	2	2	2	②	2	2	2	2	2	2	2	2	No
	The ma	in activ	ity at t	he pla	ce of jo	b?						0 .= 0	This may have multiple entries
	0	0	(D)	1	①	0	①	0	0	0	0	1	Agriculture
	2	2	2	0	2	2	2	2	2	0	0	0	Agri. Labour
C.3.2	3	3	3	3	3	3	(3)	3	3	3	3	3	Non Agri. Labour
Occupation	(4)	②	(4)	(4)	(4)	④	(4)	(a)	4	4	(4)	(4)	Business/Trade
	(5)	(3)	3	(3)	3	(3)	(2)	(5)	(3)	(3)	(3)	(3)	Govt. Service
	6	6	6	6	6	6	6	6	6	6	6	6	Private Service
	0	0	0	0	0	0	9	9	(2)	Ø	0	0	Maid Servant
	®	(B)	8	8	8	8	8	8	8	8	(B)	8	Others







	What w	as the i	main re	eason	for the	NAME	not w	orking	1?		1 5 %		To be filled for persons who are not working.	
0.0.11	①	1	1	1	1	1	1	1	①	0	1	1	No work available	
C.3.Non-	2	2	2	2	2	0	2	0	0	(2)	2	2	Seasonal inactivity	
Working Status	3	3	(3)	3	(3)	3	(3)	3	3	3	3	3	Household family duties	
	4	(4)	4	(4)	4	(4)	(4)	(4)	4	(4)	(4)	4	Old/young	
	(3)	(3)	(3)	(3)	(3)	(3)	(3)	(3)	3	(5)	(3)	(3)	Handicapped	
	6	6	6	6	6	6	6	6	6	6	6	6	Others	
	How much does the NAME earn in a month?													
C.3.4 Income	0	1	1	0	1	0	0	0	0	0	0	1	Less than Rs.10000	
C.3.4 income	2	0	2	0	2	2	0	2	0	0	2	2	Rs.10000 - 20000	
	3	3	3	3	3	3	3	3	3	3	3	3	Rs. 20000 and above	
	What is	the ski	II poss	sessed	by the	perso	n?	7H - 5		10.		0.:	06	
C.3.5 Skills	-3	100											This may have Multiple answers	

D.1 AWARENESS REGARDING HIV/AIDS

Are you aware of the disease	Yes	1	No	2
Do you know how it spreads	Yes	1	No	2
Is there any HIV/AIDS cases	Yes	1	No	2
Is there any Sex-worker nearby	Yes	1	No	2

D.2 PROJECT RELATED

	Are you aware of the posed project			3	Yes		No			
	If yes what is the urce	TV	1	Newspa	per	Govt. officials	Other villagers	Other		
C.	What is your opinion	8	Go	od		say				
D.	D1. Perceived Benefits	7.0		Yes	No	D2. Expected Adver	Yes	No		
E.	Reduce Traffic Congest	ion			8	Loss of Land				
F.	Saving in Travel Time			Ų.	3 8					
G.	Enhanced Value of Land	d		0 1	ntary resettlement					
H.	Road Improvement to p	revent accide	ents	ĺ		Loss of trees/ comm	unity structure			
1.	Increase in Employmen			ñ	43	Migration due to eco	8			
J.	Increase in business op			8	Migration due to phy	sical displacement				
K.	Improve in connectivity villages, Medical, Educa				Increase in road acc					

D.3 MAJOR AND MINOR IMPACT

A. After the acquisition of land/structure, will you able to continue faming/business in the unaffected land/structure	Yes	0	No	2
B. If No, are you willing to give up the residual land / structure to the project authority against suitable compensession or assistance	Yes	1	No	0
C. Whether any plans or possibility to relocate out side the RoW	Yes	0	No	2

D.4	Overall Impact							
D.4.1	Loss of Land & Pro	operty or both						
	Less th	nan 10%	C.					
	➤ 10% to	30%	i i i					
	> 30% to 50% > 50% to 70% > 70% & above		4					
			Č.					
D.4.2	Overall Impact	Significant	Non-Significa	nt				
D.4.3	Vulnerability	> Yes	➤ No					
D.4.4	Photograph of the	Affected Land, Structure or	r other with interviewer	Yes	1	No	2	
D.4.5	Geo Coordinates of	Geo Coordinates of the Affected Land, Structure or other						

Census and Socioeconomic Survey Questionnaire

.







D.5	Gender Preferences						
D.5.1	Is the lady of the household / adult women of	the house is involved in financia	al decisions	Yes	1	No) 2
D.5.2	Who fetches drinking water for the house	1-Lady of the house; 2-Girl of (specify)				- A	
D.5.3	Where did the child-delivery take place	1-Govt Hospital; 2- Private H 3- Midwife at home; 4- Villag	Control of the Contro	me; 5-Ot	her ((spec	ify)
D.5.4	At times of illness, where does the women take treatment	1-Govt PHC; 2-Privat Docton healing Practitioners; 5-Self- 7- Alternate Practitioners (he Practices/ others)	medication; 6	- Traditio	nal	medi	
	Does the women have title for land or house						
D.5.5	1-Agriculture Land	1-Yes; 2-No					
D.J.J	2-House	1-Yes; 2-No					
	3- Specify	1-Yes; 2-No					
D.5.6	How does women in the family commute to market / work / hospital etc.	1-Bus; 2-Auto; 3-Private Var 6-Own four vehicle; 7-Walk; required					
D.5.7	Will the women of the household be interested activity for income generation	d in doing some economic	1-Yes; 2-N	lo			
D.5.8	Will the women of the household be interested in training for any skill development course	1-Yes; 2-No If yes, please specify:					
D.5.9 S	Suggestions/ Recommendations of Interview	er					

D.6 RESETTLEMENT AND REHABILITATION OPTIONS

S. No.	Resettlement Option for Residential (owner)	Choice	Commercial (owner)	Choice	Residential (Tenant)	Choice	Commercial (Tenant)	Choice
1	Constructed house Assistance	2.	Constructed shop		Shifting assistance		Shifting assistance	ex.
2	House site		Shop site		Cash grant		Cash grant	
3	House construction		Economic Rehabilitation Assistance (ERA)					10.
4	Shifting assistance		Shifting assistance					
5	Rehabilitation grant							9
	Are you ready to	resettle	Yes	1	No	2	Can't say	3
D.6.2	In case you are a er of the property; v mpensation would	what kind	Land for land	Property to property	Cash compensation	Part property and part cash	Commercial developments	Others Specify
	e 3 options in order erence)	of	1	2	3	4	5	6







Part - B - Socioeconomic Survey Questionnaire

D. 7. A.) INCOME AND EXPENDITURE (Per Month)

Income			Expendi	ture	
Sources	In Rupees	Items	In Rupees	Items	In Rupees
Fishing		Food	33	Electricity/ Utilities	
Commercial		Cooking fuel	1 3	Water	
Service (Pvt./ Govt.)		Clothing	8	Social events/ Entertainment	3
Livestock		Transport		Agriculture (labour tools	
Remittance (Money order etc.)		Healthcare Medicines/ Sanitation		Seeds/ Fertilizers/ Pesticides	
Others (Specify)		Remittance to Dependents outside Mumbai		Others (Specify)	
		Education			90
Total		Rent		Total	4

D. 7. B.) Periodic/ Occasional Expenses last 12 months & Average Monthly Savings

Expenditure	(Annually)	Average Monthly Savings
Items	In Rupees	In Rupees
Purchase of Durables		
Clothing		,0
Medical Treatment		
Repair of house	1	
Festivals	.52	0
Travel (Outside)	8	
Marriages/ Ceremonies)		9
Any other	The state of the s	

D. 8. Indebtedness:

D.8.1	Are you in any debt	1-Yes; 2-No	
D.8.2	Loan Outstanding in	1-Banking Institutions; 3-Relatives;	2-Private Lenders- 4-others-
D.8.3	Loan Amount/s in (RS)	1-Bank; 3-Relatives;	2-Private Lenders 4-Others-
D.8.4	Reason for Loan 1-Agriculture; 2-Business / trade; 3- Medical Expenditure; 4-Wedding / family function; 5- House construction / repair; 6-Educational loan; 7- Others (specify)	1-Bank; 3-Relatives;	2-Private Lenders- 4 Others-
D.8.5	Asset Pledged/ Security (if any)	1-Bank; 3-Relatives;	2-Private Lenders 4-Others-

D.9	Economic Indicators:	
D.9.A	Part -A - House Conditions	We will be a second of the sec
D.9.1	Type of roof	1-Thatched; 2- Tiled; 3- Concrete; 4- Bamboo
D.9.2	Type of wall	1-Thatched / Wooden / Tin; 2-Mud; 3-Brick; 4- Bamboo
D.9.3	Type of Floor	1-Mud; 2-Wooden; 3-Tiled; 4-Concrete
D.9.4	Ownership of the house	1-Own; 2-Rented
D.9.5	Do you have separate Kitchen	1-Yes; 2-No
D.9.6	Do you have separate toilet	1-Yes; 2-No
D.9.7	Do you have separate bathroom	1-Yes; 2-No
D.9.8	Is electricity available	1-Yes; 2-No; Number of Hours
D.9.9	Is drinking water available	1-Yes; 2-No; Number of Hours 1-House Tap; 2- Public tap/Hand pump; 3-Own bore/open well; 4-Common well; 5-Pond/Lake; 6-Other (specify)
D.9.10	Method of Cooking	1-LPG Gas; 2- Gobar Gas; 3-Kerosene; 4-Firewood; 6-Smokeless Chulha; 5- Others (specify)
D.9.11	Living in the house since (In case of <1-year mention 0)	

D.9.B	Availability of the following Asset in the House	•					
D.9.12	Television	Y	es	- 0	1	No	2
D.9.13	Fridge	Y	es	31	1	No	2
D.9.14	Washing Machine	Y	es	50 0	1	No	2
D.9.15	Facility for Hot water such as geyser or other	Yes	. 1	No	2	If yes please spec	ify
D.9.16	Cycle	Yes	1	No	2		188-







D.9.17	Two-Wheeler			11.00	Yes	9 Ti	1 1	lo.	2	If yes please	Mention	
D.9.18	Four-Wheeler			- 1	Yes	1 8	1 1	lo	2	If yes please I	Mention	
D.9.19	Mobile Phone			87	Yes	1 6	1 1	lo	2	vec		
D.9.C	Accessibility to Public Ame	nities (Fa	cilities)							Accessibilitie	es (Yes/N	0)
D.9.20	Hospital/Dispensary	A Company of the San	4007-12							Contraction - Contraction	THE PARTY OF THE PARTY.	25%
D.9.21	Educational institution									Ä		
D.9.22	Bank/ATM									8		
D.9.23	Post Office									-		
D.9.24	Police Station											
D.9.25	Anganwadi											
D.9.D	Health Status of Children											
					Privat Doctor/ Clinic; 3 - Pharmacy; 4 - Local healin Self-medication; 6 - Traditional medicine; 7 - Alternat neopathy/ Ayurveda / Traditional Practices/ others)							
D.9.26	During illness children get their treatment at	Practi	tioners;	5 - Se	elf-m	edic	ation;	6	- Tra	aditional medic	ine; 7 -	
D.9.26 D.9.27		Practi Practi	tioners;	5 - Se	elf-m pathy	edic	ation; urve	6	- Tra	aditional medic	ine; 7 - /others)	
SERVICE PROPERTY.	their treatment at	Practi Practi Own	tioners; t	5 - Se nomeor	elf-m pathy M	edic y/ Ay larke	ation; urvec	6 la /	- Tradi	aditional medic tional Practices For Children	ine; 7 - /others)	Alternate
D.9.27	their treatment at Access to food	Practi Practi Own	tioners; tioners (h Grown 1 - Yes	5 - Se nomeor	elf-m pathy M	edic y/ Ay larke	ation; urvec	6 la /	- Tradi	aditional medic tional Practices For Children Anganwadi	oine; 7 - / others)	Alternate 3
D.9.27 D.9.28	Access to food Food Availability throughout the Status of Malnutrition among	Practi Practi Own the year	tioners; tioners (h Grown 1 - Yes	1 2 - 1	elf-m pathy M	edic y/ Ay larke	ation; urvec	6 la /	- Tradi	aditional medic tional Practices For Childrer Anganwadi re Vaccinated	others)	Alternate 3 2 - No 2
D.9.27 D.9.28 D.9.30	Access to food Food Availability throughout th Status of Malnutrition among Children In children's' diet Milk, curd, fr	Practi Practi Own the year uits, vege cluded	tioners; tioners (h Grown 1 - Yes Y etables,	1 2 - 1	elf-m pathy M No	edic y/ Ay larke	ation urveo t .29 C	6 la / 2 hild	- Tradi	aditional medic tional Practices For Childrer Anganwadi re Vaccinated	others)	Alternate 3 2 - No 2
D.9.27 D.9.28 D.9.30 D.9.31	Access to food Food Availability throughout the Status of Malnutrition among Children In children's' diet Milk, curd, freggs, fish, chicken etc. are ince	Practi Practi Own the year ruits, vege cluded urity in the	tioners; tioners (h Grown 1 - Yes Y etables,	5 - Senomeop	elf-m pathy M No	edic y/ Ay larke	ation urveo t .29 C	6 la / 2 hild	- Tradi	aditional medic tional Practices For Childrer Anganwadi re Vaccinated	others)	Alternate 3 2 - No 2

Provide a hand sketch drawing indicating the dimensions of the property (structure/land) in this blank space below:

Signature of Respondent/HH & Date

Signature of Surveyor & Date





Summary of the Right to Fair Compensation and Transparency in Land Acquisition, Rehabilitation and Resettlement Act, 2013





Annexure 4: Summary of the Right to Fair Compensation and Transparency in LandAcquisition, Rehabilitation and Resettlement Act, 2013

- 1. The Right to Fair Compensation and Transparency in Land Acquisition, Rehabilitation and Resettlement Act, 2013 has been effective from January 1, 2014 to the whole of India. The Act repealed the Land Acquisition Act, 1894.
- 2. The aims and objectives of the Act include: (i) to ensure, in consultation with institutions of local self-government and Gram Sabha established under the Constitution of India, a humane, participative, informed and transparent process for land acquisition for industrialization, development of essential infrastructural facilities and urbanization with the least disturbance to the owners of the land and other displaced families; (ii) provide just and fair compensation to the displaced families whose land has been acquired or proposed to be acquired or are affected by such acquisition; (iii) make adequate provisions for such displaced persons for their rehabilitation and resettlement; (iv) ensure that the cumulative outcome of compulsory acquisition should be that displaced persons become partners in development leading to an improvement in their post-acquisition social and economic status and for matters connected therewith or incidental thereto.
- 3. Section 27 of the Act defines the method by which market value of the land shall be computed under the proposed law. Schedule I outlines the proposed minimum compensation based on a multiple of market value. Schedule II through VI outline the resettlement and rehabilitation entitlements to land owners and livelihood losers, which shall be in addition to the minimum compensation per Schedule.
- 4. Preparation of Social Impact Assessment Study under section 4(1): it is obligatory for the appropriateGovernment intends to acquire land for a public purpose to carry out a Social Impact Assessment study in consultation with concern Panchayat, Municipality or Municipal Corporation, as the case may be, at village level or ward level in the affected area. The Social Impact Assessment study report shall be made available to the public in the manner prescribed under Section 6.
- 5. **Notification under Section 11** (1): Whenever, it appears to the appropriate Government that land in any area is required or likely to be required for any public purpose, a notification to that effect along with details of the land to be acquired in rural and urban shall be published in the official Gazette in two daily newspapers circulating in the locality of such area of which one shall be in the regional language; in the local language in the *Panchayat*, Municipality or Municipal Corporation, as the case may be and in the officers of the District Collector, The Sub-divisional Magistrate and the *Tehsil*; uploaded on the website of the appropriate Government in the affected areas.
- 6. **Hearing of Objection under section 15** (1): any person interested in any land which has been notified under sub-section (1) of section II, as being required or likely to be required for a public purpose, may within sixty days from the date of the publication of the





preliminary notification makeshis/ her objection, if any, to the collector in writing and shall be heard by the collector or by any person authorized by him/her in this behalf or by an Advocate. After hearing all such objections and after making such further inquiry, if any, as he/she thinks necessary, either make a report in respect of the land which has been notified under sub-section (1) of Section II, or make different reports in respect of different parcels of such land, to the appropriate Government, containing his/her recommendations on the objections, together with the records of the proceedings held by him/her along with a separate report giving therein the approximate cost of land acquisition, particulars as to the number of displaced families likely to be resettled, for the decision of that Government.

- 7. **Publication of declaration and summary of Rehabilitation and Resettlement under Section 19** (1): when the appropriate Government is satisfied, after considering the report, if any, made under sub- section (2) of Section 15, that any particular land is needed for a public purpose, a declaration shall be made to that effect, along with a declaration of an area identified as the "resettlement area" for the purpose of rehabilitation and resettlement of the displaced families. It is obligatory for the State to publish declaration in the official Gazette; in two daily newspapers circulating in the locality of such area of which one shall be in the regional language; in the local language in the *Panchayat*, Municipality or Municipal Corporation, as the case may be and in the offices of the District Collector, The Sub-Divisional Magistrate and the *Tehsil*; uploaded on the website of the appropriate Government; in the affected areas.
- 8. After declaration the Collector shall take order for acquisition. The Collector then causes the land to be marked out, measured and planned. The Collector then causes public notice to be given at convenient places on or near the land to be taken, stating the intention of the Government to take possession of the land, and that claims to compensation may be made.
- 9. **Enquiry and Land Acquisition award by Collector under Section 23:** on the day so fixed, or any otherday to which the enquiry has been adjourned, the Collectors shall proceed to enquire into the objections (if any) which any person interested has stated pursuant to a notice given under section 21, to the measurements made under Section 20, and into the value of the land at the date of the publication of the notification, and into the respective interest of the persons claiming the compensation and rehabilitation and resettlement, shall make an award under his/ her hand of:
 - i. the true area of the land;
 - ii. the compensation as determined under Section 27 along with Rehabilitation and Resettlement award as determined under Section 31 and which in his/her opinion should be allowed for the land, and;
 - iii. the apportionment of the said compensation among all the persons known or believed to be interested in the land, of whom, or of whose claims, he has information, whether or not they have respectively appeared before him.





- iv. **Period within which an Award shall be made:** under Section 25, it is obligatory for the Collectors to make an Award within a period of twelve months from the date of publication of the declaration under Section 19 and if no Award is made within the period, the entire proceedings for the acquisition of the land shall lapse.
- 10. **Determination of market value of land by Collector under Section 26 (1):** The Collector shall adopt the following criteria's in assessing and determining the market value of the land, namely:
 - i. the market value, if any, specified in the Indian Stamp Act, 1899 for the registration of sale deeds or agreements to sell, as the case may be, in the area, where the land is situated; or
 - ii. the average sale price for similar type of land situated in the nearest village or vicinity area; or
 - iii. consented amount of compensation as agreed upon under sub-section (2) of section 2 in case of acquisition of lands for private companies or for public private partnership projects. Wherever is higher.
- 11. **Determination of amount of Compensation under section 27:** The Collector having determined the market value of the land to be acquired shall calculated the total amount of compensation to be paid to the landowner (whose land has been acquired) by including all assets attached to the land.
- 12. **Determination of value of things attached to land or building under section 29 (1):** The Collector in determining the market value of the building and other immovable property or assets attached to the land or building which are to be acquired, use the services of a competent engineer or any other specialist in the relevant field, as may be considered necessary by him/her. Under Section 29 (2), the Collector for the purpose of determining the value of trees and plants attached to the land acquired, use the services of experienced persons in the field of agriculture. In the same manner, the Collector under Section 29(3), for the purpose of assessing the value of standing crops damaged during the process of land acquisition, may use the services of experience persons in the field of agriculture.
- 13. Rehabilitation and Resettlement Award for displaced families by Collector under Section 31(1) of Section V: The Collector shall pass Rehabilitation and Resettlement Awards for each displaced family in terms of the entitlements provided in the second schedule. As per Section 31 (1), the Rehabilitation and Resettlement Award shall include all the following, namely;
 - i. Rehabilitation and resettlement amount payable to the family;
 - ii. Bank account number of the person to which the rehabilitation and resettlement awardamount is to be transferred;
 - iii. Particulars of house site and house to be allotted, in case of displaced families;



- iv. Particulars of the land allotted to the displaced families;
- v. Particulars of one-time subsistence allowance and transportation allowance in case ofdisplaced families;
- vi. Particulars of payment for cattle shades and petty shops;
- vii. Particulars of one-time amount to artisans and small traders;
- viii. Details of mandatory employment to be provided to the members of the displaced families;
- ix. Particulars of any fishing rights that may be involved;
- x. Particulars of annuity and other entitlements to be provided;
- xi. Particulars of special provisions for the scheduled caste and the scheduled tribes to be provided.
- 14. **Special powers in case of urgency to acquire land in certain cases under Section 40 (1):** in case of urgency, whenever the appropriate Government so directs, the Collector, though no such award has been made, may, on the expiration of thirty days from the publication of the notice mentioned in section 21, take possession of any land needed for a public purpose and such land shall thereupon vest absolutely in the Government, free all encumbrances.
- 15. **Special Provision for Scheduled Caste and Scheduled Tribes under Section 41 (1):** as far as possible, no acquisition of land shall be made in the Scheduled Areas. As per section 41 (2), where such acquisition does take place it shall be done only as a demonstrable last resort. As per section 41 (3), in case of land acquisition in Scheduled Area, the prior consent of the concern *Gram Sabha* or the *Panchayats* or the autonomous District Councils shall be obtained.
- 16. In case of a project involving land acquisition on behalf of a Requiring Body which involves involuntary displacement of the Scheduled Caste or the Scheduled Tribes families, a Development Plan shall be prepared (section 41 [4]). As per section 41 (5), the Development Plan shall also contains program for development of alternate fuel, fodder and non-timber forest produce resources on non-forest lands within a period of five years.
- 17. In case of land being acquired from members of Scheduled Caste or the Scheduled Tribes, at least one-third of the compensation amount due shall be paid to the displaced families initially as first installment and the rest shall be paid after taking over of the possession of the land. The displaced families of the Scheduled Tribes shall be resettled preferably in the same Scheduled Area in a compact block so that they can retain their ethnic, linguistic and cultural identity.
- 18. Under Section 42 (1), all benefits including the reservation benefits available to Scheduled Caste and the Scheduled Tribes in the affected areas shall continue in the resettlement area.



Direct Purchase Policy of Assam, 2021





পঞ্জীভুক্ত নম্বৰ - ৭৬৮ /৯৭



THE ASSAM GAZETTE

অসাধাৰণ EXTRAORDINARY প্ৰাপ্ত কৰ্তৃত্বৰ দ্বাৰা প্ৰকাশিত PUBLISHED BY THE AUTHORITY

নং 53 দিশপুৰ, গুক্ৰবাৰ, 22 জানুৱাৰী, 2021, 2 মাঘ, 1942 (শক) No. 53 Dispur, Friday, 22nd January, 2021, 2nd Magha, 1942 (S. E.)

GOVERNMENT OF ASSAM ORDERS BY THE GOVERNOR PUBLIC WORKS ROADS (DEVELOPMENT A-1 BRANCH) DEPARTMENT

NOTIFICATION

The 20th January, 2021

No. DA5R.80/2020/3.—The Governor of Assam is pleased to order "Land acquisition through direct purchase by way of negotiated settlement for improvement and upgradation of State Highways and Major District Roads under Asom Mala Program and Externally Aided Projects (EAPs)" as enunciated in the enclosed document in Annexure 1. It will come into force with effect from the date of publication in the Assam Gazette and will remain in operation till such time as the State Government may consider fit and proper. The Government also reserves the right to make any amendment to the Policy from time to time.





308 THE ASSAM GAZETTE, EXTRAORDINARY, JANUARY 22, 2021

Annexure-1

Land acquisition through Direct Purchase by way of negotiated settlement for improvement and upgradation of State Highways and Major District Roads under Asom Mala Program and Externally Aided Projects

- Government of Assam has initiated the flagship program Asom Mala for improvement and
 widening of State Highways and Major District Roads. It would be a large and prestigious long-term
 road infrastructure development program which in addition to State funded works, would also
 include several Externally Aided Projects (EAP) under its umbrella. The works under Asom Mala
 would involve big highway contracts with substantial land acquisition. The readiness criteria for
 EAPs require completion of 50% of land acquisition for a project before loan negotiation. Ministry
 of Road Transport & Highways (MoRTH) stipulates 90% land availability before starting the works.
- 2. The Right to Fair Compensation and Transparency in Land Acquisition, Rehabilitation and Resettlement Act, 2013 (RFCTLARRA) enacted by Government of India, with effect from 1st January 2014, superseded all previous land acquisition Acts and Rules in India. It includes provision for Rehabilitation and Resettlement (R&R) of project affected families and persons in addition to cost of acquiring land. The State of Assam made the Assam RFCTLARR Rules 2015 on the provisions of the RFCTLARR Act, 2013 with a number of sequential compulsory processes, involvement of number of bodies as well as statutory waiting time between different processes. Acquisition of land as per the general procedure laid down in the said Act and Rules require a very long time from Notification to possession of land.
- Asom Mala being a flagship programme of Government of Assam, calls for expeditious acquisition
 of land for speedy implementation of the programme. Section 46(1) of the RFCTLARRA has been
 considered for direct purchase of land for the programme.
- 4. Government of Assam has adopted land acquisition through Direct Purchase by way of negotiated settlement for improvement and upgradation of State Highways and Major District Roads under Asom Mala Program and Externally Aided Projects. The important steps and features of the Direct Purchase include the following:
 - 4.1. Step 1: The Requisitioning Department i.e. PWRD shall finalise the minimum extent of land required for each road project under Asom Mala and EAP. The Requisitioning agency shall give the requisition to the concerned Deputy Commissioner/District Collector (DC) in Form-A.
 - 4.2. Step 2: A District level Land Purchase Committee (DLLPC) under chairmanship of concerned DC is to be constituted for direct purchase of land as well as fixation of market value, etc. The DLLPC will be constituted of the following concerned persons:
 - · Deputy Commissioner/District Collector Chairman
 - Additional Deputy Commissioner (Revenue) Member Secretary
 - · Executive Engineer, PWRD Member
 - Executive Engineer, Building, PW (Bldg & NH) Deptt. Member
 - · Revenue Circe Officer Member
 - · Sub-Registrar Member
 - Representatives from other departments, as decided by the Convener





THE ASSAM GAZETTE, EXTRAORDINARY, JANUARY 22, 2021

- 4.3. Step 3: Concerned Revenue Circle Officer, concerned Executive Engineer of PWD (Building) along with representative of Requiring Department will conduct joint inspection of the requisite land. The area of the land and immovable properties attached on it will be measured and mapped.
- 4.4. Step 4: General notice shall be issued by the District Level Land Purchase Committee inviting the attention of the land owners regarding purchase of the land.
- 4.5. Step 5: The owners of the land who may agree to sell the land may be identified and a list may be prepared after ascertaining the actual owner of the land.
- 4.6. Step 6: The list may be published inviting objections, if any, regarding interest and ownership of the land, etc. There may be one (1) month of waiting period for receiving objections from the Land Owners, if any.
- 4.7. Step 7; DLLPC will prepare the valuation of land and assets. The requisitioning agency may also define a few typical immovable assets of different categories and fix the guidance price through appropriate authority. This price of the assets attached to the land may be calculated on pro-rata basis on typical immovable assets mentioned above.
- 4.8. Step 8: The valuation of the land and assets, if any thereon, the particulars of the land, name of owners, etc. shall be prepared.
- 4.9. Step 9: The Direct Purchase Price shall be 25% higher on the compensation calculated as per provisions of Section 26 to 30 & Schedule I of RFCTLARR Act 2013 with multiplier of market rate of land defined through the Assam Land Acquisition Notification No. RLA 300/2013/Pt-II/7 dated 22nd December, 2014 (in compliance with Section 26 (2) and Serial 2 of First Schedule of RFCTLARR Act 2013). The R&R benefit will be deemed included in it.
- 4.10. Step 10: On completion of the Statutory waiting period specified in step 6, the DLLPC will inform the respective land owners, who are interested or not raising any objections for Negotiation.
- Step 11: Pre-informed negotiation(s) with the respective Land Owners will be carried out by DLLPC.
- 4.12. Step 12: The settlement reached in the negotiation shall be recorded as Agreement through Form-B and Form-C for land owners and for interested persons other than land owners, if any, respectively. An undertaking may be signed by the land owners declaring that they will not claim for payment of higher compensation in any court of law or any other forum and shall abide by the sale agreement finalized by the DLLPC. The land owners and other interested persons have to provide their electronic transfer details through electronic transfer mode.
- 4.13. Step 13: The Deputy Commissioner/ District Collector may requisition necessary funds from the Requiring Department.
- 4.14. Step 14: The Deputy Commissioner/ District Collector shall make an Award according to the terms of such Agreement by the DLLPC. The possession of the Land is taken through paying the negotiated Price directly to the land owners or interested persons other the land owner, if any, through electronic transfer to their respective bank accounts.





310 THE ASSAM GAZETTE, EXTRAORDINARY, JANUARY 22, 2021

- 4.15. Step 15: The list of the rightful land owners so prepared may be communicated to the concerned Sub-Registry Office for registration of Conveyance Deed. The Stamp duty in the Indian Stamp Act, 1899, will be exempted, in respect of instrument executed by, or on behalf of, or in favour of Government.
- 4.16. Step 16: The concerned Deputy Commissioner/ District Collector will transfer the land in favour of the Requisitioning Agency.
- 4.17. Step 17: In the event of any owner refusing to sell the land or any of the owners has objected or not interested with the direct purchase through negotiation, the respective land may be acquired through land acquisition process of Assam Right to Fair Compensation and Transparency in Land Acquisition, Rehabilitation and Resettlement Rules 2015.
- The cost of Direct Purchase Price and process of Direct Purchase shall be borne by the Requisitioning Agency.
- 6. The Direct Purchase method will be all encompassing and inclusive of all compensation and R&R benefits, as specified in 2nd & 3rd Schedule of RFCTLARR Act 2013 or in R&R benefits of Multilateral Development Banks for Titleholders. The price of land shall be fixed based on negotiations and mutual consent, hence no separate rehabilitation and resettlement benefits shall be payable to the land owners.
- The Rehabilitation & Resettlement and Entitlements for non-Titleholders shall be considered separately, if applicable as per the guidelines of External Funding Agencies for EAPs.
- The formats for application and other requisition forms are enclosed as Annexure 2. The procedure
 for calculating the Direct Purchase Price of land, and other properties attached with it, is provided
 in Annexure 3.





_		THE ASSAM	GAZETTE, EXTRAORDE	NARY, JANUAR	Y ZZ, 2021	31
	9				Anne	xure 2
			Form-A			
			Requisition for Land Acq	ulsition		
No.	1				Date	
Fron	n :	<designation></designation>				
		< Requiring body>				
То	38	<the comm<br="" deputy=""><district name=""></district></the>	issioner/ District Collector>			
	The	undersigned is	in requirement of			
lon	g with t	wo copies of tracing	map showing the full/ parts	of lands are require	d.	
nfo			equired land will be demard be provided on the date/ time			cessary
offic		requisite Price for d when required.	direct purchase finalised thr	ough negotiation v	will be deposited	in you
Encl	osure: A	Appendix 1, 2 & 3 &	two copies of Tracing Map in	1:3960 scale.		
					Yours fai	thfully,
					<desig< td=""><td>nation</td></desig<>	nation
					<requiring< td=""><td>g Body</td></requiring<>	g Body
Mei	mo No.				Date	
	y to:					
1.	The Co		ecial Secretary to the Gover	rnment of Assam,	PWRD for favour	of kind
2.		ommissioner and Sec formation.	retary to the Government o	f Assam, Revenue C	Department, for fa	avour o
				*		
					<desig< td=""><td>gnation</td></desig<>	gnation
					<requirin< td=""><td>g Body</td></requirin<>	g Body



				ndix 1 to Form isition for Land					
1)	Name of th	e District							
(1)	Name of th	e Project							
ii)	Details of R	equisition of Lan	id						
)ist	rict			Reve	nue Circle				
J	Village/ Ward	Rural/ Urban			Area to be		Boun	daries	
1	vinage/ waru	Kuraiy Urban	Mouza	Dag No.	acquired	N	5	E	W
1									
÷									
v)	Total Area u	under Requisition	n (Acres)						
)	Are any reli	under Requisition gious structures, ons for such inclu	grave yard o	r tomb etc. are					_
)	Are any reli	gious structures,	grave yard o	r tomb etc. are					
)	Are any reli	gious structures,	grave yard o	r tomb etc. are					
)	Are any reli	gious structures,	grave yard o	r tomb etc. are					
)	Are any reli	gious structures,	grave yard o	r tomb etc. are					
)	Are any reli	gious structures,	grave yard o	r tomb etc. are					
v) ni)	Are any reli	gious structures,	grave yard o	r tomb etc. are					



THE ASSAM GAZETTE, EXTRAORDINARY, JANUARY 22, 2021

313

Appendix 2 to Form A Certificate with Requisition for Land

	Certified that the project for which the land is required has administratively approved vio Department Letter No.: dated for direct purchase through negotiation with the land owners.
(2)	The estimated cost of the land is of Rs and necessary budget was sanctioned an
	funds are available towards cost of acquisition through direct purchase.
(3)	The Department undertakes to pay full amount in case of award by the District Level Land Purchase
	Committee (DLLPC), Rehabilitation and Resettlement Authority/ High Court/ Supreme Court as an when asked to do so by the Deputy Commissioner/ District Collector/ Appropriate Government.
	when asked to do so by the Deputy Commissionery District Conectory Appropriate Sovernment.





314 THE ASSA	M GAZETTE, EXTRAORDIN	ARY, JANUARY 22, 2021
	Form-B: Agreement with L	and Owner
An agreement mad	de this day of	
hereinafter called the 'own include his/ her heirs, exe	er' (which expression shall unless ecutors) and the Requisitioning A	repugnant to the context or meaning there of gency represented by
hereinafter called the 'Req Purchase Committee (DLLPC		part and recommended by District Level Land
	e right, title and interest of the and/lands is/are as specified below	owner/ owners in the following land/ lands w:
	아이 전에 가게 하지만 하지만 하지만 하지만 하지만 하지 않는데 하다니다.	operty or having an interest therein capable of by conveyed in the following shares, that is to
(1)	S/D/W of	Share
(2)	S/D/W of	Share
(3)	S/D/W of	Share
as a Lump-sum deal for an		in Village/ Ward of
		Corporation Sub-division
mmovable property/ assets under the Act and over and	s attached to the said land and va I above of these, there are incenti	arket value of the land including value of any slue of standing tree and crops, solatium, etc. ive of direct purchase which also includes the the same among themselves as herein after
AND WHEREAS the	Owner have no intention to raise a	ny dispute regarding the contents and manner
	wner have no intention of making and manner of the Agreement are	a reference to any court or authority, as far as concerned.
		Signatures of the Land Owners
		1.
		2.
		3.
ignature of Requisitioning	Agency	Attacted by Manches Francisco
		Attested by Member Secretary



T	HE ASSAM GAZETTE, EX	TRAORDINARY, JANUARY	22, 2021 315
	Form-C: Agreement with Inter	rested Persons other than the Land	d Owner
An agree	ment made this da	y of 20 between _	
	successors and assignees)	n shall unless repugnant to the co and the Requisitioning A Requisitioning Agency', on the other	gency represented by
y District Level I	Land Purchase Committee (DLL	PC).	
	HEREAS the right, title and int d the said land/ lands is/ are as	terest of the owner/ owners in t specified below:	the following land/ lands
Where the	ne land/ lands are held by the	interested party/ parties under t	he owners named herein
	ective terms and nature of inter		
(1)	S/D/W of	Definite Terms and nature	of interest
		Definite Terms and nature	
		Definite Terms and nature	
		Municipal Corporation	
		cresin	
		resents the Rehabilitation and Res	
the provisions.	reginal. The ramp som see to		36.78
AND WH	EREAS the interested parties h	ave no intention to raise any dispu	ite regarding the contents
		r have no intention of making a	
		and manner of the Agreement are	
		Sanatures of I	Persons interested in land
		alghatures of t	GISONS INTERESTED IN IIII
		2.	
		3.	
Signature of Req	uisitioning Agency		
		Attac	ted by Member Secretar
			and Purchase Committee





316 THE ASSAM GAZETTE, EXTRAORDINARY, JANUARY 22, 2021

Annexure-3

Calculation of Direct Purchase Price

The Compensation of Land Acquisition as per Section 26 to 30 of the RFCTLARR Act 2013 is shown below:

Section 26 of RFCTLARR Act 2013

- a) The base rate of land (Sub-section (1) of Section 26 of RFCTLARR Act 2013) will be determined by the highest value among:
 - The market value, if any, specified in the Indian Stamp Act 1899 for the registration of sale deeds
 or agreements to sell, as the case may be, in the area, where the land is situated;
 - The average sale price of similar type of land situated in the nearest village or nearest vicinity area; and
 - Consented amount of compensation as agreed upon under sub-section (2) of section 2 of RFCTLARR Act 2013 in case of acquisition of lands for private companies or for public private partnership projects
- b) The market value of land shall be multiplied by a factor (Sub-section (2) of Section 26 of RFCTLARR Act 2013), of i) 1.00 (One) for land in urban areas or, ii) 1.5 (one and half) if the radial distance of the land is up to 10 km from the nearest urban area or, iii) 2.00 (two) if the radial distance of the land is beyond 10 km from nearest urban area (Ref. Notification No. RLA 300/2013/Pt-II/7 dated 22nd Dec 2014 of Govt. of Assam)

2. Section 29 of RFCTLARR Act 2013

- a) Market value of building and other immovable property and assets attached to the land will be calculated by the competent Engineer or any other specialist in the relevant field (Ref. sub-section (1) of Section 29).
- b) Value of trees and plants attached to the land will be calculated by the experienced persons in the field of agriculture, forestry, horticulture, sericulture or any other relevant field, as the case may land (Ref. sub-section (2) of Section 29).
- value of standing crops damaged during the process of land acquisition will be calculated by the experienced persons in the field of agriculture (Ref. sub-section (3) of Section 29).

3. Section 30 of RFCTLARR Act 2013

- a) A Solatium of 100% on the compensation amount of land, immovable assets attached with the land and standing crops will be added to determine the total compensation (Ref. sub-section (1) of Section 30 of RFCTLARR Act 2013)
- Individual awards detailing the particulars of compensation and details of payment of compensation as specified in Schedule I of the RFCTLARR Act 2013 will be issued (Ref. sub-section (2) of Section 30 of RFCTLARR Act 2013)
- c) The land value defined u/s 26 of RFCTLARR Act 2013, will also attract an amount calculated at 12% per annum for the period commencing on and from the date of notification till the date of award (Ref. sub-section (3) of Section 30 of RFCTLARR Act 2013).



4. Simple valuation of immovable assets attached to the land

To facilitate quicker and simpler valuation on immovable assets on the land to be acquired, a few typical specifications of different categories of all possible immovable assets, attached to land may be defined. The guidance price of these typical assets may be prepared and vetted through appropriate authority. The valuation of immovable assets attached to the land will be calculated on pro-rata basis of the guidance price, without depreciation, of the respective asset.

5. Direct Purchase Price

The land owners will get an incentive of 25%, inclusive of R&R Benefits, on the compensation calculated as per provisions of Section 26 to 30, Valuation of immovable assets & Schedule I of RFCTLARR Act 2013, as he has readily agreed to be a part of the project.

The Price of Direct Purchase (DP) will be:

$$DP = 2.5 \times \{\{R \times M \times A\} + \{B + O\}\} + \{0.12 \times Y \times \{\{R \times M \times A\} + \{B + O\}\}\}$$

where:

R is the base rate of Land
M is the Multiplier
A is the affected area
B is the market value of Buildings
O be cost of all immovable assets & standing crops
Y¹ is the year from date of notification to award of compensation

The Direct Purchase method will be all encompassing and inclusive of all compensation and R&R benefits, as specified in 2nd Schedule of RFCTLARR Act 2013 or in R&R benefits of Multilateral Development Banks (MDBs) for Titleholders. The purchase price of land shall be fixed based on negotiations and mutual consent, hence no separate rehabilitation and resettlement benefits shall be payable to the land owners.

RAJESH KEMPRAI,

Commissioner & Special Secretary to the Government of Assam, Public Works (Roads) Department.

Guwahati: Printed and Published by the Director, Directorate of Printing & Stationery, Assam, Guwahati-21.

Extraordinary Gazette No. 105 - 50 + 10 - 22 - 01-2021. (visit at - dpns.assam.gov.in)



Whole number or proper or improper fraction, as the case may be



Annexure 6 Labour Management Plan





Introduction

This Plan describes the requirements for the civil contractors about labour and working conditions applicable during the design, construction, and decommissioning phases of the ASOM-MALA project. It aims to ensure the management and control of activities that may pose labour-related risks. This Plan setsout potential impacts and consequences and describes how they will be mitigated.

Scope

This Plan describes the requirements and expectations in terms of compliance, reporting, roles, supervision, and training with respect to labour and working conditions, including camp accommodation. It covers all production activities for Upstream Facilities, the Pipelines, and the Power Plant. This Plan is expected to be adopted and applicable to all civil contractors.

Objectives

The objectives of this Plan are to:

- Promote fair and equitable labour practices for the fair treatment, non-discrimination and equal opportunity of workers.
- Establish, manage, and promote a healthy management-worker relationship.
- Protect workers' rights including migrant and third-party workers.
- Promote healthy, safe, secure, and comfortable accommodation that does not impact negatively on the communities in the surrounding area.



Labour and Working Conditions Management Plan

Sub- Category	Worker Impacts\ Risks	Project Impacts\ Risks	Mitigation Measures	Monitoring	Monitoring Frequency	Responsibility
Recruitment and selection – how workers enter the organisation.	Perception of unfair recruitment and selection practices.	Community tensions – stopwork practices that affect productivity.	Human Resources policy and/or procedure that covers recruitment and selection processes including at least: • Selection criteria of each position • Method of recruitment • Places of recruitment • Transparency clauses • Use of Landowner Company\Integrated Land Groupstructures.	Assessment	Quarterly	Contractor
			 National content strategy that is transparent, well communicated and implemented to: Maximize work opportunities for local citizens and recruit in accordance with the geographic priorities determined by the production organization Enhance local employees' skills base through training and development programs. 	Verification	Monthly	Contractor
	Recruitment of individuals who, by virtue of age, would be exposed to hazardous situations and be subject to impaired social development.	workforce, potential non-compliance with national labour laws,	Human Resources and contracting policies and/or procedures that coverrecruitment and selection processes that specifically address issues associated with child labour.	Verification	Biannually	PWD/ Contractor
Conditions of	Perceptions that wages, salaries andbenefits are	Industrial action - work stoppages,	Human Resources policy and/or procedure that describes at least the	Verification	Quarterly	Contractor



Sub- Category	Worker Impacts\ Risks	Project Impacts\ Risks	Mitigation Measures	Monitoring	Monitoring Frequency	Responsibility
employment -	poor or that foreigners	absenteeism, sit-ins,	following:			
salaries/	are treated better and	sabotage.	Contract arrangements and content			
wages/	receive better		• Equal pay for equal work			
benefits.	conditions of employment.		 How wage surveys will be conducted to assess local conditions and industry averages 			
			• Process for pay increases			
			 Work bands and parallel payscales 			
			An effective employee complaints/grievance process.	Assessment	Monthly	Contractor
Labour relations	Different cultures meeting in the	Conflict arises between different	Cultural awareness programs during induction and 'lunch and learns'.	Verification	Quarterly	Contractor
cultural diversity.	workplace – feelings of distrust and suspicion	cultures or tribes resulting in tension,	Supervisors to undergo compulsory cultural awareness training.	Verification	Quarterly	Contractor
	of other cultural groups Perception that one's	which could lead to violence and work	A code of conduct to cover:	Verification	Quarterly	Contractor
	culture is not respected	stoppages.	• Respect for different cultures			
	orvalued	• Foreign workers	• Acknowledgement of cultural			
		feel threatened and leave, resulting in	differences in respect to diet, religious ceremonies and so forth			
		skills gap.	• Non-discrimination and equal opportunity			
			Harassment, types and consequences			
			Community "do's and don'ts"			
Labour relations – conflict	Workers feel aggrieved and don't know how to vent their grievances.	Workers embark on various forms of industrial action.	Human Resources policy and/or procedure that contains at least:	Assessment	Monthly	Contractor
handling.	vent then grievances.	They take matters	A worker grievance procedure			
		into theirown hands,	A disciplinary procedure			





Sub- Category	Worker Impacts\ Risks	Project Impacts\ Risks	Mitigation Measures	Monitoring	Monitoring Frequency	Responsibility
		which results in violence and conflict that affects workplace harmony.	 Workplace rules and regulations A demobilization procedure Industrial action handling protocols Workers to be informed of these procedures during induction training. Supervisors to undergo training on all these procedures. Female grievance officers are made available to female members of the workforce. Metrics with leading and lagging indicators to be kept in order to highlight labour relations areas in need of 		requestey	
Labour relations – worker engagement mechanisms.	Workers are not informed of activities or events that affect them Workers are unable to communicate collective issues that bother them Rumours\ misinformation spreads that concerns workers	Industrial action due to rumours or incorrect perceptions, Poor morale and an unproductive workforce	remedial action. Effective communication and engagement mechanisms including at least the following: • Worker committees • Regular written communications that go to all workers describing relevant operations activities • Use of notice boards. • Use of toolbox talks. • Ongoing supervisor-led Communication. Workers have the right to form or joina workers' organization such as a union.	Assessment	Monthly	Contractor
Project retrenchment	•Loss of work and	• Increase in	Comprehensive retrenchment procedure	Assessment	Quarterly	PWD/



Sub- Category effects on construction activities.	Worker Impacts\ Risks associated resentment towards Contractors Increased unemployment Community and household-level adjustments from cash-based to subsistence-based livelihoods for many demobilised workers Family and community impacts generated through loss of work by community/	Project Impacts\ Risks lawlessness of communities posing security threats for operations. • Decrease in morale of existing workers, leading to loss of productivity. • Blockades and disruption to supply lines. • Damage to Project assets resulting from retribution	 Mitigation Measures and strategy, whichincludes: Timing and number of workers to be retrenched – a staggered approach A communications strategy to minimise misinformation and rumours Alignment with community development activities Complaints/ grievance process to facilitate employee and contractor dispute resolution relating to retrenchment Personal viability training Engagement and consultation of relevant stakeholders, including families of retrenched workers 	Monitoring	Monitoring Frequency	Responsibility
	family members	Labour Accon	Consistent application of retrenchment packages to minimise the risk of inequitabletreatment. modation and Camp Management			
Labour	Accommodation is	Workers have low	Build camps to the minimum camp	Verification	Quarterly	PWD/
accommodation building specifications (camps).	considered substandard which leads to discontent amongst the residents and concerns about perceived health risks.	morale and perceive The Contractor to not	specifications for production	vermeauon	Quarterry	Monitoring Consultant



Sub- Category	Worker Impacts\ Risks	Project Impacts\ Risks	Mitigation Measures	Monitoring	Monitoring Frequency	Responsibility
Camp	Residents do not live in	Conflict escalates.	If a contractor is used to manage camps,	Verification	Monthly	Monitoring
management	harmony and the		they must have a proven trackrecord.	, 0111100001011	1 101101119	Consultant
practices.	potential for conflict		Implement an induction program to be			donourtant
	rises. Residents do not		attended by all residents that covers at			
	know how to complain		least the following:			
	or make agrievance.		Camp rules and regulations			
	_		Code of conduct			
			Camp grievance mechanism			
			Camp disciplinary procedure			
			Complaints system for food, dining, housekeeping and maintenance			
			Camp committee system			
			Community relations cultural awareness			
			Health, safety and security			
			Keep committee minutes, records of all			
			training conducted, complaints,			
			grievances and breaches of discipline. Use			
			this information to track trends and for			
			remedial action purposes.			
			Implement a mechanism for dialoguewith			
			camp residents on key issues such as food,			
			dining, housekeeping, recreational			
			activities and camp rulesand regulations.			
			Undertake room allocations in an open			
			and transparent manner using only			
			employment seniority as a criterion. Keep			
			separate but equal male and female			
			accommodation.			
			Implement appropriate levels of safetyand			
			security practices and ensure that only			
			residents are allowed in the			





Sub- Category	Worker Impacts\ Risks	Project Impacts\ Risks	Mitigation Measures	Monitoring	Monitoring Frequency	Responsibility
			accommodation – as well as day workers such as cleaning and maintenance staff. Strict ingress and egress control is required to ensure the security of the residents, particularly women. Procure camp supplies according to the operations procurement and supply chain management practices. Do not procure from vendors if it maylead to higher prices for local communities or encourage inmigration into the area.			
Food and dining.	Food is notculturally appropriate Queues are long The dining experience is a frustrating one leading to incidents in the dining hall between workers and n kitchen staff	 industrial action Incidents increase in the dining halls which could escalate to violence. 	3	Assessment and verification	Monthly	Monitoring Consultant





Sub- Category	Worker Impacts\ Risks	Project Impacts\ Risks	Mitigation Measures	Monitoring	Monitoring Frequency	Responsibility
			• Ensure that kitchen staff comply with all health regulations. Meet all the health, hygiene and food safety requirements described in the Minimum Health Specification Guidelines.			
Maintenance.	Equipment breaksdown affecting accommodation standards.	Worker health, safety and general welfare are affected, which in turn could affect the motivation and productivity of workers.	 Provide an efficient system for routine and preventive maintenance. Ensure that there are enough spare parts available for all critical equipment. 	Verification	Monthly	Monitoring Consultant
Laundry.	Workers have to wear dirty Personal Protective Equipment (PPE) or have to be issued with extra PPE.	Workers do not wear the appropriate PPE or wear dirty PPE, which may affecttheir health and safety.	 Ensure workers are provided with sufficient quantities of PPE. Provide a laundry system with a 24-hour turnaround time available at least three times a week. Clean sanitary facilities daily to ensure health and hygiene standards are met. Issue camp residents with soap and towels. Ensure all sanitaryfacilities have paper towels/hand blowers, toilet paper and soap for hand washing. 	Verification	Monthly	Monitoring Consultant
Housekeeping.	The general appearance of thecamp deteriorates making camp life unpleasant.	The overall camp experience is compromised which in turn leaves workers demoralized and unproductive.	 Ensure that campgrounds and common areas are routinely cleaned and organized with appropriate signages in place. Establish easily accessible, designated smoking areas which are clearly highlighted and regularly cleaned. 	Verification	Monthly	Monitoring Consultant
Recreation.	Workers spend most of their time inthe camps and could become disenchanted and	the local communities as workers impact	• Provide appropriate recreational facilities and activities. These should be discussed with the camp residents committee.	Assessment	Quarterly	Monitoring Consultant





Sub- Category	Worker Impacts\ Risks	Project Impacts\ Risks	Mitigation Measures	Monitoring	Monitoring Frequency	Responsibility
	bored. They may want to leave the camps and go into the local towns and villages in search of recreation.	search of recreation. An increase in alcohol consumption and prostitution could result due to the influx of workersinto local communities.	Ensure that equipment and facilities are kept clean and well maintained.			
Security.	Inconsistent and aggressive behavior of security personnel towards workers can result in tensions and conflict in the workplace and a perception of human rights abuses.	Insufficient training and control of security personnel can lead to the inappropriate use of	 Ensure that camp security personnel meet at least the following requirements: Have not been implicated in pastabuses Are trained in appropriate conduct towards workers and community members including: Exercising constraint and caution and understand howforce may be used Respecting human rights Behaving consistently Knowing and abiding byapplicable laws Fostering good community relations through their interaction and behavior towards the workforce and communities 	Assessment	Quarterly	Monitoring Consultant
Community relations.	Communities are negatively impacted by camp activities: noise, waste, traffic, lighting and so forth. This may result in negative actions towards camp operations such as road closures and the prevention of workers or suppliers from entering the worksite.	from going to work,	 Implement control measures to avoid / minimize the impacts of camp and living conditions on communities. Limit foreign worker interaction with communities and provide cultural sensitivity awareness training to facilitate appropriate interaction with communities. 	Assessment	Quarterly	Monitoring Consultant





Annexure 7 Gender Action Plan





Gender Action Plan

The Gender Action Plan covers two segments of women: one, the women workforce employed in the construction work and second, the local women and girls living in the villages located in the vicinity of the project. Regarding the first, there are various constitutional and legal provisions for gender equality and women's empowerment, some of which are listed below:

Equal Remuneration Act, 1973 provides for payment of equal remuneration to men and womenworkers for the same work of similar nature without any discrimination. To ensure social security to the workers including women in the unorganized sector, the Government has enacted the Unorganized Workers' Social Security Act 2008.

The Maternity Benefit Act, 1961 and The Maternity Benefit (Amendment) Act, 2017 regulateemployment of women in certain establishments for a certain period (26 weeks) before and afterchildbirth and provides for maternity and other benefits.

The Sexual Harassment of Women at Workplace (Prevention, Prohibition and Redressal) Act (POSH), 2013

The Vishakha Guidelines were a set of procedural guidelines for use in India in cases of sexual harassment. They were promulgated by the Indian Supreme Court in 1997 and were superseded in 2013 by the Sexual Harassment of Women at Workplace (Prevention, Prohibition and Redressal) Act, 2013, which covers all women, irrespective of their age or employment status and protect them against sexual harassment at all workplaces both in public and private sector, whether organized or unorganized.

Sexual harassment includes such unwelcome sexually determined behavior (whether directly or by implication) as a) physical contact and advances; b) a demand or request for sexual favors; c) sexually colored remarks; d) showing pornography; e) any other unwelcome physical verbal or non-verbal conduct of sexual nature.

Where any of these acts is committed in circumstances where the victim has a reasonable apprehension that in relation to the victim's employment or work whether she is drawing salary, or honorarium or voluntary, whether in government, public or private enterprise such conduct can be humiliating and may constitute a health and safety problem.

In addition to ensuring compliance with the other provisions stipulated, the Sexual Harassment Act casts certain obligations upon the employer to, inter-alia,

- provide a safe working environment
- display conspicuously at the workplace, the penal consequences of indulging in acts that may constitute sexual harassment and the composition of the Internal Complaints Committee
- > organize workshops and awareness programmes at regular intervals for sensitizing employees on the issues and implications of workplace sexual harassment and organizing orientation programmes for members of the Internal Complaints Committee
- treat sexual harassment as a misconduct under the service rules and initiate action for misconduct.
- ➤ The employer is also required to monitor the timely submission of reports by the Internal Complaints Committee.



Women in Construction Activities

The construction contractor will set up their construction camps on identified locations where labor force required for the construction activities will be provided with temporary residential accommodation and other necessary infrastructure facilities. The labor force required for the construction activities will mostly be of semi-skilled and high-skilled categories. In addition, there will be requirement of unskilled labor where women will certainly contribute. Apart from this, women as family members of the skilled and semi-skilled laborers may also stay in the construction camps and will be indirectly involved during the construction phase. The families of labor will include their children also. Foreseeing the involvement of women both directly and indirectly in the construction activities, certain measures are required to be taken towards welfare and wellbeing of women and children in particular during the construction phase.

Specific Provision for Women in the labour Camps

It needs to be pointed out that females along with the male members of the family may be engaged in the construction work and stay in temporary construction camps. They are likely to face many adverse conditions and realizing this, several welfare provisions mentioned under this section have been planned directed to cover all the women and children living in the construction camp.

Temporary Housing

During the construction work phase, the families of laborers/workers should be provided with residential accommodation suitable to nuclear families.

Health Centre

Health problems of the workers should be taken care of by providing basic health-care' facilities through health centers temporarily set up for the construction camp. The health center should have at least a visiting doctor, nurses, general duty staff, free medicines and minimum medical facilities to tackle first-aid requirements or minor accidental cases, linkage with nearest higher order hospital to refer patients of major illnesses and critical cases. Apart from this, the health center should be provided with regular vaccinations required for children.

Day Crèche Facilities

It is expected that among the women workers there will be mothers with infants and small children. Provision of a day crèche may solve the problems of such women who can leave behind their children in such crèche and work for the day in the construction activities. The crèche should be provided with at least a trained worker to look after the children. The worker, preferably women, may take care of the children in a better way. In cases of emergency, she, being trained, can tackle the health problems of the children and can organize treatment linking the nearest health center.

Proper Scheduling of Construction Works

Owing to the demand of a fast construction work it is expected that a 24 hours long work schedule would be in operation. Women should be exempted from night shifts works as far as possible.

Education Facilities for children

The construction workers are mainly mobile groups of people. They are found to move from one place to another taking along their families with them necessitating the need for educating their



children at the place of their work. For this at least primary schools are required to be planned near the construction camps. Wherever feasible, day crèche facilities could be extended with primary educational facilities. Alternatively, evening classes can be arranged for these children in the local schools.

Women in the villages in the project area

There is likelihood of Sexual Harassment of women and instances of Gender Based Violence due to the influx of the large number of outsiders, construction labour who will be staying in the area for the entire duration of construction and the drivers, cleaners and a host of transporters and petty traders who will be frequenting the area. A proper code of conduct for the resident work force and guidelines for the visitors will be put in place to deter them from any unwarranted behavior towards local women and girls.

The POSH/PASH of the project proponent will be prominently displayed at the labor camps and work sites. Section on GBV and the salient features of PASH/POSH will also be included in the orientation training modules for the labour and staff. At the time of joining, the staff and labour will have to sign the Code of Conduct and give to the HR department for filing.

Gender Based Violence

GBV is any harmful act that is perpetrated against a person's will and that is based on socially-ascribed gender-related differences between people. It includes acts that inflict physical, sexual or mental harm or suffering, threats of such acts, coercion, and other deprivations of liberty. These acts can occur in public or in private.

Sexual exploitation and abuse (SEA) is any actual or attempted abuse of a position of vulnerability, differential power, or trust, for sexual purposes, including, but not limited to, profiting monetarily, socially or politically from the sexual exploitation of another. Project beneficiaries and members of project-affected communities, especially women, may experience SEA. Sexual harassment (SH) includes unwelcome sexual advances, requests for sexual favors, and other unwanted verbal or physical conduct of a sexual nature. SH may occur between personnel/staff working on the Project.

The Activity Plan defines Gender-Based Violence (GBV), describes the mechanism available to address such incidents, assesses the project scenario and potential risks for GBV and develops a plan for building capacity and increasing awareness amongst workers, laborers regarding socially/culturally appropriate behavior that would ensure that the project community and women in particular are safe, secured, and not vulnerable to abuse.



Table 7: Sample GBV Prevention Action Plan

Objective	Activity	Responsible Agency
Assess Potential Risk of GBV	Rapid assessment of worksite, project footprint (e.g. community structure, local self-governance, national regulations, history of incidence), type of workers (local ormigrant) for possible GBV risk.	As part of the social impact assessment (to be updated at the time of construction).
Inclusive development	 Engage women in project planning and implementation Incorporate women's feedback in project design and construction schedule Organize systematic consultations with women to ensure continuous feedback on projects and identify any gender- sensitive adverse impacts 	
Training – women	 Sensitization of women on GBV and women's rights to avoid/avert such incidents Sensitization of women on actions to be taken in caseof GBV 	
Training – Men	 Sensitization of male workers on GBV and women's rights to avoid/ avert such incidents Sensitization of male workers on actions to be takenin case of GBV Sensitization of male workers on appropriate socially and culturally acceptable behaviour towards women Training of managers on methods of dealing with cases of GBV 	
Awareness generation	 Distribution of leaflets propagating gender- appropriate behaviour Signing of self-declaration format on commitment towards gender-sensitive behaviour 	

Special Measures for Controlling STD and AIDS

Solitary adult males usually dominate the labor force of construction camps. They play a significant role in spreading sexually transmitted diseases. In the construction camps as well as in the neighboring areas they are found to indulge in physical relations with different women. This unhealthy sexual behavior gives rise to STDs and AIDS. While it is difficult to stop such activities, it is wise to make provisions for means of controlling the spread of such diseases. Awareness camps for the target people, both in the construction camp and neighboring may help to a large extent in this respect for controlling the deadly disease.

Gender Monitoring Indicators

Following indicators would be used to adequately monitoring the Gender and Accountability Action Plan:

- Number of women employed as a percentage of total persons employed in construction activities.
- Number of women workers earning same wage as men workers, as a percentage of total womenworkers employed in construction activities.
- Availability of basic amenities and separate toilet at campsite.
- Constitution of "GRC" at site to register cases of sexual harassment.





- Number of CoCs signed vis-a-vis number of labour and staff.
- Addition of salient features of PASH/POSH in the TBT.

Appointment of Special Officer

An officer shall be inducted as GAAP officer and shall be responsible for the implementation of the GAAP, SMP and EMP along with grievance redressal. The Environment and Social Expert of the External Monitoring Consultant can be nominated as the GRO. He should maintain all records related to Actions taken under the Gender Action and Accountability Plan, grievances received, and decisions taken in the meetings of the GRC and also act as the coordinator between the different agencies involved in the implementation of the project.



Annexure 8

Assam Land Acquisition on Factor/ Multiplier of Acquired Rural Land



পঞ্জীভক্ত নম্বৰ - ৭৬৮ /৯৭

Registered No.-768/97



THE ASSAM GAZETTE

অসাধাৰণ EXTRAORDINARY প্ৰাপ্ত কৰ্ত্ত্বৰ দ্বাৰা প্ৰকাশিত PUBLISHED BY THE AUTHORITY

নং 295 দিশপুৰ, মঙ্গলবাৰ, 23 ডিচেম্বৰ, 2014, 2 পুহ, 1936 (শক) No. 295 Dispur, Tuesday, 23rd December, 2014, 2nd Pausa, 1936 (S.E.)

GOVERNMENT OF ASSAM

ORDERS BY THE GOVERNOR

REVENUE & D.M. (L.R.) DEPARTMENT : : LAND ACQUISITION BRANCH

NOTIFICATION

The 22nd December, 2014

No RLA 300/2013/Pt-II/7 - Whereas sub-section (1) of section 26 of the Right to Fair Compensation and Transparency in Land Acquisition, Rehabilitation and Resettlement Act, 2013 (30 of 2013) (hereinafter referred to as "the said Act) the Collector has to determine the market value of the land to be acquired;

And whereas, as per sub-section (2) of section 26 of the said Act, the market value calculated as per sub-section (1) of section 26 of the said Act shall be multiplied by a factor as specified in the First Schedule of the said Act;

And whereas, as per the First Schedule of the said Act, the manner of determination of value of land in case of rural areas is 1.00 (one) to 2.00 (two) which is based on the distance of project from Urban area, is to be notified by the appropriate Government:

And whereas, as per sub-clause (i) of clause (e) of section 3 of the said Act, the Government of Assam is an appropriate Government in relation to the land situated within the territory of the State of Assam; and

Now, therefore, in exercise of the powers conferred under sub-section (1) and (2) of section 26 read with First Schedule of the said Act, and of all other powers enabling on its behalf, the Government of Assam hereby notifies that when the land to be acquired is situated in rural area, the factor by which the market value as calculated by the Collector as per sub-section (1) of section 26 of the said Act, will be equal to 1.5 (one and half times) if the radial distance of the land is up to 10 Km. from urban area and equal to 2 (two times) if the radial distance of the land is beyond 10 Km from urban area.

S. C. DAS,

Addl. Chief Secretary to the Govt. of Assam, Revenue & D.M. Department, Dispur.

Guwahati -- Printed and Published by the Dy. Director (P & S), Directorate of Ptg. & Sty. Assam, Guwahati-21. Ex Gazette No. 589 - 300 + 10 - 23 - 12 - 2014.





Annexure 9

Addendum to R&R Policy Framework of Assam State Roads Project, Feb 2018





ASSAM STATE ROADS PROJECT

Addendum to Resettlement Policy Framework

1. INTRODUCTION

The Policy and Legal Framework relating to land and resettlement and rehabilitation (R&R) of Assam State Roads Project was promulgated and in operation since year 2012 for the project. The Government approved the R&R policy framework and Entitlement Matrix indicating quantum of compensation/assistance to the various impact categories vide notification no. RBPC.723/2010/75 dtd 17th April,2012. The land acquisition process for the project are being followed under the provision of the Land Acquisition Act.1894 and 95% land for the project have already been acquired.

The revision of policy however becomes necessary as the Government of India has brought in force a new act viz, the "Right to Fair Compensation and Transparency in Land Acquisition and Rehabilitation and Resettlement Act.2013"(RFCTLARR) with effect from 1-1-2014. The existing project R&R Policy including Entitlement Matrixhas therefore been revised incorporating and incompliance to the provisions of the RFCTLARR. Since the LA process following the RFCTLARR Act.2013 will take considerable time and the project is in advance stage, the land acquisition for the project will follow the process of Assam Land (Requisition & Acquisition) Act.1964 by amending the Entitlement Matrix ensuring that the compensation and R&R assistance are as per prescribed in the RFCTLARR Act.2013. The land will be acquired following the process of Assam Land Act, 1964 but the compensation and R&R assistance will be paid as per the amended entitlements presented below. The revised entitlement provisons provided in this Addendum is applicable retroactively for land notified for acquisition after January 1, 2014.

THE KEY PROVISION OF ASSAM LAND (REQUISITION AND ACQUISITION) ACT, 1964.

The Assam Land (Requisition and Acquisition) Act.1964 has came into force from 3rd August,1964. If the opinion of the State Government or any person authorized in his behalf by the state Government it is necessary so to do, for maintaining supplies and services essential to the life of community of for providing proper facilities for accommodation, transport, communication, irrigation, flood control and anti erosion measures including embankment and drainage or for providing land individually or in groups to landless, flood affected or displace person, the state Government or the person so authorized, as the case may, may, by order in writing, requisition any land and may make such further orders as appear to it or to him be necessary or expedient in connection with the requisition.

 When it is necessary to requisition any land, the person interested in the land shall be informed of the intension of requisitioning his land in the form of a notice in Form "A". The person interested may make written representation, if any, against it within 15 days from





the date of receipt of such information.

- 2. An order of requisition under S.3(1) shall be in Form "B"
- 3. An order S.4(1) of the Act. Shall be in Form "C" where the surrender or delivery of possession is to be made to any person other than the collector, the later shall issue an order authorizing the person before an order for surrender or delivery of possession is issued.
- 4. Where any land has been requisitioned under S.3, the state Government may acquire such land under S. 6(1) or S.9(1) publishing notice in official Gazette in Form "D" or Form "F"
- 5. After the publication of a notice under S.6(1) or S.9(1), the collector shall cause public notice to be given at convenient place, stating that the State Government has acquire the land, and that claims to compensation for all interest in such land may be made to him.

THE RIGHT TO FAIR COMPENSATION AND TRANSPARENCY IN LAND ACQUISITION, REHABILITATION AND RESETTLEMENT (RFCTLARR) ACT, 2013

The Right to fair Compensation and Transparency in Land Acquisition, Rehabilitation and Resettlement Act (2013) is applicable to the whole of India except the state of Jammu and Kashmir. The provisions of this Act relating to land acquisition, compensation, rehabilitation and resettlement, shall apply, when:

- Government acquires land for its own use, hold and control, including land for Public sector undertakings.
- Government acquires land with the ultimate purpose to transfer it for the use of private companies for stated public purpose
- Government acquires land for Public Private Partnership Projects.
- Schedule I outlines the proposed minimum compensation based on a multiple of market value.
- Schedule II through VI outlines the resettlement and rehabilitation entitlements to land owners and livelihood losers, which shall be in addition to the minimum compensation per Schedule I.

Below elaborates some important provisions:

- Section 16 of the Act briefs on the preparation of RAP, publication and public hearing of RAP.
 Relevant points include: (a) Upon the publication of the preliminary notification by the collector, the Administrator for Rehabilitation and Resettlement shall conduct a survey and undertake a census of the affected families.
- A draft Rehabilitation and Resettlement Scheme shall be prepared by the Administrator which shall include particulars of the R&R entitlements of PAPs. The draft shall include time limit for implementing the Scheme. The Scheme shall be discussed in the concerned Gram Sabha or Municipalities.





- A public hearing shall be conducted after adequate publicity about the date, time and venue in the affected area. Following the public hearing, the Administrator shall submit the draft Scheme along with a specific report on the claims and objections raised in the public hearing to the Collector.
- As per Section 25, the Collector shall make an award within a period of twelve months from the
 date of publication of the declaration and if no award is made within that period the entire
 proceedings for the acquisition of the land shall lapse, provided that the appropriate Government
 shall have the power to extend the period in circumstances justifying the same and any such
 decision to extend the period shall be recorded in writing and be notified and uploaded on the
 website of the authority concerned.
- Section 25, 29 and 30 of the Act briefs on the methodology of determining the market value of the land and other properties.
- After determining the total compensation to be paid, a "Solatium" as prescribed in the Act shall be added to the compensation.

Issues and Quantum of LA: After the effectiveness of RFCTLARR from January 1, 2014, the balance land remained to be acuired is 5.6 hectares. Differential compensation amount to be paid is for 13.5 hectares of land as the awards for this quantum of land was declared after January 1, 2014.

4. ENTITLEMENT MATRIX FOR RESETTLEMENT AND REHABILITATION

Following the principles and requirements of new LA and R&R Act 2013 (RFCTLARR), a revised Entitlement Matrix has been prepared for the project and presented in Table 1.

Entitlement Matrix (Table-1)

SI. No.	Category	Type of Loss	Entitlements	Details
1	Private Property	Loss of Land (Agricultural, Homestead, Commercial)	a, Land will be acquired under Assam Land (Requisition & Acquisition) Act. 1964 and compensation will be paid as per the provisions of RFCTLARR Act. 2013. b. Annuity/ lump sum or employment benefits as per schedule 2 of RFCTLARR Act2013, will be	Higher of (i) market value as per Indian Stamp Act, 1899 for the registration of sale deed or agreements to sell, in the area where land is situated; or (ii) average sale price for similar type of land, situated in
			provided to all those who become landless or already be marginal land owners and also those who lose more than 1 hectare of unirrigated or half hectare of irrigated land	the nearest village or nearest vicinity area, ascertained from the highest 50% of sale deeds of the preceding 3 years;



SI. No.	Category	Type of Loss	Entitlements	Details
				Market value to be multiplied by factor 1.5 (one and half times) for land within the radial distance of 10 km from the urban area and 2 (Two times) if the radial distance of the land beyond 10 km from the urban area. Plus 100 % solatium and 12% interest from date of preliminary notification to award.
2	Private Property	Loss of residential structure	In addition to compensation for land and assistance above under sl. No.1 a. Replacement value of the structure and other assets as per current PWD scheduled rates without deducting depreciation value and with 100% solatium. b. Right to salvage material: c. All physically displaced families will receive one time subsistence allowance of Rs. 36000. d. All physically displaced families will receive one time shifting assistance of Rs. 50000. e. All physically displaced families will receive one time resettlement allowance of Rs. 50000. f. For those who lost a house and have to relocate will be provided an alternative house as per IAY specifications in rural areas; and in urban areas a house will be provided which will not be less than 50 sq. m. or cash Rs 1,50,000 in lieu of house g. For partially affected structure, additional 25% of structure value will be given.	The stamp duty and other fees payable for registration of house allottedshall be borne by the Project
3.	Private Property	Loss of commercial s	In addition to compensation for land and assistance above under sl. No.1 a. Replacement value of the structure and other assets as per current PWD scheduled rates without deducting depreciation value and with 100% solatium.	



SI. No.	Category		Type of Loss	Entitlements	Details
				b. Right to salvage material. c. All physically displaced families will receive one time subsistence allowance of Rs. 36000. d. All physically displaced families will receive one time shifting assistance of Rs. 50000. e. All physically displaced families will receive one time resettlement allowance of Rs. 50000. f. f. For partially affected structure, additional 25% of structure value will be given.	
4.	Private Property	Impact to Tenants	Tenant Residential	a. One month notice to vacate the rental premises b. Rental allowance at Rs. 2000/- per month in rural area and Rs. 3000/- per month in urban areas for six month. c. Shifting assistance of Rs. 10,000/-	
			Tenant: Commercial	a. One month notice to vacate the rental premises b. Rental allowance at Rs. 2000/- per month in rural area and Rs. 3000/- per month in urban areas for six month. c. Shifting assistance of Rs. 10,000/- d. Commercial tenants will receive one time grant of Rs. 25000/- for loss of trade/self employment.	
			Tenant: Agricultural	In case of agricultural tenants advance notice to harvest crops or compensation for lost crop at market value of the yield determined by the Agricultural Department.	
5.	Illegal use of RoW	Impact to Non Title Holder	Encroachers	a. Replacement cost of the affected structure calculated at current PWD scheduled rates without deducting depreciation value. b. Right to salvage material. b. Advance notice for harvesting crop.	
			Squatters (Residential/Commercial)	a. Replacement cost of the affected structure calculated at current PWD scheduled rates without deducting depreciation value. b. Right to salvage material. c. Shifting allowance of Rs.10,000/- d. Transitional allowance of Rs.12000/-	



Annexure 10

Terms of Reference of RP Implementation Agency





1. Background

The Asom Mala program will be executed by the Chief Engineer (EAP), of PWRD, GoA. A Program Management Unit (PMU) at Guwahati is formed under the Chief Engineer (EAP). A Project Coordination and Management Consultant (PCMC) has been selected to assist the PMU for planning, execution and monitor the Asom Mala program. The Detailed Project Report (DPR) of roads is being prepared by the DPR Consultants. There will be Authority Engineer/ Construction Supervision Consultants (CSC), who will act as designated Engineer for the civil works contract with contractors to execute the civil construction. The Asom Mala program will be implemented through the Project Implementation Units (PIU) constituted as district level PWRD divisions.

The Assam Secondary Road Network Improvement Project (ASRIP), through loan assistance from the Asian Infrastructure Investment Bank (AIIB), is one of the projects under Asom Mala program. A Resettlement Planning Framework (RPF) for ASRIP, is being prepared with Direct Purchase Policy of the state, relevant national and state Acts, Rules, Policies and Guidelines and Environmental and Social Framework (ESF) of AIIB. The RPF outlines objectives, policy principles and procedures for land purchase, land acquisition, compensation, mitigation measures and other assistance for Displaced Persons (DP)¹ or Displaced Families (DF) including the mitigation measures of the non-titled Displaced Persons.

The detailed Social Impact Assessment (SIA) will be prepared based on complete enumeration of Displaced Families (DFs) and socio-economic data/ information of impacted DFs generated through sample surveys. The SIA of the DFs will be taken up for each road so as to determine the magnitude of displacement and potential losses, and identify vulnerable groups. The Resettlement Plan (RP) and Indigenous Peoples Plan (IPP), if required, will be prepared on the findings of the SIA and the guidelines of the RPF by ascertaining cost of resettlement and formulate a resettlement and rehabilitation plan for implementation for each road project falling under Involuntary Resettlement.

The Chief Engineer (EAP) intend to engage Consultancy services for implementation of Resettlement Plans of ASRIP Projects. The detail of the Consultancy packages and respective timeline for implementation of Resettlement Plans under these packages are provided in Annexure-1A and TentativeStaff Requirement for each package is provided in Annexure -1B of these terms of reference.

2. Objective(s) of the Assignment

The objective of the assignment are:

- (i) To implement the Resettlement Plan effectively for persons affected due to road improvement and widening works under the project;
- (ii) To conduct meaningful consultations, create people's participation in the project,

¹ In the context of involuntary resettlement, displaced persons are those who are physically displaced (relocation, loss of residential land, or loss of shelter) and/or economically displaced (loss of land, assets, access to assets, income sources, or means of livelihoods) because of (i) involuntary acquisition of land, or (ii) involuntary restrictions on land use or on access to legally designated parks and protected areas. It covers them whether such losses and involuntary restrictions are full or partial, permanent or temporary.





conductverification surveys; and

(iii) To update respective Resettlement Plan, if required, in line with the Resettlement PlanningFramework for ASRIP.

3. Scope of Services / Tasks of the consultant

3.1 The tasks of the consultant shall inter alia include:

- A. Documentation and Due Diligence during Direct Purchase of land through negotiated settlementunder Direct Purchase Policy of the State.
- B. Resettlement of non-titled displaced persons and displaced persons of Land Acquisition through Assam RFCTLARR Rules 2015:
 - conducting detailed verification survey of physically and economically displaced persons and identifying poor, female headed and vulnerable households affected by the project;
 - (ii) preparing the list of the actually affected persons and update Resettlement Plan Database
 - (iii) facilitating process of disbursement of compensation to the displaced persons, coordinating with the revenue department and informing the displaced persons of the compensation disbursement process and timeline;
 - (iv) assisting displaced persons in opening joint bank accounts, explaining the implications, rules, and obligations of a joint account and how (s)he can access the resources (s)he is entitled to;
 - (v) Identify training needs of the displaced persons and recommend suitable training programs for income restoration;

C. Resettlement planning and implementation:

- (i) supporting PIU in ensuring a smooth transition (during the partial or full relocation of the displaced persons), helping them to take salvaged materials and shift from the affected structure, if required;
- (ii) conducting meaningful, consultation and ensuring disclosure of Resettlement Plans in an accessible manner to the affected persons;
- (iii) establishing a grievance redress mechanism;
- (iv) keeping detailed records of progress and establishing monitoring and reporting systems of resettlement;
- (v) acting as the information source for community interaction with the project, and liaising between Community, Contractors, Authority Engineer/ CSC, PIU, PMU and other relevant stakeholders, if any, during the execution of the works; and
- (vi) providing advice and other support to PIUs as required.



3.2 Responsibilities for Implementation of the RP

- The Consultant shall verify information in the RP and update RP, if required.
- Verify and if require, append, actual losses of the non-titled Displaced Persons (DP) and validate data provided in RP and make suitable changes with supporting documentary evidence, if required.
- Prepare Micro Plans of the non-titled displaced families, update and submit to the PIU and PMU.
- ➤ The Consultant shall establish rapport with DPs, consult and provide information to them about the respective entitlements as proposed under the RP.
- ➤ All meetings and decisions taken in the meeting regarding RP implementation and other social issues of the project shall be documented.
- ➤ During the verification of the eligible DPs, the Consultant shall ensure that all the DFs are contacted and consulted either in groups or individually. The Consultant shall specially ensure consultation with Women DPs, Indigenous Peoples, Tribal Populations and other vulnerable groups from the DFs, especially women headed households and affected tribal households.
- Participatory methods should be adopted in assessing the needs of the DPs, especially with regard to the vulnerable groups of DPs. The methods of contact may include gram sabhas, village level meetings, gender participation through group's interactions, and Individual meetings and interactions.
- The Consultant shall explain to the DPs, the provisions of the policy and the entitlements under the RP. This shall include communication to the roadside squatters and encroachers and respective villages/ community, if required, about the need for their affection, thetimeframe for their removal and their entitlements.
- > The Consultant shall disseminate information to the DPs on the possible consequences of the project on the communities' livelihood systems and the options available, so that theydo not remain ignorant.
- ➤ The Consultant will monitor to restrict involvement of child labour in the civil construction work in each package.
- > The Consultant shall assist the project authorities in ensuring a smooth transition (during the part or full relocation of the DPs), helping the DPs to take salvaged materials and shift.
- ➤ In close consultation with the DPs, the Consultant shall inform the PIU/ PMU/ Contractor(s)/ CSC/ Authority Engineer about the shifting dates agreed with the DPs in writing and the facilitate feasible arrangements required by the DPs with respect to their entitlements.
- ➤ The Consultant shall assist the DFs in opening joint bank accounts explaining the implications, the rules and the obligations of a joint account and how s/he can access the resources s/he is entitled to.
- > The Consultant should assist the DFs for electronic transfer of Compensation / Assistance.



➤ The Consultant shall facilitate the DPs in finding suitable livelihood restoration options and help them in regaining their loss of livelihoods.

3.3 Accompanying and Representing the DPs at the Grievance Redress Committee (GRC) Meetings

- The Consultant shall nominate a suitable person(s) (from their staff) with dedicated mobile number(s) in suitable smart phone(s), to be member(s) of the GRCs.
- > The Consultant shall make the DPs aware of the existence and functioning of GRCs
- ➤ The Consultant shall help the DPs in filling the grievance application and also in clearing their doubts about the procedure as well as the context of the GRC award.
- ➤ The Consultant, on behalf of the PIU, shall record the grievances, investigate about their authenticity and bring it to the notice of the GRCs within stipulated time of receipt of the grievances from the DPs. They shall submit a draft resolution with respect to the particular grievance of the DPs, suggesting multiple solutions, if possible, and deliberate on the samein the GRC meeting.
- Accompany the DPs to the GRC meeting on the decided date, help the DPs to express his/ her grievance in a formal manner, if requested by the GRC, and again inform the DPs of the decisions taken by the GRC within stipulated time of receiving a decision from the GRC.

3.4 Carry out Public Consultation

- In addition to counselling and providing information to DPs, the Consultant will carry out frequent and periodic meaningful consultation, Gender Consultation and Tribal Consultation (if any), with DPs and other stakeholders in all affected habitation/hamlets/villages of the road stretches.
- > The Consultant would organise meaningful awareness campaign on Road Safety in all major habitation/ hamlets/ villages of the road stretches.
- ➤ The Consultant, along with the PIU, would also organise meaningful HIV/ AIDS awareness campaign in all major habitation/ hamlets/ villages of the road stretches.

3.5 Assisting the PIU with the Project's Social Responsibilities

- > The Consultant, along with the PIU, has to pursue and expedite the Direct Purchase procedure of Land and Land Acquisition procedures, if any, with the district administration and Revenue Department, if required.
- ➤ The Consultant shall support and assist the PIU to implement the project in field and all other project related activities in social aspects, HIV/AIDS awareness, including collaborationwith the line agencies.

3.6 Monitoring and Reporting

The RP includes provision for monitoring by Consultant and quarterly and mid-term monitoring and evaluation by independent external agency. The Consultant involved in





the implementation of the RP will be required to supply all relevant information, documents to the external monitoring consultants.

3.7 Administrative Responsibilities of the RP Implementation Agency (RIA)

The administrative responsibilities of the RIA will include:

- ➤ Site offices shall be established by the Consultant in near each of the road corridors of ASRIP, where the DPs of the respective roads can have easy access. The Team Leader office/ Main office may be at Guwahati or double up with any of the site offices. The Consultant may propose different location in project region as they deem best fit for delivering the assignment, but the same has to be consistent with the financial proposal.
- ➤ Establish proper office with adequate office infrastructure, e.g., Office furniture, Computers, Printers, Scanners, internet connectivity etc. so that the work will not be hampered.
- ➤ There should be at least one female person in the main office (preferably as Key Personnel) as well as at least one female person in each of the site offices.
- Working in close co-ordination with the Social Specialist of Program Coordinating and Management Consultant (PCMC) and/or Program Management Unit (PMU), Asom Mala;
- > Supporting the PIU in implementation of RP.
- ➤ The Consultant has to closely coordinate and cooperate with the Construction Supervision Consultant(s)/ Authority Engineer(s), Civil Work Contractors and other relevant Stakeholdersin favour of the ASRIP.
- > The Consultant should assist the PIU to prepare/ update all relevant information, data and reports as per the instruction and guidance from PMU and PCMC and provide all data and reports to PMU & PCMC on their requirement
- ➤ Co-ordinate with different levels of the Grievance Redress Committees in redressing grievances;
- Conduct all public meetings, information campaigns and provide full information to the stakeholders and affected community;

4. Inputs for Professionals

The composition and inputs of professionals is given in Annexure 1B





5. Qualification Requirements for the Key Experts

Sl.	Designation	Qualification	Experience	Remarks
	Key Experts			
1.	Team Leader cum Resettlement Expert	Post Graduate in Social Subject, viz., Social Work/ Sociology/ Political Sciences/ Economics/ Socio- economics/ Public Administration/ Anthropology/ Philosophy/ Gender Studies/ Rural Development etc. or equivalent	10 years' experience with R&R implementation experience of at least three projects assisted by MDB	1 Person fulltime for entire duration of assignment
2.	Social cum Gender Specialist	Post Graduate in Social Subject, viz., Social Work/ Sociology/ Political Sciences/ Economics/ Socio- economics/ Public Administration/ Anthropology/ Philosophy/ Gender Studies/ Rural Development etc. or equivalent Or, Graduate in any discipline withPost Graduate in Gender Studies or equivalent	7 years' experience with R&R implementation/ Gender study experience of at least one project assisted byMDB	1 person fulltime for entire duration of assignment
3.	Community Mobiliser	Graduate in Social Subject, viz., Social Work/ Sociology/ Political Sciences/ Economics/ Socio- economics/ Public Administration/ Anthropology/ Philosophy/ Gender Studies/ Rural Development etc. or equivalent	· · · · · · · · · · · · · · · · · · ·	At least 1 person in Main Office and at least 1 person for each road corridor of the assignment
	Support Staff			
4	Documentation Assistant cum Office Manager	Preferably Graduate in any discipline	Preferably 3 years of experience	1 person each in Main office and all site offices
5	Social Surveyors	discipline	Preferably 1-3 years of experience	At least 2 persons for each road corridor of the assignment
6	Computer Assistant	-	Preferably 3 years of experience	1 person each in Main office and all site offices
7	Cook cum Multipurpos e Assistant			1 person each in Mainoffice and all site offices

The consultant may propose addition/ alteration in the tentative personnel requirement, but those have to be correctly reflected in the financial proposal.



6. Responsibility of the Key Persons:

The responsibilities of the Key Personnel to be performed are summarized below:

Sl.	Designation	Responsibilities
1.	Team Leader cum Resettlement Expert	 Overall responsibilities on all the work of implementation of Resettlement Plan Close Coordination with the Social Specialist of PCMC and PMU, Asom Mala Overall coordination with the PMU, PIU and District Administration and other departments Attend and present in all meetings with PMU and PCMC Provide Training, Guidance and coordinate with the team on RP Implementation Preparation and submission of deliverables in time Updation of Resettlement Plan, if required Assist PIU in RP Implementation, GRC etc. Overall coordination for organizing meetings, participate in all requisite meetings etc.
2.	Social cum Gender Specialist	 Assist the Team Leader of RP Implementation Agency in all implementation aspects Assessing women issues and devising programmes for women Designing and implementing community outreach and awareness programmes Needs assessment for preparing mitigation programmes for women and other marginalized sectors Coordination HIV/ AIDS awareness programmes Educate DPs on entitlements and requirement to relocate Prepare income restoration plans Participatory exercises Report preparation
3.	Community Mobiliser	 First level field coordination officer for RP Implementation Coordinate field verification, Socio-Economic Surveys, land measurements and updation of land records Educate DPs on entitlements and requirement to relocate Prepare income restoration plans Coordinate participatory exercises Coordination of Asset valuation Negotiations of consent awards and new land for relocation Coordinate to resolve land disputes, if any Identification and coordination of relocation of individual properties and CPRs Field Coordination On-site Verification Socio-Economic Survey Micro Plan Preparation

7. Reporting Requirements and Time Schedule for Deliverables

The Consultant will prepare and submit the qualitative reports as listed or any other report as required by PCMC or Employer, presentations as and when required and minutes of meetings held time to time in he format prepared by the Consultant and approved by the Employer/ (except for inception report).



Reports to be submitted

Sl.	Report	Frequency	Due Date	Hard copy Submission to
1.	Inception Report	One Time	Within 30 days after commencement of services.	All PIUs, PMU & PCMC
2.	Monthly Progress Reports of each road corridors	monthly	By 5th day of month following the reporting month	Respective PIU, respective Authority Engineer/ CSC
3.	Quarterly Progress Reports	Quarterly	By 10th day of month following every quarter since start of assignment	All PIUs, Authority Engineer, CSC, PMU, PCMC
4.	Assignment completion report	One time for each corridor	Within 30 days after commencement of services of the corridor	Respective PIU, respective Authority Engineer/ CSC, PMU, PCMC
5.	Final Report (assignment completion report)	One Time	Within 30 days of completion of total services	All PIUs, PMU & PCMC

Proper documentation will be done with all photographs, documents, photocopies etc. along with the soft copies of the documents and files used and prepared for the assignment. All reports will be in English language, however supporting documents may be in local languages, for which summaries and outcomes will be provided in English. A hard copy of the report along with the soft copies in E-mails in pdf to be submitted to the agencies/ authorities as mentioned in the above table. Whereas, on requirement, soft copies of reports in Ms-word, compiled as well as Raw data in Ms-excel format and in other formats, as required, have to be submitted to the respective PIU, PMU & PCMC.

The following documents will be submitted by the Consultant:

1) Inception Report

The Inception Report with detailing plan of action, manpower deployment, time schedule and detailed methodology, will be submitted within 30 days of the commencement of the assignment

2) Monthly Progress Report

The Monthly Progress Report (MPR), on activities carried out during the month and proposed activities for the coming month for each of the road corridors, will be submitted simultaneously on 5th day of every month. The MPR will contain data on personnel mobilization, input and output indicators, work charts as against the schedule time frame of RP implementation, consultation and counseling processes, process of identification of the resettlement sites, description of imparted or facilitated training programs, progress achieved in land acquisition as per entitlements etc.

3) Quarterly Progress Report

The Quarterly Progress Report (QPR), on activities carried out during last quarter and proposed activities for the coming quarter, will be submitted simultaneously on



5th day of the month following each quarter since the start of the assignment. The QPR will contain data on personnel mobilization, input and output indicators, work charts as against the schedule time frame of RP implementation, consultation and counseling processes, process of identification of the resettlement sites, description of imparted or facilitated training programs, progress achieved in land acquisition as per entitlements etc.

4) Record of Meetings

The minutes of meetings of GRC, Gram Sabhas, meetings between PIU and DPs etc. will be documented and submitted to PIU on monthly basis, to PMU and PCMC on quarterly basis.

5) Record of Grievances

The RIA will record and document all grievances and the process of redress and submitted to the PIU and soft copies to PMU and PCMC on monthly basis.

6) Submissions of Micro Plans

The RIA will submit and update, if any changes occur on relevant plans, the Micro Plans with the status of disbursement and payment of compensation on monthly basis to PIU, and soft copies to PMU and PCMC.

7) Assignment Completion Report

The Assignment completion report of RP Implementation of each road corridor will be prepared at the end of the assignment of that particular corridor, summarizing the actions taken, methods and personnel mobilized in the assignment, summary of support/ assistance given to the DPs and overall physical progress along with the key activities performed under RP implementation. The Assignment Completion Report will be submitted to the respective PIU, PMU and PCMC.

8) Final Completion Report

The completion report of RP Implementation will be prepared at the end of the contract period summarizing the actions taken during the project, the methods and personnel mobilized in the assignment, summary of support/assistance given to the PAPs and overall physical progress along with the key activities performed under RAP implementation. The Final Report will be submitted to the PIU, PMU and PCMC.

8. Client's Input and Counterpart Personnel

- (a) Services, facilities and property to be made available to the Consultant by the Client:
 - The PIU will act as the client in district level and PMU will act as the client in State level
 - The Client will provide all relevant report and documents, viz., Resettlement PlanningFramework, Resettlement Plan (RP), RP Database, Indigenous Peoples Plan (IPP), if any,
 - The Client will provide all administrative support, permissions and certifications for carryingout the assignment
 - The Client will provide contact details of all relevant key persons of all institutionalstakeholders of PMU, PIU, PCMC, Authority Engineer, CSC, Contractor etc.
 - The Client will provide all the comments/ suggestion from the AIIB on Resettlement



and Rehabilitation.

- (b) Professional and support counterpart personnel to be assigned by the Client to the Consultant's team:
 - The Social Specialist of the PCMC/ PMU will directly coordinate, guide and assist the Consultants Team
 - The Environmental Specialist and other staffs of PCMC/ PMU will assist the ConsultantsTeam as and when necessary

9. Code of Conduct to be followed by the Consultant:

A satisfactory code of conduct will contain obligations on all Consultant's Experts that are suitable to address the following issues, as a minimum. Additional obligations may be added to respond toparticular concerns of the region, the location and the project sector or to specific project requirements. The code of conduct shall contain a statement that the term "child" / "children" means any person(s) under the age of 14 years.

- (i) Compliance with applicable laws, rules, and regulations
- (ii) Compliance with applicable health and safety requirements to protect the local community (includingvulnerable and disadvantaged groups), the Consultant's Experts, the Client's personnel, and the Contractor's personnel, including sub-contractors and day workers (including wearing prescribed personal protective equipment, preventing avoidable accidents and a duty to report conditions or practices that pose a safety hazard or threaten the environment)
- (iii) The use of illegal substances
- (iv) Non-Discrimination in dealing with the local community (including vulnerable and disadvantaged groups), the Consultant's Experts, and the Contractor's personnel, including sub-contractors and day workers (for example, on the basis of family status, ethnicity, race, gender, religion, language, marital status, age, disability (physical and mental), sexual orientation, gender identity, political conviction or social, civic, or health status)
- (v) Interactions with the local community(ies), members of the local community (ies), and any affected person(s) (for example to convey an attitude of respect, including to their culture and traditions)
- (vi) Sexual harassment (for example to prohibit use of language or behavior, in particular towards women and/or children, that is inappropriate, harassing, abusive, sexually provocative, demeaning or culturally inappropriate)
- (vii) Violence, including sexual and/or Gender Based Violence (GBV), e.g., acts that inflict physical, mental or sexual harm or suffering, threats of such acts, coercion, and deprivation of liberty
- (viii) Exploitation including sexual exploitation and assault, e.g., the prohibition of the exchange of money, employment, goods, or services for sex, including sexual favors or other forms of humiliating, degrading behavior, exploitative behavior or abuse of power
- (ix) Protection of children (including prohibitions against sexual activity or abuse, or otherwise unacceptable behavior towards children, limiting interactions with children, and ensuring their safetyin project areas)
- (x) Sanitation requirements, e.g., to ensure workers use specified sanitary facilities



- provided by their employer and not open areas)
- (xi) Avoidance of conflicts of interest (such that benefits, contracts, or employment, or any sort of preferential treatment or favors, are not provided to any person with whom there is a financial, family, or personal connection)
- (xii) Respecting reasonable work instructions (including regarding environmental and social norms)
- (xiii) Protection and proper use of property (for example, to prohibit theft, carelessness or waste)
- (xiv) Duty to report violations of this Code
- (xv) Non-retaliation against personnel who report violations of the Code, if that report is made in goodfaith.

The Code of Conduct should be written in plain English language and signed by each Expert toindicate that they have:

- 1. received a copy of the code;
- 2. had the code explained to them;
- 3. acknowledged that adherence to this Code of Conduct is a condition of employment; and
- 4. understood that violations of the Code can result in serious consequences, up to andincluding dismissal, or referral to legal authorities

Annexure 1A: Tentative Consultancy Package & Timeline

Tentative Packages for Consultancy of implementation of Resettlement Plan

Sl.	Roads	District(s)	Length (km)			
	Package 1					
1	Majuli to Bhogalmara via Dhunaguri	Majuli& Lakhimpur	19.24			
2	Dhakuakhana Butikur Tiniali Telijan	Lakhimpur & Dhemaji	33.29			
			52.53			
	Package 2					
1	Kamargaon to Kamarbandha	Golaghat	42.13			
2	Sibsagar to Chumoni & Balighat Tiniali to Nakachari	Sibsagar, Jorhat & Golaghat	63.4			
3	Moran to Kathalguri via Disan Kinar Bangali	Charaideo & Dibrugarh	72.0			
4	Sarthebari to Pathsala	Barpeta & Bajali	17.65			
			195.18			

These Packages are tentative and may be further divided or altered in next stage.

Tentative Timeline

The service of the Consultant will tentatively start from second half of year 2021 and will continue for

Package 1: 18 months (Main Office) and 12 months in each of the 2 site offices

Package 2: 30 months (Main Office) and 18 months in each of the 4 site offices



Annexure 1B: Tentative Staff Input Requirement

Tentative Staffing Requirements

Sl. No.	Position		nput in Month
140.			Pkg 2
A	Key Professional Staff		
1	Team Leader cum Resettlement Expert	18	30
2	Social cum Gender Specialist (Preferably Female)	18	30
3	Community Mobiliser at Main Office (1 person for entire period)	18	30
4	Community Mobiliser at Site Offices (1 person for each site office)	24	72
	Sub-Total of Key Professional	78	162
В	Non-Key Experts (Support Staff)		
1	Office Manager cum Documentation Assistant at Main Office (1 person for entireperiod)	18	30
2	Office Manager cum Documentation Assistant at Site Offices (1 person for each site office)	24	72
3	Social Surveyor at Site Offices (2 persons for each site offices)	48	144
4	Computer Assistant at Main Office (1 person for entire period)	18	30
5	Computer Assistant at Site offices (1 person for each site offices)	24	72
6	Cook cum Multitask Helper at Main Office (1 person for entire duration)	18	30
7	Cook cum Multitask Helper at Site Offices (1 person for each site offices)	24	72
	Sub-Total of Support Staffs	174	450
	Total Staffs	252	612





Annexure 11

Consultation Attendance Sheet

Consultancy Services for Preparation of Detailed Project Report for Improvement and Upgradation of SH & MDRs under Axom Mala – Moran to Disang Kinar Bangali – A30_1 (L:46.598 Km) District: Charaideo & Dibrugarh – Social Impact Assessment & Resettlement Action Plan Report (Draft)



Attendance Sheet

Cy No Name of the Posticinants	Dhono Number	Signatura
Place of Consultation:	Date of Consult	ation:
Surveyor/ Supervisor:		
Participants:		
Road No.:	Road Distance:	
Project Name: Axom mala Road Project		

Sr. No	Name of the Participants	Phone Number	Signature





Annexure 12

Consultation Conducted on Proposed Road





Consultation Conducted on Proposed Road

Sr. No.	Type of Consultations	Village Name	Date	Key Participants
1	Village Consultation – 6 No.	1 No. KakuriBongali	26.10.2020	Males- 10
		Gaon		Females- 5
		Moran Town	10.03.2021	Males- 11
				Female-01
		No.2 Kakuri village	10.03.2021	Males- 01
				Female-08
		Tinali Bagan	22.09.2020	Males-16
		Rajgarh Town	10.03.2021	Males-7
				Females-8
		GhuraniaTainali	10.03.2021	Males-6
2	Women consultation – 4 No.	No. 2 Kakuri village	26.10.2020	Females- 13
		Abhaypuria Village	10.03.2021	Females- 17
		Tingkhong Town	06.11.2020	Females- 9
		Rajgarh Town	10.03.2021	Females- 18
3	Commercial Affected	Borpathar village	06.11.2020	Males-16
	Consultations – 3 No.			Females-03
		Tingkhong Town	22.10.2020	Males-7
				Females- 2
		Sarojini T.E.	21.10.2020	Males- 7
4	Common Property	Rajghar Namghar	14.10.2020	Males- 7
	Resources – 2 Nos.	Radha Krishna Mandir	10.03.2021	Males- 9
		(Diksom village)		Females-2
	Total	15 Consultations		183 Participants (97
				Males &86 Females)



Date		26.10.2020		
Venue		No. 1 KakuriBongali Gaon		
Number of Stakeholders Attended		10 Male & 05 Female		
Stakeholder Category		Village Consultati	on	
Queries and	Issues Discussed		Response from Consultant	
feedback of	• Villagers raised an issue about the		• If we follow the existing road which	

Queries and feedback of Participants and Response from Consultant


- Villagers raised an issue about the proposed Bypass at Ch. 8+800.
 Some of them are saying that they will be losing their cultivated land.
- Peoples are willing to know about the Resettlement and Rehabilitation and Land acquisition compensation
- PAFs residing in Tea Estate, are having their pond, residential and commercial structure. So, who will get compensation against the structure and land affection, if land belongs to the Tea Estate company?
- If we follow the existing road which is passing through habitation area, then it will cause of lost a lot of residential and commercial structure along with land. To save settlements and travel time, Authority decided to go for bypass.
- It will be a fair compensation based on LARR Act 2013, Assam LARR Rules 2015 and R&R policy framework
- District Level Land Purchase Committee will check the details of ownership of affected land and Compensation will be paid to the non-titleholder (if land is not belonging to him/her) as per the entitlement Matrix prepared and approved by the Authority & Multilateral Funding Bank.







Date		10.03.2021	
Venue		Moran Town (Ch. 0+000)	
Number of Stakeh	olders Attended	11 Male & 01 Fem	nale
Stakeholder Categ	gory	Village Consultati	on
Queries and	Issues Discussed		Response from Consultant
feedback of	 As the place has: 	sufficient width of	• Moran to Kathalgutri road is an
Participants and	road and a part	of Moran town,	important corridor for the economic
Response from	people wanted t	o know that why	development of the entire area
Consultant	the road will be v	videned.	including the villages.
			Transportation will be fast and cost
			effective and improved connectivity
			will enhance tourism in the region
	• People willing to	know about the	• Compensation will be paid as per the
	compensation for their affected properties.		LARR Act 2013, Assam LARR Rules
			2015 and the approved
	r		Resettlement Policy Framework.
	• Non-Title hold	ers have been	Most of Shops are kiosk and they run
		aving their Shops/	their business on the land of Govt.
	· ·	elihood of few of	So, as a non-titleholder, they will get
	them are depend		the compensation for the loss of
	them are depend	ing upon it.	livelihood as per LARR Act 2013 and
			Assam LARR Rules 2015 and R&R
			policy framework
			policy framework

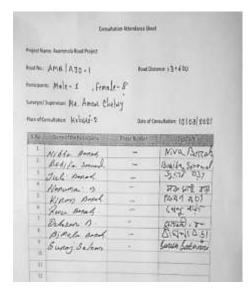








Date		10.03.2021		
Venue		No. 2 Kakuri Gaon		
Number of Stakeh	olders Attended	01 Male & 08	Female	
Stakeholder Categ	gory	Village Consu	ultation	
Queries and	Issues Discussed		Response from Consultant	
feedback of	• What type of o	compensation	• As a project beneficiary, adequate	
Participants and	will the peop	le/ families,	compensation as per the RFCTLARR Act	
Response from	whose are no	n-titleholders	2013 and Assam LARR Rules 2015 and	
Consultant	get?		R&R policy framework will be provided	
			to the NTH	
	• Peoples are	seeking for	• The Project can be the opportunity to get	
	employment	during the		
	project construct	tion work	request to authority to give priority to	
	- '		the locals while construction of road.	
	•In case there w	rill be loss of	• District Level Land Purchase Committee	
	land and structu	ire, what will	will check the details of ownership of	
be the rate of com		npensation?	affected land and compensation will be	
			paid as norms of LARR Act 2013 and	
			Assam LARR Rules 2015 and	
			Resettlement Framework.	









	22.09.2020				
	Tinali Bagan				
rs Attended	16 Males				
	Village Consu	ıltation			
ues Discussed		Response from Consultant			
ea Bagan work	ers are living	• District Level Land Purchase Committee			
ear to Tea Baga	an, where tea	will check the details of ownership of			
state company p	provides them	affected land and Compensation will be			
		paid both to the owner and the non-			
	-	titleholder (if land is not belonging to			
•					
		prepared and approved by the Authority			
		& Multilateral Funding Bank.			
l					
-		• The engineering designs are under			
		preparation and the road construction			
ad road condition	ons.	work will start as soon as the design			
		works get approved			
eoples are inter	ested to know	• It will be a fair compensation based on			
about the entitle		LARR Act 2013, Assam LARR Rules 2015			
nethod regarding	g the R&R and	and R&R policy framework			
and compensati	on.				
	ear to Tea Baggestate company pare accommodate accommodate ave questioned ligible for the contract the contract and road conditions are interposed to the entitle act and regarding to detect the entitle act and regarding to the enti	Tinali Bagan rs Attended 16 Males Village Const			

	Consultation	on Attendance Sheet
oject N	ame: Axommala Road Project	
ad No.	1-0E-A	Road Distance: 46+500 Ki
rticipar	rits:	300 K
nevor/	Supenison PRAHOB, DU	TTOWS 9 ALT
ics of C	consultation: Tinali Baga	M Date of Consultation: 22.09.2
No	Name of the Participants	Phone Number Signature
1.	Ahalan Gogor	20 CM T 21 CM
2.	Bina Born	· Bim Born
1	Bable Hazarika	B. Hayrecke
4.	Broken Gogoi	(0/1000)
5.	Analoika Bullin	Common order
6.	DHAN HAZARIKA	Than makel
7.	ABHI BAKATI	Alhi Putate
8.	Beasanta Tamuli	
9.	Raisn Mahali	Strosanta Amuil
10.		अल्पा अहमा
11.	CATEN MAHALC	ELLINE TO THE
12.	CHARLY ME	Charles LC3
13.	द्वायला वन्नावर	TENTAL WESTER
14,	PINTENSI MORIL	अ १५०० अधिनम
15.	भीन भाग	CH2564
16.	TOTAL PRINT	ক্ষালয় নিস
17.		1.50 1.50 1.11
18.		





Date	10.03.2021	
Venue	Rajgarh Town	
Number of Stakeholders Attended	07 Males & 08 Females	
Stakeholder Category	Village Consultation	

Queries and feedback of Participants and Response from Consultant

Issues Discussed

- Almost all PAFs are having land on roadside and have legal documents of ownership on Government land. Whether Government will provide compensate to them or not?
- In the area drinking water is not in better quality; people suggested to provision of drinking water facility along with development of proposed road.
- Local are requested to provide employment at proposed project.

Response from Consultant

- District Level Land Purchase Committee will check the details of ownership of affected land and Compensation will be paid both to the owner and the non-titleholder as per the entitlement Matrix prepared and approved by the Authority Multilateral Funding Bank.
- We will communicate this issue to the project authority. They may help you in this regard, if having sufficient budget or get any additional fund from the Government.
- The Project can be the opportunity to get employment for the villagers. We will request to authority to give priority to the locals while construction of road







Date	10.03.2021
Venue	GhuraniaTainali
Number of Stakeholders Attended	06 Males
Stakeholder Category	Village Consultation

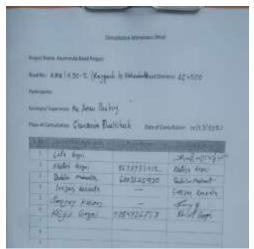
Queries and feedback of Participants and Response from Consultant

Issues Discussed

- They welcomed the project as they feel it will help them to get proper connectivity on the existing road and enquired how soon the road improvements works will be completed
- Local has requested that the road should be designed by taking into consideration the safety of local peoples during construction stage and after construction stage
- People affecting families wants to know the benefits of proposed road.

Response from Consultant

- The engineering designs are under preparation and the construction work will start as soon as the design works get approved. It a matter of few months.
- All safety measurement will be considered before and after construction of road while designing of the proposed road.
- After construction of the proposed road, transportation will be smooth; region will be developed economically; business/employment opportunity will be opened; land value will be increased, employment for the villagers, etc.







Date	26.10.2020		
Venue	Kinar Bengali Bypass, Kekuri No. 2 Village		
Number of Stakeholders Attended	13 Females		
Stakeholder Category	Women Consultation (PAFs)		
0 1 1 7 7			

Queries and feedback of Participants and Response from Consultant

Issues Discussed

 Women of the village are not employed or most of engaged in their household activities. So, they are looking for the employment/ good opportunity nearby.

- Women suggested for proper safety measure along the road for the students/Childs going to school as well as for the cattle.
- Women in the region are looking forward for any skill development program for themselves.

Response from Consultant

- Temporary employment opportunities may be available for the local population during road construction period and women can get wage labour jobs under non-skilled or semi-skilled categories.
- Post construction, additional opportunities for the women will open up in the form of setting up small roadside eateries, household handicrafts outlets or other petty shops.
- All road safety measures will be considered while designing the road. And, sharp curves will be improved with proper angle.
- The Resettlement Framework is under preparation. It will specify the provisions of skill development. The framework will be shared with all concerned as soon as it is ready

Constitution Assertation Short

e art	mann Kekori N	1550		
		6.2	Date of Consultation	26-10-
OK)	ARREST CAPACITATION	SOUTH	** TA1/5	\$411L01 (- //)
l,	MAMONI GADET			moni gogui
1	FACITA hotel			Id fuel
1.	MANA PHAKAH		MAG	W Hito-
å.	JULI KONWAR			I Konner
1	NVNTA PHILLAN			miss the
1	MINHMI BUDGE			ette heimed
	ANAMAYA CHUTIA		Anne	markete
	JUNION THAT!			now as her
	WEMICATANTI			or -600-
W.	THE SWAFE TANTI			Giand Tent
4	MUNITARY TARTI		Titras	W. High
ш	AJAY THUKAN			Phylom
1	DANISTON BRODELS		-	100
A.	DHAITT TAHTI		Elec	Tate
15.	TUFAN TANTI			
	Linear Land Committee Comm			







Date	10.03.2021
Venue	Abhaypuria village
Number of Stakeholders Attended	17 Females
Stakeholder Category	Women Consultation (PAFs)

Queries and feedback of Participants and Response from Consultant

Issues Discussed

- In this area most of the PAFs women are doing business or shop keepers on roadside. If the proposed road will affect their business place, is there any provision/ scope to provide them any alternate employment?
- Women are interested to know the, why the consultant has called to only women for the consultations.
- Only 10% women are working in this region and those women are not paid equal to men

Response from Consultant

- Govt. will give a compensation as per LARR Act 2013, Assam LARR Rules 2015and R&R policy framework. Also, Gender Action Plan will be prepared to help in upliftment of the condition/status of the women.
- Authority wanted to know how the proposed will be useful for the women living in this region, their problems/ issues, whether they are taking any major decision in the family. Their views and suggestions will be integrated in the gender action plan
- During construction of road the payments for any engagement will be equal i.e. equal pay for equal type of work.









Date		06.11.2020		
Venue		Tingkhong Town		
Number of Stakeholders Attended		9 Females		
Stakeholder Category		Women consul	ltation	
Queries and	Issues Discussed		Response from Consultant	
feedback of Participants and Response from Consultant	 Women raised regarding the empowerment in Road Accidents due to curve on expression 	ne women the village.	 Temporary employment opportunities may be available for the local women during road construction period and can get wage labour jobs under non-skilled or semi-skilled categories. All road safety measures will be considered while designing the road 	
	 Property affected ready to give the getal good comp than the marked property. 	ed people are eir land if they ensation more	and sharp curves will be improved with proper angle • Adequate compensation will be paid as per LARR Act 2013 and Assam LARR Rules 2015 and Resettlement Framework.	

	nts: M.— 19 F.— 09 /Supervisor: :onsultation: TING KHONG		47+650
S. No	Name of the Participants	Phone Number	Signature
1.	Nilim Kakoly	8812063030	A CONTRACTOR OF THE PARTY OF TH
2.	Khinod Brockin	9957147321	Klashi
3.	Umasankan Tholeun	7099 312683	U. Makey
4.	Rimed Jeony	8471722878	B. Kours
5.	\$800 3000		
6.	Sothi Thoten	0133300	070
7.	Salifri Barriah.		
8.	0	6000758067	
9,	Lakiponny Phila actalec Tabuldar	7, 0, 0, 0,	~1 b
10.	Gutalec Tahukdar	8011784233	Shik
11.	Rashmi Tamang	8486400116	(A)-
11.	Dolimaya Loma	8486 2/2151	-
13.	Sikra Jai Scoal	9954561711	
14,	Pratina Bonels	8484158472	
15.	Sevali sar	9954470161	SDA
16.	Atul Borman	9957122650	dB.
17.	Robert Renomin	£ 8822-605659	R
18.	Telah ch Boreak		Torach.
	Monikha Tamang	6401709628	82-
19.			







	1 45110 001		- 7 - 0
Date		10.03.2021	
Venue		RajgarhVillage	
Number of Stakeholders Attended		18 Females	
Stakeholder Categ	gory	Women consultation	
Queries and	Issues Discussed		Response from Consultant
feedback of Participants and Response from Consultant	children in b	t will help their	• The construction work will start as soon as the design works get approved. The locals will be mostly preferred to work on the project
	opportunity of erDuring construct become more a	nployment.	 onstruction. All safety measures will be taken care by the contractor during preconstruction and post-construction work. Local Authority will be monitored all the activity.







Date		06.11.2020		
Venue		Borpathar village		
Number of Stakeholders Attended		16 Males & 3 Females		
Stakeholder Category		Commercial Affected Consultations		
Queries and	Issues Discussed		Response from Consultant	
feedback of Participants and Response from Consultant	 Will the road developed/impro Will tenant get the for loss of livelihood 	oved?	 The road will be improved with proper drainage facility, footpath, streetlights, signages, speed brakers, etc. Yes, they will get compensation as per the LARR Act 2013 and Assam LARR Rules 2015 and R&R policy framework 	
	• Stakeholders are project because access road, bette facility and good the near cities.	they will get er transportation	Yes. Improved road will improve the access to health centers & education institutions etc. and also boost the cultural activities in the region.	



	TSUPERVISOR R. SHETE ONSUITATION: BORPATHAR		1847 +650
S. No	Name of the Participants	Phone Number	Signature
1.	BUHINI BARAH.	9679450450	Rhord -
2.	Achgai konwor	17.1301700	A. Honway
3.	Rupam Hogei	9496942182	
4.	SANTOSHTELI	9957546776	
5,	Chandan gord	882263 7991	Chunkan 901
6.	Pareignet gagoi	395412 4543	P. Form
7,		6002044436	Meli
8.	Marryon Teli	6000152 800	Pent
9.	Haren Gogar	-	Donn
10.		# \$1330694W	B Gowala
11.	History Croth	9954073831	1100
12	128/21 CG/2	46388539	5 18497
13.	Mandy Santi	,	M.F
14.	Bistown Procent	6002044436	port Teste
15.	Snehodata Bosch	9678450450	Brown
16.	Romehandra Shele		Birthi
17.	ATTUE ROMASS		and the same
18.	BISHAL MECH	1101274431	(B)
19.	Purpundra Hazarita	8876009661	
20.	The Market	33.00	- 1%



Date		22.10.2020		
Venue		Tingkhong Town		
Number of Stakeholders Attended		07 Males &02 Females		
Stakeholder Category		Commercial Affected Consultations		
Oueries and Issues Discussed			Resnance from Consultant	

Queries and feedback of Participants and Response from Consultant

Issues Discussed

- At CH: 36+350 KM, the alignment takes a bypass and passing through the greenfield field. But People suggested to improve the exiting road for betterment of villagers.
- They want to know exactly when the compensation will be paid.
- Apart from compensation for land, structure, and other assets, what other benefits and support will be provided under the project

Response from Consultant

- We explained to the villagers that if we follow the existing road which is passing through habitation area, it could cause of lost a lot of residential and commercial structure along the road. To save livelihood of people, their settlements and maintain the speed of corridor, Authority decided to go for bypass
- Improved road will improve the access to health centers & education institutions etc. and also boost the cultural activities in the region.
- government of Assam The Resettlement preparing a which will have Framework provisions for other benefits and support. The document will be shared with all concerned as soon as it is finalized. This activity will be completed before any acquisition under the project.







Date		21.10.2020			
Venue		Sarojini T.E.			
Number of Stakeholders Attended		07 Male			
Stakeholder Category		Commercial Affected Consultations			
Queries and	Issues Discussed		Response from Consultant		
feedback of Participants and Response from Consultant			 The improved road will have proper drainage facility to protect the road and surroundings from flooding. All safety measurement will be considered, and curve will be improved while designing the road. Compensation will be paid as per 		

Date		14.10.2020				
Venue		Namghar, RajgharPithapatha Village				
Number of Stakeholders Attended		07 Males				
Stakeholder Category		Common Property Resources (CPR) Consultation				
Queries and feedback of Participants and Response from Consultant	Issues Discussed The committee of Namghar (Temple of Lord Krishna) are welcomed the project but they have asked about the compensation to affected Namghar land & structure		Response from Consultant • The Government will appoint a contractor for reconstruction of government and common properties, which are getting affected & fair compensation will be paid as per LARR Act 2013 and Assam LARR Rules 2015 and Resettlement Framework if committee's land being affected.			



Date		10.03.2021			
Venue		Radhakrishna Mandir, Diksom Village			
Number of Stakeholders Attended		09 Males, female-02			
Stakeholder Category		Common Property Resources (CPR) Consultation			
Queries and	Issues Discussed	Response from Consultant			
feedback of	• The committee	of (Temple of	Adequate and fair compensation will be		
Participants and	Lord Krishna) has asked about		paid as per LARR Act 2013 and Assam		
Response from	relocation of the temple if it		LARR Rules 2015 and Resettlement		
Consultant	will be affected.		Framework.		
	• Which portion of Temple is getting affected?				
			impacted. No impact on any other part of		
			the structure is envisaged		
	• Due to no. of o	curves and no	• Curve will be improved with proper		
	speed breake	ers, frequent	angle and provision for speed breaker		
	accidents occur i	in this area	and signages will be incorporated in the		
			road design		







Annexure 13

Sample Grievance Registration Form

Consultancy Services for Preparation of Detailed Project Report for Improvement and Upgradation of SH & MDRs under Axom Mala – Moran to Disang Kinar Bangali – A30_1 (L:46.598 Km) District: Charaideo & Dibrugarh – Social Impact Assessment & Resettlement Action Plan Report (Draft)



Annexure 13-: Sample Grievance Registration Form

(To be available in Assamese)

- 1. The Asom Mala Program welcomes complaints, suggestions, queries, and comments regarding project implementation. We encourage persons with grievance to provide their name and contact information to enable us to get in touch with you for clarification and feedback.
- 2. Should you choose to include your personal details but want that information to remain confidential, please inform us by writing/typing *(CONFIDENTIAL)* above your name.

Date	Place of Registration					
Contact Informati	on/Personal Detai	ls				
Name:			Gender:	MaleFe	male	Age:
Home Address						
Village / Town						
District						
Phone no.						
E-mail						
Complaint/Suggestion/Comment/Question Please provide the details (who, what, where and how) of yourgrievance below: If included as attachment/note/letter, please tick here:						
How do you want	us to reach you for SE ONLY	feedback or up	odate on yo	our commen	t/grieva	ance?
Registered by: (No	ame of Official regist	ering grievance	1			
Registered by: (No	anc of official regist	ering grievance	1			
Verified through:Note/Letter		E-1	E-mail		Verbal/Telephonic	
Reviewed by: (Names/Positions of Official(s) reviewing grievance)						
Action Taken:						
Whether Action Ta	aken Disclosed:			Yes	No)
Means of Disclosu	re:					



Annexure 14

Terms of Reference for Monitoring and Evaluation Consultants





A. Introduction

The PWRD intends to hire the services of an independent consultant to monitor and evaluate implementation of the RP being carried out by the PIU with the support of the Implementation Agencies deployed. Monitoring and evaluation will include, but will not be limited to, (i) the progress and effectiveness of the implementation of the RP; and (ii) the evaluation of income restoration and post-resettlement conditions of the displaced persons (DPs) and affected communities, including host communities.

B. Objectives and Requirements of Monitoring and Evaluation

The objectives of the M&E consultancy services are (i) to assess the implementation of the RP; (ii) to monitor the schedules and the achievement of targets; and (iii) to evaluate whether the outcomes of social development objectives of the project are being achieved. The objectives of monitoring and evaluation are to assess whether the LARP is implemented on schedule and within budget and whether the goals and principles of the LARP are achieved. Specifically, monitoring and evaluation will focus on the following aspects of the DPs' situation and the resettlement process.

- > Social and economic situation prior to and after land acquisition and/or resettlement;
- > Timely disbursement of funds;
- Functioning of the grievance redress mechanism
- > Environmental conditions;
- Social adaptability after resettlement;
- > Rehabilitation of vulnerable groups
- Special items related to the vulnerable groups;
- Conditionandqualityoflandtemporarilyacquiredwhenitisreturnedtotheoriginal land users;
- Measures taken to restore affected livelihoods; and,
- > Living conditions and economic status of DPs following resettlement in comparison to the "without project" scenario.

C. Scope of Services

The Consultant will undertake to do the following assignments:

- i. Undertake the supervision of RP implementation to ensure the delivery of entitlements to DPs inaccordance with the provisions and procedures of R&R Policy;
- ii. Advise and guide the RP Implementation Agency to implement the RP in accordance with theirTerms of Reference;
- iii. Assist the PIU and field units to oversee the implementation of RP;
- iv. Participate in periodical meetings held between PIU and RP Implementation Agency/district administration to assist the PIU for successful outcomes of the meetings;
- v. Undertake reviews on behalf of PIU of all documents and reports related to land acquisition and resettlement received from the RP Implementation Agency and consultants and advise the PIU for taking appropriate decisions on such reports;



- vi. Assist the PIU to respond to the World Bank on any matters related to the implementation of RAP and related matters;
- vii. Provide certification prior to invitation of bid of the milestone confirming the completion of land acquisition, payment of compensation, mitigation of resettlement impacts and reconstruction of community properties in the respective stretches;
- viii. Ensure synchronization of R&R implementation with civil works timetable to avoid time and cost over runs. This should be done in close co-ordination with the construction supervision consultants;
 - ix. Assist PIU in reviewing any additional reports submitted by the consultants or RAP Implementation Agency during the implementation;
 - x. Prepare annual reports on the implementation of Resettlement Plan including land acquisition and payment of compensation;
 - xi. Organization of periodical training in the implementation of RP and delivering of entitlements, consultations etc. to PIU staff and RP Implementation Agency as necessary.

Monitoring and evaluation will include (i) the verification or establishment of a socioeconomic baseline of the DPs prior to actual {land acquisition, physical displacement/
relocation, loss of assets or disruption of businesses (as relevant)}; (ii) verification of
internal monitoring data and reports; (iii) the regular monitoring of their {resettlement or
displacement/relocation (as relevant)} and adjustment during Project implementation; and
(iv) evaluation of their situation for a period of {one or two years} after land acquisition or
displacement or relocation (as relevant)}. In addition, qualitative and quantitative
evaluation will be made on the sustainability of living conditions of DPs. Investigation will
include consultations and observations with DPs, IAs, local officials, village leaders, as well
as a quantitative sample survey of at least 20% of displaced households. Focus group
discussion will be conducted with male and female DPs, and vulnerable groups.

If the findings of the EM indicate significant compliance gaps, the EM will work with the EA and PIU to prepare a separate corrective action plan (CAP) in cooperation with the relevant stakeholders, to address pending or new LAR impacts. The EM will monitor and report on the implementation of the CAP.

The consultant will carry out impact assessment four times during the contract period, one at the end of each year of the contract period. Each evaluation will cover all AFs who have spent more than 6 months after receiving compensation or assistance or both.

For concurrent Impact Evaluation the M& E Consultant shall:

- i. Verify whether the objectives of resettlements have been realized, particularly the changes inthe in the living standards;
- ii. Impact assessment is to be compared with the baseline values for key socioeconomic as given in the RP. If such information is not available information based on the same time of survey, has to be collected on recall basis;
- iii. to assess whether the compensation is adequate to replace the loss assets;
- iv. to assess how the compensation has been utilized;



- v. assess the perceived benefits and losses of resettlement
- vi. Assess the level of satisfaction of the various assets provided as part of R&R implementation;
- vii. Based on the impact assessment, suitable remedial measure is to be proposed for anyshortcomings and;
- viii. Remedial measure if DPs are not able to improve their living standards.

D. Monitoring Indicators

Monitoring will include process, output and outcome indicators. The monitoring framework and formatsstipulated in the RPF and RP will be adopted. The following general indicators will be covered.

- i. Disbursement of entitlements to DPs and enterprises/businesses: compensation, relocation, housing, cultivated farmland, and employment as specified in the LARP.
- ii. Provision of relocation options: the displaced persons must move into chosen resettlement/ housing option at least one month before physical displacement/relocation; for those opting for self-construction, payment of compensation and provision of housing sites should be completed at least three months before physical displacement/relocation; the compensation for construction of houses should be equivalent to the replacement cost; the DPs must receive their entitlements and allowances on time.
- iii. Development of economic productivity: re-allocation of cultivated land, land restoration, job opportunities available to DPs, number of DPs employed or unemployed.
- iv. Standard of living: Throughout the implementation process, the trends in standards of living will be observed and the potential problems in the way of restoration of standards of living will be identified and reported. The Monitor will carry out a comprehensive socio-economic survey after the completion of resettlement implementation to document the standards of living and the conditions of the DPs after resettlement. The survey will be updated annually.
- v. Restoration of civic infrastructure: all necessary infrastructure should be restored at the resettlement sites at least up to a standard equal to the standard at the original location; the compensation for all infrastructure should be sufficient to reconstruct it to the same quality
- vi. Effectiveness of Resettlement Planning. Adequacy of assets measurement, entitlements, sufficiency of budget, and timeliness of mitigation measures.
- vii. Level of satisfaction of DPs: level of satisfaction of DPs with various aspects of the resettlement program; the operation of the mechanisms for grievance redress will be reviewed and the speed and results of grievance redress measures will be monitored.
- viii. Social adaptability and cohesion: impact on children, indigenous peoples/ethnic minorities and other vulnerable groups, public participation, DPs' attitudes and reaction to post resettlement situation, number of complaints and appeal procedures,



- implementation of preferential policies, income restoration measures, and improvements in women's status in villages.
- ix. Other Impacts. The monitor will verify if there are unintended environmental impacts and impacts on employment and incomes.

E. Special Considerations

Special attention will be paid to women, indigenous peoples/ethnic minorities/groups, as well as the poor and vulnerable groups during monitoring; these include:

- i. The status and roles of women: Closely monitor any change in women's status, function and situations. At least 40% of DPs surveyed will be women.
- ii. Differential impacts on indigenous peoples/ethnic minority groups. Closely monitor the socio- economic status of indigenous peoples to ensure that they have not been further marginalized. Monitoring indicators should to the extent possible be disaggregated by gender and ethnicity.
- iii. Care and attention to vulnerable groups: Closely monitor living conditions of the poor, the elderly, the handicapped, female headed households and other vulnerable groups after resettlement, to ensure that their livelihood is improved.
- iv. Monitoring and evaluation will provide information on the utilization and adequacy of resettlement funds.

F. Reporting

The Consultant shall submit the following reports:

- i. Inception Report with mobilization details
- ii. Quarterly Monitoring Reports
- iii. Evaluation Reports(four)
- iv. Annual progress Reports
- v. Final Completion Report containing implementation experience and lessons learned. All reports should be submitted in hard copy and soft copy in MS Word for easy transmission.

G. Methodology

As a part of the proposal, the consultants will propose the methodology to carry out the assignment. Themethodology shall describe briefly (3-5 pages) the approach the consultant will adopt in carrying out the assignment and realize the objectives of the assignment.

H. Time line

The Consultant shall be hired for the period of project implementation that is 3 years.

I. Team for the Assignment

The Consultant shall deploy a team of which the positions and minimum qualification are stated in the following, with least one woman professional:



Team Leader: S/he should be a post-graduate in social sciences with at least 10 years of experience in the field of social development and projects requiring land acquisition. (Experience in land Acquisition is mandatory) S/he should have monitoring and evaluation experience of more than 5 projects, and should have held responsible positions in the previous assignments including as team leader. S/he should have adequate managerial skill and should be conversant with the region and the regional language.

Sub-Professional I: S/he should be a graduate in social sciences with at least 7 years of experience in the field of social development and participating rural appraisal. S/he should adequate knowledge of computers and should be conversant with the region and the regional language.

Sub-Professional II: S/he should be a graduate in statistics with good knowledge of computerized database development and management and should be conversant with the region and the regional language.

Sub-Professional III: S/he should be a graduate in civil engineering with at least 7 years of experience in construction/maintenance of infrastructure projects. S/he should good knowledge of land measurement and should be conversant with the region and the regional language.

Support Staff: There should be an adequate number of support staff. They should be able to perform as asked be the members of the team. There should be a good mix of women and men.

J. Location of office

The Consultant is required to have an office in Guwahati.

K. Payment Schedule

The payment schedule will be made against outputs as decided by the PMU.



Annexure 15 Revenue Circle Rate



1. Mahmora circle rates (District -Charaideo)

_	rele,	District Ch Name of Revenue	g the Zonal valuation of land in Rural/Town araideo, Area/Location	Class of Land	Zonal value per Bigha
¥6	1		Within 100 Mtrs of N.H.37 and Noran RajgarhRoad(Sukanpukhuri,Khatkhati, Bagicha, Chutia Gaon, No. 2 Sarupathar,Amguri, Khumtai, Domoordolong)	Trade site-1	2000000/-
	1		-Do-	Residential Class	1600000/-
	1		-Do-	Agricultural Class	1350000/-
	4		-Do-	Jalatak	1100000/-
	5	Mahmora	The area faling beyond 100 Mtrs. of N.H. 37	Trade site-III	1350000/-
	h	Maninora	The villages falling in vicinity of Chutia Gaon, Khatkhati Near Moran Town	Residential Class-I	800000/-
			Sepon- Sunpura Road, Sepon- Suffry Road, Moran- Kakotibari Road up to 200Mtrs	Residential Class-II	700000/-
	n		The area falling beyond 200 Mtrs sub way of village	Residential Class-III	400000/-
			Agricultural Class		
	9			Lahitili Class: Ba-cha _ Da-ba Ba-da	80000/-
	10	Mahmora	2	Salitoli Class: Ba-ja Da-Aa Da-ja	70000/-
	11			Jalatak Class : Da-ja	40000/-
	1			Foringati Class	95000/-
	1000		Land of Moran Town	1	and the second
	1.1			Industrial Site	9500000/-
	14			1" Class Bepar	7000000/-
	3.11			2 ^{nt} Class Bepar	4500000/-
	15	Mahmora		3" Class Bepar'	3500000/-
	16			1º Class Basti	3000000/-
	E7			2 nd Class Basti	2500000/-
	121			3rd Class Basti	2000000/-
	19			Other class	1800000/-
	20 Add	II. Deputy C	commissioner	Deputy Commiss	019-5



2. Moran Circle rates (District- Dibrugarh)

		1				Land for Sit	tes.		1		Trade	Sites				Bass Land				Other La	ed Declading	Agricultural L	andi		
	Wite	M	Near N. III.	Near Ry. Station	Trear Organ Isa Ison	Near PND	Witning Nation 3 Firm of Town	Worin The- vitage	New Market	Tex Class.	2nd Chase	3rd Class	Tate Size	ios Garden Land	Lut Clean	2nd Class	3rd Class	Shat Sart	Barr	Sakton	kalistok	Fenng	B Foring	Johnston	Feman
500	162 No	760	- 5	6	17	8	9	16	- 11	12	13	1A	15	16	1.7	10	19	20	6.21	1, 192	73	ry-tex	0.20	1426	27
Gri	DIFF.	15000	-	1	1	D 4.00.000	1	1	1		1	-	\$ 4,00,000	7,00,000				3.00.000	2,50,000	1,40,000	1,40.000	1.50,000	1,50,000	1,00,000	
0	night B	Withort No. 1.	-	1	1	4.00,000	1	1	1	1	1		4,00,000	2,06,00				3,00,000	2.50,000	3,40.000	1,40,000	1.50,000	1.50.000	1.02.0ne	
40	Nugui I	Pather No. 7		1	1	4,00,000	0			1	1		4,90,000	2,00.00	0			3,09,000	2,50,000	1,45,000	1,40,000	1,50,000	1,50,000	1,00,006	
1	hugu	Pathar	1			4,00,00	0			1			4,00,000	3,00.00	10			3,00,000	2,50,000	1,40,000	1,40,000	3,50,000	1,50,000	1,00,000	
١	3 %4. 1	hanşai	1									1	4,00,00	1				3.00.001	2.50,000	1,49,900	1,40,000	1.50.000	1.50,000	1,00.000	
	2 100	Noticens State	N 30,00	000,	1			1					4,00.00	3,50.0	00			3,00,000	2,50,000	1,41,000	1,A0,000	1.55,000	1.50.000	1,00.000	
	1 Pen	trameshis	-		1			110		1	1		4,00,00	0 2500	100			3,00,000	7.50,000	1,40,000	T,40.000	1,70,000	1.50,000	1,00,000	
	2.40	Chaharies	THE .			1							4,00,0	on 3,50/	000			3,90,000	2,50,000	1.40.000	1,40,000	1,50,000	1.59,000	3.00,000	
ľ	1.50	a Straces to	eri										4.00,0	00 2.50	900			3,00,000	2.50,000	1,40,000	3,40,000	1,50,000	1.50,000	1.00,000	
1	24	to Change	una .			4,01	0.000						4.00.0	000 IAB	000			3.00.00	2,50,000	L#0.000	1,40,000	1.50.000	1.50,000	1.00.000	
1	2.1	No Erumes	ricjw:	A									4.00.	9,50	000			3,00.00	3.50.00	1.40.000	1,40,000	1,50,000	1.10.000	1.00,000	
1	9	omoni Etnor	6										4,00	000 3.10	.000			3,00,00	2,50.00	1.WD.000	1.40.000	1.56,000	1.50 100	000,000	
1	1	achen Gey	Hir										4,00	,000 2,9	0,000			3.00.00	2,50.00	0 1,40,000	1,40,000	1,59,000	1,50,000	1.00,000	
	-	No. Eram	refriber			1			1				4,01	2.5	0.000			3.00.00	9.90.00	1.40,00	1,40,000	1,50,000	3,50,000	1,00.900	
i i	100	3 No. Chin	BLEELE .			1	1						4.0	0,000 2.5	000,0			5.85.0	2.56.00	1,41,00	1,40,000	1,50,000	1,50,000	1.00.000	
	1	1 No. Non	n Dutin	10,90,000								1	4.5	0.000 7.	50.000			3.00.0	2,50.0	1,40,60	L,49,10	0.54,600	1.50.000	1,81,000	
	2	3 No. Bro	rait Starr		1								4,5	0.000	50,000			3.00.0	250.0	1,40.0	1,40,00	0 8,50,000	1,50,000	1,00,000	
	1	No 3 Bru	rati Bari		1		4,00,000			1			4	00,030 3	50.000		_	3.00.0	00 356.0	1,48,0	1,40.00	1,10,000	1.50,000	1,00,000	
	1	Serumera	10											00.000	50.000			3.00.	2.50/	1,40,6	1,40.00	1,56,090	1,94,000	1,10,000	
		florman	ite.		1									001.00	2.50.000			3.00	000 2,50	000 1.40.0	000 1,40,6	1,54,00	0 1,50,000	1.00.000	0
1		Pagarage		\$0,00.0	90		4,90,000	4					1	000,000	2.50.000			3.00	.000 1,50	.000 L.A0.	990 1,40,0	1,50.00	0 150.000	1.00.00	0
1	1	1 No. S	Hoppin *					-					18	A.05.+35	3.50.000			3.00	2.60	.000 1,40.	000 £,40,8	1.50,00	1.50.00	1,00.00	is .
1	1	2 110 T	hengai -		V									4,06,000	1.96.000			3.0	2,000 2,50	1,000 1,46	000 1,40,	1.50,0	3.90.00	0 1.00.00	10
1		3.1m. 5	waguri -	1				1						A.00.000	7.56.000			3,0			.000 5.40	-	03 1,56,00	-	-
1		2 140 1	ialaguri ,	-			1	-						A,00,000	130,000			-			1,40 1,40 1,40	000 1,50.0	00 1.50.0	-	





	1	-	_		_	Land for 9	Sites				Trad	le Sities				Basti Land				Other I	and (include	ng Agricultura	Land)		
1	# Village	Near N.	H. Ne	ear Rty Ration	Near Organ isa tion	Near PWD	Withing Radius 3 Km. of Town	Webn the village	Near Market	1st Class	2nd Class	3rd Class	Trade Site	Tex Garden Land	1st Class	2nd Class	3rd Class	Shal Bari	Ban	Salitoli	Lahitoli	Foring	B Foring	joldoba	Rema
4	3 4	5		6	7	8	- 9	10	11	12	13	14	15	16	17	18	19	20	21	22	23	-	-		_
1	No. 1 Ghorage	156											3,00,000	2,50,000		- 22	4.7	3,00,000	2.00,000	1,40,000	1,40,000	1,50,000	1.50,000	26	27
-	No 2 Ghoragh	255									- 1		3,00,000	2,10,000				3.00,000	2,00,000	1.40.000	1.40.000	1,50,000	1,50,000	1.00.000	
	No. 3 Ghoragh	855						r, r					3,00,000	2,50,000				3,00,000	2,00,000	1,40,000	1.46.000	1.50,000	1,50,000	1.00.000	
	Tilo Kinar												3,00,000	2,50,000				3.00.000	2.00.000	1,40,000	1,40,000	1,50,000	1.50,000	1.00.000	
	312 No. NLR (rant											3.00.000	2.00,000				3,00,000	2,00,000	1.40.000	1,40,000	TANCOTO I			-
	Kashipathar										-		3.00.000	2.00.000				3.00,000			Triple of	1,50,000	1.50,000	1,00,000	-
	Fotkiachua Abhoypuria	50.00	190			15,00,000	15,00,000						18	244				12	1.00,000	1,40,000	1,40,000	1,50,000	1,50,000	1,00,000	_
	Abhoypuria B	Mass 70.00	200										15,00,000	2,00.000				10,00,000	8,00,000	3.00,000	3.00,000	5,80,000	5.00,000	1,00,000	
	Fotikachua Ni		-	-		15,00,000	15:00,000						15,00,000	2,00,000				10,00,000	6,00,000	"3.00,000	- 3,00,000	< 5.00,000	5.00,000	1.00,000	
	Fotika Ekonar		+	-		8.00,000	15.00,000						15,00,000	2,00,000				10.00.000	B,00,000	3,00,000	-3,00,000	+5,00,000	+5,00,000	-1,00,000	
			+			8,00,000							8,00,000	2,00,000				8,00,000	6,00,000	1,40,000	1,40,000	1,50,000	1,50,000	1,00,000	
a July	Samugun	_	+			8,00,000							8.00,000	2,00,000				8,00,000	6,00,000	1,40,000	-1,40,000	v 1.50,000	1,50,000	1,00,000	
ue Ciri	Raidongia		1			8,60,000							8,00,000	2,00,000				8,00,000	6,00,000	1,40,000	1,40,000	1,50,000	1,50,000	1,00,000	
Reven	Raidongia St	Gazing				6.00,000							8.00,000	2.00,000				B,00,000	6,00,000	1,40,000	1,40,000	1.50,000	1,50,000	1,00,000	
oran I	No.1 Dumords	long				8,00,000							8,00,006	2,00,000				~8,00,000	6,00,000	-1.40.000	/1,40,000	1,50,000	1.50,000	1,00,000	
Z	No.2 Dumoras	ang				8,00,000							8,00,000	2,00,000				5.00.000	3,00,000	1,40,000	1 100,000	1.50.000	1.50.000	1.00.000	-15-
	/ No 3 Dumordo	ong				8,00,000							8,00,000	2,00,000				5.00.000	3,00,000	1,40,000	1,00,000	1,50,000	1.50,000	1.00.000	
	√ No.4 Dumarda	ong				8,00,000							8,00,000	2,00,000				5,00,000	3,00,000	1,40,000	1.00.000	1,50,000	-		
	Titojan					8.00,000							8.00,000	2,00,000				5,00,000	3,00,000	1,40,000			1,50,000	- 1,00,000	
-	√ 317 No. NLR					8.00.000				-			8 00 000	2.00,000		-	-	5.00,000	3,00,000	A SERVICE OF	1,00,000	1.50.000	1,50,000	1,00.000	1_
1	√ Tiloi jan T.E25					8.00,000	-		-				8,00,600	2,00,000					200.00	1,40,000	1,00,000	1.50,000	1,50,000	- 1.00,000	1
	V Indigential	MDF.	-	_		6,30,000							8,00,000	2,02,000				5,00,000	3,03,000	1.40,000	1,00,000	1.50,000	1,50,000	1,00,000	
	√ Tilol Jan T.E26	Adl				8,00,000							8,00,000	2,00,000				5,00,000	3,00,000	1,40,000	1,00,000	1.50,000	1,50,000	-1,00,000	
	/ Trickiner Bong	G.				8,00,000							8,03,000	2,00,000				5,00,000	3,00,000	1,40,000	1,00,000	1,50,000	1,50,000	1.00.000	
1	/ Tilojan T.E. No.	1 79				8,00,000							8,00,000	2,00,000				5,00,000	3,00,000	1,40,000	1,00,000		increson.		1
	323 No. NLR		1	-		8.00,000							8,00,000	2,00,000				5.00,000	3,00,000	1,40,000	Acceptance	1,50,000		- 1.00,000	-
1	V 264 No. N. 3		+			8.00.000							8,00,000	2.00,000			-	5,00,000	3.00.000	1,40,000	1,00,000	1,50,000	1,50,000		-





		/										_		1			Best Land				CH	er Land (in	whoding A	gricultural !	(and)			
			THE REAL PROPERTY.			Land for litt		_			Tred	- Silters			1.			T		T	T		T	1	T		Remarks	1
,	1	Village	Near N.H.	Near Kly.	Near	Near PWD	Withing Badion 5 Em. of	Within the	None Murket	Tel Class	2nd Class	Sed Chi		-		17	2nd Class	Self Clies	Shall Berl	-	Sali	nedi to	diatelá 23	Foring 24	8 Foring	Johnson 26	Z Z	- 3
1	1		1	Station	na tiese		Town	- Tricolli-	11	12	13	14			10			19	20_	2.50	.000 I	A0,000	1,40,000	1,50,000	1,50,000	2,00,000		
1	3		5		7	-		10	-11									-	3,00,0			,45,000	1,40,000	1.50,000	1,50,000	2,00,000	o	
1		Sologuri Bongali	THE REAL PROPERTY.											MARK	-	1		-	3,000.0	-		,an.con	1,40,000	1,50,000	1,50,00	2,00,00	96	
1		Paritola		-	-	3,00,000								0.00	_		-	+	5,000	1000	2000	LAD.000	LALOS	1,56,00	1,50,00	00 \$2,00,0	00	
1		No. 2 Hensuwa Pukhuri				3,00,000								10,000	1	-	-	-	5,000	1000	No.	4,00,000	4,00,00	-	-	2,00.0	900	
1		Tepochali Chetia				3,00,000		_	_				10.	40.00	A10.00	-	-	-	16,00	1011	00,000		6,000,00	1			000	1
1		No. I transputhes	10,00,000			10,00,000	10,00,000		-	-			10	//L000	200,00	-			10,00	J000 A	00.000	6,00,000			-		1,000	1
		No. 2 Horupathar	30,00,00			10,00,000	10,00,000		-	-	+		16	(00,000)	3.00/00	_	-		16,04	1,000 #	200,000	6,00,000	5,000			-	9,000	1
		Khelmati	30,00,000	0		10,00,000				-	-	_	16	00,000	3,00,00				10,0	0,000	100,000	5,00,000	-				000,00	1
		Jotioni	30.00.00	0	1	10,00,000				-	-	+-	1	0,00,000	3,00,000				160	0,000	1,00,000	6,00,000	-				90,000	7
	1		30,00,000		1	10,00,000					-	+	-	Section 1	3,00,00				164	200,000	8,00,000	5,00,00	6.00	000 7.00				-
7		Naturi Majhi	30,00,00	-	-	N.20,000					-	+	_	122300					10	000,000	8.00,000	6,00,00	6,0X	2000 7,0	10,000 73		00,000	-
		Chagalipather	30,00,00	-	+	10,00,00	1							10000	3,00,00				16	00,000	8,00,000	5,00,0	6.0	7.1	16,300 7,	,00,000 2	100,000	-
		Tarajan		-	+	10,00,000	+						1	0.00,000	3,00,00	+			- 1	00,000	1,00,000	4,00,0	6.6	0,000 7.	,00,000 7	7,00,000	2,00,000	
Cluck		Roshipother Nepali	30,00,00	0	-	Non-read	-		+				1	000,000	3,00,00	00	-	-	- 2	-	5,00,000		100 6	00,000 7	,00,000	7,00,000	2,00,000	
Jac C	douza	Digholiahula	30,00,00	0	-	10,00,000		-	-					10,00,000	3,00,00	00	-	-	- 10	000,000				00,000	7,00,000	7,00,000	2,00,000	
Reve	oran)	Digholia Block	30,00,00	0	1	10,00,000	0	+-	-	1				10,00,000	3,00,0	(00)	-		1	0.00,000	8,06,00	-	-	.00,000	7,00,000	7,00,000	2,00,000	
Jorgan	M	Moran Tea Estate	30,00,000	0		10,00,00	0	-	+-	+	+	+		10,00,000	3,00,0	000			1	0,000,000	8,00,00	-		-	-	7,00,000	2,00,000	
		18/139 Pothalibam				10,00,00	0		-	+-	+ -	+	-	10,00,000	3,00,0	000				0,00,000	8,00,00	6,00			7,000,000	-	2,00,000	
	- 1	T.E. 127				10,00,00	0			-	+-	+		10,00,000	NO.	000				10,00,000	8,00,0	6,0	3,000	6,00,000	7,00,000	7,00,000		_
	ŀ	Tepujan	-	-	1	10,00,00	0					-		-22/107-020	9.90	-	-+			10,00,000	8,00,0	6,0	0,000	6,00,000	7,00,000	7,00,000	2,00,000	_
	1	Tepujan Block	-		+	10,00,00	0							10,00,000	7,000		90 00 00	60,00,000	50,00,000	60,00,000	50,003	20,0	00,000	20,00,000	30,00,000	30,00,000	10,00,000	
1	1	No. 2 Roshipather	38,00,000	1	-	80,00,00	-		1,00,00,	80,00	,000 60,00	0,000 5	50,00,000	1,00,00,000		1	80,00,00	7	7	50,00,000		00 15.0	0,000	5,00,000	25,00,000	25,00,000	8,00,000	
1	13	Moran Town	1,00,00,000		-	80,04,00	-	-	-					10,00,000	3.00,0	000	_			La la Constanti	3/2/3/3		900,000	15,00,000	25,00,000	25,00,000	8,00,000	
1	A	Mirihulla	-		1			-	-	+	1			50,00,000	15,00	0,000				50,00,000	100000		-	15,00,000	25,00,000	25,00,000	8,00,000	
1	H	latkholla	60,00,000			80,00,00	0 50,00,00	0	-	-	-			40,00,000	10,00	0,000				50,00,000	40,00,				25,00,000		1	1
1		lo. 2 Mirihulla		70			30,00,00	10	-		-	-		50.00,000	0 12,00	0,000				50,00,000	40,00	000 15	00,000	15,00,000		1	1	+
-		The same of the sa	60,00,000			20,00,00	0 60,00,00	00					-	\$311W	100	0,000	-			3,00,0	00 2,5	0,000	1,40,000	1,40,000	0 1,50,00	-		+
1	Ba	azor chuk	80,00,000		-	100		0.1						10,00,00						3,00,0	000 2	50,000	1,40,000	1,40,00	1,50,0	1,50,	0,00,8 / 000	W .
10	-	khari Bongali Gaon			-	20.00.00		1						30,00,00	00 4.0	00,000				1								
10		o, 2 Dikhari Moran ion				20,00,00	1	_																				-





3. Tingkhong circle rates (District-Dibrugarh)







T	-				Li	and for Site	s					e Sites				Dibrugarh D Basti Land				Othe	r Land (includ			o. DRR-1/2017	
L	Mouza	Village	Near N.H.	Near Rly. Station	Near Organisa tion	Near PWD	Withing Radius 3 Km. of Town		Near Market	1st Class	2nd Class	3rd Class	Trade Site	Tea Garden Land	1st Class	2nd Class	3rd Class	Bhal Bari	Bari	Salitoli	Lahitoli	Foring	B Foring	Joldoba	Remar
4	2	3	4	- 5	6	7	8	9	10	11	12	13	14	15	16	17	18	21	22	23	24	25	26	27	30
3		No.57 Grant				4,00,000		3,00,000					4,50,000	3,00,000				3,00,000	2,50,000	2,00,000	2,00,000	2,20,000	2,20,000	1,10,000	
		Kakowani Block				4,00,000		3,00,000					4,50,000	3,00,000				3,00,000	2,50,000	2,00,000	2,00,000	2,20,000	2,20,000	1,10,000	
,		Diksam Kinar			12,00,000	12,00,000		4,00,000					12,00,000	6,00,000				5,00,000	4,00,000	2,50,000	2,50,000	3,00,000	3,00,000	1,50,000	
5		No.2 57 No. Grant				3,50,000		3,00,000					4,00,000	3,00,000				2,50,000	2,00,000	1,50,000	1,50,000	1,70,000	1,70,000	1,00,000	
7		Diksam Block			12,00,000	12,00,000		4,00,000					12,00,000	5,00,000				5,00,000	4,00,000	2,50,000	2,50,000	3,00,000	3,00,000	1,50,000	
3		Borbil Bakalial		1		3,00,000		3,00,000					3,50,000	2,50,000					2,00,000	1,60,000	in one		1,80,000	90,000	
		Naharpara Bakalial				3,00,000		3,00,000					3,50,000	2,50,000					2,00,000	1,60,000		1,80,000	1,80,000	1,00,000	
	62	Bhalukaguri				4,00,000	_	3,00,000					4,50,000	3,00,000				in the same	2,50,000			2,20,000	2,20,000	1,10,000	
	ng Mou	No.2 Borbil				3,00,000		3,00,000					3,50,000	2,50,000					2,10,000			The Section Co.	E CONTRACTOR OF THE PARTY OF TH	January Communication of the C	
	Tingkho	Bajipahumorah			3,50,000	3,50,000		3,00,000					4,00,000	3,00,000					2,25,000		Secretarion	0.0000		1.00,000	
	2	No.239 Rameswar Saharia T.E.				4,00,000		3,00,000					4,50,000	3,50,000					2,50,000		2000	-comme		1,00,000	
		31 No. Diroigrant A Block						4,00,000						3,00,000					2,00,000			1000		1,00,000	
5		31 No. Diroigrant B Block						4,00,000					5,00,000	3,00,000				1000000	2,00,000					1.50.000	
		Kheroni Pather				2,00,000		3,00,000					2,00,000	4,00,000				I amount	2,00,000	25VC	1,70,000	500000		1,40,000	
7		No.2 Kheroni				2,00,000		3,00,000					2,00,000	4,00,000					2,00,000			1,66,000 2,50,000		1.50,000	
s		Gharbandi Barpather				2,50,000		3,00,000						5,00,000				4,00,000	3,00,000					2,00,000	
9		No.1 Jamuguri				4,00,000		3,00,000					Alexander .	5,00,000				4,00,000	2,00,000	1,20,000		1.40.000		20,000	
		No.2 Barpather				2,50,000		3,00,000					2,20,000	4,00,900				3,00,000	a, on other	Janes V					
	-			7																				Le	amil





		being Reversio C	I		Nuar	nd for Sites	Withing		Neto:		Trade	Bites		Tea Garden	NN SHAN	Basti Land.	1000000000	Bhal Bari	Bart	Salitoti	Lakitoli	Foring	W Foring	Joldoba	Remark
Mean	VII	Hage N.	ear N.H.	Near Rly Station	Organica tion	Near PWD	Radius 3 Km. of Town	Within the village	Near	1st Class	2nd Class	3rd Class	Trade Site	Land	Int Class	Ind Class	3rd Clans	Bhat Bart				29	26	37	30
2		,	4	- 8		9	-	9	10	- 11	12	13	16	15.	.16	17	18	3,00,000	2,00,000	1,80,000	1,80,000	2,00,000	2,60,000	1,50,000	
ï	No.2 James	uguei				4,00,000		3,00,000					4,00,000	4,00,000						3.00.000	3.00.000	2,80,000	2,80,000	2.00,000	
	Januaguri	Bongali				10,00,000		3,00,000					10.00,000	5,00,000				4,00,000	3,00,000	NOTE AND DESCRIPTION OF THE PERSON OF THE PE	DESCRIPTION OF THE PROPERTY OF	1,40,000	1,40,000	1.00,000	
١	Na-hulla	Block				2,00,000		3,00,000					2,00,000	4,00,000				3,00,000	2,00,000	1.20,000	1,20.000	MANAGE	1000	3.00,000	
1	Kekuri S	isnowal				14,00,000		8,00,000					14,00,000	6,00,000				5.00.000	1,00,000	3,00,000	3,00,000	4,00,000	4,00,000	I DOT LAND OF THE REAL PROPERTY.	
1	Gharbar					10,00,000		5,00,000					10,00,000	4,00,000				3,00,000	2,00,000	1,80,000	1,80,000	2,00,000	2,00,000	1,50,000	
	240.2 Di					5,00,000		3,00,000					5,00,000	6,00,000				5,00,000	4,00,000	3,00,000	3,00,000	3.50,000	3,50,000	2,50,000	
1	Banuni No.125					14,00,000		7,00,000					14,00,000	10,00,000				8,00,000	5,00,000	3,00,000	3,00,000	3,50,000	3,50,000	3,00,000	
1	No.1 Ga					8,00,000		1,00,000					5,00,000	5.00,000				2,00,000	1,50,000	3,00,000	2,00,000	2,50,000	2,50,000	1,00.000	
	Na.2 Gr	andhia				5,00,000		1,00,000					5,00,000	3,60,000				2,00,000	1,50,000	2,00,000	2,00,000	2.50,000	2,50,000	1,00.000	
	No.1 Kr	di				5,00,000		1.00,000					5,00,000	3,00,000				2,00,000	1,50,000	2,00,000	2,00,000	2,50,000	3,50,000	1,00,000	
	No.2 Ki	uli				8,00,000		1,00,000					5.00,000	3,00,000				2,00,000	1,50,000	2,00,000	2,00,000	2,50,000	2,50,000	1,00,000	
,	No.1 N	lachani	10,00,000			8,00,000		1,20,000					5,00,000	6,00,000					2,46,000	2,48,000	2,46,000	3,46,000			
,	NO. OF THE PERSON.	lapather				5,00,000		1,00,000						4,00,000				2,00,000	1,50,000	2,00,000	2,00,000	3,50,000	2,50,000	1,00,000	
4	2000	Aspather		-		5,00,000		1,00,000						4,00,000				2,00,000	1,50,000	2,00,000	2,00,000	2,50,000	2.50,000	1,00,000	
10	Karts					5,00,000		3,50,000						5,00,000				2,50,000	2,00,000	2,00,000	2,00,000	2,50,000	2,50,000	1,50,000	_
***		in Patter				5,00,000		1,00,000						4.00.000				2,00,000	1,50,000	1,56,000	2,00,000	3,50,000	2,50,000	1,00,000	
17		patient	10,00,000			6,00,000		1,50,000					6,00,000	5,00,000					2,25,000	2,25,000	2,25,000		2.25.000		
481		Banunpukhuri	10,00,000	0		0,00,000		1,50,000					15,65,550	5,80,000					2,25,000	2,25,000	2,25,000		2,25,000		
201	No.		A SANSAGE											· ·		10								Joe	





		Simplifying Service	e Citch					Zenul Yuh	and in column	ed for Share	m in the 15	MINET LEGIS !	and value		- Annual	Dibrogach To Basti Land				Other	Land Darled	ng Agricultu	of Lands	-	
2	1000	-	New N.H.	New Kly. Station	in the last	New PAID	Mithing Salina S Eas. of Yours	Hillain the effinge	No.	Set Clam	2nd Class	Sel Class	Trade Silv	Tee Garden Land	Sat Chare		Sed Class	that her	Best	Saltuit	Laborio	Paring	N France) Alberton	-
							-		30	11	12	10	14	19	16	17	19	- 1	2	11		2	- 3		
		Curbunga							LALANE				The state of the s	Think				LINA	1,58,000	LINUM	LILLIAN	Latter	LINURH	91,000	
,	ı	Ga 2 Nobel						3,00,000					LEGAN	SALAN.				2,00,000	LIMAKE	1,041,000	Certime	LSEAR	LSEAM		
R		Expalsers Disang				2,00,000		3.30,000	2,30,880				TW/ME	LIBJOX:				1,90,000	1,84,810	MC MG	***	LARLANA	LHLMO	ALC: N	
11		Enlanni				LMAN		1,00,000	130,000				LALAME	1,00,000				FWW	LILIE	90,000	16,000	LALIN	LINGS	otane.	
		No.3 Nation						5,00,000					125,000	2,00,000		-		230,000	LMARK	Children	LMIN	LIGARE	Likew	*100	
		Disaglant						3,00,000	2,30,000				LHLING	/m/me				LIGHT	96,000	80,000	90,000	90,000	45,000		
Ħ		Down Cast				138,000		1,00,000	1,00,000				Listano	LINUM				LIMINE	LMLMI)	1000	77	CLASSING	1,00,000		
2		tin 2 Dames				136,000		1,80,000	1/6/88				2,MGMIT	LILIM				LISCHIE), anjane	NUMBER	4.00	1,81,000	Lincian	-	
	1				\vdash	2,80,000		3,00,000	LAURE				LHLMI	1,00,000				130.00	LINGS.	NC. SE	10,000	LABORE	CWINE	96,019	
-	I	Na,2 Surgered		-	-	LMM	+	3,36,860	10000				LISCANI	1,00,000				2,00,000	LMANN.	1,00,000	LUNCON.	LANGE	Cherane		
	Ting.	Mic2 Kinningeri	+	-	-		+	1,00,000	LINGS				LIGHE	5,04,000				LINUM	9,00	MUMB	84,000	T.B	90,000	200	
므		Sons Silgedi	-	-	\vdash	235,000	Н	1,01,00	The last		1		1,00,000	2,04,000				2,96,000	LIMAN	LSUM	1,50,000	Factors	Thine	84,00	
므		Min I Chanas	-	-	\vdash	236,000	+	LEAR	1,000				L/KUMB	3,00,000				230.00	2,00,000	CMUM	1,30,000	Lauren	Continue		
		Sala Diong Subsect T.S. No.34		-	\vdash	236,300	-	THE REAL PROPERTY.					THE	1.00,000				2,50,000	2,00,000	1,30,000	CHUMM	Parima	1,80,800	MAN	
	F	Darkharia			+	6.36,360	-	2,00,000	-				2,90,800	1,76,180				2,00,000	(SAME	LAKLONG	LINUM	LADAR	LAURE .	Calles	
		Max Gentero			+	EJELEC.	-	1,81,000	+		1	1	2.00,000	LALIES				2,00,000	CHARG	LALISM	LHUM	1,41,000	LASIM	1,81,000	
-	1	No2 Greteri			-	ENGAN	-	1,000	-	-	1		2,00,000	LMUN				20,00	LSAME	Tertone	1,76,900	1.60,000	Laborat	LALIER	
-	1	No.3 Greatest				LINCOLD I		2,84.000		-			130.00	238,000							THUM				
-	L	No. 1 September 1	12.00.000	-	-	1000	1	1000	-	-														K	



4	Tingkhong Rev	enue Circle	Section 10	1.	and for Site		Zonal Val	uation of La	nd for fixati		strict Level I e Sites	Land Valuat	tion Comm	nce meeting,	Dibrugarh D Basti Land	ISITICI			Othe	r Land (inclu		18 Vide file No ural Land)		
Mouza	Village	Near N.H.	Near Rly. Station	Near Organisa tion	Near PWD	Withing Radius 3 Km. of Town	Within the village	Near Market	1st Class	2nd Class	3rd Class	Trade Site	Tea Garden Land	1st Class	2nd Class	3rd Class	Bhal Bari	Bari	Salitoli	Lahitoli	Foring	B Foring	Joldoba	Remar
2	3	4	5	6	7	8	9	10	11	12	13	14	15	16	17	18	21	22	23	24	25	26	27	30
	No.2 Sagunesuwa	12,00,000			10,00,000		2,50,000					2,20,000	2,50,000					3,00,000					-	
	No.3 Sagunesuwa	12,00,000			10,00,000		2,50,000					2,20,000	2,50,000						2,50,000					
1	Bahoni (Ratanpur				8,00,000		2,50,000					2,20,000	3,00,000				2,00,000	1,50,000	1,00,000	1,00,000	1,40,000	1,40,000	1,00,000	
	Phetengibor				8,00,000		2,50,000					2,20,000	3,00,000				2,00,000	1,50,000	1,00,000	1,00,000	1,40,000	1,40,000	1,00,000	
	No.1 Nalani Kapahuwa				8,00,000		2,50,000					2,00,000	2,60,000				2,00,000	1,50,000	1,00,000	1,00,000	1,40,000	1,40,000	1,00,000	
	No.2 Ouguri Kapahuwa	12,00,000			10,00,000		2,50,000					2,50,000	4,00,000					3,33,333	3,33,333			3,33,333		
	No.1 Tipomia Bo	gali 12,00,000			10,00,000		2,50,000					2,50,000	4,00,000					2,87,500	2,87,500		2,87,500	2,87,500		
	No.3 Tipomia Bo	gali			8,00,000		2,50,000					2,50,000	4,00,000						3,00,000					
Mensza	No.1 Ouguri Kapahuwa	12,00,000			10,00,000		2,50,000				100	2,50,000	4,00,000					3,62,500	3,62,500	3,62,500	3,62,500	7		
akthone	Sukani	12,00,000			8,00,000		5,00,000	6,00,000				6,00,000	3,50,000					2,87,500		2,87,500	2,87,500	2,87,500		
F	Thekeraguri				3,50,000		5,00,000	3,50,000				4,00,000	3,50,000				2,50,000	2,00,000	1,50,000	1,50,000	2,00,000	2,00,000	75,000	
	No.1 Lerela Path	1			3,50,000		5,00,000	3,50,000				4,00,000	3,50,000				3,00,000	2,50,000	2,00,000	2,00,000	2,25,000	2,25,000	75,000	
	No.2 Lerela Path	1			3,50,000		5,00,000	3,50,000				4,00,000	3,50,000				3,00,000	2,50,000	2.00,000	2,00,000	25,000	2,25,000	75,000	
1	Suratoni bam				3,50,000		5,00,000	3,50,000				4,00,000	3,50,000				3,00,000	2,50,000	2,00,000	2,00,000	25,000	1,25,000	75,000	
	No.2 Nachani	12,00,000	,		5,00,000		5,00,000	4,00,000				4,00,000	3,50,000					1,50,000	1,50,000					1
2	Muragajali				3,50,000		5,00,000	3,50,000				4,00,000	3,50,000				3,00,000	2,50,000	agesto-5			,25,000	75,000	
3	No.2 Rongabana	ni 12,00,000	,		8,00,000		5,00,000	6,00,000				5,00,000	3,50,000					3,12,500	,,,,,	3,12,500		(12,500		
4	Charen Pather				3,50,000		5,00,000	3,50,000				4,00,000	3,50,000				3,00,000	2,50,000	2,00,000	2,00,000	,25,000 2	,25,000	75,000	
			*	1																			aputy Com	onni'





	Tingthong Revenu		_		and for Site	-			La company	Trade	Sites				Basti Land				Othe	Land (includ	ing Agricultu	ral Land)		
Mouza	Village	Near N.H.	Near Rly. Station	Near Organisa tion	Near PWD	Withing Radius 3	Within the village	Near Market	Ist Class	2nd Class		Trade Site	Tea Garden Land	1st Class	2nd Class	3rd Class	Bhal Bari	Bari	Salitoli	Lahitoli	Foring	B Foring	Joldoba	Rema
2	3	4	5	6	_7	8	9	10	11	12	13	14	15	16	17	15	21	22	23	24	25	26	27	30
	Kenduguri T.E.				3,50,000		5,00,000	3,50,000				4,00,000	3,50,000				3,00,000	2,50,000	2,00,000	2,00,000	2,25,000	2,25,000	75,000	
	Azizbag T.E.				3,50,000		5,00,000	3,50,000				4,00,000	3,50,000				3,00,000	2,50,000	2,00,000	2,00,000	2,25,000	2,25,000	75,000	
1	No. 1 Negabat				8,00,000		4,00,000					6,00,000	3,00,000				3,00,000	2,00,000	1,50,000	1,50,000	1,80,000	1,80,000	1,00,000	
1	No. 2 Nagabat				1,00,000		4,00,000					8,00,000	3,00,000				3,00,000	2,00,000	1,50,000	1,50,000	1,80,000	1,80,000	1,00,000	
1	Gorchinga				6,00,000		4,00,000					4,00,000	3,00,000				3,00,000	2,00,000	1,50,000	1,50,000	1,80,000	1,80,000	1,00,000	
	No.70 Kenyapather				6,00,000		4,00,000					4,00,000	3,00,000				3,00,000	2,00,000	1,50,000	1,50,000	1,80,000	1,80,000	1,00,000	
	No.69 Nemupather				6,00,000		4,00,000					4,00,000	3,00,000				3,00,000	2,00,000	1,50,000	1,50,000	1,80,000	1,80,000	1,00,000	
	No.31 Deroi Grant				5,00,000		4,00,000					4,00,000	3,00,000						1,50,000	1,50,000				
Mouza	Diroi T.E. 45/188 No.				10,00,000		4,00,000					8,00,000	3,00,000				3,00,000	2,00,000	1,50,000	1,50,000	1,80,000	1,80,000	1,00,000	
Buon	Darkhasta. Diroi T.E. No.5				10,00,000		4,00,000					8,00,000	3,00,000				3,00,000	2,00,000	1,50,000	1,50,000	1,80,000	1,80,000	1,00,000	
Tingki	darkhasta				6.00,000		4,00,000					5,00,000	3,00,000				3,00,000	2,00,000	1,50,000	1,50,000	1,80,000	1,80,000	1,00,000	
	No.79 Deroibum				10,00,000		4,00,000					7,00,000	3,00,000				3,00,000	2,00,000	1,50,000	1,50,000	1,80,000	1,80,000	1,00,000	
-					10,00,000		1,50,000					3,00,000	2,40,000	160			1,50,000	1,40,000	1,30,000	1,30,090	1,30,000	1,30,000	80,000	
	Tengapather		-	-			1,50,000						2,60,000				1,50,000	1,40,000	1,20,000	1,20,000	1,30,000	1,30,000	80,000	
	Kachalubam		-	-	-		1,50,000						1,80,000				1,40,000	1,30,000	1,20,000	1,20,000	1,20,000	1,20,000	70,000	
	Sukarpather			-	10,00,000		1,50,000						2,20,000				1,20,000	1,10,000	1,10,000	1,10,000	1,10,000	1,10,000	70,000	
9	Pithapather				10,00,000		1,50,000	-					2,60,000				1,40,000	1,30,000	1,20,000	1,20,000	1,30,000	1,30,000	80,000	
1	Mohkhowa						1,50,000						2,50,000				1,50,000	1,50,000	1,20,000	1,20,000	1,30,000	1,30,000	80,000	
12	Dhunahula Bamun		*	-																			Deputy Co	ommis





	-				Le	nd for Site					Tradi	Sites				Besti Land	_			Othi	er Land (Inchi	ding Agricult	ural Land)	-	_
4	Mercas	Village	Near N.St.	Near Rly. Station	Near Organisa tion	Near PWD	Withing Radius 3 Km. of Town	Within the village	Near Market	Lat Class	2nd Class	3rd Class	Trade Site	Tea Garden Land	1st Class	2nd Class	3rd Class	Shal Bari	Bari	Salitoli	Lahiteli	furing	B Foring	Juldoba	Remark
İ	1	3 Longboi T.E. No.24	15,00,000	5.	- 6	7	0	1,50,000	10	11	12	13	5,00,000	3,00,000	16	37	16	1.50.000	22	1,20,000	1,311,000	1,30,000	1,30,000	70,000	30.
1		Darkhasta Rajabaribam	COMMUNICATION			2,20,000		1,50,000					3,00,000	2,50,000				1,50,000	1,50,000	1,20,000	1,20,000	1,20,000	1,20,000	20,000	
1		Dactuk Bakalid				10,00,000		1,50,000					3,00,000	2,50,000				1,50,000	1,40,000	1.20,000	1,20,000	1,30,000	1,30,000	70,000	
1		Luromukh Bekalisi				10,00,000		1,60,000					3,50,000	2,50,000				1,50,000	1,50,000	1,30,000	1,20,000	1,20,000	1,20,000	84,000	
		No. 30 Mahkhowa				10,00,000		1,60,000					3,00,000	2,00,000				2,56,000	1,40,000	1,30,000	1,30,000	2,00,000	2,00,000	1,00,000	
•		Longboi No. 341 NLR				10,00,000		1,80,000					5,00,000	10,00,000				2,50,000	1,60,000	1,60,000	1,60,000	2,00,000	2,00,000	1,00,000	
1		Jooktoli Barbarn 206/204				10,00,000		1,80,000					4,00,000	3,00,000				1,80,000	2,00,000	1,50,000	1,50,000	2,00,000	2,00,000	1,00,000	
١		Jooktoli Barbam T. E. NLR 24/170, 206/203.243/245				10,00,000		1,70,000					4,00,000	3,00,000				2,00,000	1,80,000	1,30,000	1,30,000	2,00,000	2,00,000	1,00,000	1
I	N Month	Jooktoli Barbam T.E. ORR 44/171				10,00,000		1,80,000						3,00,000				2,00,000	2,00.000	1,50,000	1.50,000	2,00,000	2,00,000	1,00,000	
	Tangkhor	Jooktoli Barbam T.E. 24/170				10,00,000		1,80,000						3,00,000				1,80,000	2,00,000	1,58,000	1,50,000	2,00,000	2,00,000	1,00,000	
1		Jooktoli Barbarn 106/103				10,00,000		1,70,000				19		3,00,000				1,80,000	1,80,000	1,30,000	1,30,000	1.80,000	1,80,000	1,00,000	
		Sukaru Pather Block				10,00,000		1,50,000						1,80,000				(2334551)	1,50,000		1,28,000	L58.000		1.00,000	
		Mudoham				10,00,000		1,50,000						4.00.000							1,00,000	1.30,000	1.30,000	80,000	
3		Jooksoli Barbam T.E. 91/166	15,00,000			10,00,000		6,00,000						4.00.000					1,80,000	3,83,333	IL HOUSE	3,83,333			
7		No.1 Dhowapather	15,00,000			10,00,000		6,00,000					(0.000.00)	4,00,000					1,50,000	563536		2010000	.50,000 /.	70,000	
9		No.2 Dhowapather						6,00,000						4,00,000					.50,000			,50,000 2	50,000	70,000	
20		No.1 Tipomia	15,00,000			10,00,000		6,00,000					6,00,000	4,00,000				,	.50,000	3,50,000	50,000 3	50,000			
													7										D	eputy Com	mission





A		Tingkhong Revenue	Circle					Zonal Valu	lation of La	nd for final			and Valuat	ion Commi	the mosting.	Dibrugarh D	inteset			Other		ng Agricultur		DER-1/2017)	
Messa		Village	Near Pl.H.	Near Kly.	Nivar Organisa tion	Near PVD	Withing Radius 3 Km. of Town	Within the village	Near Market	1at Class	water and	Sites	Trade Site	Tea Garden Land	1st Class	2nd Class	Sed Class	Shal Sort	Hart	Salmell	Labitoli	Foring	R Foring	Joidobs	Armed
2	-			- 1		7		9	10	11	32	3.3	16	15	16	17	18	21	22	20	NAME OF TAXABLE PARTY.	1000000	20		30.
1	No.2	Tipomia						6,00,000					5,00,000	4,00,000				3,00,000	2,50,000	2,00,000	2,00,006	2.50,000	2.50,000	1,54,000	
+						10,00,000		6,00,000					5,00,000	4,00,000				3,50,000	3,00,000	2,00,000	3,00,000	3,00,000	3000,000	2,00,000	
		dajbera	20/1000			10.00,000		6.00.000					6,00,000	4,00,000					4,00,000	4,00,000	4,00,000	4,00,000			
2	Kan	naschisk Bakalist	15,00,000										5,00,000	4,00,000				3,00,000	2,50,000	2,00,000	3,00,000	3,00,000	3.00.000	1,75,000	
4	Na	gagrather				10,00,000		6,00,000					5.00.000	4.00,000				3,00,000	2,00,000	1,25,000	1,75,000	2,56,000	2,50,000	1,50,000	
5	No	.) Rongeval				9,00,000	100	6,00,000				2.5	(FEWSTHW)	Sections.				202000	and the same of						
	Bull N.S	hubblecha Graning C.	v	G	H.				L	۸	N	D							3.75.000	3,25,000	3.75.000	3.73,000			
2	No	1.1 Chakalia Pather	20,00,000			10,00,000		10,00,000	10,00,000				30,00,000	12,00,000				1500000	9/6/8/10	2.00.000	2.00.000	2.50.000	2.50,000	1,50,000	-
	No	.2 Chahalia Father						10,00,000						12,00,000				3,50,000	2,00,000		ALANASAN		3.46.666	2.50.000	
19	No	a 1 Na-bhakatia	20,00,000			36,00,000		16,00,000	10,00,000				20,00,000	12,00,000					3,46,666	3,46,666			8,75,800		-
10	I I	2 Na-bhakatia	25,00,000			16,00,000		18,00,000	20,00,000				25,00,000	12,00,000					8,25,000	8,75,000		8.75,000		2.50,000	
11		a.3 No bhakatis				10.00.000		10,00,000	10,00,000				20,00,000	12,00,000				0.00,000	7,00,000	3,50,000	3,50,000	7,00,000	7,00,000	1,50,000	-
12		ajpion						10,00,000						12,00,000				2,50,000	2,00,000	2,00,000	2,00,000	2,50,000	2,50,000		
			-			12,00,000		18,00,000	15,00,000					12,00,000				5,00,000	4.50,600	4,50,000	2,50,000	5,00,000	5,00,000	2,00,000	
333		mbai Father ajgath T.E. No. 332	25.00.000			12.00.000		10,00,000	20,00,000				20,00,000	10,00,000					11,50,000	81,50,000					
34	114	LR algorb T.E. No. 22	Selection.			16,00,000		10.00,000	20,00,000				30,00,000	10,00,000								900,000			_
135	10	herblanda	25.00.000			16.00.000		10.00.000	16,00,000				15,00,000	12,00,000				6,00,000	5,00,000	2,00,000	3,00,000	5,00,000	5.00,000	2.50,000	
136	143	oruped T.E. 9/44/63/73 No. taskbasta						10.00.000	CALLERY				15,60,000	12,00,000				3,00,000	2,00,000	3,06,000	1,50,000	5,00,000	5,00,000	1,50,000	
137		Corregged T.E. No. 7. Sorblishts			-	15,00.000	-			-	-		15,00,000	12,00,000				2,00,000	2,00,000	2,00,000	2,00,000	5.00.000	5,00,000	2,50,000	
130	1	Greingjani No. 340 4LJE No. 73 darkhael		١.	_	15,00,000	_	10,00,000		-									1/4	1				je	Karalla





I	j	Fingkhang Revenu				end for Site	Withing					Sites		Tea		Barti Land				Other	Lend (include	Par Auriceltur	al Land)		
		Village	Near N.H.	Near R.ly. Station	Near Organiza tion	Near PVD	Radius 3 Km. of Town	Within the village	Near Market	Let Class	2nd Class	3rd Class	Trade Site	STATE OF	1st Class	2nd Class	3rd Class	What Hari	Mart	Satituli	Exhitott	Firing	8 Forting	Jubituba	Hemati
		3	- 4	- 5	- 6	7		9	19	13.	12	13	14.	35	16	17	18	21	22	23	- 24	25	26	ij	30
9	-	Nilenoni T.E. No. 84 Darkhusta	29,00,000			1520,000		10,00,000					15,00,000	12,00,000				2,50,000	2,00,000	2,00,000	2,00,000	2,50,000	2,50,000	1,50,000	
0		Nilmoni T.E. 15/55/79 No. Dankboots	20,000,000			15,00,000		10,00,000	10,00,000				15,00,000	13,00,000				2,50,000	2,00,000	2,00,000	2,00,000	2,59,000	2,540,000	1,50,000	
-		Korangoni T.E.No.18 Dorkhusta				500,000	,	300,000						500,000				300,000	300,000	200,000	200,000	300,000	300,000	300,000	
12		No.1 Chapatoli				2,00,000		1,50,000					3,00,000	3,00,000				1,50,000	1,50,000	1,00,000	1,00,000	1,30,000	1,50,000	H0,000	
13		No.2 Chapatoli				2,00,000		1,50,000					3,00,000	3,00,000				1,50,000	1,50,000	1,00,000	1,00,000	1,50,000	1,50,000	60,000	
14		No.3 Chapatoli				2,00,000		1,50,000					3,00,000	3,00,000				1,50,000	1,50,000	1,00,000	1,00,000	1,50,000	1.50,000	60,000	
45	ı	No.4 Chapatell	3,00,000			1,50,000		1,50,000					5,00,000	3.00,000				1,00,000	1,00,000	1,00,000	1,00,000	1,00,000	1,00,000	H0,000	
10		No.1 Keseruguri	5,00,000			2,00,000		1,50,000					3,00,000	3.00,000				1,69,000	1,50,000	1,50,000	1,50,000	1,50,000	1,50,000	80,000	
0	Moune	No.2 Kesensguri	3.00,000			2,00,000		1,50,000					3,00,000	3,00,000				1,50,000	1,50,000	1,50,000	1.50,000	1,50,000	1.50.000	80,000	
	Second .	No.3 Keernguri	3,00,000			1,50,000		1,50,600					3,00,000	3,00,000				1,50,000	1,50,000	1,50,000	1,50,000	1,50,000	1,50,000	80,000	
10		Baghmora Gaon				2,50,000		1,50,000					3,00,000	3,00,000				2,00,000	2,00,000	1,00,000	1,00.000	1,50,000	1,50,000	80,000	
10		Baghmora Powalipather				2,50,000		1,50,000					3,00,000	3,00,000				2,00,000	2,00,000	1,00,000	1,00,000	1,50,000	L50.000	90,000	
13		No.2 Baghmora				2,50,000		1,50,000					3,00,000	3,00,000				2,00,000	2,00,000	1,00,000	1,00,000	1,50,000	1,541,000	80,000	
12		Mahanora Alikimar				1,90,000		90,000						1,90,000				90,000	85,000	80,000	80,000	R5,000	85,000	60,000	
13		Longtoi				1,90,000		90,000						1,90,000				90,000	85,000	80,000	80,000	85,800	85,000	60,000	
14		Mahmora Kapahuwa				1,90,000		90,000						1,90,000				90,000	85,000	80,000	80,000	85,000	85,000	60,000	
35		Chewni				1,90,000		90,000						1,90,000				90,000	85,000	80,000	80,000	85,000	85,000	60,000	
16		Simalogud				1,90,000		90,000						1,90,000				90,000	85,000	80,000	80,000	85,000	115,000	60,000	
				*																			4	dic.	





7	1	Tangkhoong Bervirone				and for bits		activat van	AMAN OF LA	Tor Head		Albes	Arm v Atmin			Basti Land				Otto	Land.tinched	ting Agricults	ust Caniti		T
Men		Village	Near N.11.	Near Rly. Station	Near Organian tion	Near PWD	Withing Radius 3 Km of Town	Within the village	None Market	3nt Class	2nd Class	3rd Class	Trade Site	Tea Garden Land	tot Class	2nd Class	And Class	Mind Bart	Bast	Nation	Labitoli	Feeling	If Foring	Joidelia	No.
P	-	- 1	_	- 5		7		9	10	-11	12	- 13	18	18	16	17	- 18	21.	#3 #5,000	80.000	94	85,000	29	00,000	
	H	Dillibert				LANLIGHT		90,000						1,90,000				10000	li li cocco	- Contract	100000	172000	1		
	ı	No.3 Mahmorah Block				1,20,000		90,000						1,20,000				20,000							
•	١	No.2 Malmorah Block				T,30,000		90,000						1,20,000				70,000	751,000	70.000	70,000	70,000	70.00	DOMESTIC OF THE PERSON NAMED IN	-
00	١	No.3 Mahmurah Block				1,20,000		90,000						1,70.000				70,000	70,000	70.000	70,000	70,000	70,000	66,600	
11	ı	No.4 Mahmorah Block				1,20,000		90,000						1,20,000				70,000	29,000	70,000	79,000	70,000	70.000	60,000	
63.		Dilibari 35/2 No. UCR				1,20,000		90,000						1,70,000				70,000	20,000	70,000	70,000	70,000	70,000	861,000	
63		Dillibert 343 No. NE.R				1,20,000		90,000						1,30,000				79,000	70,000	70,000	70,000	70,000	20,000	60,000	
4		No.5 Mahmorah Block N.C.			-	1,30,000		90,000						1,20,000				70,000	790,000	70,000	70,000	70,000	70,000	60,000	
		Hoss Gaon				3,00,000		2,00.000					3,50,000	2,50,000				3,50,000	3.00,000	2,00,000	2,00,000	2,50,000	2,503,000	1,541,000	
36	١	Chului Pather				3,00,000		2,00,000					3,00,000	2,50,000				1,00,000	3,00,000	2,00,000	2,00,000	2.50,000	2.50,000	1,541,000	
0	۱	No. 1 Powali Pather				3,00,000		2,00,000					3,00,000	2,50,000				3,00,000	3,00,000	2,00,000	2,00,000	2,50,000	2,50,200	1,50.000	
	1	No. 2 Povali Pather				3,00,000		2,00,000					3,00,000	2,50.000				3,00,000	3.00,000	2,00,000	2,001,000	2,50,000	1,50,000	1,50,000	
10	ł	Setpuris				3,00,000		2,00,000					3,00,000	2,50,000				3,00,000	3,00,000	2,00,000	2,00,000	2,50,000	2,50,000	2.00,000	
70	1	Borburuhari			=	3,50,000		2,00,000	-				3,50,000	3,50,000				1,00,000	3,00,000	2,00,000	2,00,000	2,50,000	2,50,000	.50,000	
	-					4.00.000	=	3.00.000					4.00,000	2,50,000				3,50,000	3,50,000	2,50,000	2,50,000	1,00,000	1,00,000	1,00,000	
2		No.1 Sapkati				4,00,000	_	3.00,000					4.00.000	0,00,000				3,50,000	3,560,000	2,50,000	2,50,000	1,00,000	L00,000 2	,00,000	
72	ı	No. 2 Suphait 26s. 2 Powali Father				4,00,000		SARAKA						SCHOOL					arawa (II)			1			
73	ı	H.G					_																		
74		Ghalá Pather N.C																							
																								he	





_	_	Singlifung Severa						Maria de la constante de la co	contemporary to	Of the Street			and Tylush	De Comm	the purity.	Commission 1				-				CHE NAME	
			_			political library			_	_	Dafe	Alte				Pertiliant.				17 Steel	Landimond	NE. AND INCOME.	Link		
	-	Village	Near H.H.	New Alle Matters	New Departure See	New PHID		William She village	New Market	Sat Class	2nd Class	3rd Clain	Tools Sile	Ton Gasten Land	tot Chee	3nd Clem	3nd Class	Mad Red	Bart	Name :	Tables	Person	No.	January .	-
4	Ε	2	4		•	7	100	•	- 10	- 11	12	- 13	14	- 0.	16	- 87	16	B	12	19	- 59				-
85	-	Paterne				1,36,690	*1.00	1,00,000						LMARE				NUMBER	80,00	75,000	75,880		10,000		
×	1	No.271presia Bangali			N,295,200E -	R.000,000	1,89,000	LAGAGO					3,30,800	LNA,RE				LINE	C10010000	90,000	RI,MI	LILLAND	LIELER	70,876	
m	7	No. 7 Tipomia Rosgali					85,000	LINLAND						LACAD:				MCAN	MUMM	16,000	TUAN	HLMC	NO. MILE	TLMI	
194		Paramet Scipule			A,NURR	6,00,000	1,00,000	1,00,000					5,25,860	LODAN				1,00,000	HOME	MORE	MAN	91,660	-	PLAN	
197	1	No.2 Offsetomic becgsit					ALM:	LINIMO						1,60,000				MURR	8,89	PLAN	76,000	BLAKE	N.M	41,100	
-	ı	26.2 Kandupetter				7,00,000		SJEJANO						7,00,000				4,00,000	LMIN	1,HLMI	2,81,000	3.00.000	LILLER	DEAD	
196		Salling State				1,01,000		E/E/000						7,00,000				1,11,300	LMORE	2,80,800	TWOM	SALANE .	S.M.AM	SWARE .	
E	3	No.3 Digitalia				LIMINE		5.06,000						7,040,0000				139,360	SJACIANE.	1,46,860	DAME.	3/80,88W	LALAN	LALER	
E	1	No.2 Deports				1,311,000		1,06,048						7,000,000				LIN, MIS	2,00,000	2,80,811	LMIN), in jake),III,MA	LHLIN	
201	11	Tra S Deptedia												1,00,000				LINIME	S.Jackson	2,00,000	2,00,000	LOCAR	Tratten	Calcas	
E	۴	2 No. Tipoma Dightle						LALIE					4,00,000	7,60,000				CAUM	5,745,841	2,00,000	1,04,000	LIMINE	THE REAL	TNEW	
24	1	No.2 Tipomia Digitalia						LALIM					K,RI,RW	T,AM, MRE				CHEMIN	3,50,RE	2,00,000	COLUMN			LMLIME	
E	1	No. 1 Submeri			1,000,000			4,00,000					ALMERICAN .	7,00,000				LAURE	Ch(m)	LM,MH	DATE:	CHURC		(10),000	
F	1	No.2543			LINE			LAUM					LINUM	7,00,000				LNUM	F9EMI.	LM(MR	LM/M0		200	LHJAN	
20	1	No.3 Salmeri			SEAR			Linan					CHUMN	4,78,880				SAME	6,00,000	Coctons.		200		(ACAR)	
3	1	the Statement			LHUNN			LIGHO						1,00,000						LOUIS .				LACKET.	
Ē	1	Regark SC/141 CHB Ringblung T.E.			1,0,000	1,10,000		1,00,000					1,00,000	1.00,000				3,00,000						Letter.	-
ī	-	Sague 25 No. 16. Singilary T.E.			4,9100	7,00,000		S,AKLANKI						A.M.AM				Philipse.	1,040,000	LIELEN	176.000	LICANO.	36,000	10,000	
																								Menty Co	ATITO ST





1					110	nd let bile	_		-			No.				Diregark D Bart Land				Otto	Land Declar	ing Agricults	est Lendi		_
ĺ		Village	New N.H.	Near Rily. Markets	ıİı	New PWD	Wilking Radius S Sim. of Town	Within the village	Near Market	Sal Class			Tonds Site	Tou Garden Land	Set Class	Sted Class	And Class	Shel Red	Sact	Sattlett	Laborati	Facing	9 Facing	jubbaha	Name of
				3		-,	-		10	11	32	12	34	10	.10	17	-11	71	- 12	10	28	-	- 2	- 2	N
	A	lajgerh IFS/200 NLB lagidning T.E.			1,01,000	8,780,2800		CR1000					0.00,000	N.HOLON				A.M. DER	LIKAK	2,00,000	LOLIER	3.00,000	1,041,0400	2.00100m	
-		ret T.Co. Treist T.E. V 13/35 No.			1,01,000	0,00,000		1,00,000					1,10,000	V,003,000				SASSEE	1,91,000	2,00,000	LOUMN	(forfase)	LAUME	3,80,800	
0	-)	Seek T.Co. Testell T.E. 5/34/105 No.			LINLAND	ALDELOND.		1,00,000					4,00,000	0,003,000				1,04,000	1,01,000	LISTOR	2,00,001	SARLANO	Manne	S,MLONE	
34	-	No.1 Surpother				8,00,000		1,800	4,09,000				1,30,000	31,000,000				2,50,800	2.00,000	Liquer	LSUME	2,00,000	2,00,000	1,00,000	
233	1	Parent Kormeri				10,86,760		2'm/ose	4,000,000				3,343,688	7107000				2,60,000	EMUMO .	LSOJEE	1,50,000	1,m,ax	TORONO.		-
234	ļ	Pulsigeni				5/04/000		1,00,000	1,00,000				FRETARE	1,50,400				2,80,800	LMUNO	FREIDE	Lakumin	LINE	2,00,000	ATTACK ARTON	
m	7	Stellan Pather				19,00,000		5,00,000	4,00,000				3,36,000	LANGORO				2,30,660	TWO NEW	ESCHWI	1,50,600	Testana	NAME OF TAXABLE PARTY.	Name and Park	
798	F	Nia Srigoria				DUNIOR		1,00,000	1,00,000				1,00,000	3.003,000				S.M.DMF	1,00,000	THOMAS	2,00,000	2,00,000	2,00,000	7.30766	
		Laterce				16,00,000	-	3,00,000	1,00,000	-	-		1,00,000	2.50,000			-	2,00,000	138,000	LABARE	1.00.000	10000	1,540,min	1,00,000	
	п	No.2 Setorei				SALIN	-			-		-	3,81,000	1.50,000				LMARK	2,000,000	CALIFE	1,36,000	COLOR	ZIRINE	Lásum	
223		No.1 Gergon Cheeding				SURLINE		2,00,000	1,00,000			-	13000	1,00,000				Lincolne	LIEUWI	Lincoln	1,562,000	1.00.000	2,00,000	CSANW	T
127	1	Parlistyrer T.S.				SUMMER		Partous	F06/880				Parison	100000					200000				h the 05/K	470016	
Co	py l	for information 1. The Comm 2. The Comm 3. The Conce 4. The Sr. Su 5. The Execut 6. The Execut 7. Mouzadan	nissioner rned Ci b-Regist tive Eng	r & Secre r. Upper rele Offi er, Dibro pineer, N	Assam cer. ugarh/ U.H. Div W.D. R	Division Nahark ision, D	n, Jorh utia libruga libruga	at.			Deptt., /	Ausam S	ecretari	at, Disp	nur, Guw	ahati-06					J.c				
		8. Order File																		Deputy	Commi	ssioner/	NET .		





4. Naharkatia circle rates (District - Dibrugarh)

14. 14.	8	- 5	Contract of the Contract of th				Market Street, Square,	-				Dish	Niline			A	Bash Land				SPIRIT LA	or the prop	ill o'llisonir	med Land		
VIII 100		36	Village	2.5 m from N.H.	Norae May. Nations	Near Organisa Sein	2.2 m from PWD	Minhang Harline 3 Km, of Toron	Within the village	Near Market	1H Class	Zeel Chery	Ird Class	Trade Site	Garden Land	34 Chan	2nd Class	hil Class	What Barr	fine	Salpade	Laboroti	French	n.Fredna	Johnson	Nemal
1	2	3.	4	3	6	7.		7	10	11	12	15	34	15	16	17	W	19	20	Ė	77	- 25)A	_3		21
1			Caltangicula giori				1,510,000								100				1,200,000	1,111,000	90,930	90.(89)	90,000	1,00,000	36,000	
7			Tantiquefue				1,50,000								POR				1.70000	1,10,000	90,000	90,000	95,(80)	1/81/100	10,000	
3			Majignetton Outro				1,50,000								9				1,20,680	1,10,000	90,000	90.000	91,000	1,00,000	50,660	
2	н		Donarapathar Georg				1,50,000		8						28	_			1.70,000	3,10,000	99,000	9),000	91,000	1,00,000	90,000	
2			Johns Stein				10,15,900				6.50,000	1,00,000	4,00,000		ADD NO.	t,in.rec	2,000,000	1,50,000	1,50,000	1,50,000	1.190,000	1,000	Litimo	1,210000	10,000	
-			Fishusula	-			1,75,000								3.11				1,20,000	1,310,000	96,000	(9),300	93,000	1,00,000	30,000	
7			Baghmara Gase				2,00,000								OF TEA.				130000	1.10.000	90,000	90,000	91,000	1,00,900	10,000	
			Alterga Gusti	-											200				1.20.000	1.18.000	96,000	90,000	. 29.000	1,(4),(6)3	30,300	
*			Kendagan Garn												HOS N.T.W				1,711,0000	1,38,000	95,000	90,(HE)	93.000	1,00,000	10,98	
10	п		Inque TE	-			1,30,600							_	D D				1,311,000	1,111000	90,000	90,000	92,000	1,000,000	10,500	
11	ĕ		Nemchang TE				1,50,000								世名				1,311,900	3,10,000	90,000	90,000	93,000	1.190,000	15,300	-
12	3		Disangkoner Hangali				1,30,000								200	1		-	1,251,000	1.10.000	90,000	90,000	95,000	1,00,000	10,100	
1.3	1	2	Corretere	_			2,00,000								100			-	Y:20(300)	1,10,000	96,000	99,000	91,000	1,00,000	10,000	
14. 6	i	3	Magazpalicent				1,55,000								200				1,20,000	1,10,000	90,000	90,000	-	1.00,000	315,0800	
15 14 17	il		Kagarefuja Ciarus				(,38,000								O.F.			_	1.20,000	1,10,000	90,000	961,1300	95,000	1.00,000	50,000	
14 3			Akhemya Gaoo				1,58,000								STREET			-	1,30,000	1,10,000	90,000	90,000	_	1,100,000	90,000	
	п	1	No. 1 Belgen				1,50,000			_					9.6			-	10000000	100000	90,000	90,000	-	1.00.900	50,000	
1A	ш		Balumere Pather				1,50,000								38			_	1,20,000	1.10.000	-	90,000	-	100,000	50,000	_
19	ш		Golsi Bungsfi				1,56,000								CLASS OF NAS			_	1,20,000	1,10,000	96,000	90,000	120000	1.00,090	50,1990	_
20		_	Halimare TX				1,50,000												1,20,000	1,10,000	95,900	-		-	-	-
21			Dural				1,39,000								2.5	_			The state of the s				-	-	-	
22			Friends Coom				1,70,000			-			- 1		Die of the last				1000000		-	200,000	-	-		
23			Kachari Pathar		2		1,71,000							1,20,000	25				-	-	-	-	-	-	-	
24			Corred Nam Gare				1,70,000							1	6				1,20,000		-	96,000	-		-	
25			Althorpusia											-					120,000	1,70,700		90,000	-		-	
260			Forumb Garre				1,70,000											-	1,25,000	1,10200	16,000	90,000	41,000	Carried		
21 22 23 24 25 26			Distal Finds Germ Keeheri Pether Kontres Barn Germ Althorysesia				1,70,4800 1,71,000 1,70,000							1,36,000	THE DONAL WALLE OF THE OTHER PERSON				1,30,690	-	90,000 90,000 90,000 90,000 90,000	9	_	6,000 95,000 6,000 95,000 6,000 95,000 6,000 95,000	0,000 91,000 1,01,000 0,000 95,000 1,01,000 0,000 95,000 1,01,000 0,000 95,000 1,01,000	0,000 91,000 1,00,000 30,000 0,000 95,000 1,00,000 50,000 0,000 95,000 1,00,000 50,000 50,000 95,000 1,00,000 50,000





1 2	10 3						and for Sites					luation Comp Trade			ALCOHOL:		Banti Larul				Other La	and (includ)	ing Agricul	tural Land)		
Name of	Click		Village	2.5 m from N.H.	Near Rly. Station	Near Organisa tion	2.5 m from PWD	Withing Radius 3 Km. of Town	Within the village	Near Market	1st Class	2nd Class	Sed Class	Trucke Site	Tea Garden Land	1st Class	2nd Class	3nf Class	Bhal Bari	Tieri	Saliteli	Labited	Foring	0 Foring	foldoba	Remail
1		4		5		7	8	9	10	11	12	13	- 18	19	15	17	18 -	19	20	21	22	- 23	24	25	21	17
25		N	aga Guon				1,70,000				1414 201				2		1		1,20,000	1,10,000	90,000	90,000	93,000	1,00,000	58,000	
711		-	akonunfubi												N.O.		1		1,20,000	1,10,000	90,000	96,000	95,000	1.00,000	36,000	
219		N.	Samur Coon				1,70,000							1,20,000	3.8				1,20,000	1,10,000	90,000	90,000	95,000	1,00,000	98,000	
30			lappen Parter TE 04/101 No NLR Coant						11						CAND RO				1,20,000	1,10,000	90,000	90,000	95,000),00,000	30,000	
30	1		tapjan Partiu TE 86/84 40 NLR Grant				2,00,000								GANDEN D THEFTON				1,20,000	1,19,000	85,000	99,000	95,000	1,00,000	10,000	
32	1		Happer Porbat TE 87/85 No MLR Grant				2,00,000			1					五百				1,20,000	1,10,000	85,000	90,000	95,000	1,00,000	30,000	
33			Nagamati Kheremia Gaon				4,50,000	4,55,000							20 OF CF				1,60,000	1,40,600	90,000	90,000	95,000	1,00,000	M3,000	
34			Chudeyo gaon				2,00,000	1,60,000							0,55				1,60,000	1,40,000	90,000	96,000	95,000	1.00,000	10,000	
35			Parudoria Naga Guon				2,00,000	1,60,000							F DOVERS				1,60,000	1,40,000	90,000	90,000	13,000	1,00,000	30,3830	
36	5		No. 1 Dymania Cont				2.00,000	1,60,000							VIDEN			_	1,60,000	1,40,000	90,000	96,000	15,000	1,000,000	50,100	
32	1	1	No. 1 Dillighat Gaon				2,00,000	2,50,000							D AS				1,60,000	1,40,000	90,000	90,000	85,000	1,00,000	30,000	
38	8	P.	No. 2 Dillighat Guon				2,00,000	1,79,000							TVOD TVOD				1,60,000	1,40,000	90,000	90,000	V1,000	1,00,000	50,000	
39	8	2	DUB TE 313 NLA				2.00,000								推造				1,20,000	1,10,000	90,000	96,600	95,000	1.00,000	50,000	
40	2	-	Kawaimari Gaon				2,00,000								CTED				1,29,000	1,10,000	90,000	,90,000	95,000	1,00,000	30,000	
41			Ghilaguri				2,00,000								KESTIL	Sec.			1,20,000	1,10,000	90,000	90,000	95,600	1,000,000	30,000	
42			Satyanarayan TE 294(25AP)				2,00,000								LAND C				1,20,000	1,10,000	90,000	90,000	93,000	1,00,000	50,000	
43			No 3 Balijan				1,00,000		1000				100		SEA				1,20,000	1,70,000	90,000	90,000	93,000	1,00,000	50.000	
44			No 1 Borkhermin				2,00,000		-						SE IIAS				1,20,000	1,18,000	90,000	90,000	91,000	1,00,000	50,060	
45			Namings TE				2,00,000			7					TEA	1			1,20,000	1,10,000	90,000	90,000	95,000	000,000	50,000	
86			Nigam				2,00,000	100		- 15			The same		90 2				1,20,000	1,10,000	941,000	90,000	91,000	1,00,000	30,000	_
17			No. 2 Bothsremia				2,00,000								da.				1,20,000	1,10,000	90,000	90,000		1,00,000	50,000	_
411	8		Borkheremia				2,00,000	<u></u>							AL.y				20,000	1,10,000	96,000	90,000		900,00,1	10,100	
410			Parendi Pather				2,00,000								400 TO				1,30,000	1,10,000	90,000	90,000	and the latest to the latest t	(90,00)	30,000	_
700			Achaham T.E. 347 NL				2,00,000								E	900		3519	,26,000	1,10,000	90,000	90,000	95,000	1,00,000	10,1800	





Cante	Moura	Village	2.5 m	W3 1000 1		and the same of th					- Trade	Sales	West milk the	Constitution of	1	Basti Land				Office La	the Beechool		STATE OF STREET		
			from N.H.	Near Rly. Station	Near Organisa tion	2.5 m from PWD	Radius 3 Km. of	Within the village	Near Market	1st Class	2nd Class	3rd Class	Trade Site	Tea Garden Land	3et Class	2cid Class	- Common of	Bhal Bari	Bari	Salitoh	tahindi	Foring	B Foring	Judidoha	Herma
	1	1	5	6	.7		Town 9	10	11	12	77	14	15	16	19	18.0	19	20	21	22	25	24	-24	36	-
		SatyanarayanTE 4				2,00,000		4						8				1,20,000	1,10,000	90,000		95,990		10,000	-
		Ohinat Gaeo				2,00,000									100			1,20,000	1,10,000	90,000	90,000	95,400	000,000	50,000	
		Chamuguri Gaon				2,00,000												1,20,000	1,10,000	90,000	90,000	93,000	1,00,000	50,000	
		Rejgarti Rangali Pathar				2,00,000		(9)						0.0				1,20,000	1,10,000	90,000	90,000	95,000	1,00,000	50.000	
		Hilgarnt Goon			- B	2,00,000				At .			The same of	38				1,20,000	1,10,900	90,000	90,000	95,000	1,00,000	50,000	
		Juriapukhuri Gaon				2,00,000								CON				1,20,000	1,10,000	90,000	90,000	95,000	1,00,000	50,000	
		Betanibam Habi				2,00,000							The last	1,000				1,30,000	1,19,000	90,000	90,000	95,000	1,00,000	50,000	
		Achabom T. E. 334/347. NLR.				2,00,000								告号				1,20,000	1,10,000	90,000	90,000	93,000	1,00,000	50,000	
		Disam TE				1,60,000								SC4				1,20,000	1,10,000	90,000	90,000	95,000	1,00,000	50,000	
		Namrup 16/186 No. F.S.				1,60,000								15 ER				1,20,000	1,10,000	90,000	90,000	95:000	1,00,000	50,000	
		Harishpur TE				1,66,006							1 3	ENG				1,20,000	1.10,000	90,000	90,000	15,000	1,00,000	36,000	
	Aount	Umatra T.E. 42 No				1,60,000								AS III				1,20,000	1,10,000	90,000	90,000	95,000	1,00,000	50,000	
	No.	Bulgars Majho				1,60,000						1 1		TXED				1,20,000	1,10,000	90,000	90,000	95,000	1,00,000	30,000	
	5	Disam Kinar Gaon				1,60,000								世后				1,20,000	1,10,000	90,000	90,000	95,000	1,00,000	50,000	
		Da-Ghuguleni Gano				1,60,000								5 8				1,20,000	1,10,000	90,000	90,000	95,000	1,00,000	50,000	
		Nirmslia Geom				2,00,000								STE SE				1,20,000	1,10,000	90,000	90,000	95,000	[.00,000]	50,000	_
н		Cinugulant Geon				- Contractor						-		88				1,20,000	1,10,000	30,000	90,000	-			
		Rangoli Pathar				- Marie Control							-	SEE LA				-							_
		CANADA CONTRACTOR OF THE PARTY				all and a linear	Contract of the Contract of th					-		LASS	_		_	1000	-			_			-
ш						Back to come	and contract					-	1,67,000	EX C				A CONTRACTOR OF THE PARTY OF TH	-		-	-	Division	-	-
ш		A STATE OF THE PARTY OF THE PAR	0			100000000000000000000000000000000000000	Colors and							PUN			-	-		-		-		_	_
						-						-		am				_	_	30,000		-	-	30,000	
н						6,03,730	6,03,730							E VA					distribution of the last			-		50,000	_
н		The state of the s					20.00.000						-	SONA			_	-		90,000	95,000	_	1,10,000	30,000	
		Hanzen pather Court				-5,47,500	6,03,750							E I					1,10,000	90,000	95,000	1,00,000	1,10,000	50,000	
		Mypu Mount	Chamuguri Gaon Rajgarh Rangali Fathar Hilgarnt Gaon Jurinyakhuri Gaon Betariban Habi Achabam T. E. 334/347 NLR. Dosan TE Namrup 16/186 No. F.S. Hartstpur TE Umatra T.E. 42 No. Halijan Majhi Disan Kinar Gaon Da-Ghuguloni Gaon Nirmalia Gaon Cinaguloni Gaon	Chamagair Gaon Raigarh Rangali Pathae Hilgarnt Gaon Juriapukhuri Gaon Betanihan Habi Achaham F. E. 234/347 NLR Disam TE Namrup 16/186 No. F.S Harishpur TE Umatra T. E. 42 No. Halijam Majhi Disam Kinar Gaon Da-Chuguloni Gaon Nirmalia Gaon Gragolini Gaon Rangoli Pathae Gethipathae Nagaon Dhadumia Lengenjan TE Disara TE Jagant Goon Dughala Sonowal	Chemogars Geon Reigerth Rangels Pather Hilgerth Geon Breambarn Habi Aufrahmer Geon Breambarn T E 334/347 N.R. Dosen TE Nameup 16/186 No. F S Harristpur TE Umatrs T E 42 No Hallum Majhs Disam Kinar Geon Da-Ghuguloni Geon Nirmatis Geon Ginaguloni Geon Rengols Pather Gettiopather Negson Dhadumia Lengerijan TE Disam TE Jagan Geon Dighata Sonowad	Chemuguri Geon Rejgerh Rangali Pather Hilgernt Geon Jurispublieri Geon Betaniben Habi Ashabari F. E. 334/347 NLR Desati TE Namrup 16/186 No. F.S. Harishpur TE Umatri T. E. 42 No Halijan Majhi Disan Kinar Geon Da-Chugutoni Geon Nirmslie Geon Ginaguloni Geon Rengoli Pather Gethupather Negson Dharhumia Lengerijan TE Disan TE Jagan Geon Dighala Sonewal	Chamugum Gaon 2,00,000 2,00,000 Rajgarfi Rangah Pathae 2,00,000 1	Chamugair Gaon	Chamugum Gaon	Chamugurs Gaon	Chemiquer Gaon 2,00,000 Raigarth Raingail Pathae 2,00,000 2,00,000 3,000 3	Chamugair Gaon	Chemiuguri Gaon	Chamugan Gaon	Chamagain Gaon	Chemogory Gaon	Chartoquar Gaon	Champar Geon	Champair Goon	Champager Claim 2,00,000 1,20,000 1,	Chamagan Class	Chiese Gion 2,00,000 2,00,0	Character Gaon	Change Case Changes Cases	





	N.	2	Name of the last			t.	and for Siles				rel Lamit Val	Frade		1	Tea		Basti Larad				Chius La	ont (on lade	ne Agricul	tural Larvij		
440	5	Mark	Village	2.5 m from N.H.	Near Hy. Station	Near Organisa tion	from PWD	Radius 3 Km. of Town	Within the village	Noar Market	fat Class	2rd Class	tol Clare	Track Site	Carden	Las Class	2nd Class	3rd Class	Mul Seri	Barr	Saturds	Latutoli	foring	b Foring	Judobe	Fleren
77	2	.5_	4	5	- 6	7	-	4	10	- ii	32	13	16	- 10	10	12	111 .	1.9	20	71	22	23	24	25	296	- 2
79			No. 2 Balijan Guon Lung Jong Guon				6,93,000	2000							15	-			1,20,000	1,10,000	90,000	93,000	1,00,000	1,10,000	50,000	-
79			Cherepape Gam				5,17,500	4,31,250							10	-			1,20,000	1,10,000	90,000	91,000	1,10,000	-	10,000	-
80			Toping Babiliari				3,17,500	4,31,250							9	-			1,20,000	1,10,000	90,000	V5.000	1.00.000	1,10,000	30,000	-
HI.		1	Dihing Kinar Bubdhari				2,17,200	4,31,250							200	-	2.71		1,20,000	1,10,000	90,000	93,000	1,00,000	1,10,000	9(1,000)	
112			Harmarh Block				3,75,000	3,75,000		-	-			-	0.11				1,20,000	1.10,000	90,000	91,000	1,00,000	1,10,000	50,000	
H)			Haturkana TE 22(11)				3,75,000	3,73,000							EA CAS				1,20,000	1,19,000	90,000	93.000	1,00,000	1,10,000	10.000	
Ba			Praharkatia YE 20 No				THE COURTS	311 (400)			1,62,07,500				1 10 OF THE	7.76.000	6,90,000	6.03,750	5,50,000	4.00.000	3.00,000	1,10,000	3,00,000	1,50,000	2,00,000	-
NS.		1000	Parlambation Town 1st Par		30,00,000		10,00,000			30,00,000	25,00,000	25.00.000	20.00,000		ERSEDN ULT 1/200	18,00,000	15,00,000	18,50,000	8,50,000	K.00,000	1.00.000	1.10,000	1.00.000	1.50.000	2.00,000	-
Mei		1	Pfaturbatta Town 2nd		30.00.000		-			The state of the s			20100000		NEW THE	220000000000000000000000000000000000000	000000000000000000000000000000000000000	2000000000	0.000						2,00,000	-
	4	2	Part. Naharkatia Town 3rd	-			10,00,000	-		30,00,000	25,00,000	23,00,000	30,00,000		THE DO	18,00,000	15,00,000	10,30,000	H,509,000	11,00,000	3,00,000	3,50,000	3,00,000	3,38,000		-
H7	3	T	Part Naharkatas Lower 4th		30,00,000	1	30,00,000			30,00,000	25,00,000	35,00,000	20,00,000		22	18,00,000	15,00,000	10,50,000	8,00,000	\$,00,000	3,00,000	3,50,000	1,00,000	3,50,000	3,00,000	-
110	1		Part		30,00,000		10,00,000			30,00,000	25,00,000	25,00,000	20,00,000		BY GONT	111,011,000	13,00,000	10,90,000	8,30,000	4,100,000	3,00,000	1,50,000	3,00,000	3,30,000	1,00,000	
119	100		Part		30,00,000		36,00,000			30,00,000	35,00,000	25,00,000	20.00,000		BER	18,00,000	15,00,000	10,50,000	8,30,000	8,00,000	3,00,000),50,000	3,00,000	5,50,000	2,00.000	
90	1		Matterial Town Lat Part				30,00,000			25,50,000	20,00,000	16,00,000	15,00,000		5月	18,00,000	13,00,000	10,50,000	7,00,000	5,50,000	6,00,000	3,50,000	4,00,000	4,10,000	1,00,000	
91	3		Nameup Youn 2nd Part				30,00,000			25,50,000	20,00,000	16,00,000	15,00,000		COULD	19,00,000	15,00,000	18,30,000	7,00,000	6,50,000	6,00,000	5,50,000	4,00,000	4,10,000	5,00,000	
92			Hangage Town 3rd Part				30,00,000			25,50,000	30,00,000	16,00,000	15,00,000		88	18.00.000	13,00,000	18.50.000	7,00,000	6,50,000	6,00,000	1,50,000	4,00,000	4,3(1,000	3,00,000	
93			Namenap Town 4th Part				30,00,000			25,50,000	20,00,000	16,00,000	15,00,000		SES	18,00,000	Contract Contract	18,36,000	7,00,000	8,50,000	6.00,000	1,50,000	4,00,000	4,50,000	3,00,000	_
144			Hanney Town Joh Part				30.00.000			25,50,000	20,00,000	16.00.000	15,00,000		CLASS	100000000000000000000000000000000000000	PERSONAL PROPERTY.	MATERIAL MATERIAL PROPERTY AND ADDRESS OF THE PARTY AND ADDRESS OF THE	10000000		6.00.000	3,30,000	4.00.000		3,00,000	-
		-					100000			23,30,000	20,00,000	100000000	1 - 3 - 4 - 5		TEA	18,00.000	13,00,000	10,160,000	7,00,000	6,30,000			1.00,000	1,10,000	30,000	-
10 W.			No I Barban				2,00,000						-	-	88	-			1,20,000	1,15,000	90,000	95,000	1,00,000	1,10,000	50,000	-
43		1	Khatres				2.00,000								VALLEE				1,20,000	1,13,000	90,000	91,000	1,00,000	1,10,000	50,000	
146		1	Balanara Causa				2,00,000								3	-			1,20,000	1,13,000	90,000	99,000	1,00,000	1,10,000	50,000	
99		A	Samuel Patter				1,00,000					-			02				1,20,000	1,15,000	90,000	93,000	1.00.000	1,10,000	50,000	
Line			Sasami Gain				2,00,000	2 1 2							N.			1	1,20,000	1,15,000	90,000	95,000	HOUSE STREET	1.10.000	50,000	
			July Commi		1)			7								1								Comp	nissic	ne





						Li	and for See	S LIMITED TO THE	WALLOW DIE ELSE	Dunerte	THE LAND VIO	Trade		6 Dibrugas	Limberto		Bauti Land				Other La	nd (include	ng Agricul	wist Land)		
12	Orch Och	Measu	Village	2.5 m from N.H.	Near Rily Station	Nicar Organisa tion	2.5 m from PWD	Withing Radius 3 Km. of	Within the	Near Market	1st Class	2yel Chee	And Claur	Tracke Since	Tre Garden Land	Lat Class	2nd Class	3rd Class	Mul Bari	Bari	Salitoli	Laboroti	Forting	9.Foring	Joidoba	flemask
1	2	3		3		7		Tmen	10	11	12	19	14.	15	16	37	16	19	20	73	22	23	-24	25	75	77
ICL			Khatuwa Pathar				2,00,000								OTHER				1,20,000	1,15,000	90,000	95,000	1,00,000	1,10,000	30,000	
102			Hudopara				2,00,000								ANKO	1			1,20,000	1,15,000	90,000	95,000	1,00,000	1,10,000	10,000	-
103		100	Terens Partier				2,00,000			-					200				1,20,000	1,15,000	90,000	95,000	1,00,000	1,10,000	50,000	-
104			Tairer Gum	-40			2,00,000		17					3,00,000	A ZAKDES LAND FORD D ZAGZDON	-			1,20,000	1,15,000	90,000	93,000	1,00,000	1,10,000	50,000	1
105			Challeng Geon				2,00,000								338				1,20,000	1,15,000	90,000	95,000	1,00,000	1,10,000	50,000	-
106			Naturon			1	2,00,000							2.00,000	EDD!				1,20,000	1,15,000	90,000	99,006	1,00,000	1,10,000	30,000	_
107			Chenglijan				2,00,000								200				1,30,000	1,13,100	90,000	95,000	1,00,000	1,10,000	50,000	
108			Konnarijan				2,00,000							7,00,000	OF TEAC				1,20,000	1,15,000	90,000	95,000	1,00,000	1,18,866	58,800	
1199			Glorania Bharishuk				2,00,000								500	0.			1,20,000	1,15,000	90,000	95,000	1,00,000	1,10,000	50,000	
110			Chaleng Chuck				2,00,000								DIVERSION O. RRT 6/200				1,20,000	1,13,000	90,000	93,000	1,00,000	1,110,000	30,000	
m	1 8		Drawing Kimer thougali				2,00,000						19	2,00,000	003				1,20,000	1,15,000	90,000	95,000	1,00,000	1,10,000	30,000	
112	ğ	1	No 1 Habi Chenglijan				3,00,000								AS THE VIDEN				1,210,0000	1,15,000	90,000	93,000	1,00,000	1,111,000	10,000	
113	1	18	No 3 Chenglijan				2,00,000								HXED A				1,20,000	1,11,000	90,000	95,000	1,080,000	1,10,000	30,000	
114	1 8	1 8	No 1 Churama				2,00,000							2,00,000	BE FIX BY GO				1,711.000	1,15,000	90,000	95,000	1,90,000	1,10,000	50,000	
115	1 2	30	No i Samuktula	1			2,00,000							2,00,000	10 H	_			1,20,000	1,13,000	90,000	111.0001	1,00,000	1,(0,000	30,000	
116	Ä		No 2 Borbam Garet	196			3,00,000				-				TO NO				1,20,000	1,15,000	90,000	99,000	1,00,000	1,111,000	36,000	
117			Muram Geon				2,00,000				-				RESTRUCTED				1,20,000	1,15,000	90,000	95,000	1,00,000	1,10,000	50,000	
118	1	Н	Brorn Gues				2,00,000								SEEN	-			1,20,000	1,15,000	90,000	95,000	1,00,000	1,10,000	3(1,000)	_
119	1	ш	Halus Gorn				2,00,000							1	SSC				1,20,000	1,11,000	91,000	¥5,000	ALC: NO	CH1000	10,000	_
120		и	Merturultus Goon				2,00,000					-			TEN CLASS I RPOSE HAS				1,20,000	1,15,000	90,000	95,000	1,00,000	1.10,000	50,000	-
121			Nomati Block				2.00,000			_					PER TE	-			1,20,000	1,15,000	90,000	95,000	1,00,000	1,18,000	30,000	_
122			No 2 Churania				2,00,000								0 31				1,20,000	1,15,000	90,000	95,000	1,00,000	1,10,000	50,000	
123	1	10	Ne i Panibura Guon				2,00,000						-		valle				1,20,000	1,15,000		93,000	1,00,000	1,10,000	50,000	
124			Kukurupuhir Curri	1			2,00,000	1		-	-		-		보	-			1.20,000	1,15,000	90,000	95,000	1.00,000	1,10,000	50,000	
1,85	1	4	Jamuguri Korosari Pethar				2,00,000				-				100	-			1,20,000	1,11,000	90,000	95,000	1,00,000	1,10,000	30,000	
1.26			Mir 2 Samultula Gaem				2,00,000						-	1	- 12				1,20,000	1,11,000	1000,000	TO THE STATE OF	Teleforesi	And Control	-	





m 5	1	-				, L	and for litte		0		vel Land Val		Subject to the same of the sam	er runengar			Bentt Land				Other La	nd (include	ц Адтон	oral (and)		-
de la la la la la la la la la la la la la	Orb	Moun	Village	2.5 m from N14,	Near Rly. Station	Near Organisa tion	2.5 m from PWD	Withing Radius 3 Ken. of Town	Within the others	Near Market	1st Class	Study has	Sed Class	Trade litte	Garden Land	1 st Chase	2red Class	3rd Class	Shal Say	Nari	Salitedi	Labitoli	forme	N Forma	Inichobse	Remark
1 27	2	3	A		- 6	2		9	10	- 11	12	15	- 14	15)6	W.	10.0	29	20.	71	- 72	25	24		26	27
28			Next Maturary Block				2,06,000								2				1,20,000	1,15,000	90,000	95,000	1,00,000	1,10,000	50,000	
129			No. 1 Panders Patter				2,00,000								NA G				1,20,000	1,13,000	90,000	99,000	1,00,000	1,10,000	50,000	
130			No 2 Obugulani				2,00,000	9-1-							10				1,20,6(0)	1,15,000	90,000	95,000	1,00,000	1,10,000	50,000	
131			No I Naharani Block	-			1,50,500		-			-			9				1,311,600	1,15,000	90,000	93,000	1,00,000	1,10,000	50,000	
Mary or Con-			No 2 Dighalia Geon				1,50,000								28				1,20,000	1,13,000	90,000	95,000	1,00,000	1,110,000	20,000	
132			No 2 Passiture Pather				1,38,800								DAME OF THE PARTY				1,25,000	1,15,000	90,000	11,000	1,00,000	7,10,000	10,000	
133			No 2 Pandages Guon				1,50,000								EAG.				1,211,000	1;13:000	100,000	91,000	1,00,000	1,10,000	30,000	
134		-	Not Na Khana Sopewal				1,50,000								OF TE				1,20,000	1(15)000	90,000	95,300	1,00,000	1,10,000	36,000	
135			No 2 No Abatia Somewall				1,50,000								000				1,707,0000	1,15,000	90,000	17,000	1,00,000	1,10,900	30.000	
156		7	Digboh Blink Gum				1,50,000	-							VENEZOS 1017.6200				1,20,600	1,15,000	90,000	95,000	1,00,000	1,10,000	30,000	
137	4	M	Hapman Geon				1,59,000								R.S				1,20,000	1,15,000	90,000	95,000	1,00,000	1,10,000	50,000	
1 MS	2	11	Mathawani Gaco		100		1,50,000								VEDENO				1,38,000	1,15,000	765,0889	5/5,000	1,70,690	1,10,000	58,000	
139	100	1	Dighalibill Garn				1,30,000								B L				1,20,600	1,15,000	90,000	\$5,500	1,00.000	1,10,000	30,000	
140	Da N	III E	No. I Takywhil Gaim				1,30,000								TOOM				1,20,000	1,13,000	90,000	19,000	1,00,000	1,10,000	30,000	
141		2	Uramper Guer			-	1,50,000								THE P				1,2(1,0(1)	1,13,000	90,000	45,000	1,00,000	1,10,000	50.000	
142	2.	1	Chakalia Garm				1,50,000								N E				1,20,600	1,15,000	90,000	95,000	1,00,000	1,100000	30,000	
143		14	No 2 Barmandul Gaon				1,50,000								CONTONOTION				1,20,000	1,12,000	90,000	95,000	1,00,000	1,10,000	50,000	
144		-	Plo 1 Disang Kasar Gaco				1,50,000								NEW NEW NEW NEW NEW NEW NEW NEW NEW NEW				1,20,000	1,15,000	90,000	95,000	1,00,000	1,10,000	10,000	
145		4	Chagaina Bhabani				1,50,000	4							ASS II				1,20,000	1,15,000	90,000	95,000	1,00,000	1,10,000	30,000	_
146		1	No I Barmanibil Geom				1,50,000								E E				1,20,000	1,13,000	90,000	95,000	1,00,000	1,10,000	90,000	_
147		-	New 2 Disney, Konne				1,50,000								CFTEACT.				1,26,000	1,15,000	90,000	95.000	1,00,000	-	90,000	
146		4	Silkandom Care				1,30,000							4.2	20元				1,28,000	1,13,000	90,000	95,000	1,00,000	-	50,000	_
149		4	Mathawani Grazing				1,10,000								¥				1,29,000	3,13,000	90,000	95.000	1,00,000	1,10,000	50,000	
150		1	No 2 Coellisted				1,30,000								ý.				1,20,000	1,13,000	90,000	95,000	1,00,100	1.16,000	30,000	-
1711		2	Didning Kanar Nepuli	-			1.50,000						100		ā				1,20,000	1:13,000	90,000	95,000	1,00,000	1,10,000	10,000	-
162			No. 1 Dighalia				1,50,000								H				1,20,000	1,13,000	90,000	93,000	1,00,000	1,145,000	30,000	_





191			_	_		aduation of and for Sites		cation cither	District Le	ort Larset Val		Sales receipts	at Dibrugari	District (/:	Il raies are	in Rupees p	er nights)	V.818-101/10	Hy Jatty	Other Lan	sd (irchidir	M. Agriculto	ural Land)		
Store of the	Shua	Village	2.5 m from 5i.11	Near Rly Station	Pinar Organisa tion	2.5 m from PWD	Withing Eadius 3 Em. of Town	Within the village	Neur Market	1st Class	2nd Chas	Sed t have	Trade Sile	Tea Garden Land	1at Class	2nd Class	3rd Class	Mhal Beri	Reri	Salituli	Labaoli	Foring	H Foring	Johnston	Semark
12	12		1 5	6.	7	8	9	10	- 11	12	132	14	15	.16	17	18. *	14		21	90,000	95,000	1,00,000	1,10,000	50,000	17_
0		Pico I Observite Ninbar				1,50,000								STHE STHE				1,20,000	1,15,000	90,000	91,000	1,00,000	1,10,000	541,000	
4		Pin 2 Olmanda Mahar				1,50,000								ANY O	-	-	-	1,20,000	1,15,000	90,000	95,000	1,00,000	1,10,000	30,066	-
46-		Adarted Obsessed				1,50,000								FORA	-	-	-	1,20,000	1,15,000	40,000	95,000	1,00,000	1,10,000	50,000	-
5 4		No I Dilameri	1		1	1,50,000								9	_	-	-	1,20,000	1,15,000	90,000	95,000	1,00,000	1,10,000		-
1/2	8	No 2 Delamors	300			1,50,000								GANDEN LAND F D. 21-02/2006	-		-	1,20,000		90,000	95,000	1,00,000	1,10,000	-	-
SW		Print 5 Mirelant Circum		Die.		1,56,000								1 2 2	-	-	-	1,30,000	1,15,000	90,000	95,000	1.00.000	-	10000	0
59		No. 2 Hokam				1,50,000								TEAG		-	-	1,20,000	1,15,000	90,000		1,00,000			0
1463		Par I Decullins				1,50,000								00 TE	-	-	-	1,20,000	1,13,000	90,000	95,000	1,00,000			0
163		No 2 Desember				1,50,000								00 dd	-	-	-	1,20,000	10.270.200		A3318330	- Landson			ACC.
162		Pin I Trougent				1,50,000								VERSION RRT 6/200	-	+	-	1,30,000	-	90,000	-	-		-	XO.
163	32	Pán D Tangent				1,50,00	9							6.0	-	-	-	1,20,000	-	_		-	-	-	×I
164	8	Amguer Nepali				1,50,00	0							AS THE VIDE S	-	+	+	1,20,00		2000	-	Total control			10
165	all I	Ormognet Block				1,50,00	0						-	TWEE	-	+	-	1,20,00	- Contraction			1,00,00	0 1,10,00	30,08	50
166	2	Pin 2 Takowisi				1,50,00	0				-		-	E S	-	+	+	1,20.00	-	-	95,00	1,00,00	1,10,08	x) 50.00	×0
167	1	Gotong Gwin				1,50,00	a	9			-	-	-	- 2	-	-	-	1,20,00		-	0 95,00	1,00,00	0 1,10.0	30,08	(A)
168	2	Medial German			7	1,50.90	a				-		-	COULDS	-	-	-	1,20,00				0 1,00.00	1,10,0	50,00	10
169		Godfubill Georg				1,50,00	0							- EB	-	-	+	1,20,00	-	-	0 95,00	0,00,0	1,10,0	30,00	(4)
170		Tipum				2,00,00	0			-	-		-	HEEN -	-	-	+	1,20,00		-	0 95,00	1,00,00	0 1,10,00	50,00	50
171		Tipum Faksal				2,00,00	10				-	-		ASS 1	-		+	1,20,00			0 95,00	() (,00,00	1,10,00	50,00	00
172		Tipum Fahial Nepal		100		2,00,00	10					-	-	그 년 10	-		+	1,20,00	-	-	95,00	1,00,00	1,10,0	30,00	X 0
173		Usha garm				2,00,00	10	211				-		A PER	-		+	1,20.00	-	0.000	0 95,00	1.00.00	1,10,0	10,00	XI
176		Ustugue				2,00,00	30)					-	-	- #	-	-		1,20.00	-	90,00	0 95,00	0 1,00,00	x0 1,10,0	90,00	W)
175		Consultant				2,00,00	×				-	-	-	N.		-	+	1,20,00	-	90,00	95,00	1,00,00	1,10,9	50.00	50
176		Opuri Bangali				2,00.00	90				-	-		30	-	-	+	1,20,08		90,00	99,00	0 1,00,00	0,100	90,00	H)
177		Similaham				2,00,0	00			1	-			HE 23	-			1,30,0	-	90,00	95,00	0 1,00,00	1,10,0	00 10,00	00
178	-	Changalyan				2,00,0	00							F		_	-	_	1	-					





2	T						and for Site	s			vel.Land Val		Sales		Tag		Basti Land				OtherLa	nd (includi	og Agricul	turel Land)		
Name of	Circle	Mouza	Village	2.5 m from N.H.	Near Rly. Station	Near Organisa tion	2.5 m from PWD	Withing Radius 3 Km. of Town	Within the village	Near Market	1st Class	Zeul Class	3rd Class	Trade Site	Garden Land	1st Class	2nd Class				Salitoli	Lahitoli	Foring	B Foring	Tanvers and	Rema
1	2	3	4	5	6	7	8	9	10	11	17	D	14	15	16	17	18 •	19	1,20,000	1,15,000	90,000	95,000	1,00,000	1,10,000	26 50,000	27
179			Tarajan Grant No 5 FIC				2,00,000								w Z				1,20,000	1,15,000	90,000	95,000	1,00,000	10000000000	50,000	
180	1		Platanpur				2,00,000							10000	S THI	-			1,20,000	1,15,000	90,000	95,000	1,00,000	Descons	50,000	
181	1		Dihing Kurar Hangali Block				2,00,000					-	-		E HA:	-			1,20,000	1,15,000	90,000	95,000	1,00,000		50,000	
182			Diling Kitar Tioki	1			2,00,000		17. 17.						E FIX	-			1.20.000	1,15,000	90,000	95,900	1,00,000		50,000	
183			Dihing Kinar Bangali				2,00,000		7		3		-		P P C C C C C C C C C C C C C C C C C C				1,20,000	1,15,000	90,000	95,000	1,00,000	1000	50,000	
184			Ushapur Borbam		1		2,00,000					-	-		S LAND COULD NOT BE FIXED AS THE 2 FOR ANY OTHER PURI-OSE HAS BEEN NO RRT 6/2006/2, DTD 23/02/2006				1,29,000	1,15,000	90,000	95,000	1,90,900		50,000	
185	Circle		Sunapur (Marenow)		5	-	2,00,000		-			-	-		COU TANY	-			1,20,000	1,15,000	90,000	95,000	1,00,000	1,10,000	50,000	
186	enne	ouza	Taoka Konwar Gaon			-	2,00,000					-	-	-	OR A				1,20,000	1,15,000	90,000	95,000	1,00,000	1,10,000	50,000	
187	a Rev	Fakial Mou	Dihing Kimir Naga			-	2,00,000		-		-	-	1000		CLASS I				1,20,000	1,15,000	90,000	95,000	1,00,000	1,10,000	50,000	
188	harkat	F	Troki Block	9			2,00,000	,	-	-	-				A STATE					1 APP I SHOULD		05.000	1,00,000	1,10,000	50,000	-
189	Zez		Cherepajan Bangali				2,00,000	9							GARD Y GO				1,20,000	1,15,000	90,000	95,000				
190			Tsoki				2,00,000								ALUE TEA				1,20,000	1,15,000	90,000	95,000	1,00,000	1,10,000	50,000	
191			Fakial			1 6	2,00,000	0							AAL V JN OF				1,20,000	1,15,000	90,000	95,000	1,00,000	1,10,000	50,000	
			The state of the s		-		2,00,000								THE ZONAL VALUE OF TEA DIVERSION OF TEA GARDEN RESTRICTED BY GOVT.				1,20,000	1,15,000	90,000	95,000	1,00,000	1,10,000	50,000	
192			Tipam Fakial N C		-					-					FE				1,20,000	1,15,000	90,000	95,000	1,00,000	1,10,000	50,000	
193		1	Chongkhuro Pathar	1			2,00,000	9	100			1	- 40		1					, necessary		10.0000				



Annexure 16

List of Titleholders





Sl. No.	Side	Village Name	Daag No.	Land use type	Affected Area (In sqm)	Name of owner	Sub- ordinate TH	Use	Social Category
1	LHS	Moran Nagar	453	2nd Class Residence	84.162	Farid Ahmed, S/O Ahmed Hussain	1	Open Land	OBC
2	LHS	Moran Nagar	452	2nd Class Residence	101.275	Bidyadhar Sonowal, S/O Jugeswar Sonowal	0	Open Land	OBC
3	RHS	Moran Town	202	Foring	17.547	Hare Ram Gupta	6	Open Land	OBC
4	RHS	Moran Town	269	2nd Class Ressidence	69.024	Abdul Rahim Hussain, S/O Lt. Aftab Hussain	4	Open Land	GEN
5	RHS	Moran Town	270	1st Class Ressidence	27.762	Deukinandan Agarwala, S/O Mugilal Agarwala.	0	Open Land	GEN
6	RHS	Moran Town	271	1st Class Bussiness Side	14.762	Sardar Cortonshing, S/O Amar Shing	8	Open Land	GEN
7	RHS	Moran Town	272	1st Class Bussiness Side	63.363	Sardar Ranjon Shing, S/O Sethhon Shing	0	Open Land	GEN
8	RHS	Moran Town	274	1st Class Bussiness Side	77.342	Koilash Sankar Beriya	1	Open Land	SC
9	RHS	Moran Town	275	1st Class Bussiness Side	44.829	Golap Chandra Cha, S/O Roghunath Cha,	0	Open Land	OBC
10	RHS	Moran Town	276	1st Class Bussiness Side	100.718	Golap Chandra Cha, S/O Roghunath Cha,	0	Open Land	OBC
11	RHS	Moran Town	283	Foring	28.904	Indra Dev Shahu, S/O Naren Shahu	2	Open Land	GEN
12	RHS	Moran Town	284	2nd Class Ressidence	80.568	Punya Prava Chetia, S/O Jiban Chahu	3	Open Land	GEN
13	RHS	Moran Town	287	2nd Class Ressidence	43.46	Bimala Bejboruah, W/O Ranindra Bejboruah	4	Open Land	OBC
14	RHS	Moran Town	288	2nd Class Ressidence	84.765	Bolu Konwar, S/O Banshidhar.	0	Open Land	OBC
15	RHS	Moran Town	294	1st Class Bussiness Side	701.413	Sukranjan Mitra, S/O Indrakumar, Mitra.	0	Open Land	GEN
16	RHS	Moran Town	339	2nd Class Ressidence	252.69	Atul Chandra Gohain	9	Open Land	OBC





Sl. No.	Side	Village Name	Daag No.	Land use type	Affected Area (In sqm)	Name of owner	Sub- ordinate TH	Use	Social Category
17	RHS	Moran Town	340	2nd Class Ressidence	125.608	Senimai Gogoi, W/O Khagendranath Gogoi.	0	Open Land	OBC
18	RHS	Moran Town	341	2nd Class Ressidence	210.621	Khagendranath Gogoi, S/O Chandrashekhar Gogoi.	0	Open Land	OBC
19	RHS	Moran Town	354	2nd Class Ressidence	186.961	Jalema Begum, W/O Saikul	14	Open Land	OBC
20	RHS	Moran Town	548	1st class business side	126.674	Ramgopal Agarwal S/0 Lt. Pannalal Agarwal	0	Open Land	GEN
21	RHS	Moran Town	356	Ва-Аа	29.855	Md. Ahmad Hussain S/O Lt. Nijamuddin	0	Open Land	GEN
22	RHS	Moran Town	357	Ва-Аа	171.179	Md. Ahmad Hussain S/O Lt. Nijamuddin	0	Open Land	GEN
23	RHS	Moran Town	358	2nd Class Ressidence	12.159	Md. Ahmad Hussain S/O Lt. Nijamuddin	0	Open Land	GEN
24	RHS	Aamguri gaon	NO.DA G.No.	NA	355.884	Na	NA	Open Land	-
25	RHS	Aamguri gaon	NO.DA G.No.	NA	28.746	Na	NA	Open Land	-
26	LHS	Phatikachowa Nepali	245	Bhal-Bari	1026.167	Debakumar Gogoi, S/Onandeswar Gogoi	10	Open Land	OBC
27	LHS	Phatikachowa Nepali	360	Bhal-Bari	283.519	Pradip Changmai, S/O Sibanath Changmai	0	Open Land	OBC
28	LHS	Phatikachowa Nepali	246	Bhal-Bari	276.707	Debakumar Gogoi, S/Onandeswar Gogoi	10	Open Land	OBC
29	LHS	Phatikachowa Nepali	246	Bhal-Bari	381.794	Debakumar Gogoi, S/Onandeswar Gogoi	10	Open Land	OBC
30	LHS	Phatikachowa Nepali	357	Bhal-Bari	160.498	Hiranya Dutta, S/O Sumeswar Dutta	0	Open Land	GEN
31	RHS	Dumar Dollong gaon	210	Da-Aa	9459.523	Baputi Chutia S/O Gomon Chutia	0	Open Land	OBC
32	LHS	Raidongia	140	Halitali	94.513	Jibon Chutia	0	Open Land + Bw	OBC
33	LHS	Raidongia	66	Bhari	36.79	Sontash Kumar Tapna, S/O Lt. Doyal Tapna	0	Open Land	OBC
34	LHS	Raidongia	71	Foring	502.92	Ajit Tapna, S/O Lt. Nirban Tapna	0	Open Land	OBC



Sl. No.	Side	Village Name	Daag No.	Land use type	Affected Area (In sqm)	Name of owner	Sub- ordinate TH	Use	Social Category
35	LHS	Raidongia	74	Lahi Tali	389.96	Dehiram Chutia, S/O Ruparam Chutia	6	Open Land	OBC
36	LHS	Raidongia	104	Lahi Tali	98.23	Sontash Kumar Tapna, S/O Lt. Doyal Tapna	0	Open Land	OBC
37	LHS	Raidongia	105	Bhal-Bari	219.32	Saraj Cha	4	Open Land	OBC
38	LHS	Raidongia	142	Hali Tali	16.66	Kirti Chutia, S/O Lt. Bhugeswar Chutia.	0	Open Land	OBC
39	LHS	Raidongia sheet grazing	20	NA	2170.547	Na	NA	Open Land	-
40	LHS	4 No. Dumar Dollong	21	B. Foring	183.46	Sarat Saikia, Dilip Saikia S/O Durgeshwar Saikia	0	Open Land	GEN
41	LHS	4 No. Dumar Dollong	24	B. Foring	69.55	Dalibor Chutia, S/O Jodob Chutia	0	Open Land	OBC
42	LHS	4 No. Dumar Dollong	39	Foring	379.91	Susan Ch. Neog S/O Bishnuram Neog	0	Open Land	OBC
43	LHS	4 No. Dumar Dollong	33	Lahi tali	400.07	Putul Saikia, S/O Govlat Saikia	0	Open Land	GEN
44	LHS	1 No. Dumar Dollong	190	Bari	138.865	Rupon Garh, S/O Fatu Garh	0	Open Land	ST
45	LHS	1 No. Dumar Dollong	191	Hali Tali	293.244	Ambeswar Chatia,Benudhar Chetia,S/O Mohon Chatia	0	Open Land	OBC
46	LHS	1 No. Dumar Dollong	219	Hali Tali	126.173	Pradip Bansal , S/O Rameshwar Bansal	0	Open Land	GEN
47	LHS	1 No. Dumar Dollong	195	Hali Tali	42.29	Kala Chutia, S/O Kamala Chutia	0	Open Land	OBC
48	LHS	1 No. Dumar Dollong	196	Hali Tali	92.889	Takeshwar Chutia S/O Kandura Chutia	4	Open Land	OBC
49	LHS	1 No. Dumar Dollong	201	Hali Tali	29.163	Takeshwar Chutia S/O Kandura Chutia	4	Open Land	OBC
50	LHS	1 No. Dumar Dollong	209	Hali Tali	23.863	Sopan Kumar Chutia,S/O Lt. Tukeshwar Chutia	0	Open Land	OBC
51	LHS	1 No. Dumar Dollong	212	Hali Tali	287.597	Dindayal Beria S/O Bhakatram Beria	0	Open Land	OBC
52	LHS	1 No. Dumar Dollong	194	Hali Tali	1210.968	Rupon Garh, S/O Fatu Garh	0	Open Land	ST
53	LHS	1 No. Dumar Dollong	210	Hali Tali	118.307	Takeshwar Chutia S/O Kandura Chutia	2	Open Land	OBC
54	LHS	Teloijan Gaon 2nd khanda		Bari	156.25	Lt.Aghnu Kishan	0	Open Land + Bw	OBC





Sl. No.	Side	Village Name	Daag No.	Land use type	Affected Area (In sqm)	Name of owner	Sub- ordinate TH	Use	Social Category
55	LHS	Teloijan Gaon 2nd khanda	314/20			Putul Kishan		Open Land + Bw	OBC
56	LHS	Teloijan Gaon 2nd khanda	6			Mangla Kichan		Comm	OBC
57	LHS	Teloijan Gaon 2nd khanda				Biru Kishan		Comm	OBC
58	LHS	Teloijan Gaon 2nd khanda	207	Bari	99.369	Bonkhidhar Adhariki	0	Open Land + Bw	OBC
59	LHS	Teloijan Gaon 2nd khanda	223	Bari	82.532	Parashuram Sahu	2	Comm + Bw	OBC
60	LHS	Teloijan Gaon 2nd khanda	226	Bari	43.681	Lt/ Sanil Khanikar	1	Open Land + Bw	OBC
61	LHS	Teloijan Gaon 2nd khanda	307	Bari	12.955	Makhana Chutia	0	Open Land + Bw	OBC
62	LHS	Teloijan Gaon 2nd khanda				Lt.Benu Chutia		Open Land + Bw	OBC
63	LHS	Teloijan Gaon 2nd khanda	224	NA	4166.53	Na	NA	Open Land	-
64	LHS	Teloijan Gaon 2nd khanda	189	Hali Tali	276.97	Dindayal Chutia, S/O Bhokotram Chutia	0	Open Land	OBC
65	LHS	Teloijan Gaon 2nd khanda	304	Hali Tali	69.216	Tarun Chandra Chutia, S/O Jaguram Chutia	0	Open Land	OBC
66	LHS	Teloijan Gaon 2nd khanda	211	Foring	370.339	Kopur Cha. Bhedi, S/O Ramnath	2	Open Land	GEN
67	LHS	Teloijan Gaon 2nd khanda	208	Bari	121.672	Sabeswar Ghatuwar	4	Open Land	GEN
68	LHS	Teloijan Gaon 2nd khanda	221	Bari	50.791	Lakhya Phukan, S/O Prafulla Phukan	0	Open Land	GEN
69	LHS	Teloijan Gaon 2nd khanda	230	Foring	36.935	Bindeswar Garh, S/O Pinow Garh	1	Open Land	ST
70	LHS	Teloijan Gaon 2nd khanda	334	Bari	103.996	Budhir Handique S/O Tirthnath Handique	0	Open Land	GEN
71	LHS	Teloijan Gaon 2nd khanda	237	Bari	47.949	Sheduram Pathuram, S/O Faram Pathuram	0	Open Land	SC
72	LHS	Teloijan Gaon 2nd khanda	238	Hali Tali	37.716	Bindeswar Garh, S/O Punow Garh	1	Open Land	ST
73	LHS	Teloijan Gaon 2nd khanda	338	Hali Tali	128.71	Durlav Buragohain, S/O Lt. Padmeswar Buragohain.	0	Open Land	OBC
74	LHS	Teloijan Gaon 2nd khanda	335	Hali Tali	77.641	Parash Hazarika, S/O Lt. Sanad Hazarika.	0	Open Land	GEN
75	LHS	Teloijan Gaon 2nd khanda	38	Foring	139.584	Raju Phukon, S/O Lt. Jatin Phukon	4	Open Land	GEN
76	LHS	Teloijan Gaon 2nd khanda	241	B.Foring	40.945	Arun Chandra Dey, S/O Lt. Atul Dey.	0	Open Land	OBC





Sl. No.	Side	Village Name	Daag No.	Land use type	Affected Area (In sqm)	Name of owner	Sub- ordinate TH	Use	Social Category
77	LHS	Teloijan T.E 25 No. darkhasta	16	Chah tali	72.94	Teloijan Tea Co. Ltd.	0	Agri Land	-
78	RHS	Kasomari	240	Fong	510.457	Tiloijan Tea Co. Ltd	0	Agri Land	-
79	RHS	Kasomari	36	Cha-Tali	13.058	Tiloijan Tea Co. Ltd	0	Agri Land	-
80	RHS	Kasomari	37	Cha-Tali	773.819	Tiloijan Tea Co. Ltd	0	Agri Land	-
81	RHS	Kasomari	49	Lahi Tali	1123.209	Tiloijan Tea Co. Ltd	0	Agri Land	-
82	LHS	Bamunbari T.E 323NLR Grant	22	Foring	4538.31	Andural Co. Ltd.	0	Agri Land	-
83	RHS	Kekuri Bangali gaon	159	Fong	276.059	Lt Jitu Singh Mura	0	Resi	OBC
84	RHS	Kekuri Bangali gaon				Lt. Jitu Mura		Resi	ST
85	RHS	Kekuri Bangali gaon				Lt. Jitu Mura		Resi	OBC
86	RHS	Kekuri Bangali gaon	502	Bari	221.063	Lt Jitu Singh Mura	0	Resi	OBC
87	RHS	Kekuri Bangali gaon	130	B. Fong	1274.708	Sankar Ghatuwar	0	Resi	OBC
88	RHS	Kekuri Bangali gaon				Lt Durga Teli		Resi + Bw	OBC
89	RHS	Kekuri Bangali gaon	129	Lahitali	505.141	Chutu Chabasi	10	Resi Cum Comm + Toilet	OBC
90	RHS	Kekuri Bangali gaon	422	Bari	422.699	Boruabari Land And Tea Estate	0	Agri Land	-
91	Both Side	Kekuri Bangali gaon	193	Hali Tali	2353.673	Boruabari Land And Tea Estate	0	Agri Land	-
92	Both Side	Kekuri Bangali gaon	195	Hali Tali	2626.253	Boruabari Land And Tea Estate	0	Agri Land	-
93	Both Side	Kekuri Bangali gaon	193	Hali Tali	554.205	Boruabari Land And Tea Estate	0	Agri Land	-
94	Both Side	Kekuri Bangali gaon	192	Fong	130.344	Smt. Jhal Sowashi, W/O Somora Sowashi.	0	Open Land	OBC
95	Both Side	Kekuri Bangali gaon	148	Bari	1802.995	Khirtu Panika	0	Open Land	OBC
96	Both Side	Kekuri Bangali gaon	162	Lahi Tali	13.342	Jittu Sing Tanti, Smt. Jittri Tanti.	1	Open Land	OBC
97	Both Side	Kekuri Bangali gaon	126	Hali Tali	250.94	Kuber Kurmi, S/O Hahadeb Kurmi, 10 Others	10	Open Land	SC





Sl. No.	Side	Village Name	Daag No.	Land use type	Affected Area (In sqm)	Name of owner	Sub- ordinate TH	Use	Social Category
98	Both Side	Kekuri Bangali gaon	122	Lahi Tali	335.03	Hari Prasad Guwalla, S/O Lt. Kunjal Guwalla	0	Open Land	OBC
99	Both Side	Kekuri Bangali gaon	120	Lahi Tali	209.647	Hari Prasad Guwalla, S/O Lt. Kunjal Guwalla	0	Open Land	OBC
100	Both Side	Kekuri Bangali gaon	NO.DA G.No.	NA	355.755	Na	NA	Open Land	-
101	Both Side	Kekuri Bangali gaon	117	B.Fong	324.178	Hari Prasad Guwalla, S/O Lt. Kunjal Guwalla	0	Open Land	OBC
102	Both Side	Kekuri Bangali gaon	NO.DA G.No.	NA	44.107	Na	NA	Open Land	-
103	RHS	Kekuri Sonowal gaon	42	Halitali	1276.52	Lt. Ratneswar Bora	0	Resi + Bw	OBC
104	RHS	Kekuri Sonowal gaon	12	Halitali	28.846	Jugyalata Gogoi	20	Resi + Bw	OBC
105	LHS	Kekuri Sonowal gaon	96	Bari	127.142	Pabitra Saika	9	Comm	ST
106	LHS	Kekuri Sonowal gaon				Prabitra Saika		Open Land + Bw	OBC
107	LHS	Kekuri Sonowal gaon				Pabitra Sakia		Comm	ST
108	LHS	Kekuri Sonowal gaon	95	Bari	683.957	Raju Sonowal	0	Open Land + Bw	ST
109	LHS	Kekuri Sonowal gaon				Jyoti Bora Sonowal		Open Land + Bw	ST
110	LHS	Kekuri Sonowal gaon	98	Bari	78.18	Nayan Jyoti Borah	0	Comm	ST
111	LHS	Kekuri Sonowal gaon				Nayan Jyoti Borah		Comm	OBC
112	RHS	Kekuri Sonowal gaon	112	Bari	76.172	Gokul Hazarika	0	Open Land + Bw	ST
113	RHS	Kekuri Sonowal gaon				Gwap Hazarika		Comm + Bw	ST
114	LHS	Kekuri Sonowal gaon	203	Foring	205.01	Tikheshwar Bora	3	Open Land + Bw	ST
115	LHS	Kekuri Sonowal gaon				Lt.Someshawr Bora		Open Land + Bw	ST
116	LHS	Kekuri Sonowal gaon				Lt.Humshor Bora		Open Land + Bw	ST
117	LHS	Kekuri Sonowal gaon	202	Foring	292.295	Mahanta Borah	0	Open Land + Bw	ST
118	RHS	Kekuri Sonowal gaon	4	Hali Toli	470.795	Sandeshwar Gogoi	2	Open Land	OBC
119	RHS	Kekuri Sonowal gaon	5	Hali Toli	1191.596	Konak Gogoi	2	Open Land	OBC
120	RHS	Kekuri Sonowal gaon	6	Hali Toli	2079.194	Mohabir	7	Open Land	OBC
121	RHS	Kekuri Sonowal gaon	10	Sali tali	1225.063	Budharam Kumar	8	Open Land	GEN





Sl. No.	Side	Village Name	Daag No.	Land use type	Affected Area (In sqm)	Name of owner	Sub- ordinate TH	Use	Social Category
122	RHS	Kekuri Sonowal gaon	269	Hali Toli	601.773	Purnakanta Bora	0	Open Land	OBC
123	RHS	Kekuri Sonowal gaon	43	Hali Toli	995.809	Khogeshwer Bora	0	Open Land	OBC
124	RHS	Kekuri Sonowal gaon	46	Hali Tali	37.879	Ratul Borah, S/O Soshidhar Borah	0	Open Land	OBC
125	RHS	Kekuri Sonowal gaon	244	Foring	184.016	Rupeshwer Sonuwal	2	Open Land	GEN
126	RHS	Kekuri Sonowal gaon	164	Fong	28.999	Dharani Chandra Borah, S/O Lt. Ghabashar Borah.	0	Open Land	OBC
127	LHS	Kekuri Sonowal gaon	211	B.Fong	535.245	Durgeswar Sonowal	3	Open Land	GEN
128	LHS	Kekuri Sonowal gaon	215	Bari	17.184	Bhugeswar Sonowal	3	Open Land	GEN
129	RHS	2 No. Kekuri	59	Bora	83.635	Dhakunbajoyti Sonowal	1	Open Land + Bw	ST
130	LHS	2 No. Dighalia	670	B. Fong	473.889	Bhupen Sonowal	2	Open Land + Bw	ST
131	LHS	2 No. Dighalia	676	Bari	518.254	Sankar Sen	2	Open Land + Bw	GEN
132	LHS	2 No. Dighalia	677	Bari	464.525	Rajesh Borah	3	Comm	ST
133	LHS	2 No. Dighalia				Rajesh Borah		Comm	ST
134	LHS	2 No. Dighalia	724	Bari	271.444	Pratap Tanti	0	Comm	OBC
135	LHS	2 No. Dighalia	653	B. Foring	11.611	Abhiram Chiten	0	Open Land	OBC
136	LHS	2 No. Dighalia	656	Bari	557.499	Niranjan Day	1	Open Land	OBC
137	LHS	2 No. Dighalia	657	Bari	57.245	Niranjan Day	0	Open Land	OBC
138	LHS	2 No. Dighalia	658	Bari	276.755	Binud Ch Borah	0	Open Land	OBC
139	LHS	2 No. Dighalia	663	Commercial	320.998	M.S. Rangoli T. E.	2	Agri Land	-
140	LHS	2 No. Dighalia	825	Lahi	560.747	Wahidur Raheman	1	Open Land	GEN
141	LHS	2 No. Dighalia	665	Lahi	173.237	Wahidur Raheman	0	Open Land	GEN
142	LHS	2 No. Dighalia	666	Commercial	238.209	M.S. Rangoli T. E.	2	Agri Land	-
143	LHS	2 No. Dighalia	669	Commercial	532.866	M.S. Rangoli T. E.	2	Agri Land	-
144	LHS	2 No. Dighalia	674	Lahi	1063.036	Raghu Panika	1	Open Land	OBC
145	LHS	2 No. Dighalia	675	Bari	1309.023	Raghu Panika	2	Open Land	OBC
146	LHS	2 No. Dighalia	678	Bari	722.616	Jakub Biblar	0	Open Land	OBC
147	LHS	2 No. Dighalia	722	B. Foring	179.086	Madan Hajarika	0	Open Land	GEN





Sl. No.	Side	Village Name	Daag No.	Land use type	Affected Area (In sqm)	Name of owner	Sub- ordinate TH	Use	Social Category
148	LHS	2 No. Dighalia	723	Bari	212.911	Madan Hajarika	0	Open Land	GEN
149	LHS	2 No. Dighalia	725	Bari	141.643	Bajni Tanti	2	Open Land	OBC
150	LHS	2 No. Dighalia	726	Bari	143.164	Monglu Kurmi	0	Open Land	ST
151	LHS	Deroi Alikinar	39	Bari	103.566	Rameswar Borah	0	Open Land + Bw	ST
152	LHS	Deroi Alikinar				Harandra Bora		Open Land + Bw	GEN
153	LHS	Deroi Alikinar	42	Halitali	72.92	Tiraj Sonowal	0	Comm	ST
154	LHS	Deroi Alikinar	55	Bari	177.301	Taranath Bhatachajya, S/O Raghunath Bhatachajya.	0	Open Land	GEN
155	RHS	Ouphulia	13	Halitali	1540.98	Arjun Kumar	0	Comm	OBC
156	RHS	Ouphulia				Anima Kumar		Comm	OBC
157	RHS	Ouphulia				Montu Kumar		Comm	OBC
158	RHS	Ouphulia	135	B. Fong	10.004	Anjana Murah	0	Agri	ST
159	RHS	Ouphulia	176	B.Fong	116.639	Lt. Jarua Borah	3	Open Land + Bw	ST
160	RHS	Ouphulia	191	Halitali	90.624	Kshirada Bora	1	Open Land + Bw	ST
161	RHS	Ouphulia				Binod Borah		Comm + Bw	ST
162	RHS	Ouphulia				Baburam Borah		Comm + Bw	ST
163	RHS	Ouphulia				Bapuram Borah		Comm	GEN
164	RHS	Ouphulia				Duba Hazarika]	Comm	ST
165	RHS	Ouphulia	25	Fong	3915.9	Lakhiram Satnami, S/O Lt. Kansa Satnami.	0	Open Land	OBC
166	RHS	Ouphulia	182	Business place	38.915	Anuma Sonowal	0	Open Land	GEN
167	RHS	Ouphulia	NO.DA G.No.	NA	3.625	Na	NA	Open Land	-
168	RHS	Ouphulia	NO.DA G.No.	NA	3.86	Na	NA	Open Land	-
169	LHS	Diksam block	136	Bari	204.847	Renu Jobar	5	Open Land + Bw	OBC
170	LHS	Diksam block	148	Bari	278.594	Bharat Mahato	4	Resi Cum Comm	OBC
171	LHS	Diksam block				Bharat Mahato		Open Land + Bw	OBC





Sl. No.	Side	Village Name	Daag No.	Land use type	Affected Area (In sqm)	Name of owner	Sub- ordinate TH	Use	Social Category
172	LHS	Diksam block				Sanjay Mahato		Open Land + Bw	OBC
173	LHS	Diksam block	151	Bari	394.287	Basgit Sah	3	Comm	OBC
174	LHS	Diksam block				Basgit Sah		Open Land + Bw	OBC
175	LHS	Diksam block	152	Fong	445.322	Jadunath Gogoi	0	Comm	GEN
176	LHS	Diksam block				Jadunath Gogoi		Comm	OBC
177	LHS	Diksam block				Jadunath Gogoi		Open Land + Bw	OBC
178	LHS	Diksam block	153	Bari	143.574	Lila Borgohan	0	Open Land + Bw	OBC
179	LHS	Diksam block	154	Bari	411.768	Ram Prasad Bhagat	0	Open Land + Bw	GEN
180	RHS	Diksam block	-			Shaylendra Prasad Singh		Open Land + Bw	GEN
181	LHS	Diksam block				Ram Prasad Bhagat		Resi + Bw	GEN
182	LHS	Diksam block				Baliram Bhagat		Comm + Store Room	OBC
183	LHS	Diksam block	155	Fong	516.803	Pileswar Hazarika, S/O Lt. Bhelek Hazarika	1	Open Land	GEN
184	LHS	Diksam block	158	Fong	62.041	Sukru Payek, S/O Lt. Bhima Payek.	0	Open Land	ST
185	RHS	Deroi T.E 8 No. Darkhasta	NO.DA G.No.	NA	107.532	Na	NA	Open Land	-
186	RHS	Deroi T.E 8 No. Darkhasta	23	Tea estate	1474.012	Mesaj Evearedy Industries India Ltd	0	Agri Land	-
187	RHS	Deroi T.E 8 No. Darkhasta	25	Tea estate	23.249	Mesaj Evearedy Industries India Ltd	0	Agri Land	-
188	RHS	Deroi T.E 8 No. Darkhasta	48	Tea estate	2707.664	Mesaj Evearedy Industries India Ltd	0	Agri Land	-
189	RHS	Deroi T.E 8 No. Darkhasta	32	Tea estate	34.215	Mesaj Evearedy Industries India Ltd	0	Agri Land	-
190	LHS	Deroi T.E 8 No. Darkhasta	23	Tea estate	4561.43	Mesaj Evearedy Industries India Ltd	0	Agri Land	-
191	LHS	Deroi T.E 8 No. Darkhasta	25	Tea estate	62.952	Mesaj Evearedy Industries India Ltd	0	Agri Land	-





Sl. No.	Side	Village Name	Daag No.	Land use type	Affected Area (In sqm)	Name of owner	Sub- ordinate TH	Use	Social Category
192	LHS	Deroi T.E 8 No. Darkhasta	7	Tea estate	8.798	Mesaj Evearedy Industries India Ltd	0	Agri Land	-
193	LHS	Deroi T.E 8 No. Darkhasta	48	Tea estate	2043.209	Mesaj Evearedy Industries India Ltd	0	Agri Land	-
194	RHS	Deroi T.E 8 No. Darkhasta	44	Tea estate	112.264	Mesaj Evearedy Industries India Ltd	0	Agri Land	-
195	RHS	Deroi T.E 8 No. Darkhasta	55	Tea estate	89.548	Mesaj Evearedy Industries India Ltd	0	Agri Land	-
196	RHS	Deroi T.E 8 No. Darkhasta	71	Tea estate	271.26	Mesaj Evearedy Industries India Ltd	0	Agri Land	-
197	RHS	Deroi T.E 8 No. Darkhasta	47	Tea estate	10379.35 4	Mesaj Evearedy Industries India Ltd	0	Agri Land	-
198	RHS	Deroi T.E 8 No. Darkhasta	97	Tea estate	275.195	Mesaj Evearedy Industries India Ltd	0	Agri Land	-
199	RHS	Deroi T.E 8 No. Darkhasta	109	Tea estate	889.614	Mesaj Evearedy Industries India Ltd	0	Agri Land	-
200	RHS	Deroi T.E 8 No. Darkhasta	104	Foring	130.252	Oil India Ltd	0	Open Land	-
201	RHS	Deroi T.E 8 No. Darkhasta	63	Tea estate	472.56	Mesaj Evearedy Industries India Ltd	0	Agri Land	-
202	LHS	Deroi T.E 8 No. Darkhasta	102	TE	1020.887	Mesaj Evearedy Industries India Ltd	0	Agri Land	-
203	LHS	Deroi T.E 8 No. Darkhasta	108	TE	2197.995	Mesaj Evearedy Industries India Ltd	0	Agri Land	-
204	LHS	Deroi T.E 8 No. Darkhasta	NO.DA G.No.	NA	78.246	Na	NA	Open Land	-
205	RHS	Deroi T.E 5 no. Darkhasta	30	NA	5360.899	Siba Gorh	NA	Comm	ST
206	RHS	Deroi T.E 5 no. Darkhasta	32	NA	295.256	Mrigendra Kumar Bhartia	NA	Resi + Wt + Bw	GEN
207	RHS	Deroi T.E 5 no. Darkhasta	34	NA	1850.91	Sanjib Malik	NA	Comm	SC
208	RHS	Deroi T.E 5 no. Darkhasta				Dulal Kumar Dey		Comm	GEN
209	RHS	Deroi T.E 5 no. Darkhasta				Boddha Phukan		Comm	GEN
210	RHS	Deroi T.E 5 no. Darkhasta				Buddha Phukan		Comm	OBC
211	RHS	Deroi T.E 5 no. Darkhasta	8	NA	1955.449	Na	NA	Open Land	-





Sl. No.	Side	Village Name	Daag No.	Land use type	Affected Area (In sqm)	Name of owner	Sub- ordinate TH	Use	Social Category
212	RHS	Deroi T.E 5 no. Darkhasta	58	NA	2200.036	Na	NA	Open Land	-
213	LHS	Deroi T.E 5 no. Darkhasta	3	Cha-Tali	880.677	M/S Everdy Industry India Ltd.	0	Agri Land	-
214	LHS	Deroi T.E 5 no. Darkhasta	31	Cha-Tali	140.225	M/S Everdy Industry India Ltd.	0	Agri Land	-
215	LHS	Deroi T.E 5 no. Darkhasta	12	Cha-Tali	42.228	M/S Everdy Industry India Ltd.	0	Agri Land	-
216	LHS	Deroi T.E 5 no. Darkhasta	16	Cha-Tali	3923.85	M/S Everdy Industry India Ltd.	0	Agri Land	-
217	LHS	Deroi T.E 5 no. Darkhasta	36	Cha-Tali	53.553	M/S Everdy Industry India Ltd.	0	Agri Land	-
218	LHS	Deroi T.E 5 no. Darkhasta	37	Cha-Tali	1654.701	M/S Everdy Industry India Ltd.	0	Agri Land	-
219	LHS	Deroi T.E 5 no. Darkhasta	38	Cha-Tali	21.211	M/S Everdy Industry India Ltd.	0	Agri Land	-
220	LHS	Deroi T.E 5 no. Darkhasta	39	Cha-Tali	67.025	M/S Everdy Industry India Ltd.	0	Agri Land	-
221	LHS	Deroi T.E 5 no. Darkhasta	41	Cha-Tali	356.072	M/S Everdy Industry India Ltd.	0	Agri Land	-
222	LHS	Deroi T.E 5 no. Darkhasta	59	NA	7364.381	Na	NA	Open Land	-
223	RHS	2nd line NH Stretch - 2 No. Nagabat	No dag no.	NA	2590.197	Ashya Rani Dev	NA	Resi + Bw	GEN
224	RHS	2nd line NH Stretch - 2 No. Nagabat	NO.DA G.No.	NA	1486.66	Na	NA	Open Land	-
225	RHS	2nd line NH stretch - Makhowa 2nd part	NO.DA G.No.	NA	64.796	Na	NA	Open Land	-
226	RHS	2nd line NH stretch - Makhowa 2nd part	NO.DA G.No.	NA	607.34	Na	NA	Open Land	-
227	LHS	2nd line NH stretch - Makhowa 2nd part	No dag no.	NA	203.358	Lakheswar Boruah	NA	Open Land + Bw	GEN
228	LHS	2nd line NH stretch - Makhowa 2nd part	108	Halitali	128.741	Jogot Boruah	0	Open Land + Bw	GEN
229	LHS	2nd line NH stretch - Makhowa 2nd part	116	Bari	488.005	Late. Ghanashyam Saikia	0	Open Land + Bw	GEN
230	LHS	2nd line NH stretch - Makhowa 2nd part				Late. Ghanashyam Saikia		Comm	GEN
231	LHS	2nd line NH stretch - Makhowa 2nd part	117	Halitali	255.234	Devajit Kalita	0	Comm	GEN
232	LHS	2nd line NH stretch - Makhowa 2nd part				Manunamjan Baruah		Open Land + Bw	GEN





Sl. No.	Side	Village Name	Daag No.	Land use type	Affected Area (In sqm)	Name of owner	Sub- ordinate TH	Use	Social Category
233	LHS	2nd line NH stretch -	124	Bari	498.603	Daksha Mura	2	Open Land + Bw	GEN
		Makhowa 2nd part							0.7.0
234	LHS	2nd line NH stretch -				Manuj Muda		Open Land + Bw	OBC
235	LHS	Makhowa 2nd part 2nd line NH stretch -	222	Di	114.901	Name Pakida		C	SC
235	LH3	Makhowa 2nd part	222	Bari	114.901	Nagen Rabidas	6	Comm	SC
236	LHS	2nd line NH stretch - Makhowa 2nd part	235	Bari	131.403	Ratul Saikia	5	Comm	GEN
237	RHS	2nd line NH stretch- Tengapathar	6	Bari	10.286	Ratul Saikia	0	Comm + Bw	OBC
238	RHS	2nd line NH stretch- Tengapathar	10	Bari	175.161	Narayan Majhi	3	Comm	OBC
239	RHS	2nd line NH stretch- Tengapathar	11	Lahitali	328.719	Dipak Majhi	10	Open Land + Bw	ST
240	RHS	2nd line NH stretch- Tengapathar				Dipak Majhi		Open Land	GEN
241	RHS	2nd line NH stretch- Tengapathar	12	Lahi tali	332.009	Sukra Urang	0	Open Land	ST
242	RHS	2nd line NH stretch - Makhowa 2nd part	353	Bari	512.116	Nikhil Phukan	0	Open Land + Bw	GEN
243	RHS	2nd line NH stretch - Makhowa 2nd part	356	Halitali	90.503	Akhil Phukan	1	Comm	OBC
244	RHS	2nd line NH stretch - Makhowa 2nd part	444	Bari	14.451	Akhrl Phukan	0	Open Land + Bw	GEN
245	RHS	2nd line NH stretch - Makhowa 2nd part				Akhrl Phukan		Comm	GEN
246	RHS	2nd line NH stretch - Makhowa 2nd part	456	Lahitali	190.045	Mahendra Kakati	0	Comm	GEN
247	RHS	2nd line NH stretch - Makhowa 2nd part				Mahendra Kakati		Comm	OBC
248	RHS	2nd line NH stretch - Makhowa 2nd part	362	Bari	100.603	Dip Kumar Buraguhain	1	Comm	OBC
249	RHS	2nd line NH stretch - Makhowa 2nd part				Deep Buragohain		Comm	OBC





Sl. No.	Side	Village Name	Daag No.	Land use type	Affected Area (In sqm)	Name of owner	Sub- ordinate TH	Use	Social Category
250	RHS	2nd line NH stretch - Makhowa 2nd part				Deep Buragohain		Comm	GEN
251	RHS	2nd line NH stretch - Makhowa 2nd part				Lt. Ramalakshan Jaiswal		Comm	OBC
252	RHS	2nd line NH stretch - Makhowa 2nd part	363	Lahitali	541.276	Chaniram Gogoi	0	Comm	OBC
253	RHS	2nd line NH stretch - Makhowa 2nd part	468	Lahitali	60.206	Manohar Jaiswal	0	Comm	ST
254	RHS	2nd line NH stretch - Makhowa 2nd part				Manohar Jaiswal		Comm	OBC
255	RHS	2nd line NH stretch - Makhowa 2nd part	387	Halitoli	544.839	Ramchandra Shah	0	Open Land	OBC
256	RHS	2nd line NH stretch - Makhowa 2nd part	359	Bari	97.485	Ramchandra Jaiswal	0	Open Land	GEN
257	RHS	2nd line NH stretch - Makhowa 2nd part	443	Bari	88.722	Pravat Gogoi	0	Open Land	GEN
258	LHS	2nd line NH stretch - Makhowa 2nd part	216	Foring	468.695	Laxmi Jaiswal	0	Open Land	GEN
259	LHS	2nd line NH stretch - Makhowa 2nd part	218	Bari	29.805	Bhaben Dutt	2	Open Land	OBC
260	LHS	2nd line NH stretch - Makhowa 2nd part	219	Bari	58.754	Harinath Bordoloi	0	Open Land	OBC
261	LHS	2nd line NH stretch - Makhowa 2nd part	236	Bari	83.736	Julah Duwarah	5	Open Land	OBC
262	LHS	2nd line NH stretch - Makhowa 2nd part	126	Halitoli	541.601	Prafulla Pachani	0	Open Land	OBC
263	LHS	2nd line NH stretch - Makhowa 2nd part	129	Halitoli	268.104	Dashi Murah	4	Open Land	ST
264	LHS	2nd line NH stretch - Makhowa 2nd part	130	Lahi tali	214.617	Maneswar Borah	0	Open Land	OBC
265	LHS	2nd line NH stretch - Makhowa 2nd part	131	Foring	389.837	Tilok Saikia	0	Open Land	GEN
266	RHS	Longboi T.E 24 No. Darkhasta	8	Sa-Tali	68.384	Rajgarh T.E.	0	Agri Land	-



Sl. No.	Side	Village Name	Daag No.	Land use type	Affected Area (In sqm)	Name of owner	Sub- ordinate TH	Use	Social Category
267	RHS	Longboi T.E 24 No. Darkhasta	15	Sa-Tali	69.15	Longboi T.E. Company	0	Agri Land	-
268	RHS	Longboi T.E 24 No. Darkhasta	14	Sa-Tali	151.107	Longboi T.E. Company	0	Agri Land	-
269	RHS	Longboi T.E 24 No. Darkhasta	17	Sa-Tali	32.158	Longboi T.E. Company	0	Agri Land	-
270	RHS	Longboi T.E 24 No. Darkhasta	22	Sa-Tali	249.543	Longboi T.E. Company	0	Agri Land	-
271	RHS	Longboi T.E 24 No. Darkhasta	23	Tea estate	187.393	Rajgarh T.E.	0	Agri Land	-
272	RHS	Longboi T.E 24 No. Darkhasta	57	NA	409.384	Na	NA	Agri Land	-
273	RHS	Longboi T.E 24 No. Darkhasta	25	Sa-Tali	2815.829	Longboi T.E. Company	0	Agri Land	-
274	RHS	Longboi T.E 24 No. Darkhasta	16	Bari	1317.1	Longboi T.E. Company	0	Agri Land	-
275	RHS	Nabhakatia gaon	4	B. chai	89.426	Sikhamoni Saikia	NA	Comm	OBC
276	RHS	Nabhakatia gaon	6	B. chai	147.533	Lt Krishnmohan Jaiswal	0	Comm	GEN
277	RHS	Nabhakatia gaon				Ranjit Jaiswal		Resi Cum Comm + Shed	GEN
278	RHS	Nabhakatia gaon				Bhupen Gogoi		Comm + Shed	OBC
279	RHS	Nabhakatia gaon				Lt Ram Nagina Jaiswal		Comm	GEN
280	RHS	Nabhakatia gaon				Ajit Krjaiswal		Comm	GEN
281	RHS	Nabhakatia gaon				Devananda Jaiswal		Comm + Shed	GEN
282	RHS	Nabhakatia gaon	7	B. chai	185.168	Monoj Jasiwal	3	Comm + Shed	GEN
283	RHS	Nabhakatia gaon				Rajesh Jaiswal		Comm	GEN
284	RHS	Nabhakatia gaon				Roshan Jaiswal		Comm	GEN
285	RHS	Nabhakatia gaon	130	B. chai	174.997	Pradeep Jaiswal	0	Comm	GEN
286	RHS	Nabhakatia gaon	133	B. chai	96.162	Lt. Gopal Ray	8	Comm	OBC
287	RHS	Nabhakatia gaon				Bimal Das		Comm	SC





Sl. No.	Side	Village Name	Daag No.	Land use type	Affected Area (In sqm)	Name of owner	Sub- ordinate TH	Use	Social Category
288	RHS	Nabhakatia gaon				Bimal Das		Comm	SC
289	RHS	Nabhakatia gaon	129	B. Chai	275.742	Rajendra Prasad Jaishwal F. Saitanarayan	0	Open Land	GEN
290	RHS	Nabhakatia gaon	131	B. Chai	45.242	Kanta Bhumij F. Arjun	0	Open Land	OBC
291	RHS	Nabhakatia gaon	132	B. Chai	105.687	Indramohan Roi	7	Open Land	OBC
292	RHS	Nabhakatia gaon	145	B. Chai	87.713	Shatdev Singh F. Harmug	0	Open Land	SC
293	RHS	Nabhakatia gaon	146	Foring	84.817	Shatdev Singh F. Harmug	0	Open Land	SC
294	RHS	Nabhakatia gaon	147	B. Chai	53.579	Gitarani Biswas	4	Open Land	GEN
295	RHS	Nabhakatia gaon	148	B. Chai	46.778	Dulal Borah	4	Open Land	OBC
296	RHS	Nabhakatia gaon	152	B. Chai	28.73	Anup Paul F. Atul	0	Open Land	SC
297	RHS	Nabhakatia gaon	153	B. Chai	28.198	Anup Paul F. Atul	0	Open Land	SC
298	RHS	Nabhakatia gaon	154	B. Chai	25.966	Jagendra Singh F. Chandrama	0	Open Land	GEN
299	RHS	Nabhakatia gaon	155	Bari	76.525	Jatin Bor Saikia	1	Open Land	GEN
300	RHS	Nabhakatia gaon	156	Bari	62.58	Jushna Boqum	3	Open Land	GEN
301	RHS	Nabhakatia gaon	157	Bari	71.337	Jushna Boqum	3	Open Land	GEN
302	RHS	Nabhakatia gaon	158	Hali	52.335	Jushna Boqum	3	Open Land	GEN
303	RHS	Nabhakatia gaon	159	Hali	5.636	Motilal Mahatu	5	Open Land	ST
304	LHS	Rajgarh T.E 22 no. darkhasta	145	Bari	15.917	Lt.Mukut Mahanta	0	Comm	GEN
305	LHS	Rajgarh T.E 22 no. darkhasta	146	Business side	23.31	Tridip Phukan	0	Comm	OBC
306	LHS	Rajgarh T.E 22 no. darkhasta	149	Business side	22.039	Ramashankar Gupta	0	Comm	OBC
307	LHS	Rajgarh T.E 22 no. darkhasta	147	Business side	17.043	Prasanta Dutta	0	Comm	GEN
308	LHS	Rajgarh T.E 22 no. darkhasta				Prasanta Dutta		Comm	ST
309	LHS	Rajgarh T.E 22 no. darkhasta	152	Bari	61.893	Ajay Agarwal	0	Comm	GEN





Sl. No.	Side	Village Name	Daag No.	Land use type	Affected Area (In sqm)	Name of owner	Sub- ordinate TH	Use	Social Category
310	LHS	Rajgarh T.E 22 no. darkhasta				Nathulal Agarwala		Comm	GEN
311	LHS	Rajgarh T.E 22 no. darkhasta				Jubeda Khaton		Comm	OBC
312	LHS	Rajgarh T.E 22 no. darkhasta	153	Halitali	81.451	Dharjya Gandhia	0	Comm	GEN
313	LHS	Rajgarh T.E 22 no. darkhasta				Dharjya Gandhia		Comm	SC
314	LHS	Rajgarh T.E 22 no. darkhasta				Dharjya Gandhia	-	Shed	OBC
315	LHS	Rajgarh T.E 22 no. darkhasta				Dharjya Gandhia		Shed	GEN
316	RHS	Rajgarh T.E 22 no. darkhasta				Dharjya Gandhia		Open Land + Bw	GEN
317	LHS	Rajgarh T.E 22 no. darkhasta	161	Bussines Side	26.264	Mohamad Ali, S/O Jafor Miyan.	0	Open Land	GEN
318	LHS	Rajgarh T.E 22 no. darkhasta	139	Bussines Side	14.784	Sadhor Dey, S/O Gopi Dey	3	Open Land	OBC
319	LHS	Rajgarh T.E 22 no. darkhasta	140	Bussines Side	19.375	Bimal Paul, S/O Birendra Paul.	0	Open Land	OBC
320	LHS	Rajgarh T.E 22 no. darkhasta	141	Bari	24.265	Ganesh Gandhia, S/O Lt. Kalipad Gandhia.	0	Open Land	GEN
321	LHS	Rajgarh T.E 22 no. darkhasta	142	Bari	42.976	Aman Singh, S/O Lt. Bijoy Singh	4	Open Land	GEN
322	LHS	Rajgarh T.E 22 no. darkhasta	160	Bari	36.159	Binoy Kr. Singh, S/O Ganesh Singh.	0	Open Land	GEN
323	LHS	Rajgarh T.E 22 no. darkhasta	143	Bari	19.977	Rina Boruah, S/O Deban Boruah.	0	Open Land	OBC
324	LHS	Rajgarh T.E 22 no. darkhasta	158	Bussines Side	13.892	Arun Kumar De	0	Open Land	OBC
325	LHS	Rajgarh T.E 22 no. darkhasta	159	Bussines Side	18.926	Pranjal Protim Deori	2	Open Land	ST
326	LHS	Rajgarh T.E 22 no. darkhasta	148	Bussines Side	22.428	Sombhu Shahu, S/O Kisuson Shohu.	0	Open Land	SC





Sl. No.	Side	Village Name	Daag No.	Land use type	Affected Area (In sqm)	Name of owner	Sub- ordinate TH	Use	Social Category
327	LHS	Rajgarh T.E 22 no. darkhasta	136	Bussines Side	31.488	Sutmal Guwal	0	Open Land	OBC
328	LHS	Rajgarh T.E 22 no. darkhasta	151	Fong	77.309	Biswanath Singh, S/O Lt. Deuki Singh.	0	Open Land	GEN
329	LHS	Rajgarh T.E 22 no. darkhasta	154	Hali Tali	230.404	Ramchandra Gogoi S/O Purna Gogoi	0	Open Land	GEN
330	LHS	Rajgarh T.E 22 no. darkhasta	NO.DA G.No.	NA	31.827	Na	NA	Open Land	-
331	LHS	Rajgarh T.E 22 no. darkhasta	57	Cha-Tali	301.85	Rajgarh Tea Company Prvt. Ltd.	0	Agri Land	-
332	LHS	Rajgarh T.E 22 no. darkhasta	43	Cha-Tali	186.975	Rajgarh Tea Company Prvt. Ltd.	0	Agri Land	-
333	LHS	Rajgarh T.E 22 no. darkhasta	44	Hali Tali	251.305	Rajgarh Tea Company Prvt. Ltd.	0	Agri Land	-
334	LHS	Rajgarh T.E 22 no. darkhasta	46	Hali Tali	195.817	Rajgarh Tea Company Prvt. Ltd.	0	Agri Land	-
335	LHS	Rajgarh T.E 22 no. darkhasta	47	Hali Tali	536.884	Rajgarh Tea Company Prvt. Ltd.	0	Agri Land	-
336	LHS	Rajgarh T.E 22 no. darkhasta	50	Cha-Tali	593.726	Rajgarh Tea Company Prvt. Ltd.	0	Agri Land	-
337	LHS	Rajgarh T.E 22 no. darkhasta	56	Cha-Tali	1083.037	Rajgarh Tea Company Prvt. Ltd.	0	Agri Land	-
338	RHS	Karangani T.E 18 No.	8	Cha-Tali	250.817	Karangani And Ajij Bagh Tea Estate	0	Agri Land	-
339	RHS	Karangani T.E 18 No.	4	Cha-Tali	683.333	Karangani And Ajij Bagh Tea Estate	0	Agri Land	-
340	RHS	Karangani T.E 340 No.	9	Cha-Tali	3888.725	Karangani And Ajij Bagh Tea Estate	0	Agri Land	-
341	RHS	Karangani T.E 340 No.	39	Cha-Tali	63.311	Karangani And Ajij Bagh Tea Estate	0	Agri Land	-
342	RHS	Karangani T.E 340 No.	3	Cha-Tali	3113.721	Karangani And Ajij Bagh Tea Estate	0	Agri Land	-
343	RHS	Karangani T.E 340 No.	4	Cha-Tali	1162.875	Karangani And Ajij Bagh Tea Estate	0	Agri Land	-





Sl. No.	Side	Village Name	Daag No.	Land use type	Affected Area (In sqm)	Name of owner	Sub- ordinate TH	Use	Social Category
344	RHS	Karangani T.E 340 No.	5	Cha-Tali	200.488	Karangani And Ajij Bagh Tea Estate	0	Agri Land	-
345	RHS	Karangani T.E 340 No.	NO.DA G.No.	NA	235.831	Na	0	Agri Land	-
346	RHS	Sorujoni T.E 19 No. Darkhasta	192	Cha-Tali	102.322	Sorujo Tea. Co. Ltd.	0	Agri Land	-
347	RHS	Sorujoni T.E 19 No. Darkhasta	193	Tea estate	27.96	Sorujo Tea. Co. Ltd.	0	Agri Land	-
348	RHS	Sorujoni T.E 19 No. Darkhasta	191	Bari	199.944	Sorujo Tea. Co. Ltd.	0	Agri Land	-
349	RHS	Sorujoni T.E 19 No. Darkhasta	194	Tea estate	62.466	Sorujo Tea. Co. Ltd.	0	Agri Land	-
350	RHS	Sorujoni T.E 19 No. Darkhasta	190	Bari	433.389	Sorujo Tea. Co. Ltd.	0	Agri Land	-
351	LHS	Sorujoni T.E 19 No. Darkhasta	152	Cha-Tali	366.328	Ashoke Rajkhowa, S/O Lt. Prafulla Rajkhowa	2	Open Land	OBC
352	LHS	Sorujoni T.E 19 No. Darkhasta	154	Cha-Tali	2120.734	Horujoni Tea Company Ltd	0	Agri Land	-
353	LHS	Sorujoni T.E 19 No. Darkhasta	159	Cha-Tali	2693.802	Horujoni Tea Company Ltd	0	Agri Land	-
354	LHS	Sorujoni T.E 19 No. Darkhasta	163	Fong	3110.051	Raibahadur, S/O Nilambor Dutta	3	Open Land	GEN
355	LHS	Sorujoni T.E 19 No. Darkhasta	165	Lahi Tali	704.213	Raibahadur, S/O Nilambor Dutta	3	Open Land	GEN
356	LHS	Sorujoni T.E 19 No. Darkhasta	119	Lahi Tali	612.338	Raibahadur, S/O Nilambor Dutta	3	Open Land	GEN
357	LHS	Sorujoni T.E 19 No. Darkhasta	181	Tea estate	29.35	Sarat Kumar Dutta	0	Open Land	GEN
358	LHS	Sorujoni T.E 19 No. Darkhasta	174	B.Fong	72.187	Raibahadur, S/O Nilambor Dutta	3	Open Land	GEN
359	LHS	Sorujoni T.E 19 No. Darkhasta	175	B.Fong	216.108	Raibahadur, S/O Nilambor Dutta	3	Open Land	GEN
360	RHS	Nilomoni T.E 15-55-79 Grant	20	Tea estate	5.813	Shyam Sundar Ltd.	0	Agri Land	-





Sl. No.	Side	Village Name	Daag No.	Land use type	Affected Area (In sqm)	Name of owner	Sub- ordinate TH	Use	Social Category
361	RHS	Nilomoni T.E 15-55-79 Grant	11	Cha-Tali	170.719	Nilamoni Tea Co. Prvt. Ltd.	0	Agri Land	-
362	RHS	Nilomoni T.E 15-55-79 Grant	No Dag No.	NA	17.124	Na	NA	Open Land	-
363	RHS	1 no. Sapkait	184	Bari	41.624	Jagdish Deb	2	Open Land + Bw	OBC
364	RHS	1 no. Sapkait	400	B.Fong	283.028	Smt. Bimola Guwala, S/O Narayan Guwala.	0	Open Land	OBC
365	RHS	1 no. Sapkait	397	Hali Tali	164.793	Ramlakhan Joysuwal, S/O Lt. Ganga Joysuwal.	0	Open Land	GEN
366	RHS	1 no. Sapkait	396	Hali Tali	284.098	Kamal Kumer Boruah, S/O Lt. Anil Boruah	3	Open Land	SC
367	RHS	1 no. Sapkait	466	Bari	74.694	Kamal Kumer Boruah, S/O Lt. Anil Boruah	3	Open Land	SC
368	RHS	1 no. Sapkait	239	Foring	18.855	Kamda Ranjan D	0	Open Land	OBC
369	RHS	1 no. Sapkait	179	Bari	267.456	Mohmod Ishayak Chah	1	Open Land	OBC
370	RHS	1 no. Sapkait	181	Bari	240.329	Abul Ali, S/O Lt. Alim Ali	8	Open Land	GEN
371	RHS	1 no. Sapkait	186	Bari	73.748	Indradeu Hajam, S/O Ram Hajam	0	Open Land	OBC
372	RHS	1 no. Sapkait	546	Bari	73.192	Duwarika Prasad Guwala, S/O Lt. Satya Narayan Guwala.	0	Open Land	OBC
373	RHS	1 no. Sapkait	545	Bari	50.918	Amarjit Guwala, S/O Lt. Satya Narayan Guwala.	0	Open Land	OBC
374	RHS	1 no. Sapkait	544	Bari	33.379	Puron Guwala, S/O Lt. Satyanarayan Guwala,	0	Open Land	OBC
375	RHS	1 no. Sapkait	542	Bari	37.232	Purushuttam Guwala, S/O Lt. Satyanarayan Guwala.	0	Open Land	OBC
376	LHS	1 no. Sapkait	119	Bari	108.091	Durga Bahadur Hunari, S/O Lt. Dhan Baadur Hunari	6	Open Land	ST
377	LHS	1 no. Sapkait	114	Lahi Tali	74.737	Uday Dey, Kanu Dey S/O Lt. Nirendra Dey	5	Open Land	OBC
378	LHS	1 no. Sapkait	113	Bari	94.508	Babulal Jaysuwal, S/O Gabgram Jaysuwal	0	Open Land	GEN
379	RHS	Nilomoni T.E 84 No.	3	Cha-Tali	809.025	The Shayam Sundor Co. Ltd.	0	Agri Land	-





Sl. No.	Side	Village Name	Daag No.	Land use type	Affected Area (In sqm)	Name of owner	Sub- ordinate TH	Use	Social Category
380	LHS	2 no. sapkait	222	Lahitali	51.737	Chittaranjan Rakshit	0	Open Land + Bw	GEN
381	LHS	2 no. sapkait	227	fong	138.713	Lt. Chamendra Pal	0	Open Land + Bw	GEN
382	LHS	2 no. sapkait	231	fong	92.435	Balai Malakar	0	Resi + Bw	OBC
383	LHS	2 no. sapkait				Jiten Malakar		Shed	GEN
384	LHS	2 no. sapkait	263	Bari	144.635	Biren Malakar	0	Shed	GEN
385	LHS	2 no. sapkait	1			Biren Malakar		Shed	OBC
386	LHS	2 no. sapkait	1			Biren Malakar		Shed	OBC
387	LHS	2 no. sapkait	237	fong	11.916	Rajib Dey	3	Comm	OBC
388	LHS	2 no. sapkait	221	Fong	343.976	Niranjan Kumar Dey	0	Open Land	OBC
389	LHS	2 no. sapkait	292	Bari	71.224	Laljit Majhi	0	Open Land	GEN
390	LHS	2 no. sapkait	226	Bari	95.067	Paris Priest (Catholic Church)	0	Open Land	-
391	LHS	2 no. sapkait	NO.DA G.No.	NA	18.831	Na	NA	Open Land	-
392	LHS	2 no. sapkait	253	Fong	43.234	Nanda Kumar Singh	0	Open Land	GEN
393	LHS	2 no. sapkait	NO.DA G.No.	NA	1.305	Na	NA	Open Land	-
394	RHS	Tingkhong T.E No.3 RR grant	95	No Class	3699.361	Rajgarh T. Co. Ltd.	0	Agri Land	-
395	RHS	Tingkhong T.E No.3 RR grant	96	Foring	328.425	Rajgarh T. Co. Ltd.	0	Agri Land	-
396	RHS	Tingkhong T.E No.3 RR grant	99	Foring	1237.78	Rajgarh T. Co. Ltd.	0	Agri Land	-
397	RHS	Tingkhong T.E No.3 RR grant	100	Shalitoli	268.042	Rajgarh T. Co. Ltd.	0	Agri Land	-
398	RHS	Tingkhong T.E No.3 RR grant	101	Foring	2084.854	Rajgarh T. Co. Ltd.	0	Agri Land	-
399	RHS	Tingkhong T.E No.3 RR grant	102	B. Place	983.478	Rajgarh T. Co. Ltd.	0	Agri Land	-
400	RHS	Tingkhong T.E No.3 RR grant	106	Shalitoli	2396.365	Rajgarh T. Co. Ltd.	0	Agri Land	-





Sl. No.	Side	Village Name	Daag No.	Land use type	Affected Area (In sqm)	Name of owner	Sub- ordinate TH	Use	Social Category
401	RHS	Tingkhong T.E No.3 RR grant	103	Bari	3186.577	Rajgarh T. Co. Ltd.	0	Agri Land	-
402	RHS	Tingkhong T.E No.3 RR grant	86	B. Place	814.094	Rajgarh T. Co. Ltd.	0	Agri Land	-
403	RHS	Tingkhong T.E No.3 RR grant	85	B. Place	348.698	Rajgarh T. Co. Ltd.	0	Agri Land	-
404	RHS	Tingkhong T.E No.3 RR grant	82	Lahitoli	2661.334	Rajgarh T. Co. Ltd.	0	Agri Land	-
405	RHS	Tingkhong T.E No.3 RR grant	69	Shalitoli	250.283	Rajgarh T. Co. Ltd.	0	Agri Land	-
406	RHS	Tingkhong T.E No.3 RR grant	66	Bari	176.865	Rajgarh T. Co. Ltd.	0	Agri Land	-
407	LHS	Tingkhong T.E No.3 RR grant	77	B. Place	106.472	Rajgarh T. Co. Ltd.	0	Agri Land	-
408	LHS	Tingkhong T.E No.3 RR grant	76	Bhal Bari	264.818	Rajgarh T. Co. Ltd.	0	Agri Land	-
409	LHS	Tingkhong T.E No.3 RR grant	75	Bari	162.663	Rajgarh T. Co. Ltd.	0	Agri Land	-
410	LHS	Tingkhong T.E No.3 RR grant	74	B. Place	222.642	Rajgarh T. Co. Ltd.	0	Agri Land	-
411	LHS	Tingkhong T.E No.3 RR grant	73	Bari	526.258	Rajgarh T. Co. Ltd.	0	Agri Land	-
412	LHS	Tingkhong T.E No.3 RR grant	72	B. Place	439.216	Rajgarh T. Co. Ltd.	0	Agri Land	-
413	LHS	Tingkhong T.E No.3 RR grant	62	B. Place	1522.973	Rajgarh T. Co. Ltd.	0	Agri Land	-
414	LHS	Tingkhong T.E No.3 RR grant	63	Bhal Bari	539.718	Rajgarh T. Co. Ltd.	0	Agri Land	-
415	LHS	Tingkhong T.E No.3 RR grant	59	Bari	2284.06	Rajgarh T. Co. Ltd.	0	Agri Land	-
416	LHS	Tingkhong T.E No.3 RR grant	54	B. Place	1372.289	Rajgarh T. Co. Ltd.	0	Agri Land	-
417	LHS	Tingkhong T.E No.3 RR grant	45	Bhal Bari	1386.225	Rajgarh T. Co. Ltd.	0	Agri Land	-



Sl. No.	Side	Village Name	Daag No.	Land use type	Affected Area (In sqm)	Name of owner	Sub- ordinate TH	Use	Social Category
418	LHS	Tingkhong T.E No.3 RR grant	40	Bhal Bari	277.042	Rajgarh T. Co. Ltd.	0	Agri Land	-
419	LHS	Tingkhong T.E No.3 RR grant	41	B Foring	198.379	Rajgarh T. Co. Ltd.	0	Agri Land	-
420	RHS	Tingkhong T.E No.3 RR grant	25	Bari	931.691	Rajgarh T. Co. Ltd.	0	Agri Land	-
421	RHS	Tingkhong T.E No.3 RR grant	10	Chalitoli	3394.613	Rajgarh T. Co. Ltd.	0	Agri Land	-
422	RHS	Tingkhong T.E No.3 RR grant	9	Chalitoli	151.339	Rajgarh T. Co. Ltd.	0	Agri Land	-
423	RHS	Tingkhong T.E No.3 RR grant	8	Chalitoli	3733.93	Rajgarh T. Co. Ltd.	0	Agri Land	-
424	LHS	Tingkhong T.E No.3 RR grant	17	Chalitoli	14846.16	Rajgarh T. Co. Ltd.	0	Agri Land	-
425	LHS	Tingkhong T.E No.3 RR grant	6	Chalitoli	81.94	Rajgarh T. Co. Ltd.	0	Agri Land	-
426	RHS	Purani sripuria	84	bhal-bari	484.794	Sandep Sah	0	Resi + Bw	OBC
427	RHS	Purani sripuria				Rajkumar Sah Sonar	7	Resi + Bw	GEN
428	RHS	Purani sripuria				Rajkumar Sahu		Comm	GEN
429	RHS	Purani sripuria				Basa Khan		Open :And + Bw	GEN
430	RHS	Purani sripuria				Sarif Khan		Comm	GEN
431	RHS	Purani sripuria	83	bhal-bari	107.379	Rajkumar Sahu	4	Comm	GEN
432	RHS	Purani sripuria	No dag	NA	840.054	Purnakanta Khonikar	NA	Comm	OBC
433	RHS	Purani sripuria	no.			Pulin Khanikar		Comm	OBC
434	RHS	Purani sripuria	78	Bari	28.855	Ramesh Deka	0	Comm	OBC
435	RHS	Purani sripuria				Probin Borah		Comm	GEN
436	RHS	Purani sripuria				Probin Borah		Comm	OBC
437	RHS	Purani sripuria	75	bhal-bari	240.34	Uttam Kr Hazarika	0	Open Land + Bw	SC
438	RHS	Purani sripuria				Gaurab Borah		Open Land + Bw	OBC
439	RHS	Purani sripuria				Priyanka Changmai Borah		Comm	OBC





Sl. No.	Side	Village Name	Daag No.	Land use type	Affected Area (In sqm)	Name of owner	Sub- ordinate TH	Use	Social Category
440	RHS	Purani sripuria	254	Halitali	175.85	Nitul Dutta	0	Comm	GEN
441	RHS	Purani sripuria	68	Salitali	198.824	Arun Gogoi	0	Comm	OBC
442	RHS	Purani sripuria	3	Halitali	1780.625	Subudh Kumar Gogoi	0	Comm + Bw	OBC
443	RHS	Purani sripuria				Binanda Gogi		Resi Cum Comm	OBC
444	RHS	Purani sripuria	72	Bussiness Side	187.716	Oil India Ltd. Duliajia	0	Open Land	-
445	RHS	Latumoni	130	B.Fong	293.647	Pnobin Gogoi	0	Comm	OBC
446	RHS	Latumoni	126	Jalatak	160.91	Jayantha Gogoi	1	Comm	OBC
447	RHS	Latumoni				Jayanta Gogi		Resi + Bw	OBC
448	RHS	Latumoni				Presinna Gogi		Comm	OBC
449	RHS	Latumoni				Namita Gogoi		Comm	OBC
450	LHS	Latumoni	124	bhal-bari	210.309	Bhupen Bora	2	Comm	OBC
451	RHS	Latumoni				Chanbahadur Sonar		Comm + Bw	OBC
452	RHS	Latumoni	123	fong	90.913	Himadip Gogoi	2	Shed	OBC
453	RHS	Latumoni				Diganta Gogoi		Comm	OBC
454	RHS	Latumoni				Diganta Gogoi		Comm	OBC
455	RHS	Latumoni	122	Bari	153.427	Champa Borkakoti	0	Comm	GEN
456	RHS	Latumoni				Champa Borkakoti		Resi Cum Comm	OBC
457	RHS	Latumoni	121	1st class bari	138.448	Saikanta Haloy	0	Comm	GEN
458	RHS	Latumoni				Srikanth Gagoi		Comm	GEN
459	RHS	Latumoni				Srikanth Gagoi		Comm	GEN
460	RHS	Latumoni	115	Tea estate	3064.627	Pankaj Deka	0	Comm	GEN
461	RHS	Latumoni				Deba Sonar		Comm	OBC
462	RHS	Latumoni				Sarbon Somar		Comm	OBC
463	RHS	Latumoni				Sarbon Somar		Comm	OBC
464	RHS	Latumoni				Mofiz Ahmed		Comm	GEN
465	RHS	Latumoni				Arun Kumar Gogoi		Comm	OBC
466	RHS	Latumoni	116	Business side	316.331	Arun Kumar Gogi	0	Comm	GEN





Sl. No.	Side	Village Name	Daag No.	Land use type	Affected Area (In sqm)	Name of owner	Sub- ordinate TH	Use	Social Category
467	RHS	Latumoni				Arun Gogoi		Comm	OBC
468	LHS	Latumoni				Abhijeet Deka		Comm	OBC
469	RHS	Latumoni				Arun Kr. Gogoi		Open Land + Bw	OBC
470	RHS	Latumoni				Lt. Siv Kumar Ujja		Comm	OBC
471	RHS	Latumoni	114	Salitali	1310.005	Ashbahadur Tamang	2	Comm	OBC
472	RHS	Latumoni				Lt.Chiukumar Ojha		Comm	GEN
473	RHS	Latumoni	111	Halitali	678.528	Babul Gogoi	4	Resi + Shed + Laterine	OBC
474	RHS	Latumoni	109	Cha tali	128.509	Rames Changmai	6	Resi Cum Comm	OBC
475	LHS	Latumoni	30	Bari	1037.285	Bhuban Borthakur	3	Open Land + Bw	GEN
476	RHS	Latumoni				Biju Barthakur		Resi + Bathroom	OBC
477	LHS	Latumoni	31	Bari	503.492	Sunil Bhakta	4	Comm	OBC
478	RHS	Latumoni	110	Lahi Tali	951.751	Manik Rai Ghatuwar	1	Open Land	GEN
479	RHS	Latumoni	80	B.Fong	1452.845	Jomuna Ghatuwar, S/O Gensa Ghatuwar	2	Open Land	GEN
480	RHS	Latumoni	82	Lahi Tali	26.173	Jomuna Ghatuwar, S/O Gensa Ghatuwar	2	Open Land	GEN
481	RHS	Latumoni	85	Hali Tali	700.009	Ghanakanta Gogoi	3	Open Land	OBC
482	RHS	Latumoni	86	Hali Tali	1539.292	Narayan Agarwala	2	Open Land	GEN
483	RHS	Latumoni	57	Hali Tali	1317.821	Deben Gogoi	0	Open Land	OBC
484	RHS	Latumoni	56	Lahi Tali	140.168	Rupa Tanti, S/O Aghnu Tanti.	0	Open Land	OBC
485	RHS	Latumoni	33	Fong	1001.94	Parsh Chandra Bhatacharya, S/Olt. Bopchandra Bhatacharya	4	Open Land	GEN
486	LHS	Teenali T.E 275/299 NLR Grant	105	Chalitoli	1819.134	Rajgarh T. Co. Ltd Tingkhong Te	0	Agri Land	-
487	LHS	Teenali T.E 275/299 NLR Grant	103	Chalitoli	286.977	Rajgarh T. Co. Ltd Tingkhong Te	0	Agri Land	-
488	LHS	Teenali T.E 275/299 NLR Grant	100	Foring	1083.296	Rajgarh T. Co. Ltd Tingkhong Te	0	Agri Land	-





Sl. No.	Side	Village Name	Daag No.	Land use type	Affected Area (In sqm)	Name of owner	Sub- ordinate TH	Use	Social Category
489	LHS	Teenali T.E 275/299 NLR Grant	98	Shalitoli	33.427	Rajgarh T. Co. Ltd Tingkhong Te	0	Agri Land	-
490	LHS	Teenali T.E 275/299 NLR Grant	96	Shalitoli	553.902	Rajgarh T. Co. Ltd Tingkhong Te	0	Agri Land	-
491	LHS	Teenali T.E 275/299 NLR Grant	94	Chalitoli	9.43	Rajgarh T. Co. Ltd Tingkhong Te	0	Agri Land	-
492	LHS	Teenali T.E 275/299 NLR Grant	88	Chalitoli	137.564	Rajgarh T. Co. Ltd Tingkhong Te	0	Agri Land	-
493	LHS	Teenali T.E 275/299 NLR Grant	97	Chalitoli	10218.92 6	Rajgarh T. Co. Ltd Tingkhong Te	0	Agri Land	-
494	LHS	Teenali T.E 1911-12, 15-16	4	Chalitoli	682.558	Grand T. Co. Ltd. Tinali TE	0	Agri Land	-
495	LHS	Teenali T.E 1911-12, 15-16	7	Bari	48.987	Grand T. Co. Ltd. Tinali TE	0	Agri Land	-
496	RHS	Teenali T.E 1911-12, 15-16	73	Chalitoli	7482.475	Grand T. Co. Ltd. Tinali TE	0	Agri Land	-
497	RHS	Teenali T.E 1911-12, 15-16	11	Chalitoli	3673.981	Grand T. Co. Ltd. Tinali TE	0	Agri Land	-
498	RHS	Sukani Pathar	15	Halitali	54.752	Lt. Bhaba Kanta Gogoi	6	Open Land + Bw	OBC
499	RHS	Sukani Pathar				Lt. Bhaba Kanta Gogoi		Open Land + Bw	OBC
500	RHS	Sukani Pathar	17	fong	170.369	Partha Pratim Gogoi	0	Comm	OBC
501	RHS	Sukani Pathar	19	Bari	288.78	Ganesh Munah	0	Comm	OBC
502	RHS	Sukani Pathar				Ganesh Murah		Open Land + Bw	OBC
503	RHS	Sukani Pathar	20	Bari	182.047	Uma Sonowal	2	Open Land + Bw	ST
504	RHS	Sukani Pathar				Rengtu Ghatowar]	Open Land + Bw	GEN
505	RHS	Sukani Pathar	24	Halitali	162.949	Chamaru Bhumij	0	Open Land + Bw	OBC
506	RHS	Sukani Pathar	30	Bari	487.424	Lt. Lakshminath Gogoi	1	Open Land + Bw	OBC
507	RHS	Sukani Pathar				Lt. L. N. Gogoi		Open Land + Bw	OBC
508	RHS	Sukani Pathar				Lt. Laxminath Gogoi		Open Land + Bw	OBC
509	RHS	Sukani Pathar				Lt. Laxminath Gogoi	1	Comm + Bw	OBC
510	RHS	Sukani Pathar				Lt. Laxminath Gogoi	1	Open Land + Bw	OBC
511	RHS	Sukani Pathar				Lt. Laxminath Gogoi		Open Land + Bw	OBC
512	RHS	Sukani Pathar	34	Bari	297.333	Rafik Ahmed	8	Open Land + Bw	GEN





Sl. No.	Side	Village Name	Daag No.	Land use type	Affected Area (In sqm)	Name of owner	Sub- ordinate TH	Use	Social Category
513	RHS	Sukani Pathar				Kadir Khan]	Shed	GEN
514	RHS	Sukani Pathar	7	Bari	207.964	Bapkon Borah, S/O Lt. Golap Borah	11	Open Land	OBC
515	RHS	Sukani Pathar	10	Lahi Tali	202.735	Suraj Agarwala, S/O Lt. Rijolal Agarwala	7	Open Land	GEN
516	RHS	Sukani Pathar	11	B.Fong	450.815	Satromal Agarwala	2	Open Land	GEN
517	RHS	Sukani Pathar	13	Lahi Tali	95.79	Biren Boruah, S/O Gumai Borah	1	Open Land	OBC
518	RHS	Sukani Pathar	168	Hali Tali	126.059	Loknath Gogoi	0	Open Land	OBC
519	RHS	Sukani Pathar	18	Hali Tali	194.13	Biswajit Borthakur, S/O Ganesh Borthakur.	0	Open Land	GEN
520	RHS	Sukani Pathar	25	Fong	165.507	Somaru Bhumij, S/O Hari Bhumij.	0	Open Land	OBC
521	RHS	Sukani Pathar	26	Lahi Tali	128.453	Huntora Konwar, S/O Felek Konwar.	0	Open Land	GEN
522	RHS	Sukani Pathar	29	B.Fong	122.648	Pradip Konwar, S/O Mahendra Konwar	1	Open Land	GEN
523	RHS	Sukani Pathar	31	Bari	271.018	Apurba Sharma	0	Open Land	GEN
524	RHS	Sukani Pathar	35	Bari	23.579	Debandranath Konwar	7	Open Land	GEN
525	RHS	Sukani Pathar	36	Bari	9.615	Debandranath Konwar	7	Open Land	GEN
526	LHS	Jamguri Konwari Pathar	362	Bari	160.307	Bipul Buragohain	1	Open Land + Bw	OBC
527	LHS	Jamguri Konwari Pathar	366	Bari	64.657	Trailukya Gogoi	2	Open Land + Bw	OBC
528	LHS	Jamguri Konwari Pathar	375	fong	11.338	Jyoti Prasad Konwari Goyan	2	Open Land + Bw	OBC
529	LHS	Jamguri Konwari Pathar	376	Bari	30.237	Lt. Jayanta Hazarika	1	Open Land + Bw	OBC
530	LHS	Jamguri Konwari Pathar				Lt. Jayanta Hazarika		Open Land + Bw	OBC
531	LHS	Jamguri Konwari Pathar	418	Bari	193.181	Thuneshwar Gogoi	6	Comm + Bw	OBC
532	LHS	Jamguri Konwari Pathar				Anil Gogoi		Open Land + Bw	OBC
533	LHS	Jamguri Konwari Pathar				Lt. Bhanu Gogoi		Open Land + Bw	OBC
534	LHS	Jamguri Konwari Pathar	350	fong	133.653	Chandiram Gogoi S/O Lt. Amulya Gogoi	0	Open Land	OBC





Sl. No.	Side	Village Name	Daag No.	Land use type	Affected Area (In sqm)	Name of owner	Sub- ordinate TH	Use	Social Category
535	LHS	Jamguri Konwari Pathar	360	Fong	194.169	Sashi Mohon Kuwonri Ganya, S/O Gopi Kuwonri Ganya	5	Open Land	ST
536	LHS	Jamguri Konwari Pathar	361	Bhal Bari	155.005	Puneswar Gogoi, S/O Lt. Atul Gogoi.	0	Open Land	OBC
537	LHS	Jamguri Konwari Pathar	365	Fong	99.952	Bipul Buragohain, S/O Fuleswar Buragohain	1	Open Land	OBC
538	LHS	Jamguri Konwari Pathar	411	Bari	11.284	Kishore Gogoi	1	Open Land	OBC
539	RHS	Pulungoni	47	Bari	722.759	Lakhima Gogoi	0	Comm	OBC
540	RHS	Pulungoni				Domboru Gogoi		Comm	OBC
541	RHS	Pulungoni				Bina Gogoi		Comm	OBC
542	RHS	Pulungoni				Jitu Gogoi		Comm	OBC
543	RHS	Pulungoni				Santu Mahatu		Open Land + Bw	ST
544	RHS	Pulungoni	48	Bari	142.517	Lt. Gohin Gogoi	0	Open Land + Bw	OBC
545	RHS	Pulungoni	50	Bari	183.528	Punibar Gogoi	0	Open Land + Bw	OBC
546	RHS	Pulungoni				Punibar Gogoi		Comm	OBC
547	RHS	Pulungoni				Lt. Thanuram Gogoi		Open Land + Bw	OBC
548	RHS	Pulungoni	68	B.Fong	154.562	Lt. Rupeshwar Gogoi	1	Open Land + Bw	OBC
549	RHS	Pulungoni	75	Bari	32.381	Lt. Kanak Hazarika	1	Open Land + Bw	ST
550	RHS	Pulungoni				Lt. Kanak Hazarika		Open Land + Bw	SC
551	RHS	Pulungoni				Sokhidhor Gogoi		Comm + Bw	OBC
552	RHS	Pulungoni	3	Lahi Tali	39.822	Nanku Garh	1	Open Land	GEN
553	RHS	Pulungoni	4	Bari	77.711	Singh Maria.	0	Open Land	GEN
554	RHS	Pulungoni	NO.DA G.No.	NA	65.428	Na	NA	Open Land	-
555	RHS	Pulungoni	NO.DA G.No.	NA	120.17	Na	NA	Open Land	-
556	RHS	Pulungoni	NO.DA G.No.	NA	26.39	Na	NA	Open Land	-
557	RHS	Pulungoni	53	Bari	255.693	Kubeshwar	0	Open Land	OBC





Sl. No.	Side	Village Name	Daag No.	Land use type	Affected Area (In sqm)	Name of owner	Sub- ordinate TH	Use	Social Category
558	RHS	Pulungoni	71	B.Fong	73.876	Rupeswar Konrigiya	1	Open Land	OBC
559	RHS	Purani konwari	10	B.Fong	164.267	Lt. Harakanta Konwar	2	Resi + Bw	OBC
560	RHS	Purani konwari	12	Halitali	314.974	Lt. Robin Konwar	0	Open Land + Bw	OBC
561	RHS	Purani konwari				Kishor Konwar		Open Land + Bw	OBC
562	RHS	Purani konwari	13	B.Fong	17.685	Lt. Bireswar Konwar	1	Open Land + Bw	OBC
563	RHS	Purani konwari				Lt. Putola Konwar		Open Land + Bw	OBC
564	RHS	Purani konwari	14	Halitali	570.091	Lt. Subham Chandra Konwar	2	Resi + Bw	OBC
565	RHS	Purani konwari				Lt. Subhan CH. Konwar		Comm + Bw	OBC
566	RHS	Purani konwari	22	Bari	281.494	Lt. Jharu Panika	2	Open Ladn + Bw	OBC
567	RHS	Purani konwari				Lt. Jharu Panika		Open Ladn + Bw	OBC
568	RHS	Purani konwari	23	B.Fong	485.996	Lt. Humashor Dutta	2	Open Ladn + Bw	GEN
569	RHS	Purani konwari				Lt. Humashor Dutta		Comm	GEN
570	RHS	Purani konwari				Kshitish Dutta		Comm + Bw	GEN
571	RHS	Purani konwari	11	B.Fong	145.492	Praffulla Konwarigaya, S/0 Maneswar Konwarigaya	4	Open Land	OBC
572	RHS	Purani konwari	20	B.Fong	249.578	Nathmol Tudi	2	Open Land	ST
573	RHS	Purani konwari	21	Bari	184.053	Nathmol Tudi	2	Open Land	ST
574	LHS	Naharani	130	Bari	628.89	Bali Teli	13	Comm	OBC
575	LHS	Naharani				Raju Teli		Comm	OBC
576	LHS	Naharani				Lt Aghnu Teli		Open Land + Bw	OBC
577	LHS	Naharani				Lt. Sambhu Teli		Open Land + Bw	OBC
578	LHS	Naharani	136	Halitali	398.802	Ananda Teli	14	Open Ladn + Bw	OBC
579	LHS	Naharani				Shankar Teli		Open Ladn + Bw	OBC
580	LHS	Naharani				Ganeshwar Teli		Open Ladn + Bw	OBC
581	LHS	Naharani	399	Halitali	441.622	Shaylen Bora	0	Shed	OBC
582	LHS	Naharani				Shaylen Bora		Shed	OBC
583	LHS	Naharani				Sailen Borah		Shed	OBC





Sl. No.	Side	Village Name	Daag No.	Land use type	Affected Area (In sqm)	Name of owner	Sub- ordinate TH	Use	Social Category
584	LHS	Naharani	395	Lahitali	377.578	Anamika Gogoi	1	Open Land + Bw	OBC
585	LHS	Naharani				Godram Gogoi		Open Land + Bw	OBC
586	LHS	Naharani				Bhopal Panika		Open Land + Bw	OBC
587	LHS	Naharani				Bhopal Panika		Open Land + Bw	OBC
588	LHS	Naharani	346	Bari	26.564	Sailen Gogoi	2	Comm	OBC
589	LHS	Naharani	347	Bari	7.343	Gangu Murah	1	Open Land + Bw	OBC
590	LHS	Naharani	345	Bari	47.915	Kumar Changmai	2	Comm	OBC
591	LHS	Naharani				Mukut Changmai		Resi Cum Comm	OBC
592	LHS	Naharani	132	Bari	343.156	Promad Kr. Tushi, S/O Sitaram Tushi.	0	Open Land	SC
593	LHS	Naharani	406	Hali Tali	380.974	Fuleswar Buragohain, S/O Lt. Debandranath Buragohain	0	Open Land	OBC
594	LHS	Naharani	360	Bussines Side	124.683	Oil India Pipe Line Ltd. (Duliajan)	0	Open Land	-
595	LHS	Naharani	361	Bussines Side	107.073	Oil India Pipe Line Ltd. (Duliajan)	0	Open Land	-
596	LHS	Naharani	270	Bari	588.45	Sumeswar Dutta, S/O Moneswar Dutta	1	Open Land	GEN
597	LHS	Naharani	271	Lahi Tali	205.622	Jagru Teli, S/O Bhorot Teli	0	Open Land	OBC
598	LHS	Naharani	398	Hali Tali	752.337	Sankar Teli, S/O Ramdayal Teli	16	Open Land	OBC
599	LHS	Naharani	397	Hali Tali	343.811	Sankar Teli, S/O Ramdayal Teli	16	Open Land	OBC
600	LHS	Naharani	396	Hali Tali	351.126	Premu Teli	1	Open Land	OBC
601	LHS	Naharani	394	Lahi Tali	265.313	Joga Bhaina, S/O Lt. Ramdayal Bhaina	4	Open Land	ST
602	LHS	Naharani	393	Lahi Tali	223.166	Joga Bhaina, S/O Lt. Ramdayal Bhaina	4	Open Land	ST
603	LHS	Naharani	272	Lahi Tali	155.892	Joga Bhaina, S/O Lt. Ramdayal Bhaina	4	Open Land	ST
604	LHS	Naharani	274	Bari	78.463	Mohon Teli, S/O Herlal Teli	0	Open Land	OBC
605	LHS	Naharani	275	Bari	48.812	Pallab Dutta, S/O Lt. Sumeswar Dutta	8	Open Land	GEN





Sl. No.	Side	Village Name	Daag No.	Land use type	Affected Area (In sqm)	Name of owner	Sub- ordinate TH	Use	Social Category
606	LHS	Naharani	276	Bari	33.724	Mahesh Hajam	1	Open Land	OBC
607	LHS	Naharani	277	Bari	189.192	Radheshayam Tushi, S/O Romjhi Tushi.	0	Open Land	SC
608	LHS	Naharani	348	Bari	67.486	Dasarath Teli, S/O Ramdayal Teli	7	Open Land	OBC
609	RHS	Desam T.E 184 Grant	15	Fong	729.96	Bonar Hat Tea Co. Ltd.	0	Agri Land	-
610	RHS	Desam T.E 184 Grant	30	Tea class	667.368	Not Available	NA	Agri Land	-
611	RHS	Desam T.E 184 Grant	17	Fong	578.088	Bonar Hat Tea Co. Ltd.	0	Agri Land	-
612	RHS	Achabam T.E	19	Lahi Tali	12.43	Achabam T.E 334/347 Nlr Grant	0	Agri Land	-
613	LHS	Disang Kinar Bangali	319	Bari	425.356	Lt.Sabitri Deb	0	Comm	GEN
614	LHS	Disang Kinar Bangali	330	Bari	327.236	Kheteswar Gogoi	0	Open Land + Bw	OBC
615	LHS	Disang Kinar Bangali				Khiteswar Gogoi		Open Land + Bw	OBC
616	LHS	Disang Kinar Bangali				Khiteswar Gogoi		Comm + Bw	OBC
617	LHS	Disang Kinar Bangali	331	Bari	106.793	Rajesh Sharma	1	Open Land + Bw	GEN
618	LHS	Disang Kinar Bangali				Bipul Sharma		Open Land + Bw	GEN
619	LHS	Disang Kinar Bangali	332	Bari	150.83	Lt.Lilakanta Deka	0	Open Land + Bw	OBC
620	LHS	Disang Kinar Bangali				Do		Open Land + Bw	OBC
621	LHS	Disang Kinar Bangali				Govin Chetri		Open Land + Bw	GEN
622	LHS	Disang Kinar Bangali				Bhuban Bahdur Chetri		Comm + Bw	OBC
623	LHS	Disang Kinar Bangali	333	Bari	134.521	Lt.Kandi Kanda	7	Resi Cum Comm + Bw	OBC
624	LHS	Disang Kinar Bangali				Lt.Kandi Kanda		Open Land + Bw	OBC
625	LHS	Disang Kinar Bangali	335	Foring	310.778	Maneswar Chetia	0	Open Land + Bw	OBC
626	LHS	Disang Kinar Bangali				Lt.Sujya Borah		Open Land + Bw	ST
627	LHS	Disang Kinar Bangali	336	Bari	98.943	Horikanta Borah	1	Open Land + Bw	OBC
628	LHS	Disang Kinar Bangali	337	Bari	149.96	Lt.Bir Bahadur Chetry	2	Comm + Bw	OBC
629	LHS	Disang Kinar Bangali				Binita Bhagawati		Open Land + Bw	GEN
630	LHS	Disang Kinar Bangali	338	Bari	225.282	Lt.Bhuyan Medhi	2	Open Land + Bw	GEN
631	LHS	Disang Kinar Bangali				Sobita Deka		Open Land + Bw	OBC





Sl. No.	Side	Village Name	Daag No.	Land use type	Affected Area (In sqm)	Name of owner	Sub- ordinate TH	Use	Social Category
632	LHS	Disang Kinar Bangali				Prasanta Gogoi	7	Resi + Shed + Bw	OBC
633	LHS	Disang Kinar Bangali				Umesh Deka		Comm + Bw	OBC
634	LHS	Disang Kinar Bangali	340	Bari	357.743	Abdul Mahammad	4	Open Land + Bw	GEN
635	LHS	Disang Kinar Bangali	341	Bari	80.681	Dipak Sonowal	0	Open Land + Bw	ST
636	LHS	Disang Kinar Bangali				Rupeswar Chetia		Comm + Bw	OBC
637	LHS	Disang Kinar Bangali				Shibanath Gogoi		Open Land + Bw	OBC
638	LHS	Disang Kinar Bangali				Shiva Gogoi		Open Land + Bw	OBC
639	LHS	Disang Kinar Bangali				Shivanath Gogoi		Resi Cum Comm	OBC
640	LHS	Disang Kinar Bangali				Shivanath Gogoi		Open Land + Bw	OBC
641	LHS	Disang Kinar Bangali	57	Salitoli	1130.429	Sir Monurum Kand, Father- Themali	1	Open Land	ST
642	LHS	Disang Kinar Bangali	58	Salitoli	6761.121	Sir Arjun Pati	0	Open Land	GEN
643	LHS	Disang Kinar Bangali	327	Bari	82.723	Sir Rebakanta Gogoi , Father- Bonkhidhar Gogoi	1	Open Land	OBC
644	LHS	Disang Kinar Bangali	339	Bari	276.818	Sir Debeswar Konwar, Father- Seniram	1	Open Land	OBC

