

Annexure 1

Existing Carriageway & Right of Way (RoW)



Sr. Design (hainage	Length	Existing C	arriageway	Existing RoW	
No.	From	To	(Mtr)	Left	Right	(Mtr)
1	0+000	0+025	25	2.7	2.7	22
2	0+025	0+050	25	2.7	2.7	16.3
3	0+050	0+075	25	2.7	2.7	14.1
4	0+075	0+100	25	2.7	2.7	13.4
5	0+100	0+125	25	2.7	2.7	13.7
6	0+125	0+150	25	2.7	2.7	15.3
7	0+150	0+175	25	2.7	2.7	14.8
8	0+175	0+200	25	2.7	2.7	14.2
9	0+200	0+225	25	4.7	4.7	14.5
10	0+225	0+250	25	4.7	4.7	14.9
11	0+250	0+275	25	4.7	4.7	15.5
12	0+275	0+300	25	4.7	4.7	14.6
13	0+300	0+325	25	3.6	3.6	16.2
14	0+325	0+350	25	3.6	3.6	16.3
15	0+350	0+375	25	3.6	3.6	16.7
16	0+375	0+400	25	3.6	3.6	15
17	0+400	0+425	25	3.6	3.6	14.5
18	0+425	0+450	25	3.6	3.6	15.1
19	0+450	0+475	25	3.6	3.6	14.2
20	0+475	0+500	25	3.6	3.6	14.2
21	0+500	0+525	25	3.5	3.5	15.7
22	0+525	0+550	25	3.5	3.5	14.9
23	0+550	0+575	25	3.5	3.5	14.3
24	0+575	0+600	25	3.5	3.5	14.8
25	0+600	0+625	25	3.5	3.5	15.7
26	0+625	0+650	25	3.5	3.5	14
27	0+650	0+675	25	3.5	3.5	11.8
28	0+675	0+700	25	3.5	3.5	11.6
29	0+700	0+725	25	3.7	3.7	12.9
30	0+725	0+750	25	3.7	3.7	13.9
31	0+750	0+775	25	3.7	3.7	11.6
32	0+775	0+800	25	3.7	3.7	15.6
33	0+800	0+825	25	3.7	3.7	14.7
34	0+825	0+850	25	3.7	3.7	14.25
35	0+850	0+875	25	3.7	3.7	12.2
36	0+875	0+900	25	3.7	3.7	11.8
37	0+900	0+925	25	3.7	3.7	13.1
38	0+925	0+950	25	3.7	3.7	11.4
39	0+950	0+975	25	3.7	3.7	11.4
40	0+975	1+000	25	3.7	3.7	9.1
41	1+000	1+025	25	3.7	3.7	12.8
42	1+025	1+050	25	3.7	3.7	12
43	1+050	1+075	25	3.7	3.7	11.2
44	1+075	1+100	25	3.7	3.7	11.2
45	1+100	1+125	25	3.7	3.7	11.6
46	1+125	1+150	25	3.7	3.7	12.2
47	1+150	1+175	25	3.7	3.7	12.1



	Design C	Design Chainage		Existing Carriageway		Existing RoW
	From	То	Length (Mtr)	Left	Right	(Mtr)
48	1+175	1+200	25	3.7	3.7	12
49	1+200	1+225	25	3.7	3.7	11.9
50	1+225	1+250	25	3.7	3.7	11.1
51	1+250	1+275	25	3.7	3.7	10.8
52	1+275	1+300	25	3.7	3.7	11.8
53	1+300	1+325	25	3.7	3.7	13.4
54	1+325	1+350	25	3.7	3.7	12.7
55	1+350	1+375	25	3.7	3.7	13.1
56	1+375	1+400	25	3.7	3.7	14.2
57	1+400	1+425	25	3.7	3.7	14.1
58	1+425	1+450	25	3.7	3.7	13.8
59	1+450	1+475	25	3.7	3.7	14.1
60	1+475	1+500	25	3.7	3.7	14.9
61	1+500	1+525	25	3.7	3.7	14.5
62	1+525	1+550	25	3.7	3.7	13.3
63	1+550	1+575	25	3.7	3.7	12.8
64	1+575	1+600	25	3.7	3.7	13.8
65	1+600	1+625	25	3.4	3.4	14.9
66	1+625	1+650	25	3.4	3.4	14.3
67	1+650	1+675	25	3.4	3.4	13.4
68	1+675	1+700	25	3.4	3.4	12.7
69	1+700	1+725	25	3.4	3.4	13.6
70	1+725	1+750	25	3.4	3.4	14
71	1+750	1+775	25	3.4	3.4	15
72	1+775	1+800	25	3.4	3.4	14.9
73	1+800	1+825	25	3.4	3.4	14.6
74	1+825	1+850	25	3.4	3.4	13.4
75	1+850	1+875	25	3.4	3.4	14.7
76	1+875	1+900	25	3.4	3.4	16.5
77	1+900	1+925	25	3.4	3.4	17.2
78	1+925	1+950	25	3.4	3.4	17.6
79	1+950	1+975	25	3.4	3.4	16.4
80	1+975	2+000	25	3.4	3.4	15.1
81	2+000	2+025	25	3.4	3.4	13.2
82	2+025	2+050	25	3.4	3.4	8.3
83	2+050	2+075	25	3.4	3.4	13.2
84	2+075	2+100	25	3.4	3.4	8.3
85	2+100	2+125	25	3.4	3.4	9.5
86	2+125	2+150	25	3.4	3.4	9.8
87	2+150	2+175	25	3.4	3.4	9
88	2+175	2+200	25	3.4	3.4	11.3
89	2+200	2+225	25	3.4	3.4	13.8
90	2+225	2+250	25	3.4	3.4	10.4
91	2+250	2+275	25	3.4	3.4	7.9
92	2+275	2+300	25	3.4	3.4	8.8
93	2+300	2+325	25	3.4	3.4	9.5
94	2+325	2+350	25	3.4	3.4	8.3
95	2+350	2+375	25	3.4	3.4	9.1



Sr. Design		Chainage	Length	Existing Carriageway		Existing RoW
No.	From	То	(Mtr)	Left	Right	(Mtr)
96	2+375	2+400	25	3.4	3.4	9.2
97	2+400	2+425	25	3.4	3.4	9.5
98	2+425	2+450	25	3.4	3.4	9.9
99	2+450	2+475	25	3.4	3.4	10.4
100	2+475	2+500	25	3.4	3.4	10.8
101	2+500	2+525	25	3.4	3.4	11.3
102	2+525	2+550	25	3.4	3.4	11.1
103	2+550	2+575	25	3.4	3.4	10.9
104	2+575	2+600	25	3.4	3.4	12.3
105	2+600	2+625	25	3.4	3.4	12.3
106	2+625	2+650	25	3.4	3.4	9.9
107	2+650	2+675	25	3.4	3.4	9.8
108	2+675	2+700	25	3.4	3.4	9.3
109	2+700	2+725	25	2.8	2.8	8.6
110	2+725	2+750	25	2.8	2.8	15.2
111	2+750	2+775	25	2.8	2.8	9
112	2+775	2+800	25	2.8	2.8	10.7
113	2+800	2+825	25	2.8	2.8	9.4
114	2+825	2+850	25	2.8	2.8	18.1
115	2+850	2+875	25	2.8	2.8	18
116	2+875	2+900	25	2.8	2.8	10.8
117	2+900	2+925	25	2.8	2.8	10.4
118	2+925	2+950	25	2.8	2.8	9.8
119	2+950	2+975	25	2.8	2.8	8.6
120	2+975	3+000	25	2.8	2.8	10.7
121	3+000	3+025	25	2.8	2.8	10.9
122	3+025	3+050	25	2.8	2.8	11.4
123	3+050	3+075	25	2.8	2.8	9.9
124	3+075	3+100	25	2.8	2.8	11
125	3+100	3+125	25	2.8	2.8	9.7
126	3+125	3+150	25	2.8	2.8	7.7
127	3+150	3+175	25	2.8	2.8	6
128	3+175	3+200	25	2.8	2.8	8.6
129	3+200	3+224	25	2.8	2.8	9.6
130	3+224	3+249	25	2.8	2.8	8.2
131	3+249	3+274	25	2.8	2.8	7.9
132	3+274	3+301	27	2.8	2.8	9
133	3+301	3+324	23	2.8	2.8	10.8
134	3+324	3+351	27	2.8	2.8	11.7
135	3+351	3+374	23	2.8	2.8	9.2
136	3+374	3+401	27	2.8	2.8	11.3
137	3+401	3+424	23	2.8	2.8	10.7
138	3+424	3+451	27	2.8	2.8	11.8
139	3+451	3+474	23	2.8	2.8	11.2
140	3+474	3+498	24	2.8	2.8	10.7
141	3+498	3+522	24	2.8	2.8	11.3
142	3+522	3+552	30	2.8	2.8	11.3
143	3+552	3+572	20	2.8	2.8	11.4



Sr.	Sr. Design Chai		Length	Existing C	arriageway	Existing RoW
No.	From	То	(Mtr)	Left	Right	(Mtr)
144	3+572	3+598	26	2.8	2.8	12.2
145	3+598	3+622	24	2.8	2.8	12
146	3+622	3+648	26	2.8	2.8	13.4
147	3+648	3+672	24	2.8	2.8	11.5
148	3+672	3+702	30	2.8	2.8	11.6
149	3+702	3+722	20	2.8	2.8	11
150	3+722	3+748	26	2.8	2.8	11.6
151	3+748	3+772	24	2.8	2.8	11
152	3+772	3+797	25	2.8	2.8	12.2
153	3+797	3+822	25	2.8	2.8	12.3
154	3+822	3+848	26	2.8	2.8	9.9
155	3+848	3+872	24	2.8	2.8	9.9
156	3+872	3+898	26	2.8	2.8	7.1
157	3+898	3+922	24	2.8	2.8	11.5
158	3+922	3+948	26	2.8	2.8	12.9
159	3+948	3+972	24	2.8	2.8	9.1
160	3+972	3+998	26	2.8	2.8	9.6
161	3+998	4+022	24	2.8	2.8	7.1
162	4+022	4+048	26	2.8	2.8	11.7
163	4+048	4+072	24	2.8	2.8	10.7
164	4+072	4+098	26	2.8	2.8	11.1
165	4+098	4+122	24	2.7	2.7	10.2
166	4+122	4+148	26	2.7	2.7	10.2
167	4+148	4+172	24	2.7	2.7	10.7
168	4+172	4+198	26	2.7	2.7	10.9
169	4+198	4+222	24	2.7	2.7	11.1
170	4+222	4+248	26	2.7	2.7	11.6
171	4+248	4+272	24	2.7	2.7	10.3
172	4+272	4+298	26	2.7	2.7	8.6
173	4+298	4+322	24	2.8	2.8	10
174	4+322	4+348	26	2.8	2.8	10.5
175	4+348	4+372	24	2.8	2.8	10.1
176	4+372	4+398	26	2.8	2.8	10.3
177	4+398	4+422	24	2.8	2.8	9
178	4+422	4+448	26	2.8	2.8	8.3
179	4+448	4+472	24	2.8	2.8	10
180	4+472	4+498	26	2.8	2.8	11.5
181	4+498	4+522	24	2.8	2.8	11.1
182	4+522	4+548	26	2.8	2.8	10.8
183	4+548	4+572	24	2.8	2.8	11
184	4+572	4+598	26	2.8	2.8	11.4
185	4+598	4+622	24	2.8	2.8	11.8
186	4+622	4+648	26	2.8	2.8	12.2
187	4+648	4+672	24	2.8	2.8	12.5
188	4+672	4+698	26	2.8	2.8	9.9
189	4+698	4+722	24	2.8	2.8	9.4
190	4+722	4+753	31	2.8	2.8	10.4
191	4+753	4+770	17	2.8	2.8	11.9



Sr. Design	Design C	hainage	Length	Existing Carriageway		Existing RoW
No.	From	То	(Mtr)	Left	Right	(Mtr)
192	4+770	4+792	22	2.8	2.8	10.7
193	4+792	4+818	26	2.8	2.8	10.4
194	4+818	4+841	23	2.8	2.8	9.9
195	4+841	4+867	26	2.8	2.8	9.8
196	4+867	4+901	34	2.8	2.8	10.6
197	4+901	4+918	17	2.8	2.8	12.9
198	4+918	4+941	23	2.8	2.8	12.1
199	4+941	4+967	26	2.8	2.8	12.7
200	4+967	5+001	34	2.8	2.8	11.7
201	5+001	5+017	16	2.7	2.7	11.6
202	5+017	5+056	39	2.7	2.7	11
203	5+056	5+067	11	2.7	2.7	9
204	5+067	5+087	20	2.7	2.7	9.8
205	5+087	5+110	23	2.7	2.7	10.8
206	5+110	5+136	26	2.7	2.7	11.7
207	5+136	5+161	25	2.7	2.7	12.8
208	5+161	5+187	26	2.7	2.7	13.4
209	5+187	5+211	24	2.7	2.7	13.8
210	5+211	5+236	25	2.7	2.7	14.2
211	5+236	5+261	25	2.7	2.7	13
212	5+261	5+287	26	2.7	2.7	10.7
213	5+287	5+311	24	2.7	2.7	11.2
214	5+311	5+336	25	2.8	2.8	12.2
215	5+336	3+361	25	2.8	2.8	12.8
216	3+361	5+387	26	2.8	2.8	11.9
217	5+387	5+411	25	2.8	2.8	9.5
218	5+411	5+436	25	2.8	2.8	8.7
219	5+436	5+461	25	2.8	2.8	10.4
220	5+461	5+487	26	2.8	2.8	10
221	5+487	5+510	24	2.8	2.8	10.2
222	5+510	5+555	45	2.8	2.8	10.8
223	5+555	5+560	5	2.8	2.8	10
224	5+560	5+585	25	2.8	2.8	10.7
225	5+585	5+610	25	2.8	2.8	13.2
226	5+610	5+635	25	2.7	2.7	12.4
227	5+635	5+660	25	2.7	2.7	9
228	5+660	5+685	25	2.7	2.7	9
229	5+685	5+708	23	2.7	2.7	9.2
230	5+708	5+735	27	2.8	2.8	9
231	5+735	5+757	22	2.8	2.8	10.4
232	5+757	5+785	28	2.8	2.8	11.4
233	5+785	5+806	21	2.8	2.8	11.6
234	5+806	5+835	29	2.8	2.8	12.2
235	5+835	6+857	22	2.8	2.8	10.9
236	6+857	5+885	2	2.8	2.8	10.8
237	5+885	5+906	25	2.8	2.8	10.9
238	5+906	5+935	25	2.7	2.7	10.5
239	5+935	5+957	25	2.7	2.7	8.4



Sr. Design		Chainage	Length	Existing Carriageway		Existing RoW
No.	From	То	(Mtr)	Left	Right	(Mtr)
240	5+957	5+985	25	2.7	2.7	9.2
241	5+985	5+608	25	2.7	2.7	8.8
242	5+608	6+035	25	2.6	2.6	7.9
243	6+035	6+057	25	2.6	2.6	8
244	6+057	6+085	25	2.6	2.6	6.8
245	6+085	6+108	25	2.6	2.6	6.7
246	6+108	6+135	25	2.7	2.7	7.1
247	6+135	6+157	25	2.7	2.7	8
248	6+157	6+185	25	2.7	2.7	7.8
249	6+185	6+208	25	2.7	2.7	8.3
250	6+208	6+235	25	2.8	2.8	9.7
251	6+235	6+257	25	2.8	2.8	9.4
252	6+257	6+285	25	2.8	2.8	9.7
253	6+285	6+308	25	2.8	2.8	11.1
254	6+308	6+335	25	2.9	2.9	9
255	6+335	6+357	25	2.9	2.9	9
256	6+357	6+385	25	2.9	2.9	9.1
257	6+385	6+408	25	2.9	2.9	9.5
258	6+408	6+435	25	2.7	2.7	11.2
259	6+435	6+457	25	2.7	2.7	9.8
260	6+457	6+485	25	2.7	2.7	7.9
261	6+485	6+508	25	2.7	2.7	6.6
262	6+508	6+535	25	2.6	2.6	8.4
263	6+535	6+557	25	2.6	2.6	10.4
264	6+557	6+585	25	2.6	2.6	10.5
265	6+585	6+608	25	2.6	2.6	10.5
266	6+608	6+635	25	2.7	2.7	9
267	6+635	6+657	25	2.7	2.7	10.2
268	6+657	6+690	25	2.7	2.7	11
269	6+690	6+708	25	2.7	2.7	10.8
270	6+708	6+731	25	2.8	2.8	6.5
271	6+731	6+757	25	2.8	2.8	12
272	6+757	6+781	25	2.8	2.8	10.4
273	6+781	6+807	25	2.8	2.8	9.2
274	6+807	6+831	25	2.9	2.9	10.7
275	6+831	8+857	25	2.9	2.9	9.1
276	8+857	6+881	25	2.9	2.9	8.3
277	6+881	6+907	25	2.9	2.9	9.4
278	6+907	6+931	25	2.6	2.6	9.4
279	6+931	6+957	25	2.6	2.6	8.9
280	6+957	7+982	25	2.6	2.6	13
281	7+982	7+007	25	2.6	2.6	8.3
282	7+007	7+032	25	2.8	2.8	8.7
283	7+032	7+057	25	2.8	2.8	7.4
284	7+057	7+082	25	2.8	2.8	7.5
285	7+082	7+107	25	2.8	2.8	6.5
286	7+107	7+031	25	2.7	2.7	8.5
287	7+031	7+157	25	2.7	2.7	7.7



Sr. Design		hainage	Length	Existing Carriageway		Existing RoW
No.	From	To	(Mtr)	Left	Right	(Mtr)
288	7+157	7+181	25	2.7	2.7	10
289	7+181	7+207	25	2.7	2.7	9.6
290	7+207	7+231	25	2.8	2.8	9.1
291	7+231	7+257	25	2.8	2.8	8.6
292	7+257	7+281	25	2.8	2.8	8.6
293	7+281	7+307	25	2.8	2.8	8.5
294	7+307	7+331	25	2.6	2.6	8.2
295	7+331	7+357	25	2.6	2.6	9.6
296	7+357	7+381	25	2.6	2.6	10.9
297	7+381	7+408	25	2.6	2.6	13.2
298	7+408	7+431	25	2.6	2.6	12.9
299	7+431	7+407	25	2.6	2.6	11.8
300	7+407	7+481	25	2.6	2.6	10.8
301	7+481	7+507	25	2.6	2.6	6.8
302	7+507	7+531	25	2.6	2.6	8.3
303	7+531	7+557	25	2.6	2.6	7.5
304	7+557	7+581	25	2.6	2.6	11.1
305	7+581	7+608	25	2.6	2.6	11.3
306	7+608	7+631	25	2.7	2.7	10.9
307	7+631	7+657	25	2.7	2.7	11.1
308	7+657	7+681	25	2.7	2.7	10.8
309	7+681	7+707	25	2.7	2.7	11.1
310	7+707	7+732	25	2.7	2.7	10.1
311	7+732	7+757	25	2.7	2.7	14.4
312	7+757	7+782	25	2.7	2.7	13.8
313	7+782	7+808	25	2.7	2.7	11.6
314	7+808	7+832	25	2.8	2.8	11.6
315	7+832	7+857	25	2.8	2.8	12.4
316	7+857	7+882	25	2.8	2.8	12.5
317	7+882	7+909	25	2.8	2.8	13.4
318	7+909	7+933	25	2.8	2.8	12.1
319	7+933	7+960	25	2.8	2.8	8.1
320	7+960	7+983	25	2.8	2.8	7.2
321	7+983	8+009	25	2.8	2.8	9.4
322	8+009	8+033	25	2.9	2.9	10.1
323	8+033	8+058	25	2.9	2.9	10.6
324	8+058	8+083	25	2.9	2.9	8.6
325	8+083	8+108	25	2.9	2.9	8.2
326	8+108	8+133	25	2.9	2.9	8.7
327	8+133	8+160	25	2.9	2.9	11.8
328	8+160	8+183	25	2.9	2.9	11.2
329	8+183	8+208	25	2.9	2.9	7.9
330	8+208	8+233	25	2.9	2.9	7.9
331	8+233	8+258	25	2.9	2.9	8.5
332	8+258	8+283	25	2.9	2.9	8.2
333	8+283	8+308	25	2.9	2.9	13.7
334	8+308	8+333	25	2.6	2.6	11.5
335	8+333	8+358	25	2.6	2.6	6.2



Sr.	Sr. Design Chain		Length	Existing C	arriageway	Existing RoW
No.	From	To	(Mtr)	Left	Right	(Mtr)
336	8+358	8+383	25	2.6	2.6	11.9
337	8+383	8+408	25	2.6	2.6	11.3
338	8+408	8+433	25	2.6	2.6	10.6
339	8+433	8+458	25	2.6	2.6	10.3
340	8+458	8+483	25	2.6	2.6	10.3
341	8+483	8+507	25	2.6	2.6	10.2
342	8+507	8+533	25	2.6	2.6	8.4
343	8+533	8+557	25	2.6	2.6	8.7
344	8+557	8+581	25	2.6	2.6	10.2
345	8+581	8+607	25	2.6	2.6	10.8
346	8+607	8+631	25	2.7	2.7	9
347	8+631	8+657	25	2.7	2.7	10.4
348	8+657	8+681	25	2.7	2.7	10.9
349	8+681	8+707	25	2.7	2.7	8.9
350	8+707	8+731	25	2.8	2.8	9.2
351	8+731	8+757	25	2.8	2.8	9.7
352	8+757	8+781	25	2.8	2.8	10.2
353	8+781	8+807	25	2.8	2.8	14.5
354	8+807	8+833	25	2.8	2.8	15.1
355	8+833	8+857	25	2.8	2.8	13.9
356	8+857	8+881	25	2.8	2.8	12.3
357	8+881	8+907	25	2.8	2.8	11.2
358	8+907	8+931	25	2.8	2.8	10.7
359	8+931	8+957	25	2.8	2.8	10.4
360	8+957	8+981	25	2.8	2.8	11.5
361	8+981	9+008	25	2.8	2.8	12.2
362	9+008	9+031	25	2.7	2.7	12.3
363	9+031	9+057	25	2.7	2.7	13.8
364	9+057	9+081	25	2.7	2.7	13.9
365	9+081	9+107	25	2.7	2.7	11.4
366	9+107	9+131	25	2.7	2.7	12.8
367	9+131	9+157	25	2.7	2.7	10.9
368	9+157	9+181	25	2.7	2.7	9.1
369	9+181	9+207	25	2.7	2.7	7.7
370	9+207	9+231	25	2.7	2.7	8.5
371	9+231	9+257	25	2.7	2.7	8.1
372	9+257	9+281	25	2.7	2.7	9
373	9+281	9+307	25	2.7	2.7	9.1
374	9+307	9+331	25	2.8	2.8	8.4
375	9+331	9+357	25	2.8	2.8	10.2
376	9+357	9+381	25	2.8	2.8	11.6
377	9+381	9+407	25	2.8	2.8	12.5
378	9+407	9+431	25	2.9	2.9	12.2
379	9+431	9+457	25	2.9	2.9	12.6
380	9+457	9+481	25	2.9	2.9	13.4
381	9+481	9+507	25	2.9	2.9	13.3
382	9+507	9+531	25	2.9	2.9	14.2
383	9+531	9+557	25	2.9	2.9	14.2



Sr. Design C		hainage	Length	Existing Carriageway		Existing RoW
No.	From	To	(Mtr)	Left	Right	(Mtr)
384	9+557	9+581	25	2.9	2.9	14.2
385	9+581	9+607	25	2.9	2.9	9.1
386	9+607	9+631	25	2.6	2.6	10.1
387	9+631	9+657	25	2.6	2.6	11.3
388	9+657	9+681	25	2.6	2.6	13.1
389	9+681	9+707	25	2.6	2.6	11.5
390	9+707	9+731	25	2.6	2.6	11.4
391	9+731	9+757	25	2.6	2.6	11.6
392	9+757	9+781	25	2.6	2.6	12.8
393	9+781	9+807	25	2.6	2.6	11.6
394	9+807	9+831	25	2.7	2.7	11.6
395	9+831	9+857	25	2.7	2.7	12.1
396	9+857	9+881	25	2.7	2.7	11.7
397	9+881	9+907	25	2.7	2.7	11.3
398	9+907	9+930	25	2.8	2.8	12
399	9+930	9+957	25	2.8	2.8	11.6
400	9+957	9+980	25	2.8	2.8	11.5
401	9+980	10+006	25	2.8	2.8	11
402	10+006	10+030	25	2.6	2.6	10.6
403	10+030	10+056	25	2.6	2.6	12
404	10+056	10+080	25	2.6	2.6	10.4
405	10+080	10+104	25	2.6	2.6	10.9
406	10+104	10+130	25	2.8	2.8	11.5
407	10+130	10+154	25	2.8	2.8	12.2
408	10+154	10+180	25	2.8	2.8	9.5
409	10+180	10+204	25	2.8	2.8	10.3
410	10+204	10+230	25	2.6	2.6	11
411	10+230	10+254	25	2.6	2.6	10
412	10+254	10+280	25	2.6	2.6	9.1
413	10+280	10+304	25	2.6	2.6	11
414	10+304	10+330	25	2.8	2.8	11.9
415	10+330	10+354	25	2.8	2.8	12.4
416	10+354	10+380	25	2.8	2.8	12.4
417	10+380	10+404	25	2.8	2.8	11.1
418	10+404	10+430	25	2.7	2.7	11.2
419	10+430	10+454	25	2.7	2.7	11.3
420	10+454	10+480	25	2.7	2.7	11.1
421	10+480	10+504	25	2.7	2.7	11.2
422	10+504	10+530	25	2.8	2.8	10.2
423	10+530	10+554	25	2.8	2.8	9.5
424	10+554	10+580	25	2.8	2.8	11
425	10+580	10+604	25	2.8	2.8	9.9
426	10+604	10+630	25	2.6	2.6	10.2
427	10+630	10+654	25	2.6	2.6	11.1
428	10+654	10+680	25	2.6	2.6	12.1
429	10+680	10+704	25			13.7
430	10+704	10+730	25	2.7	2.7	10.7
431	10+730	10+754	25	2.7	2.7	10.8



Sr.	Design C	hainage	Length	Existing Carriageway		Existing RoW
No.	From	То	(Mtr)	Left	Right	(Mtr)
432	10+754	10+780	25	2.7	2.7	11.9
433	10+780	10+804	25	2.7	2.7	11.3
434	10+804	10+830	25	2.8	2.8	12.3
435	10+830	10+854	25	2.8	2.8	11.6
436	10+854	10+880	25	2.8	2.8	12.2
437	10+880	10+904	25	2.8	2.8	13.3
438	10+904	10+930	25	2.9	2.9	13.6
439	10+930	10+954	25	2.9	2.9	13.6
440	10+954	10+981	25	2.9	2.9	9.8
441	10+981	11+003	25	2.9	2.9	13.5
442	11+003	11+031	25	2.6	2.6	13.5
443	11+031	11+053	25	2.6	2.6	11.7
444	11+053	11+081	25	2.6	2.6	11.2
445	11+081	11+103	25	2.6	2.6	10.7
446	11+103	11+128	25	2.7	2.7	11.3
447	11+128	11+153	25	2.7	2.7	12
448	11+153	11+177	25	2.7	2.7	13.2
449	11+177	11+203	25	2.7	2.7	13.8
450	11+203	11+227	25	2.5	2.5	13.3
451	11+227	11+253	25	2.5	2.5	11.7
452	11+253	11+277	25	2.5	2.5	10.8
453	11+277	11+303	25	2.5	2.5	10.9
454	11+303	11+327	25	2.5	2.5	11.8
455	11+327	11+353	25	2.5	2.5	10.4
456	11+353	11+377	25	2.5	2.5	9.2
457	11+377	11+403	25	2.5	2.5	8.1
458	11+403	11+427	25	2.7	2.7	9
459	11+427	11+453	25	2.7	2.7	9.8
460	11+453	11+477	25	2.7	2.7	9.7
461	11+477	11+503	25	2.7	2.7	9.8
462	11+503	11+527	25	2.7	2.7	10.2
463	11+527	11+553	25	2.7	2.7	9.7
464	11+553	11+577	25	2.7	2.7	11.5
465	11+577	11+603	25	2.7	2.7	9.5
466	11+603	11+627	25	2.8	2.8	8.2
467	11+627	11+653	25	2.8	2.8	8.9
468	11+653	11+677	25	2.8	2.8	9.8
469	11+677	11+702	25	2.8	2.8	10.3
470	11+702	11+727	25	2.7	2.7	10.6
471	11+727	11+752	25	2.7	2.7	10.3
472	11+752	11+777	25	2.7	2.7	9.4
473	11+777	11+802	25	2.7	2.7	9.2
474	11+802	11+827	25	2.3	2.3	10.5
475	11+827	11+852	25	2.3	2.3	10.9
476	11+852	11+877	25	2.3	2.3	14.7
477	11+877	11+902	25	2.3	2.3	11.9
478	11+902	11+927	25	2.3	2.3	12.6
479	11+927	11+952	25	2.3	2.3	6.3



Sr.	Design C	hainage	Length	Existing C	Carriageway	Existing RoW
No.	From	То	(Mtr)	Left	Right	(Mtr)
480	11+952	11+975	25	2.3	2.3	9.9
481	11+975	12+002	25	2.3	2.3	10.4
482	12+002	12+025	25	2.6	2.6	8.6
483	12+025	12+050	25	2.6	2.6	13.5
484	12+050	12+075	25	2.6	2.6	11.3
485	12+075	12+100	25	2.6	2.6	11
486	12+100	12+125	25	2.6	2.6	11.5
487	12+125	12+150	25	2.6	2.6	12.9
488	12+150	12+175	25	2.6	2.6	11.5
489	12+175	12+200	25	2.6	2.6	10.1
490	12+200	12+225	25	2.5	2.5	12.1
491	12+225	12+250	25	2.5	2.5	12.7
492	12+250	12+275	25	2.5	2.5	12
493	12+275	12+300	25	2.5	2.5	12.8
494	12+300	12+323	25	2.2	2.2	5.7
495	12+323	12+348	25	2.2	2.2	21.3
496	12+348	12+372	25	2.2	2.2	21.8
497	12+372	12+402	25	2.2	2.2	20.1
498	12+402	12+422	25	2.6	2.6	19.3
499	12+422	12+448	25	2.6	2.6	18.1
500	12+448	12+472	25	2.6	2.6	14.1
501	12+472	12+502	25	2.6	2.6	15.2
502	12+502	12+522	25	2.6	2.6	15.1
503	12+522	12+548	25	2.6	2.6	15.2
504	12+548	12+572	25	2.6	2.6	14.1
505	12+572	12+602	25	2.6	2.6	15.5
506	12+602	12+622	25	2.6	2.6	12.6
507	12+622	12+648	25	2.6	2.6	9.2
508	12+648	12+672	25	2.6	2.6	10.3
509	12+672	12+702	25	2.6	2.6	14.4
510	12+702	12+722	25	2.6	2.6	17.5
511	12+722	12+748	25	2.6	2.6	16.3
512	12+748	12+772	25	2.6	2.6	14.7
513	12+772	12+802	25	2.6	2.6	14.4
514	12+802	12+822	25	2.6	2.6	17.8
515	12+822	12+902	25	2.6	2.6	20.9
516	12+902	12+872	25	2.7	2.7	20
517	12+872	12+898	25	2.7	2.7	21.2
518	12+898	12+922	25	2.7	2.7	22.4
519	12+922	12+948	25	2.7	2.7	22.5
520	12+948	12+972	25	2.7	2.7	19.9
521	12+972	12+998	25	2.7	2.7	18.6
522	12+998	13+022	25	2.8	2.8	18.6
523	13+022	13+048	25	2.8	2.8	19.6
524	13+048	13+072	25	2.8	2.8	19.7
525	13+072	13+098	25	2.8	2.8	18.7
526	13+098	13+122	25	2.8	2.8	19.5
527	13+122	13+148	25	2.8	2.8	19.9



Sr.	Design C	hainage	Length	Existing C	arriageway	Existing RoW
No.	From	To	(Mtr)	Left	Right	(Mtr)
528	13+148	13+172	25	2.8	2.8	20
529	13+172	13+198	25	2.8	2.8	19.4
530	13+198	13+222	25	2.8	2.8	19.2
531	13+222	13+248	25	2.8	2.8	19.7
532	13+248	13+272	25	2.8	2.8	9.7
533	13+272	13+298	25	2.8	2.8	9
534	13+298	13+322	25	2.7	2.7	7.3
535	13+322	13+348	25	2.7	2.7	8.2
536	13+348	13+372	25	2.7	2.7	9.6
537	13+372	13+398	25	2.7	2.7	9
538	13+398	13+422	25	2.7	2.7	11.7
539	13+422	13+448	25	2.7	2.7	11
540	13+448	13+472	25	2.7	2.7	14.1
541	13+472	13+498	25	2.7	2.7	13.7
542	13+498	13+522	25	2.7	2.7	12.6
543	13+522	13+548	25	2.7	2.7	13.7
544	13+548	13+572	25	2.7	2.7	14
545	13+572	13+598	25	2.7	2.7	14.1
546	13+598	13+622	25	2.7	2.7	13.6
547	13+622	13+648	25	2.7	2.7	12.3
548	13+648	13+672	25	2.7	2.7	12.2
549	13+672	13+698	25	2.7	2.7	12.4
550	13+698	13+722	25	2.7	2.7	11.4
551	13+722	13+748	25	2.7	2.7	13.2
552	13+748	13+772	25	2.7	2.7	12.5
553	13+772	13+798	25	2.7	2.7	13.2
554	13+798	13+822	25	2.7	2.7	13.8
555	13+822	13+848	25	2.7	2.7	12.7
556	13+848	13+872	25	2.7	2.7	13.3
557	13+872	13+898	25	2.7	2.7	10.5
558	13+898	13+922	25	2.7	2.7	10.2
559	13+922	13+948	25	2.7	2.7	10.6
560	13+948	13+972	25	2.7	2.7	11.7
561	13+972	13+998	25	2.7	2.7	10.5
562	13+998	14+022	25	2.7	2.7	11
563	14+022	14+048	25	2.7	2.7	11.7
564	14+048	14+072	25	2.7	2.7	10.8
565	14+072	14+098	25	2.7	2.7	11
566	14+098	14+122	25	2.7	2.7	11.4
567	14+122	14+148	25	2.7	2.7	10.8
568	14+148	14+172	25	2.7	2.7	10.2
569	14+172	14+198	25	2.7	2.7	11.2
570	14+198	14+222	25	2.7	2.7	11.5
571	14+222	14+248	25	2.7	2.7	10.1
572	14+248	14+272	25	2.7	2.7	10.1
573	14+272	14+298	25	2.7	2.7	10
574	14+298	14+322	25	2.7	2.7	11.8
575	14+322	14+348	25	2.7	2.7	11.1



Sr.	Design C	hainage	Length	Existing Ca	arriageway	Existing RoW
No.	From	To	(Mtr)	Left	Right	(Mtr)
576	14+348	14+372	25	2.7	2.7	10.8
577	14+372	14+398	25	2.7	2.7	8.8
578	14+398	14+422	25	2.8	2.8	16.5
579	14+422	14+448	25	2.8	2.8	17.8
580	14+448	14+472	25	2.8	2.8	19.4
581	14+472	14+498	25	2.8	2.8	20.2
582	14+498	14+522	25	2.8	2.8	20.3
583	14+522	14+548	25	2.8	2.8	22.3
584	14+548	14+572	25	2.8	2.8	21.6
585	14+572	14+598	25	2.8	2.8	21.1
586	14+598	14+622	25	2.8	2.8	21.2
587	14+622	14+648	25	2.8	2.8	13.3
588	14+648	14+672	25	2.8	2.8	12.4
589	14+672	14+698	25	2.8	2.8	23.6
590	14+698	14+722	25	2.8	2.8	22.3
591	14+722	14+748	25	2.8	2.8	21.1
592	14+748	14+772	25	2.8	2.8	19.4
593	14+772	14+798	25	2.8	2.8	18.8
594	14+798	14+822	25	2.8	2.8	19
595	14+822	14+848	25	2.8	2.8	18.7
596	14+848	14+872	25	2.8	2.8	17.6
597	14+872	14+898	25	2.8	2.8	19.7
598	14+898	14+922	25	2.8	2.8	19.3
599	14+922	14+948	25	2.8	2.8	19.1
600	14+948	14+972	25	2.8	2.8	19.7
601	14+972	14+998	25	2.8	2.8	18.7
602	14+998	15+022	25	2.8	2.8	10.4
603	15+022	15+048	25	2.8	2.8	12.7
604	15+048	15+072	25	2.8	2.8	11.2
605	15+072	15+098	25	2.8	2.8	9.9
606	15+098	15+122	25	4.4	4.4	9
607	15+122	15+148	25	4.4	4.4	9.8
608	15+148	15+172	25	4.4	4.4	10.3
609	15+172	15+198	25	4.4	4.4	11.3
610	15+198	15+222	25	4.4	4.4	11.1
611	15+222	15+248	25	4.4	4.4	10.4
612	15+248	15+298	25	4.4	4.4	9.6
613	15+298	15+298	25	4.4	4.4	8.9
614	15+298	15+322	25	4.4	4.4	9.9
615	15+322	15+348	25	4.4	4.4	9.8
616	15+348	15+372	25	4.4	4.4	8.9
617	15+372	15+398	25	4.4	4.4	7.9
618	15+398	15+422	25	4.4	4.4	7
619	15+422	15+448	25	4.4	4.4	7.7
620	15+448	15+472	25	4.4	4.4	6.8
621	15+472	15+498	25	4.4	4.4	8.3
622	15+498	15+522	25	4.4	4.4	8.5
623	15+522	15+548	25	4.4	4.4	8.8



No. Image: Constraint of the second sec	From 15+548 15+572 15+598 15+622	To 15+572 15+598	(Mtr) 25	Left	Right	(Mtr)
625 626 627 628 629 630	15+572 15+598		25			
626 627 628 629 630	15+598	15+598		4.4	4.4	8.9
627 628 629 630			25	4.4	4.4	8
628 629 630	15+622	15+622	25	4.5	4.5	7.9
629 630		15+748	25	4.5	4.5	9
630	15+748	15+798	25	4.5	4.5	8.8
	15+798	15+798	25	4.5	4.5	8.4
	15+798	15+722	25	4.5	4.5	8.6
631	15+722	15+848	25	4.5	4.5	10.2
632	15+848	15+848	25	4.5	4.5	10.8
633	15+848	15+848	25	4.5	4.5	9.8
634	15+848	15+822	25	4.5	4.5	9.2
635	15+822	15+948	25	4.5	4.5	9
636	15+948	15+872	25	4.5	4.5	7.9
637	15+872	15+948	25	4.5	4.5	9
638	15+948	15+922	25	4.5	4.5	9
639	15+922	16+048	25	4.5	4.5	8.7
640	16+048	15+972	25	4.5	4.5	8.8
641	15+972	15+998	25	4.5	4.5	9
642	15+998	16+022	25	2.7	2.7	7.9
643	16+022	16+048	25	2.7	2.7	7.5
644	16+048	16+072	25	2.7	2.7	8.6
645	16+072	16+098	25	2.7	2.7	9.5
646	16+098	16+122	25	2.8	2.8	9.8
647	16+122	16+148	25	2.8	2.8	9.3
648	16+148	16+172	25	2.8	2.8	9.5
649	16+172	16+198	25	2.8	2.8	9.6
650	16+198	16+222	25	2.8	2.8	7.1
651	16+222	16+248	25	2.8	2.8	7.6
652	16+248	16+272	25	2.8	2.8	7.9
653	16+272	16+298	25	2.8	2.8	8.7
654	16+298	16+322	25	2.8	2.8	8.4
655	16+322	16+348	25	2.8	2.8	7.8
656	16+348	16+372	25	2.8	2.8	7.5
657	16+372	16+398	25	2.8	2.8	7.1
658	16+398	16+422	25	2.8	2.8	6
659	16+422	16+448	25	2.8	2.8	7.4
660	16+448	16+472	25	2.8	2.8	7.3
661	16+472	16+498	25	2.8	2.8	11.4
662	16+498	16+522	25	2.8	2.8	10.3
663	16+522	16+548	25	2.8	2.8	9.4
664	16+548	16+572	25	2.8	2.8	9.6
665	16+572	16+598	25	2.8	2.8	10.2
666	16+598	16+622	25	3.05	3.05	14.2
667	16+622	16+648	25	3.05	3.05	13.3
668	16+648	16+672	25	3.05	3.05	10.7
669	16+672	16+698	25	3.05	3.05	9.7
670	16+698	16+722	25	2.6	2.6	13
671	16+722	16+748	25	2.6	2.6	13.4



Sr.	Design C	hainage	Length	Existing C	arriageway	Existing RoW
No.	From	To	(Mtr)	Left	Right	(Mtr)
672	16+748	16+772	25	2.6	2.6	12.2
673	16+772	16+798	25	2.6	2.6	12.8
674	16+798	16+822	25	2.6	2.6	12.6
675	16+822	16+848	25	2.6	2.6	12.5
676	16+848	16+872	25	2.6	2.6	11.5
677	16+872	16+898	25	2.6	2.6	10.4
678	16+898	16+922	25	2.6	2.6	10.9
679	16+922	17+948	25	2.6	2.6	12.5
680	17+948	16+972	25	2.6	2.6	10.9
681	16+972	16+998	25	2.6	2.6	9.7
682	16+998	17+022	25	2.7	2.7	9.4
683	17+022	17+048	25	2.7	2.7	9.3
684	17+048	17+072	25	2.7	2.7	9.2
685	17+072	17+098	25	2.7	2.7	8.2
686	17+098	17+122	25	2.7	2.7	8.8
687	17+122	17+148	25	2.7	2.7	9.6
688	17+148	17+172	25	2.7	2.7	10.2
689	17+172	17+198	25	2.7	2.7	10.8
690	17+198	17+222	25	2.7	2.7	9.1
691	17+222	17+248	25	2.7	2.7	10.1
692	17+248	17+272	25	2.7	2.7	9.7
693	17+272	17+298	25	2.7	2.7	8.5
694	17+298	17+322	25	2.7	2.7	8.6
695	17+322	17+348	25	2.7	2.7	8.4
696	17+348	17+372	25	2.7	2.7	8.1
697	17+372	17+398	25	2.7	2.7	8.5
698	17+398	17+422	25	2.7	2.7	9.3
699	17+422	17+448	25	2.7	2.7	7.4
700	17+448	17+472	25	2.7	2.7	7.7
701	17+472	17+498	25	2.7	2.7	7.1
702	17+498	17+522	25	2.7	2.7	8.6
703	17+522	17+548	25	2.7	2.7	9.2
704	17+548	17+572	25	2.7	2.7	8.3
705	17+572	17+598	25	2.7	2.7	6.9
706	17+598	17+622	25	2.7	2.7	7.5
707	17+622	17+648	25	2.7	2.7	8.1
708	17+648	17+672	25	2.7	2.7	8.6
709	17+672	17+698	25	2.7	2.7	11.3
710	17+698	17+722	25	2.7	2.7	11.2
711	17+722	17+748	25	2.7	2.7	11.6
712	17+748	17+772	25	2.7	2.7	13.7
713	17+772	17+798	25	2.7	2.7	11.1
714	17+798	17+822	25	2.8	2.8	9.1
715	17+822	17+848	25	2.8	2.8	11.1
716	17+848	17+870	25	2.8	2.8	10.1
717	17+870	17+898	25	2.8	2.8	9
718	17+898	17+920	25	2.8	2.8	10.1
719	17+920	17+948	25	2.8	2.8	11



Sr.	Design C	hainage	Length	Existing Ca	arriageway	Existing RoW
No.	From	То	(Mtr)	Left	Right	(Mtr)
720	17+948	17+970	25	2.8	2.8	10.7
721	17+970	17+998	25	2.8	2.8	11.1
722	17+998	18+020	25	2.8	2.8	12.3
723	18+020	18+048	25	2.8	2.8	13.7
724	18+048	18+070	25	2.8	2.8	13.9
725	18+070	18+098	25	2.8	2.8	11.5
726	18+098	18+120	25	2.7	2.7	11.8
727	18+120	18+148	25	2.7	2.7	11.5
728	18+148	18+170	25	2.7	2.7	16.4
729	18+170	18+198	25	2.7	2.7	16.4
730	18+198	18+220	25	2.7	2.7	18.3
731	18+220	18+248	25	2.7	2.7	18.3
732	18+248	18+270	25	2.7	2.7	17.7
733	18+270	18+298	25	2.7	2.7	17.9
734	18+298	18+320	25	2.7	2.7	18.3
735	18+320	18+348	25	2.7	2.7	18.8
736	18+348	18+370	25	2.7	2.7	18.3
737	18+370	18+398	25	2.7	2.7	17.9
738	18+398	18+420	25	2.7	2.7	18.6
739	18+420	18+448	25	2.7	2.7	18.9
740	18+448	18+416	25	2.7	2.7	18.7
		Total	18416			



Annexure 2

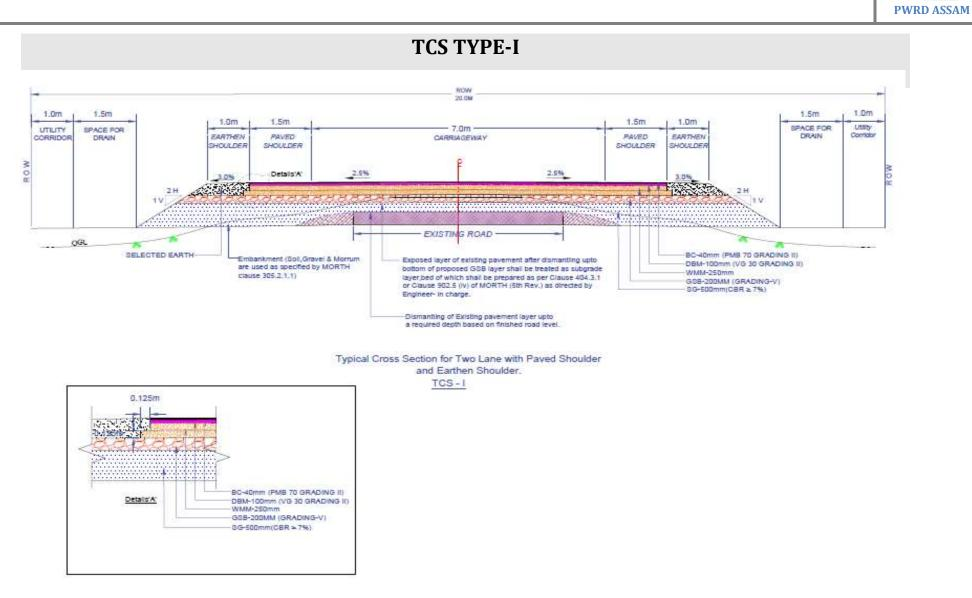
Typical Cross Sections



Sr. No.	Chai	nage	Length (m)	Propos ed Road Type	Car	sting riage Vay	Carri	ageway		ived ulder		then ulder	-	dian/ mess	Foot	ain/ tpath drain		ility ridor	Lane	rking e/ side valk	Type of TCS
	From	То		туре	Left	Right	Left	Right	Left	Right	Left	Right	Left	Right	Left	Right	Left	Right	Left	Right	
1	0+000	0+200	200	Flexible	3.5	3.5	3.5	3.5	1.5	1.5	-	-	-	-	1.5	1.5	1	1	-	2.5	V
2	0+200	0+300	100	Flexible	4.7	4.7	3.5	3.5	1.5	1.5	-	-	-	-	1.5	1.5	1	1	-	2.5	V
3	0+300	0+500	200	Flexible	3.6	3.6	3.5	3.5	1.5	1.5	-	-	-	-	1.5	1.5	1	1	-	2.5	V
4	0+500	0+700	200	Flexible	3.5	3.5	3.5	3.5	1.5	1.5	-	-	-	-	1.5	1.5	1	1	-	2.5	V
5	0+700	1+600	900	Flexible	3.7	3.7	3.5	3.5	1.5	1.5	-	-	-	-	1.5	1.5	1	1	-	2.5	V
6	1+600	2+500	900	Flexible	3.4	3.4	3.5	3.5	1.5	1.5	-	-	-	-	1.5	1.5	1	1	-	2.5	V
7	2+500	2+700	200	Flexible	3.4	3.4	3.5	3.5	1.5	1.5	-	-	-	-	1.5	1.5	1	1	-	-	II
8	2+700	4+100	1400	Flexible	2.8	2.8	3.5	3.5	1.5	1.5	-	-	-	-	1.5	1.5	1	1	-	-	II
9	4+100	4+300	200	Flexible	2.7	2.7	3.5	3.5	1.5	1.5	-	-	-	-	1.5	1.5	1	1	-	-	II
10	4+300	4+500	200	Flexible	2.8	2.8	3.5	3.5	1.5	1.5	-	-	-	-	1.5	1.5	1	1	-	-	II
11	4+500	5+050	550	Flexible	2.8	2.8	3.5	3.5	1.5	1.5	1	1	-	-	1.5	1.5	1	1	-	-	Ι
12	5+050	5+300	250	Flexible	2.7	2.7	3.5	3.5	1.5	1.5	1	1	-	-	1.5	1.5	1	1	-	-	I
13	5+300	5+600	300	Flexible	2.8	2.8	3.5	3.5	1.5	1.5	1	1	-	-	1.5	1.5	1	1	-	-	Ι
14	5+600	5+700	100	Flexible	2.7	2.7	3.5	3.5	1.5	1.5	1	1	-	-	1.5	1.5	1	1	-	-	Ι
15	5+700	5+900	200	Flexible	2.8	2.8	3.5	3.5	1.5	1.5	1	1	-	-	1.5	1.5	1	1	-	-	Ι
16	5+900	6+200	300	Flexible	2.7	2.7	3.5	3.5	1.5	1.5	1	1	-	-	1.5	1.5	1	1	-	-	I
17	6+200	6+300	100	Flexible	2.8	2.8	3.5	3.5	1.5	1.5	1	1	-	-	1.5	1.5	1	1	-	-	Ι
18	6+300	6+400	100	Flexible	2.9	2.9	3.5	3.5	1.5	1.5	1	1	-	-	1.5	1.5	1	1	-	-	Ι
19	6+400	6+700	300	Flexible	2.7	2.7	3.5	3.5	1.5	1.5	1	1	-	-	1.5	1.5	1	1	-	-	I
20	6+700	6+800	100	Flexible	2.8	2.8	3.5	3.5	1.5	1.5	1	1	-	-	1.5	1.5	1	1	-	-	I
21	6+800	6+900	100	Flexible	2.9	2.9	3.5	3.5	1.5	1.5	1	1	-	-	1.5	1.5	1	1	-	-	I
22	6+900	7+000	100	Flexible	2.6	2.6	3.5	3.5	1.5	1.5	1	1	-	-	1.5	1.5	1	1	-	-	I
23	7+000	7+150	150	Flexible	2.8	2.8	3.5	3.5	1.5	1.5	1	1	-	-	1.5	1.5	1	1	-	-	I
24	7+150	7+300	150	Flexible	2.8	2.8	3.5	3.5	1.5	1.5	1	1	-	-	1.5	1.5	1	1	-	-	I
25	7+300	7+600	300	Flexible	2.6	2.6	3.5	3.5	1.5	1.5	1	1	-	-	1.5	1.5	1	1	-	-	Ι
26	7+600	7+750	150	Flexible	2.7	2.7	3.5	3.5	1.5	1.5	1	1	-	-	1.5	1.5	1	1	-	-	I
27	7+750	8+000	250	Flexible	2.8	2.8	3.5	3.5	1.5	1.5			-	-	1.5		1	1	-	1.8	III
28	8+000	8+200	200	Flexible	2.9	2.9	3.5	3.5	1.5	1.5	1	1	-	-	1.5	1.5	1	1	-	-	Ι
29	8+200	8+300	100	Flexible	2.9	2.9	3.5	3.5	1.5	1.5	1	1	-	-	1.5	1.5	1	1	-	-	Ι
30	8+300	8+750	450	Flexible	2.6	2.6	3.5	3.5	1.5	1.5	1	1	-	-	1.5	1.5	1	1	-	-	I
31	8+750	8+900	150	Flexible	2.8	2.8	3.5	3.5	1.5	1.5	1	1	-	-	1.5	1.5	1	1	-	-	Ι
32	8+900	9+150	250	Flexible	2.7	2.7	3.5	3.5	1.5	1.5	1	1	-	-	1.5	1.5	1	1	-	-	I
33	9+150	9+300	150	Flexible	2.7	2.7	3.5	3.5	1.5	1.5	1	1	-	-	1.5	1.5	1	1	-	-	Ι
34	9+300	9+400	100	Flexible	2.8	2.8	3.5	3.5	1.5	1.5	1	1	-	-	1.5	1.5	1	1	-	-	I
35	9+400	9+600	200	Flexible	2.9	2.9	3.5	3.5	1.5	1.5	1	1	-	-	1.5	1.5	1	1	-	-	Ι

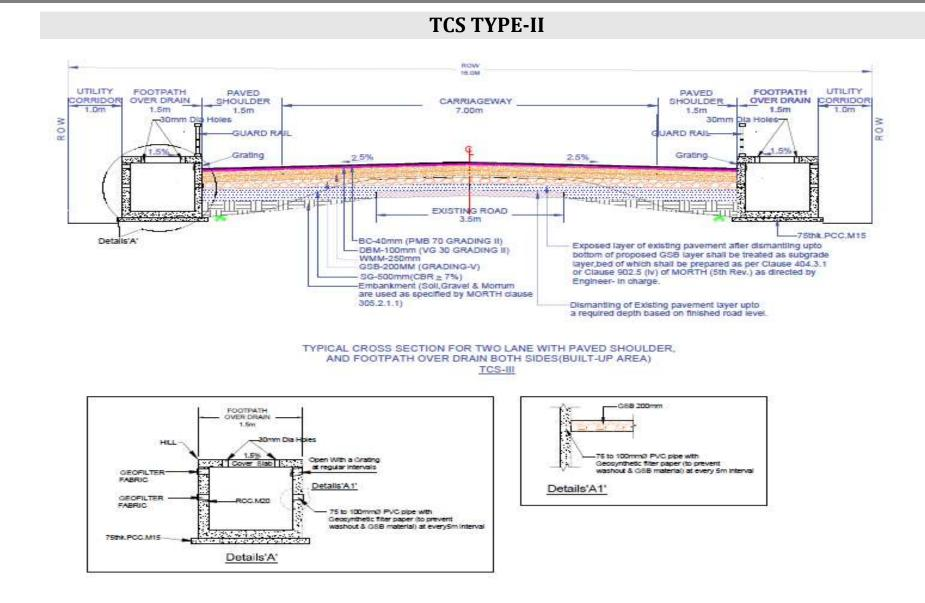


Sr. No.	Chai	nage	Length (m)	Propos ed Road	Car	isting rriage Vay	Carri	ageway	-	ived ulder	-	then ulder		dian/ yness	Foo	ain/ tpath drain		ility ridor	Lan	rking e/ side valk	Type of TCS
	From	То		Туре	Left	Right	Left	Right	Left	Right	Left	Right	Left	Right	Left	Right	Left	Right	Left	Right	
36	9+600	9+800	200	Flexible	2.6	2.6	3.5	3.5	1.5	1.5	1	1	-	-	1.5	1.5	1	1	-	-	Ι
37	9+800	9+900	100	Flexible	2.7	2.7	3.5	3.5	1.5	1.5	1	1	-	-	1.5	1.5	1	1	-	-	Ι
38	9+900	10+000	100	Flexible	2.8	2.8	3.5	3.5	1.5	1.5	1	1	-	-	1.5	1.5	1	1	-	-	Ι
39	10+000	10+100	100	Flexible	2.6	2.6	3.5	3.5	1.5	1.5	1	1	-	-	1.5	1.5	1	1	-	-	Ι
40	10+100	10+250	150	Flexible	2.8	2.8	3.5	3.5	1.5	1.5	1	1	-	-	1.5	1.5	1	1	-	-	Ι
41	10+250	10+400	150	Flexible	2.7	2.7	3.5	3.5	1.5	1.5	1	1	-	-	1.5	1.5	1	1	-	-	Ι
42	10+400	10+900	500	Flexible	2.8	2.8	3.5	3.5	1.5	1.5	1	1	-	-	1.5	1.5	1	1	-	-	Ι
43	10+900	11+180	280	Flexible	2.7	2.7	3.5	3.5	1.5	1.5	1	1	-	-	1.5	1.5	1	1	-	-	Ι
44	11+180	11+600	420	Flexible	2.7	2.7	3.5	3.5	1.5	1.5	-	-	-	-	1.5	1.5	1	1	-	-	II
45	11+600	11+800	200	Flexible	2.8	2.8	3.5	3.5	1.5	1.5	-	-	-	-	1.5	1.5	1	1	-	-	II
46	11+800	11+900	100	Flexible	2.3	2.3	3.5	3.5	1.5	1.5	-	-	-	-	1.5	1.5	1	1	-	-	II
47	11+900	12+000	100	Flexible	2.3	2.3	3.5	3.5	1.5	1.5	-	-	-	-	1.5	1.5	1	1	-	-	II
48	12+000	12+300	300	Flexible	2.6	2.6	3.5	3.5	1.5	1.5	-	-	-	-	1.5	1.5	1	1	-	-	II
49	12+300	12+400	100	Flexible	2.2	2.2	3.5	3.5	1.5	1.5	-	-	-	-	1.5	1.5	1	1	-	-	II
50	12+400	13+000	600	Flexible	2.6	2.6	3.5	3.5	1.5	1.5	-	-	-	-	1.5	1.5	1	1	-	-	II
51	13+000	13+300	300	Flexible	2.8	2.8	3.5	3.5	1.5	1.5	-	-	-	-	1.5	1.5	1	1	-	-	II
52	13+300	13+500	200	Flexible	2.7	2.7	3.5	3.5	1.5	1.5	-	-	-	-	1.5	1.5	1	1	-	-	II
53	13+500	14+400	900	Flexible	2.7	2.7	3.5	3.5	1.5	1.5	-	-	-	-	1.5	1.5	1	1	-	-	II
54	14+400	15+100	700	Flexible	2.8	2.8	3.5	3.5	1.5	1.5	-	-	-	-	1.5	1.5	1	1	-	-	II
55	15+100	16+340	1240		1	I		1		1		RETAINE	D BRID	OGE					1		
56	16+340	16+450	110	Flexible	2.8	2.8	3.5	3.5	1.5	1.5	1	1	-	-	1.5	1.5	1	1	-	-	Ι
57	16+450	16+650	200	Flexible	2.8	2.8	3.5	3.5	1.5	1.5	1	1	-	-	1.5	1.5	1	1	-	-	Ι
58	16+650	17+000	350	Flexible	2.6	2.6	3.5	3.5	1.5	1.5	1	1	-	-	1.5	1.5	1	1	-	-	Ι
59	17+000	17+800	800	Flexible	2.7	2.7	3.5	3.5	1.5	1.5	1	1	-	-	1.5	1.5	1	1	-	-	Ι
60	17+800	18+000	200	Flexible	2.8	2.8	3.5	3.5	1.5	1.5	1	1	-	-	1.5	1.5	1	1	-	-	Ι
61	18+000	18+300	300	Flexible	2.7	2.7	3.5	3.5	1.5	1.5	2	2	-	-	-	-	1	1	-	-	IV
62	18+300	18+416	116	Flexible	2.7	2.7	3.5	3.5	1.5	1.5	2	2	-	-	-	-	1	1	-	-	IV
	TOTAL LEN	GTH	18416																		

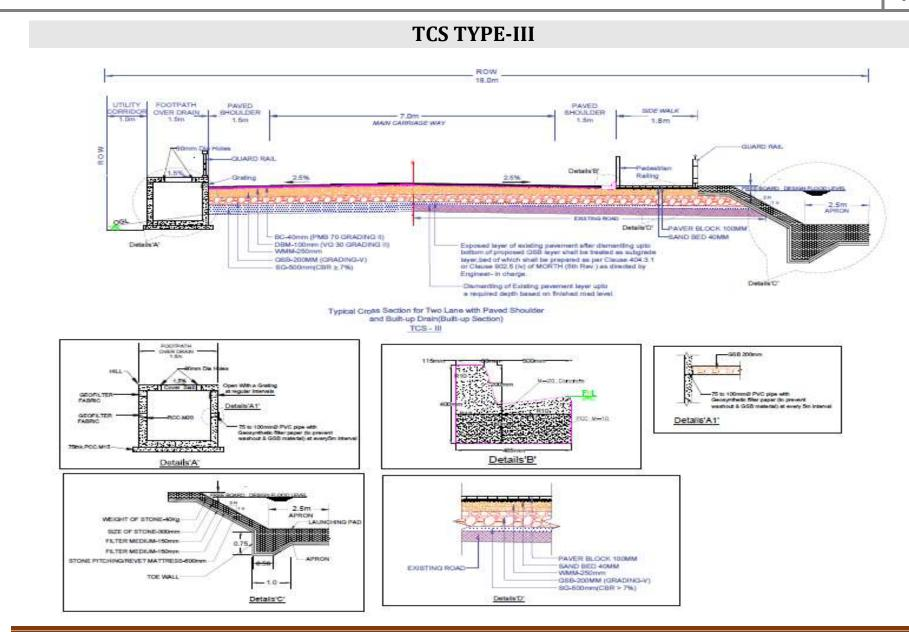


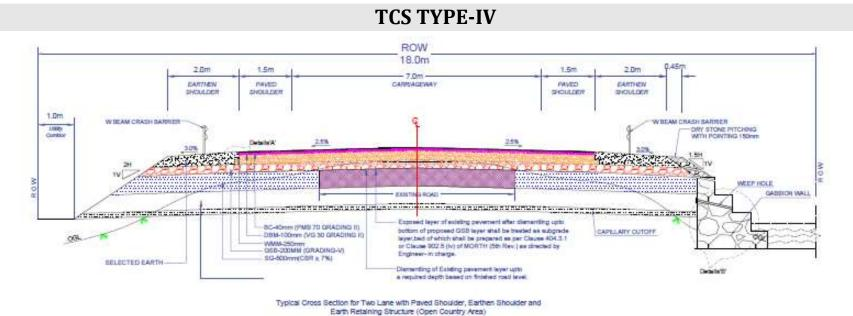
PWD


















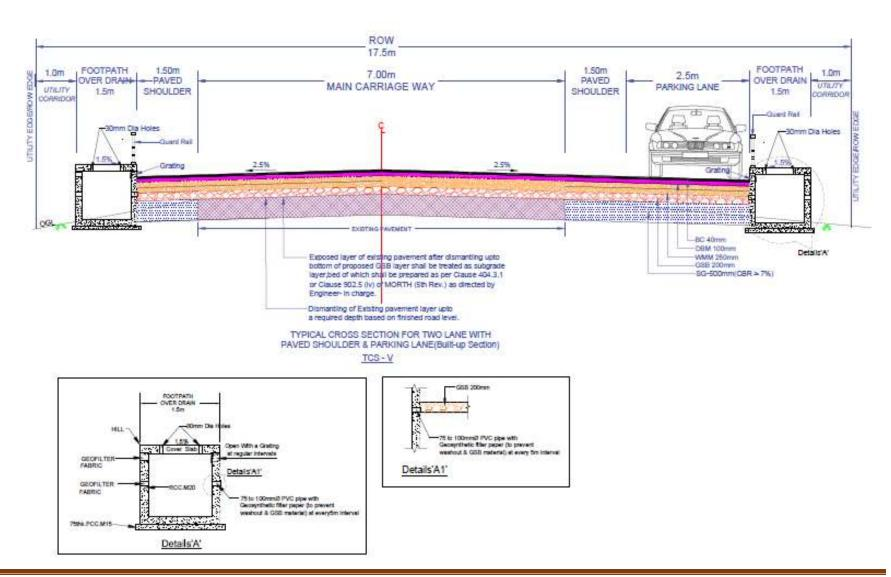
FORTRESS

PWD

PWRD ASSAM









Annexure 3

Questionnaire for Collecting Information





Part – A - Census Surv	ey Q	uestionnaire		
Date		VIIIage ID	Side	Number
2 0 2 0 Structure ID No.				
· · · · · · · · · · · · · · · · · · ·				
Chainage No. Start End Household ID No.		VIIIage ID	Side	Number
Start Eng Household ID No.				
Name of Project Road				
Name of Agency				
Name of Investigator				
Supervisor Name				
Respondent Name (One that can Provide the maximum Info about the family)	rmatio	n		
Name of Owner of Land/Property/Structure				
Father Name of Owner of Land/Property/Structure				
Address, Phone Number and LANDMARK				
Name of the Present Land/Property/Structure Holder/Occupie	er -			
Father Name of the Present Land/Property/Structure Holder/C	occupi	ler		
Address, Phone Number and LANDMARK				
If Tenant; Name, Address and Phone Number of the Owner				
ID Proof (AADHAR Card, Ration card, Voter Id, PAN Card, Dri Licence, any ONE) Record the details	ving			
Year of Construction				
Type of Construction				
No. of years in the Settlement				
Year of Establishment				
Whether Licensed by Municipal Corporation				
Usage of Structure				
Type & Nature of Activity				

Type of the Use

1 1 2 2 2 2 2 2 2 2 2 2 2 2 2 2 2 2 2 2	-		-	-				
Residential	1	Commercial	2	Residential cum Commercial	3			
Open Land/Plot	4	Plantation/ Orchard	5	Graveyard	6		No of Sto	reys
Educational Property	7	PHC/Hosp./Dispensary.	8	Industrial	9		G	1
Mazar	10	Temple	11	Masjid	12		G+1	2
Church	13	Shrine		Village Community/		1	641	~
			14	Panchayat/Govt. Land	15		G+2	3
Agriculture	16	Waste/ Grazing/ Barren	17	Others (specify)	99] '		<u> </u>

A. IDENTIFICATION

A.1 General	Ideni	tificati	on.												
State				Distric	t		E	llock	/Pano	chayat		Town	//VIII	age	
											<u> </u>				
A.2 Type of	Prop	erty													
Private		Gove	rnm	ent			Trust			Community		0	thers		
1	1 2						3			4			5		
A.3 Ownersh	lp .			A.S	.1	1	Encroad	har	•	Counting		Share	4	Other	5
Owner 1	owner 1 Tenant 2 Ti				older		Encroad	1101	4	Squatter	3	cropper	4	Other	9
	.3.2 IMPACT ON ROPERTIES: Land onl			only	1	st	ructure only	2		Land and	Struct	ure		3	

Census and Socioeconomic Survey Questionnaire





A.4 Util	ties on the	roperty					T						
SI. No	U	tilities		otal	manatad	SI.No		Utilities		-	otal	Impo	ator
1.	Trees		- 1	otai	mpacted	8.	Cattle S	hed			otai	Impa	ciec
2.	Dug wells			4	ę	9		ipply pipel	ine	-2			
3.	Tube wells		- 28		*	10		y/Compou		- 2		-	
4.	Lift Irrigatio	on Points	28	-	1	11		wire fence	ind wa	-		-	
5.	Water Tap	on Fonda	1			12	Pond	and lence	2		÷		
6.	Water Tank			÷.	ę	13	Others (Snecify)		- 23			
7.	Hand Pum	69	-	3.	X		Stridio (apoon j/		S	3		
the she had a star				Iller beek		a da m							
A.5 Wha	at are the typ	es or trees	that are	inkery to	b be affect	eu				-			
Tree Type/Na													
No.	83) H	÷				0	3	~				3	
1. Coco	nut, 2. Bana	na. 3. Betel	nut. 4. M	leem, 5	Bamboo,	6. Babo	ol. 7. Man	o, 9. Othe	rs (spe	cifv).			
				, -			-,						
1.00	SET DETAILS						8						
	ow old is the			from th	in atmosture	a	1						
S Collection of the second	n the Year sir	1000 1000 1000 1000 1000 1000 1000 100				9	- (1) - (2)						
B.1.2 Na	ature of stru	cture:	Movabl	e	1		Im	novable			2		
B.1.3 M	larket value	of the struc	ture (Ap	prox.):									
B.1.4 I	MPACT ON		Yes	ii	1	No				2			
327032-32	8439251	23	Losir	ng		Losin	g	Losin	g Busin	ness	13	2	
If Yes, t	nen	B	usiness	Space	1	Rent	2	space	and ind	come		3	
B.1.5 M	easurement	of the Land	i: (in mts)									
Le	ength:	w	idth:		Are	ea:	D	istance			1	End	
Total	10.22000.000	Total			100 M 10	1252		n Centre	2.3	tart inage		End	
	Affected		Affect	ed	Total	Affect	ed	Line:	ona	mage		onann	ge
B.1.6 M	easurement	of the Strue	cture: (In	mts.)	3	12			39		- 200 		
Le	ength:	W	idth:				D	stance			1		
Total					Are Total / A		from	n Centre		tart inage		End	
2505373076	Affected	Total	Affect	ed	Total / A	diecteu		Line:	Cild	mage		Gnaina	ige
	ac .										Ĩ		
B.1.7	Is the remain	ing part of t	he Struct	ure suffi	cient to con	tinue to	Live / do b	isiness		Yes	1	No	2
-				-						200 mm 1		1.000	-
B.1.8	Migration due 1. Yes		ason		es- (If yes) ken care b		ention) Lo	ation/ Sun	/ival/ Du	iration	Need	is are	
	2. No			15	iken care b	y whom							
	2. NO												
B.1.9	After the rain	v season v	DU	1. D	o you retur	n back to	the same	area. Yes	No				
	return back t				o you cons								
		o uno burno i	4104		overnment								
					ow the exp				17.73.00072				
				10#9492 	90.100 C C C C C C C C C C C C C C C C C C	27345669456		A.037					
B2. Typ	ology of the	structure:			2.0		-06				236		
Temp	oorary	1		emi-		2		Por	manen	i i	1	3	
	s 1280	11.54.5	Pern	nanent		-		1.61	manen	•			
	Roof		48-5		Nall	20	30	Bounda	rv.		30	No o	ā
	1.425974744.1	10	0			15		bounda			- 25	Roon	15
RCC/RE		1	Brick		1		Brick		1				
Thatche	d	2	Wood	d Plastic			Barbed Wi	re	2				
Mud		3	Mud		3		Wood		3		1.0		
GI / Asb		4	Asbe		4		Others	1	9				
Bamboo)	5	Othe		9	1	Bore well				2.9		
Others		9	Toile	t			Cattle She	d			- T		

Census and Socioeconomic Survey Questionnaire





	at Type	of bu	siness	are you	u doi	ng, In c	ase o	f comme	ercial	use?						
	ea Stall	1			-		bari S				1	15.	Blacks	mith		
2. G	rocery/0	Genera	I/Kirana	Store	5	9. Ed	ucatio	onal Institu	ution	6	19	16.	Butche	er/meat		
3. Ve	egetable	es/ Fru	its		1	0. Ho	tel/Re	estaurant	Motel	I	1	17.	Barbe	r Shop		
4. CI	loth/Gar	ments			1	1. Ele	ectrica	al			1	18.	Medic	ine Sho	p	
5. Ta	ailor sho	p			1	12 Fu	rnitur	в			1423	19	Wine	Shop		
6. Pa	an/ Ciga	arette S	Shop		1	13 Pe	trol P	ump			100	20	Phone	Photo	copy sh	юр
7. G	arage//L	ubrica	nt Shop	0	1	4. Ha	ndicra	afts			1	99.	Any of	ther, ple	ease sp	ecify
						2			22			22			3	
B.3.1 - 0			544 (De 100 a a 10			2	Ye	95	12	1		55	No)		2
B.3.2 - I B.3.3 - H					mplo	ved2										
B.3.4 W							č.		Dis	stance i	n Kms	from	curren	nt locati	on	
(Resider	ntial and						Out	side Villag						/Town		t Require
location	<u> </u>					20		1			78		2		2	3
B.3.5 D			ernative	e land/s	tructu			es		1			No			2
	La	na				Struct	ure	S					Plac	e		
				32												
B.4. AC	GRICUL	TURA	L DETA	AILS			-				60					
B.4.1 D	o you o	own ag	ricultu	ral land	1		1-	Yes / 2 -	No		(Qty	In ac	res)			
Type of	land	1. Irr	igated	2.	Unin	rigated	3.	Waste la	nd		9. 0	Other ((Speci	fy)		
B.4.2 Do	o you h	ave an	y land	taken	on lea	nse	1-	Yes / 2 -	No		(Qty	. in ac	cres)			
Type of	land	1. Irr	igated	2.	Unin	rigated	3.	Waste la	nd		9. 0	Other ((Speci	fy)		
B.4.3 Du	uration	of leas	se				đ. –	B	.4.4.	Amount	of Lea	ase				
B.4.5 Fo	or how	many	years y	ou/you	r anc	estors	are c		2.25	2.46.046	Sol -ARC	. in ye	ears)			
3.4.5 For how many yea 3.4.6 Crops 1. Padd							Contra meno nel			1.0						
	rops	1. P	addy	2. Ma	ize	3. B	ajra	4. Jow	var	5. Wh	eat	6. Ba	arley	7. Ba	mboo	9. Othe
B.4.6 C Grown	rops	1. P	addy	2. Ma	ize	3. Ba	ajra	4. Jow	var	5. Wh	eat	6. Ba	arley	7. Ba	mboo	9. Othe (Specif
		1. P	addy	2. Ma	ize	3. Bi	ajra	4. Jow	var	5. Wh	ieat	6. Ba	arley	7. Ba	mboo	
Grown Qty per	acre							4. Jow								(Specif
Grown Qty per In case to conti	acre of Loss nue cul	s of ag	ricultur										arley Yes	7. Ba	No	
Grown Qty per In case to conti B4.7: Ll	acre of Loss nue cul	s of ag Itivatio CK DE	ricultur n? TAILS	ral land	only	, is the	rema	ining par	rt of l	and is y	viable		Yes	1		(Specif
Grown Qty per In case to conti B4.7: Ll	acre of Loss nue cul	s of ag Itivatio CK DE	ricultur		only	, is the			rt of l		viable			1		(Specif
Grown Qty per In case to conti B4.7: Ll' TYPE	acre of Loss nue cul	s of ag Itivatio CK DE	ricultur n? TAILS	ral land	only	, is the	rema	ining par	rt of l	and is y	viable		Yes	1		(Specif
Grown Qty per In case to contii B4.7: LI TYPE Nos.	acre of Loss nue cul VESTO	s of ag Itivatio CK DE P	ricultur on? TAILS	ral land Buff	only	, is the	rema	ining par	rt of l	and is y	viable		Yes	1		(Specif
Grown Qty per In case to conti B4.7: Ll' TYPE Nos. C.1. HC	acre of Loss nue cul VESTO	s of ag Itivatio CK DE P OLD D	ricultur n? TAILS ig ETAILS	ral land Buff	only	, is the	rema	ining par	rt of la	and is y	viable		Yes	1 ry	No	(Specif
Grown Qty per In case to conti B4.7: Ll' TYPE Nos. C.1. HC	acre of Loss nue cul VESTO	s of ag Itivatio CK DE P OLD D	ricultur n? TAILS ig ETAILS	al land Buff 3 Hindu	only	, is the	rema eep uslim	ining par	rt of la	and is v Fis	viable		Yes Poult	1 ry	No	(Specif 2 Other
Grown Qty per In case to contii B4.7: LI TYPE Nos. C.1. HC C.1.1. R	acre of Loss nue cul VESTO OUSEH eligion	s of ag Itivatio CK DE P OLD D	ricultur n? TAILS ig ETAILS	al land Buff S Hindu 1	only	, is the Sh	rema eep uslim 2	ining par	rt of l	Fis Sikh	viable		Yes Poult Christi 4	1 ry an	No	(Specif 2 Other ers (speci 9
Grown Qty per In case to conti B4.7: LI TYPE Nos. C.1. HC C.1.1. R C.1.2. So	acre of Loss nue cul VESTO OUSEH celigion	s of ag Itivatio CK DE P OLD D	ricultur n? TAILS ig ETAILS	ral land Buff 3 Hindu 1 ST	only	, is the Sh	rema eep uslim 2 SC	ining par	rt of l	and is Fis Sikh 3 OBC	viable		Yes Poult Christi 4 Gener	1 ry an	No	(Specif 2 Other 9 Others
Grown Qty per In case to conti B4.7: LI TYPE Nos. C.1. HC C.1.1. R C.1.2. So	acre of Loss nue cul VESTO OUSEH celigion	s of ag Itivatio CK DE P OLD D	ricultur n? TAILS ig ETAILS	Buff Buff Hindu 1 ST 1	alo	, is the	rema eep uslim 2 SC 2	Goz	rt of l	Fis Sikh	viable		Yes Poult Christi 4	1 ry an	No	(Specif 2 Other ers (speci 9
Grown Qty per In case to conti B4.7: LI TYPE Nos. C.1. HC C.1.1. R C.1.2. So	acre of Loss nue cul VESTO OUSEH celigion	s of ag Itivatio CK DE P OLD D	ricultur n? TAILS ig ETAILS	Buff Buff Hindu 1 ST 1	alo	, is the Sh	rema eep uslim 2 SC 2	Goz	rt of l	and is Fis Sikh 3 OBC	viable		Yes Poult Christi 4 Gener	1 ry an	No	(Specif 2 Other 9 Others
Grown Qty per In case to contil B4.7: Ll' TYPE Nos. C.1. HC C.1.1. R C.1.2. Sc Categor C.1.3. M	acre of Loss nue cul VESTO DUSEH eligion ocial ry	s of ag Itivatio CK DE P OLD D	ricultur n? TAILS ig ETAILS	Buff Buff Hindu 1 ST 1	alo	, is the	rema eep uslim 2 SC 2		rt of l	and is Fis Sikh 3 OBC	viable		Yes Poult Christi 4 Gener	1 ry an ral	Othe	(Specif 2 Other 9 Others
Grown Qty per In case to contil B4.7: LI TYPE Nos. C.1. HC C.1.1. R C.1.2. Sc Categor C.1.3. M	acre of Loss nue cul VESTO DUSEH eligion ocial ry	s of ag Itivatio CK DE P OLD D	ricultur n? TAILS ig ETAILS	Buff Buff Hindu 1 ST 1 e of Tri	alo	, is the	rema eeep 2 SC 2 roup:		rt of l	Sikh 3 0BC 3	viable		Yes Poult Christi 4 Genei 4	1 ry an ral	Othe	(Specif 2 Other 9 Others 9
Grown Qty per In case to conti B4.7: LI TYPE Nos. C.1. HC C.1.1. R C.1.2. S Categor C.1.3. M Tongue C.1.4 W	acre of Loss nue cul VESTO DUSEH celigion ocial ry	of ag tivatio CK DE P OLD D	ricultur n? TAILS ig ETAILS H Name	Buff Buff Hindu 1 ST 1 e of Tri ssames	alo	Mu	rema eep uslim 2 SC 2 roup: 3anga		rt of l	Sikh 3 OBC 3 Hindi	viable		Poult Poult 4 Gener 4 Englis 4	1 ry an ral	Othe	(Specif 2 Other 9 Others 9 rs (specif
Grown Qty per In case to conti B4.7: LI TYPE Nos. C.1. HC C.1.1. R C.1.2. S Categor C.1.3. M Tongue C.1.4 W	acre of Loss nue cul VESTO DUSEH celigion ocial ry	of ag tivatio CK DE P OLD D	ricultur n? TAILS ig ETAILS H Name	Buff Buff Hindu 1 ST 1 e of Tri ssames	alo bal/E e	Mu	rema eep uslim 2 SC 2 roup: 3anga		rt of l	Sikh 3 OBC 3 Hindi	viable	Nc	Yes Poult Christi 4 Geneer 4 Englis 4	1 ry an ral	Othe	(Specif 2 Other 9 Others 9 rs (specif
Grown Qty per In case to conti B4.7: LI TYPE Nos. C.1. HC C.1.1. R C.1.2. S Categor C.1.3. M Tongue C.1.4 W Headed	acre of Loss nue cul VESTO DUSEH celigion ocial ry lother hether House	s of ag Itivatio CK DE P OLD D	ricultur n? TAILS ig ETAILS H Name	Buff Buff Alindu 1 ST 1 ST 1 ssames 1	only alo bal/E e Ye	thnic G	rema uslim 2 SC 2 roup: 3anga 2	Goz	at	and is v Fis Sikh 3 OBC 3 Hindi 3	h	Nac 2	Poult Poult Christi 4 Gener 4 Englis 4 D	1 ry an ral	Othe	(Specif 2 Other 9 Others 9 rs (specif 9
Grown Qty per In case to conti B4.7: LI TYPE Nos. C.1. HC C.1.1. R C.1.2. Sc Categor C.1.3. M Tongue C.1.4 W Headed C.1.5 VL GROUP	acre of Loss nue cul VESTO DUSEH eligion ocial ry lother House	s of ag Itivatio CK DE P OLD D	ricultur n? TAILS ig ETAILS H Name	Buff Buff Hindu 1 ST 1 e of Tri ssames	only alo bal/E e Ye	thnic G	rema uslim 2 SC 2 roup: 3anga 2		at	and is v Fis Sikh 3 OBC 3 Hindi 3	viable	Nac 2	Poult Poult Christi 4 Gener 4 Englis 4 D	1 ry an ral	Othe	(Specif 2 Other 9 Others 9 rs (specif 9
Grown Qty per In case to contil B4.7: LI TYPE Nos. C.1. HC C.1.1. R C.1.2. S Categor C.1.3. M Tongue C.1.4 W Headed C.1.5 VL GROUP C.1.6 Ty	acre of Loss nue cul VESTO DUSEH eligion ocial ry lother House	s of ag Itivatio CK DE P OLD D	ricultur n? TAILS ig ETAILS H Name	Buff Buff Alindu 1 ST 1 ST 1 ssames 1	only alo bal/E e Ye	thnic G	rema uslim 2 SC 2 roup: 3anga 2	ining pau	nt of la	and is v Fis Sikh 3 OBC 3 Hindi 3	viable	Nac 2	Poult Poult Christi 4 Gener 4 Englis 4 D	1 ry an ral h	Othe	(Specif 2 Other 9 Others 9 rs (specif 9
Grown Qty per In case to conti B4.7: LI TYPE Nos. C.1. HC C.1.1. R C.1.2. Sc Categor C.1.3. M Tongue C.1.4 W Headed C.1.5 VL GROUP	acre of Loss nue cul VESTO DUSEH eligion ocial ry lother House	s of ag Itivatio CK DE P OLD D	ricultur n? TAILS ig ETAILS H Name	Buff Buff Bindu 1 ST 1 e of Tri ssames 1 BPL	only alo bal/E e Ye	thnic G	rema eep 2 SC 2 SC 2 roup: 3anga 2 2	ining pau	nt of la	Fis Sikh 3 OBC 3 Hindi 3	viable	Nac 2	Yes Poult Christi 4 Genei 4 Englis 4	1 ry an ral h	Othe	(Specif 2 Other 9 Others 9 others 9 others 9 0 others 9 0 others 9
Grown Qty per In case to contil B4.7: LI TYPE Nos. C.1. HC C.1.1. R C.1.2. S Categor C.1.3. M Tongue C.1.4 W Headed C.1.5 VL GROUP C.1.6 Ty	acre of Loss nue cul VESTO DUSEH eligion ocial ry lother House	s of ag Itivatio CK DE P OLD D	ricultur n? TAILS ig ETAILS Name	Buff Buff Alindu 1 ST 1 SSames 1 Ssames 1 BPL Nucle	only	Ma Ma thnic G PHs	rema uslim 2 SC 2 roup: 3anga 2 2 2 2 3anga 2 2 3anga	ining pau	Destit	and is v Fis Sikh 3 OBC 3 Hindi 3 tutes	viable h 3	No 2 Aç	Yes Poult Christi 4 Gener 4 Englis 4 Englis 4 0 Sibli	1 ry an ral h	Othe	(Specif Queres (specif 9 Others 9 Stress (specif 9 Others 9 Others 9 Others 9 Others 9 Others 9 Other 9 Othe 9 Other 9 Othe 9 Othe 9 Other 9 0

Census and Socioeconomic Survey Questionnaire





Member Number	1	2	3	4	5	6	7	8	9	10	11	12	
C.2.1 Name													Write down the names of all persons who live and eat together in this household starting with head exclude persons under the age of 14 years.
C.2.2 Relationship	нн										0 0 0 1		Codes as given above
	Is the	NAME	male o	r fema	le?			6		с			
C.2.3 Sex	M	M	M	M	M	М	M	М	М	М	M	M	
	F	F	F	F	F	F	F	F	F	F	F	F	8
	How o	ld was	NAME	on the	e last b	oirthda	y?	<i>w</i>	C4 - 3	÷	CV 8	5	86
C.2.4 Age							а с а с в						Record the age on last birthday
	0	1	1	٩	1	0	1	0	0	0	0	0	Married
C.2.5 Marital	2	2	0	0	2	0	0	2	2	0	2	Ø	Unmarried
Status	3	3	3	3	3	3	3	3	3	3	3	3	Divorced
Status	۲	٩	۲	٢	۲	٩	4	4	4	4	4	٢	Separated
	(S)	3	5	(5)	6	5	6	6	6	6	6	6	Widow/Widower
	The cla	ass till	which	the pe	rson h	as bee	en edu	cated.					
	0	0	0	0	0	0	0	0	0	0	0	0	Illiterate
	Ð	0	0	Ð	0	0	0	Ð	0	0	0	0	Literate
C.2.6	Ø	Ø	0	Ø	0	Ø	0	0	Ø	0	0	0	Primary (class 1-5)
Education	3	3	3	3	3	3	3	3	3	3	3	3	Secondary (Class 6- 12)
	۲	٢	۲	۲	۲	٢	(4)	٢	4	٢	4	٢	Higher (graduate)
	\$	3	\$	3	\$	6	3	\$	3	S	3	6	Technical
	6	6	6	6	6	6	6	6	6	6	6	6	Vocational
	0	1	0	0	0	0	0	0	0	0	0	1	Handicap by birth
C.2.7 Health	Ø	Q	0	Ø	0	Ø	0	0	0	0	0	Ø	Handicap later due to other reasons
nealth	٩	3	Ð	3	3	3	3	3	٩	3	3	3	Any other chronic health problems

Codes for Relationship

1	Head of the House Hold	2	Wife	3	Husband	4	Son
5	Daughter	6	Son-in-law	7	Daughter-in-law	8	Grandfather
9	Grandmother	10	Grandson	11	Grand daughter	12	Grandson-in-law
13	Grand daughter-in-law	14	Brother	15	Sister	16	Brother-in-law
17	Sister-in-law	18	Father	19	Mother	20	Father-in-law
21	Mother-in-law	22	Uncle	23	Aunt	24	Cousin
25	Nephew	26	Niece	27	Any other (specify)		

C.3. Employment Status of the Family Members

C.3.1	Is the N	AME w	orking	?	7.	S(6	R: 1	s	9		70 O	8-
Employment	0	0	0	0	0	(I)	Ð	0	0	0	1	0	Yes
Status	2	0	0	2	0	0	0	0	0	2	2	2	No
	The ma	in activ	ity at t	he pla	ce of jo	ob?							This may have multiple entries
	0	0	0	0	Ð	0	0	0	0	0	0	0	Agriculture
	0	0	2	0	2	0	0	0	0	0	Ø	0	Agri. Labour
C.3.2	3	3	3	3	3	3	3	3	3	3	3	3	Non Agri. Labour
Occupation	(4)	۲	۲	۲	٢	4	٩	٩	4	4	۲	4	Business/Trade
	(5)	3	6	3	3	6	9	6	3	3	3	9	Govt. Service
	6	6	6	6	6	6	6	6	6	6	6	6	Private Service
	Ø	Ø	Ø	Ø	Ø	Ø	Ø	Ø	Ø	Ø	Ø	Ø	Maid Servant
	(8)	(8)	8	8	8	8	8	8	8	8	(8)	8	Others

Census and Socioeconomic Survey Questionnaire





	What w	as the r	main re	eason	for the	NAME	not w	orking	1?		1		To be filled for persons who are not working.
	1	1	1	1	0	1	0	0	0	0	1	1	No work available
C.3.Non-	0	0	Ø	0	0	0	0	0	0	0	Ø	0	Seasonal inactivity
Working Status	3	3	3	3	3	3	3	3	3	3	3	3	Household family duties
	۲	٩	۲	۲	۲	4	4	4	4	4	٩	۲	Old/young
	6	3	\$	5	\$	G	5	G	3	3	3	G	Handicapped
	6	6	6	6	6	6	6	6	6	6	6	6	Others
	How much does the NAME earn in a month?											X1.	S.
C.3.4 Income	0	0	0	0	0	0	0	1	0	0	0	(D)	Less than Rs.10000
C.3.4 Income	0	0	0	0	2	0	0	0	0	0	2	2	Rs.10000 - 20000
	3	3	3	3	3	3	3	3	3	3	3	3	Rs. 20000 and above
	What is	the ski	ill poss	sessed	by the	perso	n?	a = x		va. — e		0.: :	
C.3.5 Skills		12.						k: 4)					This may have Multiple answers

D.1 AWARENESS REGARDING HIV/AIDS

Are you aware of the disease	Yes	1	No	2
Do you know how it spreads	Yes	1	No	2
Is there any HIV/AIDS cases	Yes	1	No	2
Is there any Sex-worker nearby	Yes	1	No	2

	Are you aware of the posed project	1			Yes		No			
	f yes what is the irce	TV	N	lewspa	iper	Govt. officials Other villager		s Other		
C. 1	C. What is your opinion G		Goo	d		Bad	Can't s	ay		
D.	. D1. Perceived Benefits			Yes	No	D2. Expected Advers	Yes	No		
E.	Reduce Traffic Congest	ion	2			Loss of Land				
F.	Saving in Travel Time		2		a :	Loss of Property				
G.	Enhanced Value of Land	t				Indigenous or Involu				
H.	Road Improvement to p	revent accid	lents			Loss of trees/ comm	unity structure			
1.	Increase in Employment opportunities				9 :	Migration due to economic displacement				
J.	 Increase in business opportunity 				š – i	Migration due to physical displacement				
К.	Improve in connectivity villages, Medical, Educa					Increase in road acc	idents			

D.3 MAJOR AND MINOR IMPACT

A. After the acquisition of land/structure, will you able to continue faming/business in the unaffected land/structure	Yes	1	No	Ø
B. If No, are you willing to give up the residual land / structure to the project authority against suitable compensession or assistance	Yes	0	No	Ø
C. Whether any plans or possibility to relocate out side the RoW	Yes	•	No	0
D. Any suggessions of the respondent with respect to que. D3.				

D.4	Overall Impact						
D.4.1	Loss of Land & Pro	operty or both					
	Less the	nan 10%	6.C				
	➤ 10% to	30%					
	> 30% to	50%	2				
	➤ 50% to	70%					
	> 70% &	above					
D.4.2	Overall Impact	Significant	Non-Significar	nt			
D.4.3	Vulnerability	> Yes	> No				
D.4.4	Photograph of the	Affected Land, Structure o	r other with interviewer	Yes	1	No	2
D.4.5	Geo Coordinates o	of the Affected Land, Struct	ture or other			-	

Census and Socioeconomic Survey Questionnaire





	Is the lady of the household / adult women of		Gender Preferences										
100 C 10 C 20 C	Is the lady of the household / adult women of the house is involved in financial decisions Yes 1 No 2												
D.5.2	Who fetches drinking water for the house	1-Lady of the house; 2-Girl child; 3- Other (specify)											
D.5.3	Where did the child-delivery take place	1-Govt Hospital; 2- Private Hos 3- Midwife at home; 4- Village	and the second se	ne; 5-Ot	her (s	specify	y)						
	At times of illness, where does the women take treatment	1-Govt PHC; 2-Privat Doctor/ C healing Practitioners; 5-Self-me 7- Alternate Practitioners (home Practices/ others)	edication; 6-	Traditio	nal n	nedici							
3	Does the women have title for land or house												
D.5.5	1-Agriculture Land	1-Yes; 2-No											
	2-House	1-Yes; 2-No											
	3- Specify	1-Yes; 2-No											
	How does women in the family commute to market / work / hospital etc.	1-Bus; 2-Auto; 3-Private Van; 4 6-Own four vehicle; 7-Walk; 8-0 required					B;						
1.3./	Will the women of the household be interested activity for income generation	d in doing some economic	1-Yes; 2-No	C									
D.5.8	Will the women of the household be interested in training for any skill development course	1-Yes; 2-No If yes, please specify:											
D.5.9 Su	ggestions/ Recommendations of Interviewe	er											
	Observation of Interviewee/ Surveyor/ Super												

D.6 RESETTLEMENT AND REHABILITATION OPTIONS

S. No.	Resettlement Option for Residential (owner)	Choice	Commercial (owner)	Choice	Residential (Tenant)	Choice	Commercial (Tenant)	Choice
1	Constructed house Assistance		Constructed shop		Shifting assistance		Shifting assistance	2
2	House site		Shop site		Cash grant		Cash grant	de la
3	House construction		Economic Rehabilitation Assistance (ERA)	2 A				9.
4	Shifting assistance		Shifting assistance					
5	Rehabilitation grant		5					9 12
	Are you ready to a tarily?	resettle	Yes	1	No	2	Can't say	3
owne	In case you are a er of the property; v mpensation would er?	what kind	Land for land	Property to property	Cash compensation	Part property and part cash	Commercial developments	Others Specify
1.000000000	a 3 options in order rence)	of	1	2	3	4	5	6

Census and Socioeconomic Survey Questionnaire





Part - B - Socioeconomic Survey Questionnaire

D. 7. A.) INCOME AND EXPENDITURE (Per Month)

Income	(Expendi	ture	80
Sources	In Rupees	Items	In Rupees	Items	In Rupees
Fishing		Food		Electricity/ Utilities	
Commercial		Cooking fuel	1	Water	
Service (Pvt./ Govt.)		Clothing		Social events/ Entertainment	
Livestock		Transport		Agriculture (labour tools	
Remittance (Money order etc.)		Healthcare Medicines/ Sanitation		Seeds/ Fertilizers/ Pesticides	
Others (Specify)		Remittance to Dependents outside Mumbai		Others (Specify)	
		Education			00
Total		Rent		Total	

D. 7. B.) Periodic/ Occasional Expenses last 12 months & Average Monthly Savings

Expenditure	(Annually)	Average Monthly Savings
Items	In Rupees	In Rupees
Purchase of Durables	8	
Clothing	4	
Medical Treatment		
Repair of house		
Festivals		
Travel (Outside)	8-	
Marriages/ Ceremonies)		-
Any other		

D. 8. Indebtedness:

D.8.1	Are you in any debt	1-Yes; 2-No	
D.8.2	Loan Outstanding in	1-Banking Institutions; 3-Relatives;	2-Private Lenders- 4-others-
D.8.3	Loan Amount/s in (RS)	1-Bank; 3-Relatives;	2-Private Lenders 4-Others-
D.8.4	Reason for Loan 1-Agriculture; 2-Business / trade; 3- Medical Expenditure; 4-Wedding / family function; 5- House construction / repair; 6-Educational loan; 7- Others (specify)	1-Bank; 3-Relatives;	2-Private Lenders- 4 Others-
D.8.5	Asset Pledged/ Security (if any)	1-Bank; 3-Relatives;	2-Private Lenders 4-Others-

D.9	Economic Indicators:	
D.9.A	Part -A - House Conditions	
D.9.1	Type of roof	1-Thatched; 2- Tiled; 3- Concrete; 4- Bamboo
D.9.2	Type of wall	1-Thatched / Wooden / Tin; 2-Mud; 3-Brick; 4- Bamboo
D.9.3	Type of Floor	1-Mud; 2-Wooden; 3-Tiled; 4-Concrete
D.9.4	Ownership of the house	1-Own; 2-Rented
D.9.5	Do you have separate Kitchen	1-Yes; 2-No
D.9.6	Do you have separate toilet	1-Yes; 2-No
D.9.7	Do you have separate bathroom	1-Yes; 2-No
D.9.8	Is electricity available	1-Yes; 2-No; Number of Hours
D.9.9	Is drinking water available	 Yes; 2-No; Number of Hours House Tap; 2– Public tap/Hand pump; 3–Own bore/open well; 4- Common well; 5–Pond/Lake; 6-Other (specify)
D.9.10	Method of Cooking	1-LPG Gas; 2- Gobar Gas; 3-Kerosene; 4-Firewood; 6-Smokeless Chulha; 5- Others (specify)
D.9.11	Living in the house since (In case of <1-year mention 0)	

D.9.B	Availability of the following Asset in the House	e					
D.9.12	Television	Y	Yes		1	No	2
D.9.13	Fridge	Y	es	- 31	1	No	2
D.9.14	Washing Machine	Yes			1	No	2
D.9.15	Facility for Hot water such as geyser or other	Yes	1	No	2	If yes please specify	
D.9.16	Cycle	Yes	1	No	2		1994 (F)

Census and Socioeconomic Survey Questionnaire



PWD

PREPARATION OF DETAILED PROJECT REPORTS FOR IMPROVEMENT OF SH AND MDRS UNDER AXOM MALA, PWD, STATE OF ASSAM

D.9.17	Two-Wheeler			Yes	3	1 1	No	2	If yes please	Mention			
D.9.18	Four-Wheeler				Yes		1 1	No	2	If yes please Mention			
D.9.19	Mobile Phone				Yes	1	1 1	No	2	88			
D.9.C	Accessibility to Public Ame		· · · · · · · · · · · · · · · · · · ·					Accessibilities (Yes/No)					
D.9.20	Hospital/Dispensary									9939 1			
D.9.21	Educational institution						-	č.					
D.9.22	Bank/ATM												
D.9.23	Post Office									-			
D.9.24	Police Station									5.5			
D.9.25	Anganwadi									Û.			
D.9.D	Health Status of Children												
					 Privat Doctor/ Clinic; 3 - Pharmacy; 4 - Local healing Self-medication; 6 - Traditional medicine; 7 - Alternate eopathy/ Ayurveda / Traditional Practices/ others) 								
D.9.26	During illness children get their treatment at	Practit	tioners;	5 - S	Self-m	edica	ation	6	- Tr	aditional medic	ine; 7 -		
D.9.26 D.9.27		Practit Practit	tioners;	5 - S	Self-m opathy	edica	ation; urvec	6	- Tr	aditional medic	ine; 7 - / others)		
ADDERES	their treatment at	Practit Practit Own 0	tioners; tioners (h	5 - S nomed	Self-m opathy M	edica // Ay larke	ation; urvec t	6 1a / 2	- Tr Trad	aditional medic itional Practices For Children	ine; 7 - / others)	Alternate	
D.9.27	their treatment at Access to food	Practit Practit Own 0	tioners; tioners (h Grown 1 - Yes	5 - S nomed	Self-m opathy M	edica // Ay larke	ation; urvec t	6 1a / 2	- Tr Trad	aditional medic itional Practices For Children Anganwadi	ine; 7 - / others)	Alternate 3	
D.9.27 D.9.28	their treatment at Access to food Food Availability throughout th Status of Malnutrition among	Practit Practit Own O ne year uits, vege	tioners; tioners (h Grown 1 - Yes	5 - S nomed 1 2 - res	Self-m opathy M	edica // Ay larke	ation; urvec t	6 1a / 2	- Tr Trad	aditional medic itional Practices For Children Anganwadi re Vaccinated	ine; 7 - / others) 1 - Yes	Alternate 3 2 - No 2	
D.9.27 D.9.28 D.9.30	their treatment at Access to food Food Availability throughout th Status of Malnutrition among Children In children's' diet Milk, curd, fr	Practit Practit Own 0 ne year uits, vege cluded	tioners; tioners (F Grown 1 - Yes Y stables,	5 - S nomed 1 2 - res	Self-m opathy M No	edica // Ay larke D.9.	ation urveo t 29 C	6 <u>fa / 2</u> hildi	- Tr Trad	aditional medic itional Practices For Children Anganwadi re Vaccinated No	ine; 7 - / others) 1 - Yes	Alternate 3 2 - No 2	
D.9.27 D.9.28 D.9.30 D.9.31	their treatment at Access to food Food Availability throughout th Status of Malnutrition among Children In children's' diet Milk, curd, fr eggs, fish, chicken etc. are inc	Practit Practit Own O ne year uits, vege cluded rity in the	tioners; tioners (r Grown 1 - Yes Y tables, region	5 - S nomed 1 2 - res	Self-m opathy M No	edica // Ay larke D.9.	ation urveo t 29 C	6 <u>fa / 2</u> hildi	- Tr Trad	aditional medic itional Practices For Children Anganwadi re Vaccinated No	ine; 7 - / others) 1 - Yes	Alternate 3 2 - No 2	

Provide a hand sketch drawing indicating the dimensions of the property (structure/land) in this blank space below:

Signature of Respondent/HH & Date

Signature of Surveyor & Date

Census and Socioeconomic Survey Questionnaire



Annexure 4

Summary of the Right to Fair Compensation and Transparency in Land Acquisition, Rehabilitation and Resettlement Act, 2013



Annexure 4: Summary of the Right to Fair Compensation and Transparency in LandAcquisition, Rehabilitation and Resettlement Act, 2013

- 1. The Right to Fair Compensation and Transparency in Land Acquisition, Rehabilitation and Resettlement Act, 2013 has been effective from January 1, 2014 to the whole of India. The Act repealed the Land Acquisition Act, 1894.
- 2. The aims and objectives of the Act include: (i) to ensure, in consultation with institutions of local self-government and Gram Sabha established under the Constitution of India, a humane, participative, informed and transparent process for land acquisition for industrialization, development of essential infrastructural facilities and urbanization with the least disturbance to the owners of the land and other displaced families; (ii) provide just and fair compensation to the displaced families whose land has been acquired or proposed to be acquired or are affected by such acquisition; (iii) make adequate provisions for such displaced persons for their rehabilitation and resettlement; (iv) ensure that the cumulative outcome of compulsory acquisition should be that displaced persons become partners in development leading to an improvement in their postacquisition social and economic status and for matters connected therewith or incidental thereto.
- 3. Section 27 of the Act defines the method by which market value of the land shall be computed under the proposed law. Schedule I outlines the proposed minimum compensation based on a multiple of market value. Schedule II through VI outline the resettlement and rehabilitation entitlements to land owners and livelihood losers, which shall be in addition to the minimum compensation per Schedule.
- 4. Preparation of Social Impact Assessment Study under section 4(1): it is obligatory for the appropriateGovernment intends to acquire land for a public purpose to carry out a Social Impact Assessment study in consultation with concern Panchayat, Municipality or Municipal Corporation, as the case may be, at village level or ward level in the affected area. The Social Impact Assessment study report shall be made available to the public in the manner prescribed under Section 6.
- 5. **Notification under Section 11 (1):** Whenever, it appears to the appropriate Government that land in any area is required or likely to be required for any public purpose, a notification to that effect along with details of the land to be acquired in rural and urban shall be published in the official Gazette in two daily newspapers circulating in the locality of such area of which one shall be in the regional language; in the local language in the *Panchayat*, Municipality or Municipal Corporation, as the case may be and in the officers of the District Collector, The Sub-divisional Magistrate and the *Tehsil;* uploaded on the website of the appropriate Government in the affected areas.
- 6. **Hearing of Objection under section 15** *(1)*: any person interested in any land which has been notified under sub-section (1) of section II, as being required or likely to be required for a public purpose, may within sixty days from the date of the publication of the



preliminary notification makeshis/ her objection, if any, to the collector in writing and shall be heard by the collector or by any person authorized by him/her in this behalf or by an Advocate. After hearing all such objections and after making such further inquiry, if any, as he/she thinks necessary, either make a report in respect of the land which has been notified under sub-section (1) of Section II, or make different reports in respect of different parcels of such land, to the appropriate Government, containing his/her recommendations on the objections, together with the records of the proceedings held by him/her along with a separate report giving therein the approximate cost of land acquisition, particulars as to the number of displaced families likely to be resettled, for the decision of that Government.

- 7. **Publication of declaration and summary of Rehabilitation and Resettlement under Section 19** *(1):* when the appropriate Government is satisfied, after considering the report, if any, made under sub- section (2) of Section 15, that any particular land is needed for a public purpose, a declaration shall be made to that effect, along with a declaration of an area identified as the "resettlement area" for the purpose of rehabilitation and resettlement of the displaced families. It is obligatory for the State to publish declaration in the official Gazette; in two daily newspapers circulating in the locality of such area of which one shall be in the regional language; in the local language in the *Panchayat*, Municipality or Municipal Corporation, as the case may be and in the offices of the District Collector, The Sub-Divisional Magistrate and the *Tehsil;* uploaded on the website of the appropriate Government; in the affected areas.
- 8. After declaration the Collector shall take order for acquisition. The Collector then causes the land to be marked out, measured and planned. The Collector then causes public notice to be given at convenient places on or near the land to be taken, stating the intention of the Government to take possession of the land, and that claims to compensation may be made.
- 9. **Enquiry and Land Acquisition award by Collector under Section 23:** on the day so fixed, or any otherday to which the enquiry has been adjourned, the Collectors shall proceed to enquire into the objections (if any) which any person interested has stated pursuant to a notice given under section 21, to the measurements made under Section 20, and into the value of the land at the date of the publication of the notification, and into the respective interest of the persons claiming the compensation and rehabilitation and resettlement, shall make an award under his/ her hand of:
 - i. the true area of the land;
 - ii. the compensation as determined under Section 27 along with Rehabilitation and Resettlement award as determined under Section 31 and which in his/her opinion should be allowed for the land, and;
 - iii. the apportionment of the said compensation among all the persons known or believed to be interested in the land, of whom, or of whose claims, he has information, whether or not theyhave respectively appeared before him.



- iv. **Period within which an Award shall be made:** under Section 25, it is obligatory for the Collectors to make an Award within a period of twelve months from the date of publication of the declaration under Section 19 and if no Award is made within the period, the entire proceedings for the acquisition of the land shall lapse.
- 10. **Determination of market value of land by Collector under Section 26 (1):** The Collector shall adopt the following criteria's in assessing and determining the market value of the land, namely:
 - i. the market value, if any, specified in the Indian Stamp Act, 1899 for the registration of sale deeds or agreements to sell, as the case may be, in the area, where the land is situated; or
 - ii. the average sale price for similar type of land situated in the nearest village or vicinity area; or
 - iii. consented amount of compensation as agreed upon under sub-section (2) of section 2 in case of acquisition of lands for private companies or for public private partnership projects. Wherever is higher.
- 11. **Determination of amount of Compensation under section 27:** The Collector having determined the market value of the land to be acquired shall calculated the total amount of compensation to be paidto the landowner (whose land has been acquired) by including all assets attached to the land.
- 12. Determination of value of things attached to land or building under section 29 (1): The Collector in determining the market value of the building and other immovable property or assets attached to the land or building which are to be acquired, use the services of a competent engineer or any other specialist in the relevant field, as may be considered necessary by him/her. Under Section 29 (2), the Collector for the purpose of determining the value of trees and plants attached to the land acquired, use the services of experienced persons in the field of agriculture. In the same manner, the Collector under Section 29(3), for the purpose of assessing the value of standing crops damaged during the process of land acquisition, may use the services of experience persons in the field of agriculture.
- 13. Rehabilitation and Resettlement Award for displaced families by Collector under Section 31(1) of Section V: The Collector shall pass Rehabilitation and Resettlement Awards for each displaced family in terms of the entitlements provided in the second schedule. As per Section 31 (1), the Rehabilitation and Resettlement Award shall include all the following, namely;
 - i. Rehabilitation and resettlement amount payable to the family;
 - ii. Bank account number of the person to which the rehabilitation and resettlement awardamount is to be transferred;
 - iii. Particulars of house site and house to be allotted, in case of displaced families;



- iv. Particulars of the land allotted to the displaced families;
- v. Particulars of one-time subsistence allowance and transportation allowance in case ofdisplaced families;
- vi. Particulars of payment for cattle shades and petty shops;
- vii. Particulars of one-time amount to artisans and small traders;
- viii. Details of mandatory employment to be provided to the members of the displaced families;
- ix. Particulars of any fishing rights that may be involved;
- x. Particulars of annuity and other entitlements to be provided;
- xi. Particulars of special provisions for the scheduled caste and the scheduled tribes to beprovided.
- 14. **Special powers in case of urgency to acquire land in certain cases under Section 40** (1): in case of urgency, whenever the appropriate Government so directs, the Collector, though no such award has been made, may, on the expiration of thirty days from the publication of the notice mentioned in section 21, take possession of any land needed for a public purpose and such land shall thereupon vest absolutely in the Government, free all encumbrances.
- 15. **Special Provision for Scheduled Caste and Scheduled Tribes under Section 41 (1):** as far as possible, no acquisition of land shall be made in the Scheduled Areas. As per section 41 (2), where such acquisition does take place it shall be done only as a demonstrable last resort. As per section 41 (3), in case of land acquisition in Scheduled Area, the prior consent of the concern *Gram Sabha* or the *Panchayats* or the autonomous District Councils shall be obtained.
- 16. In case of a project involving land acquisition on behalf of a Requiring Body which involves involuntary displacement of the Scheduled Caste or the Scheduled Tribes families, a Development Plan shall be prepared (section 41 [4]). As per section 41 (5), the Development Plan shall also containa program for development of alternate fuel, fodder and non-timber forest produce resources on non-forest lands within a period of five years.
- 17. In case of land being acquired from members of Scheduled Caste or the Scheduled Tribes, at least one-third of the compensation amount due shall be paid to the displaced families initially as first installment and the rest shall be paid after taking over of the possession of the land. The displaced families of the Scheduled Tribes shall be resettled preferably in the same Scheduled Area in a compact block so that they can retain their ethnic, linguistic and cultural identity.
- 18. Under Section 42 (1), all benefits including the reservation benefits available to Scheduled Caste and the Scheduled Tribes in the affected areas shall continue in the resettlement area.



Annexure 5

Direct Purchase Policy of Assam, 2021



পঞ্জীভুক্ত নম্বৰ - ৭৬৮ /৯৭

Registered No.-768/97



THE ASSAM GAZETTE

অসাধাৰণ

EXTRAORDINARY প্ৰাপ্ত কৰ্ত্ত্বৰ দ্বাৰা প্ৰকাশিত PUBLISHED BY THE AUTHORITY

নং 53 দিশপুৰ, গুক্তবাৰ, 22 জানুৱাৰী, 2021, 2 মাঘ, 1942 (শক) No. 53 Dispur, Friday, 22nd January, 2021, 2nd Magha, 1942 (S. E.)

GOVERNMENT OF ASSAM ORDERS BY THE GOVERNOR PUBLIC WORKS ROADS (DEVELOPMENT A-1 BRANCH) DEPARTMENT

NOTIFICATION

The 20th January, 2021

No. DA5R.80/2020/3.-The Governor of Assam is pleased to order "Land acquisition through direct purchase by way of negotiated settlement for improvement and upgradation of State Highways and Major District Roads under Asom Mala Program and Externally Aided Projects (EAPs)" as enunciated in the enclosed document in Annexure 1. It will come into force with effect from the date of publication in the Assam Gazette and will remain in operation till such time as the State Government may consider fit and proper. The Government also reserves the right to make any amendment to the Policy from time to time.



Annexure-1

Land acquisition through Direct Purchase by way of negotiated settlement for improvement and upgradation of State Highways and Major District Roads under Asom Mala Program and Externally Aided Projects

- 1. Government of Assam has initiated the flagship program Asom Mala for improvement and widening of State Highways and Major District Roads. It would be a large and prestigious long-term road infrastructure development program which in addition to State funded works, would also include several Externally Aided Projects (EAP) under its umbrella. The works under Asom Mala would involve big highway contracts with substantial land acquisition. The readiness criteria for EAPs require completion of 50% of land acquisition for a project before loan negotiation. Ministry of Road Transport & Highways (MoRTH) stipulates 90% land availability before starting the works.
- 2. The Right to Fair Compensation and Transparency in Land Acquisition, Rehabilitation and Resettlement Act, 2013 (RFCTLARRA) enacted by Government of India, with effect from 1st January 2014, superseded all previous land acquisition Acts and Rules in India. It includes provision for Rehabilitation and Resettlement (R&R) of project affected families and persons in addition to cost of acquiring land. The State of Assam made the Assam RFCTLARR Rules 2015 on the provisions of the RFCTLARR Act, 2013 with a number of sequential compulsory processes, involvement of number of bodies as well as statutory waiting time between different processes. Acquisition of land as per the general procedure laid down in the said Act and Rules require a very long time from Notification to possession of land.
- Asom Mala being a flagship programme of Government of Assam, calls for expeditious acquisition of land for speedy Implementation of the programme. Section 46(1) of the RFCTLARRA has been considered for direct purchase of land for the programme.
- 4. Government of Assam has adopted land acquisition through Direct Purchase by way of negotiated settlement for improvement and upgradation of State Highways and Major District Roads under Asom Mala Program and Externally Aided Projects. The important steps and features of the Direct Purchase Include the following:
 - 4.1. Step 1: The Requisitioning Department i.e. PWRD shall finalise the minimum extent of land required for each road project under Asom Mala and EAP. The Requisitioning agency shall give the requisition to the concerned Deputy Commissioner/District Collector (DC) in Form-A.
 - 4.2. Step 2: A District level Land Purchase Committee (DLLPC) under chairmanship of concerned DC is to be constituted for direct purchase of land as well as fixation of market value, etc. The DLLPC will be constituted of the following concerned persons:
 - Deputy Commissioner/District Collector Chairman
 - Additional Deputy Commissioner (Revenue) Member Secretary
 - Executive Engineer, PWRD Member
 - Executive Engineer, Building, PW (Bldg & NH) Deptt. Member
 - Revenue Circe Officer Member
 - Sub-Registrar Member
 - Representatives from other departments, as decided by the Convener



309

- 4.3. Step 3: Concerned Revenue Circle Officer, concerned Executive Engineer of PWD (Building) along with representative of Requiring Department will conduct joint inspection of the requisite land. The area of the land and immovable properties attached on it will be measured and mapped.
- 4.4. Step 4: General notice shall be issued by the District Level Land Purchase Committee inviting the attention of the land owners regarding purchase of the land.
- 4.5. Step 5: The owners of the land who may agree to sell the land may be identified and a list may be prepared after ascertaining the actual owner of the land.
- 4.6. Step 6: The list may be published inviting objections, if any, regarding interest and ownership of the land, etc. There may be one (1) month of waiting period for receiving objections from the Land Owners, if any.
- 4.7. Step 7: DLLPC will prepare the valuation of land and assets. The requisitioning agency may also define a few typical immovable assets of different categories and fix the guidance price through appropriate authority. This price of the assets attached to the land may be calculated on pro-rata basis on typical immovable assets mentioned above.
- 4.8. Step 8: The valuation of the land and assets. If any thereon, the particulars of the land, name of owners, etc. shall be prepared.
- 4.9. Step 9: The Direct Purchase Price shall be 25% higher on the compensation calculated as per provisions of Section 26 to 30 & Schedule I of RFCTLARR Act 2013 with multiplier of market rate of land defined through the Assam Land Acquisition Notification No. RLA 300/2013/Pt-II/7 dated 22nd December, 2014 (in compliance with Section 26 (2) and Serial 2 of First Schedule of RFCTLARR Act 2013). The R&R benefit will be deemed included in it.
- 4.10. Step 10: On completion of the Statutory waiting period specified in step 6, the DLLPC will inform the respective land owners, who are interested or not raising any objections for Negotiation.
- 4.11. Step 11: Pre-informed negotiation(s) with the respective Land Owners will be carried out by DLLPC.
- 4.12. Step 12: The settlement reached in the negotiation shall be recorded as Agreement through Form-B and Form-C for land owners and for interested persons other than land owners, if any, respectively. An undertaking may be signed by the land owners declaring that they will not claim for payment of higher compensation in any court of law or any other forum and shall abide by the sale agreement finalized by the DLLPC. The land owners and other interested persons have to provide their electronic transfer details through electronic transfer mode.
- 4.13. Step 13: The Deputy Commissioner/ District Collector may requisition necessary funds from the Requiring Department.
- 4.14. Step 14: The Deputy Commissioner/ District Collector shall make an Award according to the terms of such Agreement by the DLLPC. The possession of the Land is taken through paying the negotiated Price directly to the land owners or interested persons other the land owner, if any, through electronic transfer to their respective bank accounts.



- 4.15. Step 15: The list of the rightful land owners so prepared may be communicated to the concerned Sub-Registry Office for registration of Conveyance Deed. The Stamp duty in the Indian Stamp Act, 1899, will be exempted, in respect of instrument executed by, or on behalf of, or in favour of Government.
- 4.16. Step 16: The concerned Deputy Commissioner/ District Collector will transfer the land in favour of the Requisitioning Agency.
- 4.17. Step 17: In the event of any owner refusing to sell the land or any of the owners has objected or not interested with the direct purchase through negotiation, the respective land may be acquired through land acquisition process of Assam Right to Fair Compensation and Transparency in Land Acquisition, Rehabilitation and Resettlement Rules 2015.
- The cost of Direct Purchase Price and process of Direct Purchase shall be borne by the Requisitioning Agency.
- 6. The Direct Purchase method will be all encompassing and inclusive of all compensation and R&R benefits, as specified in 2nd & 3rd Schedule of RFCTLARR Act 2013 or in R&R benefits of Multilateral Development Banks for Titleholders. The price of land shall be fixed based on negotilations and mutual consent, hence no separate rehabilitation and resettlement benefits shall be payable to the land owners.
- The Rehabilitation & Resettlement and Entitlements for non-Titleholders shall be considered separately, if applicable as per the guidelines of External Funding Agencies for EAPs.
- The formats for application and other requisition forms are enclosed as Annexure 2. The procedure for calculating the Direct Purchase Price of land, and other properties attached with it, is provided in Annexure 3.

	2														A	nnex	ure 2
								For	rm-A								
						Req	uisitio	n for	Land J	cquisit	ion						
No.	14													Da	te		
From	1	<des< td=""><td>gnatio</td><td>in></td><td></td><td></td><td></td><td></td><td></td><td></td><td></td><td></td><td></td><td></td><td></td><td></td><td></td></des<>	gnatio	in>													
0.0001	15		uiring		>												
То	85			A	nmiss	ionei	/ Dist	ict Co	ollecto	r>							
		<dist< td=""><td>rict Na</td><td>ime></td><td></td><td></td><td></td><td></td><td></td><td></td><td></td><td></td><td></td><td></td><td></td><td></td><td></td></dist<>	rict Na	ime>													
	The	und	ersign	ed i							alls are						
along	with t	wo co	pies of	f traci	ng mi	ap sh	owing	the f	ull/ pa	rts of la	nds are	requ	ired.				
	te la		ied th	at the	ren	1000	and and							100	11		
	11.15	certii	1 he he h 1 h		1.1.6.64	nicea	land	will b	e dem	arcated	on the	field	and	all f	urthe	r neci	essar
inform										arcated time app	on the pointed,					r neci	85591
	ation The	and a requi	ssistar site Pr	nce wi	ll be	provi	ded or	the	date/	ime ap		/ stip	ulate	d by	you.		
office	The as an	and a requi d whe	ssistar site Pr n requ	nce wi rice fo ired.	ll be i ir diri	provi ect p	ded or urchas	the e fin	date/ alised	ime apj through	oointed, negoti	/ stip atior	ulate	d by	you.		
office	The as an	and a requi d whe	ssistar site Pr n requ	nce wi rice fo ired.	ll be i ir diri	provi ect p	ded or urchas	the e fin	date/ alised	ime apj through	pointed	/ stip atior	ulate	d by	you. eposi	ted in	ı yor
office	The as an	and a requi d whe	ssistar site Pr n requ	nce wi rice fo ired.	ll be i ir diri	provi ect p	ded or urchas	the e fin	date/ alised	ime apj through	oointed, negoti	/ stip atior	ulate	d by	you. eposi		ı yor
office	The as an	and a requi d whe	ssistar site Pr n requ	nce wi rice fo ired.	ll be i ir diri	provi ect p	ded or urchas	the e fin	date/ alised	ime apj through	oointed, negoti	/ stip atior	ulate	d by be d	you. leposi Your <d< td=""><td>ted in s faith resign</td><td>n you hfully ation</td></d<>	ted in s faith resign	n you hfully ation
office	The as an	and a requi d whe	ssistar site Pr n requ	nce wi rice fo ired.	ll be i ir diri	provi ect p	ded or urchas	the e fin	date/ alised	ime apj through	oointed, negoti	/ stip atior	ulate	d by be d	you. leposi Your <d< td=""><td>ted in</td><td>h you hfully ation</td></d<>	ted in	h you hfully ation
office	The The as and ure: A	and a requi d whe	ssistar site Pr n requ	nce wi rice fo ired.	ll be i ir diri	provi ect p	ded or urchas	the e fin	date/ alised	ime apj through	oointed, negoti	/ stip atior	ulate	d by d	you. leposi Your <d< td=""><td>ted ir s faith esign Jiring</td><td>h you hfully ation Body</td></d<>	ted ir s faith esign Jiring	h you hfully ation Body
office i	The The as an <u>ure</u> : <i>i</i>	and a requi d whe	ssistar site Pr n requ	nce wi rice fo ired.	ll be i ir diri	provi ect p	ded or urchas	the e fin	date/ alised	ime apj through	oointed, negoti	/ stip atior	ulate	d by d	you. eposi Your <d <requ< td=""><td>ted ir s faith esign Jiring</td><td>h you hfully ation Body</td></requ<></d 	ted ir s faith esign Jiring	h you hfully ation Body
office of Enclos Memo Copy t 1. Tr	The as and ure: A o No.	i and a requi d whe	ssistar site Pr n requ dix 1, 2	nce wi	II be i	provi	ded or	n the Fracir	date/ alised 1g Map	through	oointed, negoti	/ stip ation	ulate	d by be d be d Da	you. eposi Your <d <requ ate</requ </d 	ted in s faith esign uiring	n you hfully ation Body
Memo Copy t 1. Tr ir 2. T	The The as an <u>ure</u> : <i>i</i>) No. .o: he Co iform he Co	and a requi d whe Appen	ssistar site Pr n requ dix 1, 2 sioner	rice wi rice fc ired. 2 & 3 /	II be i ir diri & two Speci	provi ect p > cop	ded or urchas ies of ¹ cretar	n the Se fin Fracin	date/ alised ng Map	through	oointed, negoti 60 scale	/ stip ation t.	ulate i will i, PW	d by be d Da RD fo	you. eposi Your <deckequ ate</deckequ 	ted ir s faith resign siring	h you hfully ation Body
Memo Copy t 1. Tr ir 2. T	The The as an <u>ure</u> : <i>i</i>) No. .o: he Co iform he Co	and a requi d whe Appen Appen ation.	ssistar site Pr n requ dix 1, 2 sioner	rice wi rice fc ired. 2 & 3 /	II be i ir diri & two Speci	provi ect p > cop	ded or urchas ies of ¹ cretar	n the Se fin Fracin	date/ alised ng Map	through	oninted, i negoti 60 scale am, Rev	/ stip ation t.	ulate i will i, PW	d by be d Da RD fo	you. eposi Your <dur (Requ ate or fav</dur 	ted ir s faith resign siring	h you hfully ation Body



Appendix 1 to Form A Requisition for Land

(i) Name of the District _____

(ii) Name of the Project _____

(iii) Details of Requisition of Land

District_

_____Revenue Circle ___

51.	Wilson / Ward	Rural/ Urban	Moura	Dag No.	Area to be acquired	1	Boundaries			
21.	St. Vittage/ Ward	Koraly ordan	wouza			N	5	E	w	
_							-	-	_	
_	-						-			

(iv) Total Area under Requisition (Acres) ____

(v) Are any religious structures, grave yard or tomb etc. are required for Acquisition? (Yes/ No) _____

(vi) If yes, reasons for such inclusion of religious structures

<Designation> <Requiring Body>



Appendix 2 to Form A Certificate with Requisition for Land

Name of the Project ____

- Certified that the project for which the land is required has administratively approved vide Department Letter No.: ______ dated ______ for direct purchase through negotiations with the land owners.
- (2) The estimated cost of the land is of Rs. _____ and necessary budget was sanctioned and funds are available towards cost of acquisition through direct purchase.
- (3) The Department undertakes to pay full amount in case of award by the District Level Land Purchase Committee (DLLPC), Rehabilitation and Resettlement Authority/ High Court/ Supreme Court as and when asked to do so by the Deputy Commissioner/ District Collector/ Appropriate Government.

<Designation> <Requiring Body>



Form-B: Agreement with Land Owner

An agreement made this ______ day of ______ 20___ between ______ hereinafter called the 'owner' (which expression shall unless repugnant to the context or meaning there of include his/ her heirs, executors) and the Requisitioning Agency represented by ______ hereinafter called the 'Requisitioning Agency', on the other part and recommended by District Level Land Purchase Committee (DLLPC).

AND WHEREAS the right, title and interest of the owner/ owners in the following land/ lands hereinafter called the said land/ lands is/ are as specified below:

Persons being the absolute owner/ owners of the property or having an interest therein capable of leading ownership ultimately hereinafter mentioned and hereby conveyed in the following shares, that is to say:

(1)	S/D/W of	Share
(2)	S/D/W of	Share
(3)	S/D/W of	Share

AND WHEREAS the Owner and the Requisitioning Agency agreed for payment of compensation at Rs.
(Rupees ______)

as a Lump-sum deal for an exte	nt of covering	in	Village/ Ward of	
Mouza/	Municipality/	Municipal	Corporation	Sub-division
District. The lun	np-sum deal rep	presents the	market value of th	he land including value of any
immovable property/ assets att	ached to the si	aid land and	value of standing	tree and crops, solatium, etc.
under the Act and over and ab	ove of these, th	nere are ince	ntive of direct pur	chase which also includes the
Rehabilitation and Resettlemer provided.	nt costs and al	so apportion	the same amon	g themselves as herein after

AND WHEREAS the Owner have no intention to raise any dispute regarding the contents and manner of this Agreement and the owner have no intention of making a reference to any court or authority, as far as the compensation, contents and manner of the Agreement are concerned.

Signatures of the Land Owners

- 1.
- 2.

3.

Signature of Requisitioning Agency

Attested by Member Secretary District Level Land Purchase Committee



Form-C: Agreement with Interested Persons other than the Land Owner

An agreement made this ______ day of _____ 20___ between _____ one part 'Persons interested' (which expression shall unless repugnant to the context or meaning thereof include their successors and assignees) and the Requisitioning Agency represented by _______ hereinafter called the Requisitioning Agency', on the other part and recommended by District Level Land Purchase Committee (DLLPC).

AND WHEREAS the right, title and interest of the owner/ owners in the following land/ lands hereinafter called the said land/ lands is/ are as specified below:

Where the land/ lands are held by the interested party/ parties under the owners named herein above with respective terms and nature of interest:

(1)	S/D/W of	Definite Terms and nature of interest
(2)	S/D/W of	Definite Terms and nature of interest
(3)	S/D/W of	Definite Terms and nature of Interest

the provisions.

AND WHEREAS the interested parties have no intention to raise any dispute regarding the contents and manner of this Agreement and the owner have no intention of making a reference to any court or authority, as far as the compensation, contents and manner of the Agreement are concerned.

Signatures of Persons interested in land

1.
2.
3.

Signature of Requisitioning Agency

Attested by Member Secretary District Level Land Purchase Committee

Annexure-3

Calculation of Direct Purchase Price

The Compensation of Land Acquisition as per Section 26 to 30 of the RFCTLARR Act 2013 is shown below:

1. Section 26 of RFCTLARR Act 2013

- a) The base rate of land (Sub-section (1) of Section 26 of RFCTLARR Act 2013) will be determined by the highest value among:
 - The market value, if any, specified in the Indian Stamp Act 1899 for the registration of sale deeds
 or agreements to sell, as the case may be, in the area, where the land is situated;
 - The average sale price of similar type of land situated in the nearest village or nearest vicinity area; and
 - Consented amount of compensation as agreed upon under sub-section (2) of section 2 of RFCTLARR Act 2013 in case of acquisition of lands for private companies or for public private partnership projects
- b) The market value of land shall be multiplied by a factor (Sub-section (2) of Section 26 of RFCTLARR Act 2013), of i) 1.00 (One) for land in urban areas or, ii) 1.5 (one and half) if the radial distance of the land is up to 10 km from the nearest urban area or, iii) 2.00 (two) if the radial distance of the land is beyond 10 km from nearest urban area (Ref. Notification No. RLA 300/2013/Pt-II/7 dated 22nd Dec 2014 of Govt. of Assam)

2. Section 29 of RFCTLARR Act 2013

- a) Market value of building and other immovable property and assets attached to the land will be calculated by the competent Engineer or any other specialist in the relevant field (*Ref. sub-section* (1) of Section 29).
- b) Value of trees and plants attached to the land will be calculated by the experienced persons in the field of agriculture, forestry, horticulture, sericulture or any other relevant field, as the case may be (Ref. sub-section (2) of Section 29).
- c) Value of standing crops damaged during the process of land acquisition will be calculated by the experienced persons in the field of agriculture (*Ref. sub-section (3) of Section 29*).

3. Section 30 of RFCTLARR Act 2013

- a) A Solatium of 100% on the compensation amount of land, immovable assets attached with the land and standing crops will be added to determine the total compensation (*Ref. sub-section (1) of* Section 30 of RFCTLARR Act 2013)
- b) Individual awards detailing the particulars of compensation and details of payment of compensation as specified in Schedule I of the RFCTLARR Act 2013 will be issued (*Ref. sub-section (2) of Section 30* of RFCTLARR Act 2013)
- c) The land value defined u/s 26 of RFCTLARR Act 2013, will also attract an amount calculated at 12% per annum for the period commencing on and from the date of notification till the date of award (*Ref. sub-section (3) of Section 30 of RFCTLARR Act 2013*).



4. Simple valuation of immovable assets attached to the land

To facilitate quicker and simpler valuation on immovable assets on the land to be acquired, a few typical specifications of different categories of all possible immovable assets, attached to land may be defined. The guidance price of these typical assets may be prepared and vetted through appropriate authority. The valuation of immovable assets attached to the land will be calculated on pro-rata basis of the guidance price, without depreciation, of the respective asset.

5. Direct Purchase Price

The land owners will get an incentive of 25%, inclusive of R&R Benefits, on the compensation calculated as per provisions of Section 26 to 30, Valuation of immovable assets & Schedule I of RFCTLARR Act 2013, as he has readily agreed to be a part of the project.

The Price of Direct Purchase (DP) will be:

$DP = 2.5 \times \{ \{R \times M \times A\} + \{B + O\} \} + \{0.12 \times Y \times \{ \{R \times M \times A\} + \{B + O\} \} \}$

where:

2

R is the base rate of Land

M is the Multiplier

A is the affected area

B is the market value of Buildings

O be cost of all immovable assets & standing crops

Y1 is the year from date of notification to award of compensation

The Direct Purchase method will be all encompassing and inclusive of all compensation and R&R benefits, as specified in 2nd Schedule of RFCTLARR Act 2013 or in R&R benefits of Multilateral Development Banks (MDBs) for Titleholders. The purchase price of land shall be fixed based on negotiations and mutual consent, hence no separate rehabilitation and resettlement benefits shall be payable to the land owners.

¹ Whole number or proper or improper fraction, as the case may be

RAJESH KEMPRAI, Commissioner & Special Secretary to the Government of Assam, Public Works (Roads) Department.

Guwahati : Printed and Published by the Director, Directorate of Printing & Stationery, Assam, Guwahati-21. Extraordinary Gazette No. 105 - 50 + 10 - 22 - 01 - 2021, (visit at dpns,assam.gov.in)



Annexure 6

Labour Management Plan



Introduction

This Plan describes the requirements for the civil contractors about labour and working conditions applicable during the design, construction, and decommissioning phases of the ASOM-MALA project. It aims to ensure the management and control of activities that may pose labour-related risks. This Plan setsout potential impacts and consequences and describes how they will be mitigated.

Scope

This Plan describes the requirements and expectations in terms of compliance, reporting, roles, supervision, and training with respect to labour and working conditions, including camp accommodation. It covers all production activities for Upstream Facilities, the Pipelines, and the Power Plant. This Plan is expected to be adopted and applicable to all civil contractors.

Objectives

The objectives of this Plan are to:

- Promote fair and equitable labour practices for the fair treatment, non-discrimination and equal opportunity of workers.
- Establish, manage, and promote a healthy management-worker relationship.
- Protect workers' rights including migrant and third-party workers.
- Promote healthy, safe, secure, and comfortable accommodation that does not impact negatively on the communities in the surrounding area.



Sub- category	Worker impacts\risks	Project impacts\risks	Mitigation measures	Monitoring	Monitoring frequency	Responsibility
Recruitment andselection – how workers enter the organisation.	Perception of unfairrecruitment and selection practices.	Community tensions – stopwork practices that affect productivity.	Human Resources policy and/or procedure that covers recruitment andselection processes including at least: • Selection criteria of each position • Method of recruitment • Places of recruitment • Transparency clauses • Use of Landowner Company\Integrated Land Group structures	Assessment	Quarterly	Contractor
			 National content strategy that is transparent, well communicated and implemented to: Maximize work opportunities for local citizens and recruit in accordance with the geographic priorities determined by the production organization Enhance local employees' skills base through training and development programs 	Verification	Monthly	Contractor

Labour and Working Conditions Management Plan



Sub- category	Worker impacts\risks	Project impacts\risks	Mitigation measures	Monitoring	Monitoring frequency	Responsibility
	Recruitment of individuals who, by virtue of age, wouldbe exposed to hazardous situations and be subject to impaired social development.	Increased health and safety risk to workforce, potential non- compliancewith national labour laws,and reputational risk to Project.	Human Resources and contracting policies and/or procedures that cover recruitment and selection processes that specifically address issues associated with child labour.	Verification	Biannually	PWD/ Contractor
Conditions of employment –salaries/ wages/ benefits.	Perceptions that wages, salaries andbenefits are poor orthat foreigners are treated better and receive better conditions of employment.	Industrial action - work stoppages, absenteeism,sit- ins, sabotage.	 Human Resources policy and/or procedure that describes at least the following: Contract arrangements and content Equal pay for equal work How wage surveys will be conducted to assess local conditions and industry averages Process for pay increases Work bands and parallel pay scales 	Verification	Quarterly	Contractor
			An effective employee complaints/grievance process.	Assessment	Monthly	Contractor
Labour relations – cultural	• Different cultures meeting	Conflict arises between	Cultural awareness programs during induction and 'lunch and learns'.	Verification	Quarterly	Contractor
diversity.	in the workplace – feelings of	different cultures or tribes	Supervisors to undergo compulsory cultural awareness training.	Verification	Quarterly	Contractor



Labour relations	distrust and suspicion of other cultural groups • Perception that one's culture is not respected or valued	resulting in tension, which could lead to violence and work stoppages. • Foreign workers feel threatened and leave, resulting in skills gap Workers embark	 A code of conduct to cover: Respect for different cultures Acknowledgement of cultural differences in respect to diet, religious ceremonies and so forth Non-discrimination and equal opportunity Harassment, types and consequences Community "do's and don'ts" Human Resources policy and/or 	Verification	Quarterly Monthly	Contractor
- conflict handling.	aggrieved and don't know how to vent their grievances.	on various forms of industrial action. They take matters into theirown hands, which results inviolence and conflict that affects workplace harmony.	 Procedure that contains at least: A worker grievance procedure A disciplinary procedure Workplace rules and regulations A demobilization procedure Industrial action handling protocols Workers to be informed of these procedures during induction training. Supervisors to undergo training on allthese procedures. Female grievance officers are made available tofemale members of the workforce. Metrics with leading and lagging indicators to be kept in order to highlight labour relations areas in need of remedial action. 		Montiny	
Labour relations – worker engagement mechanisms.	• Workers are not informed of activities or	• Industrial action due to rumours or incorrect	Effective communication and engagement mechanisms including atleast the following:	Assessment	Monthly	Contractor



	 events that affect them Workers are unable to communicate collective issues that bother them Rumours\ misinformation spreads that concerns workers 	perceptions Poor morale and an unproductive workforce	 Worker committees Regular written communications that go to all workers describing relevant operations activities Use of notice boards. Use of toolbox talks. Ongoing supervisor-led communications Workers have the right to form or joina workers' organization such as a union. 			
Project retrenchment effects on construction activities.	 Loss of work and associated resentment towards Contractors Increased unemployme nt Community and household-level adjustments from cash- based to subsistence- based livelihoods for many demobilised workers Family and community impacts 	 Increase in lawlessness of communities posing security threats for operations Decrease in morale of existing workers, leading to loss of productivity Blockades and disruption to supplylines Damage to Project assets resulting from retribution 	 Comprehensive retrenchment procedure and strategy, which includes: Timing and number of workers to be retrenched – a staggered approach A communications strategy to minimise misinformation and rumours Alignment with community development activities Complaints/grievance process to facilitate employee and contractor dispute resolution relating to retrenchment Personal viability training Engagement and consultation of relevant stakeholders, including families of retrenched workers Consistent application of retrenchment packages to minimise the risk of inequitabletreatment 	Assessment	Quarterly	PWD/ Contractor



Labour Accomm	generated through loss of work by community/ family members	anagement				
Labour accommodation building specifications (camps).	Accommodation is considered sub- standard which leads to discontent amongst the residents and concerns about perceived health risks.	Workers have low morale and perceive The Contractor to not care about their welfare, which in turn affects motivation and productivity.	 Build camps to the minimum camp specifications for production accommodation. In the event of new construction, the following Construction phase plans will be applied as necessary: Minimum Health Requirements for Project Execution Minimum Camp Specifications for Operations Accommodation HSE Plan Emergency Response Plan. Security Management Plan 	Verification	Quarterly	PWD/Monitoring Consultant
Camp management practices.	Residents do not live in harmony andthe potential for conflict rises. Residents do not know how to complain or make agrievance.	Conflict escalates.	If a contractor is used to manage camps, they must have a proven trackrecord. Implement an induction program to beattended by all residents that covers at least the following: • Camp rules and regulations • Code of conduct • Camp grievance mechanism • Camp disciplinary procedure • Complaints system for food,dining,	Verification	Monthly	Monitoring Consultant



criterion. Keep separate but equal male and female accommodation. Implement appropriate levels of safety and security practices and ensure that only residents are	 housekeeping and maintenance Camp committee system Community relations cultural awareness Health, safety and security Keep committee minutes, records of all training conducted, complaints, grievances and breaches of discipline. Use this information to track trends and for remedial action purposes. Implement a mechanism for dialogue with camp residents on key issues such as food, dining, housekeeping, recreational activities and camp rulesand regulations. Undertake room allocations in an open and transparent manner using only employment seniority as a 	
	criterion. Keep separate but equal male and female accommodation. Implement appropriate levels of safety and security practices and	



East and diving	Food is not	• Workers embark	Procure camp supplies according to the operations procurement and supply chain management practices. Do not procure from vendors if it maylead to higher prices for local communities or encourage in- migration into the area.	Assessment and	Monthly	Maritaria
Food and dining.	 Food is not culturally appropriate Queues arelong The dining experience is a frustrating one leading to incidents in the dining hall between workers and n kitchen staff 	 Workers embark on industrial action Incidents increase in the dining halls which could escalate to violence. Morale is low which leads to poor productivity 	 Provide food that will ensure a balanced diet, is culturally appropriate and has been approved by a qualified nutritionist. Provide safe, potable water at all work sites, accommodation, dining and recreation areas. Provide the opportunity for feedback on food and dining by a comments or complaints system that is easy for residents to use, as well as via regular meetings with worker nominated representatives. Complaints must be tended and tracked for remedial action. Ensure that dining halls have adequate seating, condiments, cutleryand crockery, serving areas and catering staff so that the dining experience is an efficient and pleasant one. Dining times to be communicated to all residents and to fit in with work requirements. Ensure that kitchen staff comply with all health regulations. Meet all the health, hygiene and food safetyrequirements described in 	Assessment and verification	Monthly	Monitoring Consultant



			the Minimum Health Specification Guidelines.			
Maintenance.	• Equipment breaks down affecting accommodation standards.	• Worker health, safety and general welfare are affected, which in turn could affect the motivation and productivity of workers.	 Provide an efficient system for routine and preventive maintenance. Ensure that there are enough spare parts available for all critical equipment. 	Verification	Monthly	Monitoring Consultant
Laundry.	• Workers have to wear dirty Personal Protective Equipment (PPE) or have to be issued with extra PPE.	• Workers do not wear the appropriate PPE or wear dirty PPE, which may affecttheir health and safety.	 Ensure workers are provided with sufficient quantities of PPE. Provide a laundry system with a 24-hour turnaround time available at least three times a week. Clean sanitary facilities daily to ensure health and hygiene standards are met. Issue camp residents with soap and towels. Ensure all sanitary facilities have paper towels/hand blowers, toilet paper and soap for hand washing. 	Verification	Monthly	Monitoring Consultant



Housekeeping.	• The general appearance of the camp deteriorates making camp life unpleasant.	The overall camp experience is compromised which in turn leaves workers demoralized and unproductive.	 Ensure that campgrounds and common areas are routinely cleaned and organized with appropriate signages in place. Establish easily accessible, designated smoking areas which are clearly highlighted and regularly cleaned. 	Verification	Monthly	Monitoring Consultant
Recreation.	• Workers spend most of their time inthe camps and could become disenchanted and bored. They may want to leave the camps and go into the local towns and villages in search ofrecreation.	Tensions arise from the local communities as workers impact their activities in search of recreation. An increase in alcohol consumption and prostitution could result due to the influx of workers into local communities.	 Provide appropriate recreational facilities and activities. These shouldbe discussed with the camp residents committee. Ensure that equipment and facilities are kept clean and well maintained. 	Assessment	Quarterly	Monitoring Consultant
Security.	 Inconsistent and aggressive behavior of security personnel towards workers can result in tensions and conflict in the workplace and a perception of 	 Insufficient training and control of security personnel can lead to the inappropriate use of force, while protecting Project workers and assets, or 	 Ensure that camp security personnel meet at least the following requirements: Have not been implicated in past abuses Are trained in appropriate conduct towards workers and community members including: Exercising constraint and caution and understand how force may be used 	Assessment	Quarterly	Monitoring Consultant



	human rights abuses.	inappropriate behaviour towards local populations, resulting in human rights claims.	 Respecting human rights Behaving consistently Knowing and abiding by applicable laws Fostering good community relations through their interaction and behavior towards the workforce and communities 			
Community relations.	Communities are negatively impacted by camp activities: noise, waste, traffic, lighting and so forth.This may result in negative actions towards camp operations such as road closures and the prevention of workers or suppliers from entering the worksite.	 Workers are stopped from going to work, which affects productivity 	 Implement control measures to avoid / minimize the impacts of camp and living conditions on communities. Limit foreign worker interaction with communities and provide cultural sensitivity awareness training to facilitate appropriate interaction withcommunities. 	Assessment	Quarterly	Monitoring Consultant



Annexure 7

Gender Action Plan



Gender Action Plan

The Gender Action Plan covers two segments of women: one, the women workforce employed in the construction work and second, the local women and girls living in the villages located in the vicinity of the project. Regarding the first, there are various constitutional and legal provisions for gender equality and women's empowerment, some of which are listed below:

Equal Remuneration Act, 1973 provides for payment of equal remuneration to men and womenworkers for the same work of similar nature without any discrimination. To ensure social security to the workers including women in the unorganized sector, the Government has enacted the Unorganized Workers' Social Security Act 2008.

The Maternity Benefit Act, 1961 and **The Maternity Benefit (Amendment) Act, 2017** regulateemployment of women in certain establishments for a certain period (26 weeks) before and afterchildbirth and provides for maternity and other benefits.

The Sexual Harassment of Women at Workplace (Prevention, Prohibition and Redressal) Act (POSH), 2013

The Vishakha Guidelines were a set of procedural guidelines for use in India in cases of sexual harassment. They were promulgated by the Indian Supreme Court in 1997 and were superseded in 2013 by the Sexual Harassment of Women at Workplace (Prevention, Prohibition and Redressal) Act, 2013, which covers all women, irrespective of their age or employment status and protect them against sexual harassment at all workplaces both in public and private sector, whether organized or unorganized.

Sexual harassment includes such unwelcome sexually determined behavior (whether directly or by implication) as a) physical contact and advances; b) a demand or request for sexual favors; c) sexually colored remarks; d) showing pornography; e) any other unwelcome physical verbal or non-verbal conduct of sexual nature.

Where any of these acts is committed in circumstances where the victim has a reasonable apprehension that in relation to the victim's employment or work whether she is drawing salary, or honorarium or voluntary, whether in government, public or private enterprise such conduct can be humiliating and may constitute a health and safety problem.

In addition to ensuring compliance with the other provisions stipulated, the Sexual Harassment Act casts certain obligations upon the employer to, inter-alia,

▶ provide a safe working environment

► display conspicuously at the workplace, the penal consequences of indulging in acts that may constitute sexual harassment and the composition of the Internal Complaints Committee

▶ organize workshops and awareness programmes at regular intervals for sensitizing employees on the issues and implications of workplace sexual harassment and organizing orientation programmes for members of the Internal Complaints Committee

▶ treat sexual harassment as a misconduct under the service rules and initiate action for misconduct.



► The employer is also required to monitor the timely submission of reports by the Internal Complaints Committee.

Women in Construction Activities

The construction contractor will set up their construction camps on identified locations where labor force required for the construction activities will be provided with temporary residential accommodation and other necessary infrastructure facilities. The labor force required for the construction activities will mostly be of semi-skilled and high-skilled categories. In addition, there will be requirement of unskilled labor where women will certainly contribute. Apart from this, women as family members of the skilled and semi-skilled laborers may also stay in the construction camps and will be indirectly involved during the construction phase. The families of labor will include their children also. Foreseeing the involvement of women both directly and indirectly in the construction activities, certain measures are required to be taken towards welfare and wellbeing of women and children in particular during the construction phase.

Specific Provision for Women in the labour Camps

It needs to be pointed out that females along with the male members of the family may be engaged in the construction work and stay in temporary construction camps. They are likely to face many adverse conditions and realizing this, several welfare provisions mentioned under this section have been planned directed to cover all the women and children living in the construction camp.

Temporary Housing

During the construction work phase, the families of laborers/workers should be provided with residential accommodation suitable to nuclear families.

Health Centre

Health problems of the workers should be taken care of by providing basic health-care' facilities through health centers temporarily set up for the construction camp. The health center should have at least a visiting doctor, nurses, general duty staff, free medicines and minimum medical facilities to tackle first-aid requirements or minor accidental cases, linkage with nearest higher order hospital to refer patients of major illnesses and critical cases. Apart from this, the health center should be provided with regular vaccinations required for children.

Day Crèche Facilities

It is expected that among the women workers there will be mothers with infants and small children. Provision of a day crèche may solve the problems of such women who can leave behind their children in such crèche and work for the day in the construction activities. The crèche should be provided with at least a trained worker to look after the children. The worker, preferably women, may take care of the children in a better way. In cases of emergency, she, being trained, can tackle the health problems of the children and can organize treatment linking the nearest health center.

Proper Scheduling of Construction Works



Owing to the demand of a fast construction work it is expected that a 24 hours long work schedule would be in operation. Women should be exempted from night shifts works as far as possible.

Education Facilities for children

The construction workers are mainly mobile groups of people. They are found to move from one place to another taking along their families with them necessitating the need for educating their children at the place of their work. For this at least primary schools are required to be planned near the construction camps. Wherever feasible, day crèche facilities could be extended with primary educational facilities. Alternatively, evening classes can be arranged for these children in the local schools.

Women in the villages in the project area

There is likelihood of Sexual Harassment of women and instances of Gender Based Violence due to the influx of the large number of outsiders, construction labour who will be staying in the area for the entire duration of construction and the drivers, cleaners and a host of transporters and petty traders who will be frequenting the area. A proper code of conduct for the resident work force and guidelines for the visitors will be put in place to deter them from any unwarranted behavior towards local women and girls.

The POSH/PASH of the project proponent will be prominently displayed at the labor camps and work sites. Section on GBV and the salient features of PASH/POSH will also be included in the orientation training modules for the labour and staff. At the time of joining, the staff and labour will have to sign the Code of Conduct and give to the HR department for filing.

Gender Based Violence

GBV is any harmful act that is perpetrated against a person's will and that is based on sociallyascribed gender-related differences between people. It includes acts that inflict physical, sexual or mental harm or suffering, threats of such acts, coercion, and other deprivations of liberty. These acts can occur in public or in private.

Sexual exploitation and abuse (SEA) is any actual or attempted abuse of a position of vulnerability, differential power, or trust, for sexual purposes, including, but not limited to, profiting monetarily, socially or politically from the sexual exploitation of another. Project beneficiaries and members of project-affected communities, especially women, may experience SEA. Sexual harassment (SH) includes unwelcome sexual advances, requests for sexual favors, and other unwanted verbal or physical conduct of a sexual nature. SH may occur between personnel/staff working on the Project.

The Activity Plan defines Gender-Based Violence (GBV), describes the mechanism available to address such incidents, assesses the project scenario and potential risks for GBV and develops a plan for building capacity and increasing awareness amongst workers, laborers regarding socially/culturally appropriate behavior that would ensure that the project community and women in particular are safe, secured, and not vulnerable to abuse.



Objective	Activity	Responsible Agency
Assess Potential Risk of GBV	Rapid assessment of worksite, project footprint (e.g. community structure, local self-governance, national regulations, history of incidence), type of workers (local ormigrant) for possible GBV risk.	As part of the social impact assessment (to be updated at the time of construction).
Inclusive development	 Engage women in project planning and implementation Incorporate women's feedback in project design and construction schedule Organize systematic consultations with women to ensure continuous feedback on projects and identify any gender- sensitive adverse impacts 	
Training – women	 Sensitization of women on GBV and women's rights to avoid/avert such incidents Sensitization of women on actions to be taken in caseof GBV 	
Training – Men	 Sensitization of male workers on GBV and women's rights to avoid/avert such incidents Sensitization of male workers on actions to be takenin case of GBV Sensitization of male workers on appropriate socially and culturally acceptable behaviour towards women Training of managers on methods of dealing with cases of GBV 	
Awareness generation	 Distribution of leaflets propagating gender-appropriate behaviour Signing of self-declaration format on commitment towards gender-sensitive behaviour 	

Table 7: Sample GBV Prevention Action Plan

Special Measures for Controlling STD and AIDS

Solitary adult males usually dominate the labor force of construction camps. They play a significant role in spreading sexually transmitted diseases. In the construction camps as well as in the neighboring areas they are found to indulge in physical relations with different women. This unhealthy sexual behavior gives rise to STDs and AIDS. While it is difficult to stop such activities, it is wise to make provisions for means of controlling the spread of such diseases. Awareness camps for the target people, both in the construction camp and neighboring may help to a large extent in this respect for controlling the deadly disease.

Gender Monitoring Indicators

Following indicators would be used to adequately monitoring the Gender and Accountability Action Plan:

- Number of women employed as a percentage of total persons employed in construction activities.
- Number of women workers earning same wage as men workers, as a percentage of total womenworkers employed in construction activities.



- Availability of basic amenities and separate toilet at campsite.
- Constitution of "GRC" at site to register cases of sexual harassment.
- Number of CoCs signed vis-a-vis number of labour and staff.
- Addition of salient features of PASH/POSH in the TBT.

Appointment of Special Officer

An officer shall be inducted as GAAP officer and shall be responsible for the implementation of the GAAP, SMP and EMP along with grievance redressal. The Environment and Social Expert of the External Monitoring Consultant can be nominated as the GRO. He should maintain all records related to Actions taken under the Gender Action and Accountability Plan, grievances received, and decisions taken in the meetings of the GRC and also act as the coordinator between the different agencies involved in the implementation of the project.



Annexure 8

Assam Land Acquisition on Factor/ Multiplier of Acquired Rural Land



পঞ্জীজুক্ত নম্বৰ - ৭৬৮ /৯৭

Registered No.-768/97



THE ASSAM GAZETTE

অসাধাৰণ

EXTRAORDINARY

প্ৰাপ্ত কৰ্ত্তুত্বৰ দ্বাৰা প্ৰকাশিত

PUBLISHED BY THE AUTHORITY

নং 295 দিশপুৰ, মঙ্গলবাৰ, 23 ডিচেম্বৰ, 2014, 2 পৃহ, 1936 (শক) No. 295 Dispur, Tuesday, 23rd December, 2014, 2nd Pausa, 1936 (S.E.)

GOVERNMENT OF ASSAM ORDERS BY THE GOVERNOR REVENUE & D.M. (L.R.) DEPARTMENT : : LAND ACQUISITION BRANCH

NOTIFICATION

The 22nd December, 2014

No RLA 3002013Pt-107 - Whereas sub-section [1] of section 26 of the Right to Fair Compensation and Transparency in Land Acquisition, Rehabilitation and Resettlement Act, 2013 (30 of 2013) [hereinafter referred to as "the said Act) the Collector has to determine the market value of the land to be acquired;

And whereas, as per sub-section (2) of section 26 of the said Act, the market value calculated as per sub-section (1) of section 26 of the said Act shall be multiplied by a factor as specified in the First Schedule of the said Act;

And whereas, as per the First Schedule of the said Act, the manner of determination of value of land in case of rural areas is 1.00 (one) to 2.00 (two) which is based on the distance of project from Urban area, is to be notified by the appropriate Government;

And whereas, as per sub-clause (i) of clause (e) of section 3 of the said Act, the Government of Assam is an appropriate Government in relation to the land situated within the territory of the State of Assam; and

Now, therefore, in exercise of the powers conferred under sub-section (1) and (2) of section 26 read with First Schedule of the said Act, and of all other powers enabling on its behalf, the Government of Assam hereby notifies that when the land to be acquired is situated in rural area, the factor by which the market value as calculated by the Collector as per sub-section (1) of section 26 of the said Act, will be equal to 1.5 (one and half times) if the radial distance of the land is up to 10 Km. from urban area and equal to 2 (two times) if the radial distance of the land is beyond 10 Km from urban area.

> S. C. DAS, Addl. Chief Secretary to the Govt. of Assam, Revenue & D.M. Department, Dispur.

Guwahati -- Printed and Published by the Dy. Director (P & S), Directorate of Ptg. & Sty. Assam, Guwahati-21. Ex Gazette No. 589 - 300 + 10 - 23 - 12 - 2014.



Annexure 9

Addendum to R&R Policy Framework of Assam State Roads Project, Feb 2018



ASSAM STATE ROADS PROJECT

Addendum to Resettlement Policy Framework

1. INTRODUCTION

The Policy and Legal Framework relating to land and resettlement and rehabilitation (R&R) of Assam State Roads Project was promulgated and in operation since year 2012 for the project. The Government approved the R&R policy framework and Entitlement Matrix indicating quantum of compensation/assistance to the various impact categories vide notification no. RBPC.723/2010/75 dtd 17th April,2012. The land acquisition process for the project are being followed under the provision of the Land Acquisition Act.1894 and 95% land for the project have already been acquired.

The revision of policy however becomes necessary as the Government of India has brought in force a new act viz, the "Right to Fair Compensation and Transparency in Land Acquisition and Rehabilitation and Resettlement Act.2013" (RFCTLARR) with effect from 1-1-2014. The existing project R&R Policy including Entitlement Matrixhas therefore been revised incorporating and incompliance to the provisions of the RFCTLARR. Since the LA process following the RFCTLARR Act.2013 will take considerable time and the project is in advance stage, the land acquisition for the project will follow the process of Assam Land (Requisition & Acquisition) Act.1964 by amending the Entitlement Matrix ensuring that the compensation and R&R assistance are as per prescribed in the RFCTLARR Act.2013. The land will be acquired following the process of Assam Land Act, 1964 but the compensation and R&R assistance will be paid as per the amended entitlements presented below. The revised entitlement provisons provided in this Addendum is applicable retroactively for land notified for acquisition after January 1, 2014.

THE KEY PROVISION OF ASSAM LAND (REQUISITION AND ACQUISITION) ACT, 1964.

The Assam Land (Requisition and Acquisition) Act.1964 has came into force from 3rd August,1964. If the opinion of the State Government or any person authorized in his behalf by the state Government it is necessary so to do, for maintaining supplies and services essential to the life of community of for providing proper facilities for accommodation, transport, communication, irrigation, flood control and anti erosion measures including embankment and drainage or for providing land individually or in groups to landless, flood affected or displace person, the state Government or the person so authorized, as the case may, may, by order in writing, requisition any land and may make such further orders as appear to it or to him be necessary or expedient in connection with the requisition.

1. When it is necessary to requisition any land, the person interested in the land shall be informed of the intension of requisitioning his land in the form of a notice in Form "A". The person interested may make written representation, if any, against it within 15 days from



the date of receipt of such information.

2. An order of requisition under S.3(1) shall be in Form "B"

3. An order S.4(1) of the Act. Shall be in Form "C" where the surrender or delivery of possession is to be made to any person other than the collector, the later shall issue an order authorizing the person before an order for surrender or delivery of possession is issued.

4. Where any land has been requisitioned under S.3, the state Government may acquire such land under S. 6(1) or S.9(1) publishing notice in official Gazette in Form "D" or Form "F"

5. After the publication of a notice under S.6(1) or S.9(1), the collector shall cause public notice to be given at convenient place, stating that the State Government has acquire the land, and that claims to compensation for all interest in such land may be made to him.

3. THE RIGHT TO FAIR COMPENSATION AND TRANSPARENCY IN LAND ACQUISITION, REHABILITATION AND RESETTLEMENT (RFCTLARR) ACT, 2013

The Right to fair Compensation and Transparency in Land Acquisition, Rehabilitation and Resettlement Act (2013) is applicable to the whole of India except the state of Jammu and Kashmir. The provisions of this Act relating to land acquisition, compensation, rehabilitation and resettlement, shall apply, when:

- Government acquires land for its own use, hold and control, including land for Public sector undertakings.
- Government acquires land with the ultimate purpose to transfer it for the use of private companies for stated public purpose
- Government acquires land for Public Private Partnership Projects.
- Schedule I outlines the proposed minimum compensation based on a multiple of market value.
- Schedule II through VI outlines the resettlement and rehabilitation entitlements to land owners
 and livelihood losers, which shall be in addition to the minimum compensation per Schedule I.

Below elaborates some important provisions:

- Section 16 of the Act briefs on the preparation of RAP, publication and public hearing of RAP. Relevant points include: (a) Upon the publication of the preliminary notification by the collector, the Administrator for Rehabilitation and Resettlement shall conduct a survey and undertake a census of the affected families.
- A draft Rehabilitation and Resettlement Scheme shall be prepared by the Administrator which shall include particulars of the R&R entitlements of PAPs. The draft shall include time limit for implementing the Scheme. The Scheme shall be discussed in the concerned Gram Sabha or Municipalities.



- A public hearing shall be conducted after adequate publicity about the date, time and venue in the affected area. Following the public hearing, the Administrator shall submit the draft Scheme along with a specific report on the claims and objections raised in the public hearing to the Collector.
- As per Section 25, the Collector shall make an award within a period of twelve months from the
 date of publication of the declaration and if no award is made within that period the entire
 proceedings for the acquisition of the land shall lapse, provided that the appropriate Government
 shall have the power to extend the period in circumstances justifying the same and any such
 decision to extend the period shall be recorded in writing and be notified and uploaded on the
 website of the authority concerned.
- Section 25, 29 and 30 of the Act briefs on the methodology of determining the market value of the land and other properties.
- After determining the total compensation to be paid, a "Solatium" as prescribed in the Act shall be added to the compensation.

Issues and Quantum of LA: After the effectiveness of RFCTLARR from January 1, 2014, the balance land remained to be acuired is 5.6 hectares. Diifferential compensation amount to be paid is for 13.5 hectares of land as the awards for this quantum of land was declared after January 1, 2014.

4. ENTITLEMENT MATRIX FOR RESETTLEMENT AND REHABILITATION

Following the principles and requirements of new LA and R&R Act 2013 (RFCTLARR), a revised Entitlement Matrix has been prepared for the project and presented in Table 1.

SI. No.	Category	Type of Loss	Entitlements	Details	
1	Private Property	Loss of Land (Agricultural, Homestead, Commercial)	 a. Land will be acquired under Assam Land (Requisition & Acquisition) Act. 1964 and compensation will be paid as per the provisions of RFCTLARR Act. 2013. b. Annuity/ lump sum or employment benefits as per schedule 2 of RFCTLARR Act2013, will be provided to all those who become landless or already be marginal land owners and also those who lose more than 1 hectare of unirrigated or half hectare of irrigated land 	Higher of (i) marked value as per Indian Stamp Act, 1899 for the registration of sale deer or agreements to sell, in the area where land it situated; or (ii) average sale price for simila type of land, situated in the nearest village of nearest vicinity area ascertained from the highest 50% of sale deeds of the preceding 3 years;	

Entitlement Matrix (Table-1)



SI. No.	Category	Type of Loss	Entitlements	Details
				Market value to be multiplied by factor 1.5 (one and half times) for land within the radial distance of 10 km from the urban area and 2 (Two times) if the radial distance of the land beyond 10 Km from the urban area. Plus 100 % solatium and 12% interest from date of preliminary notification to award.
2	Private Property	Loss of residential structure	 In addition to compensation for land and assistance above under sl. No.1 a. Replacement value of the structure and other assets as per current PWD scheduled rates without deducting depreciation value and with 100% solatium. b. Right to salvage material. c. All physically displaced families will receive one time subsistence allowance of Rs. 36000. d. All physically displaced families will receive one time shifting assistance of Rs. 50000. e. All physically displaced families will receive one time resettlement allowance of Rs. 50000. f. For those who lost a house and have to relocate will be provided an alternative house as per IAY specifications in rural areas; and in urban areas a house will be provided which will not be less than 50 sq. m. or cash Rs 1,50,000 in lieu of house g. For partially affected structure, additional 25% of structure value will be given. 	The stamp duty and other fees payable for registration of house allottedshall be borne by the Project
3.	Private Property	Loss of commercial s	In addition to compensation for land and assistance above under sl. No.1 a. Replacement value of the structure and other assets as per current PWD scheduled rates without deducting depreciation value and with 100% solatium.	



SL. No.	Category		Type of Loss	Entitlements	Details
				 b. Right to salvage material. c. All physically displaced families will receive one time subsistence allowance of Rs. 36000. d. All physically displaced families will receive one time shifting assistance of Rs. 50000. e. All physically displaced families will receive one time resettlement allowance of Rs. 50000. f. f. For partially affected structure, additional 25% of structure value will be given. 	
4.	Private Property	Impact to Tenants	Tenant Residential	 a. One month notice to vacate the rental premises b. Rental allowance at Rs. 2000/- per month in rural area and Rs. 3000/- per month in urban areas for six month. c. Shifting assistance of Rs. 10,000/- 	18
			Tenant: Commercial	 a. One month notice to vacate the rental premises b. Rental allowance at Rs. 2000/- per month in rural area and Rs. 3000/- per month in urban areas for six month. c. Shifting assistance of Rs. 10,000/- d. Commercial tenants will receive one time grant of Rs. 25000/- for loss of trade/self employment. 	
			Tenant: Agricultural	In case of agricultural tenants advance notice to harvest crops or compensation for lost crop at market value of the yield determined by the Agricultural Department.	
5.	Illegal use of RoW	Impact to Non Title Holder	Encroachers	a. Replacement cost of the affected structure calculated at current PWD scheduled rates without deducting depreciation value. b. Right to salvage material. b. Advance notice for harvesting crop.	
			Squatters (Residential/Commercial)	 a. Replacement cost of the affected structure calculated at current PWD scheduled rates without deducting depreciation value. b. Right to salvage material. c. Shifting allowance of Rs. 10,000/- d. Transitional allowance of Rs. 12000/- 	



Annexure 10

Terms of Reference of RP Implementation Agency



1. Background

The Asom Mala program will be executed by the Chief Engineer (EAP), of PWRD, GoA. A Program Management Unit (PMU) at Guwahati is formed under the Chief Engineer (EAP). A Project Coordination and Management Consultant (PCMC) has been selected to assist the PMU for planning, execution and monitor the Asom Mala program. The Detailed Project Report (DPR) of roads is being prepared by the DPR Consultants. There will be Authority Engineer/ Construction Supervision Consultants (CSC), who will act as designated Engineer for the civil works contract with contractors to execute the civil construction. The Asom Mala program will be implemented through the Project Implementation Units (PIU) constituted as district level PWRD divisions.

The Assam Secondary Road Network Improvement Project (ASRIP), through loan assistance from the Asian Infrastructure Investment Bank (AIIB), is one of the projects under Asom Mala program. A Resettlement Planning Framework (RPF) for ASRIP, is being prepared with Direct Purchase Policy of the state, relevant national and state Acts, Rules, Policies and Guidelines and Environmental and Social Framework (ESF) of AIIB. The RPF outlines objectives, policy principles and procedures for land purchase, land acquisition, compensation, mitigation measures and other assistance for Displaced Persons (DP)¹ or Displaced Families (DF) including the mitigation measures of the non-titled Displaced Persons.

The detailed Social Impact Assessment (SIA) will be prepared based on complete enumeration of Displaced Families (DFs) and socio-economic data/ information of impacted DFs generated through sample surveys. The SIA of the DFs will be taken up for each road so as to determine the magnitude of displacement and potential losses, and identify vulnerable groups. The Resettlement Plan (RP) and Indigenous Peoples Plan (IPP), if required, will be prepared on the findings of the SIA and the guidelines of the RPF by ascertaining cost of resettlement and formulate a resettlement and rehabilitation plan for implementation for each road project falling under Involuntary Resettlement.

The Chief Engineer (EAP) intend to engage Consultancy services for implementation of Resettlement Plans of ASRIP Projects. The detail of the Consultancy packages and respective timeline for implementation of Resettlement Plans under these packages are provided in Annexure-1A and TentativeStaff Requirement for each package is provided in Annexure -1B of these terms of reference.

2. Objective(s) of the Assignment

The objective of the assignment are:

(i) To implement the Resettlement Plan effectively for persons affected due to road improvement and widening works under the project;

¹ In the context of involuntary resettlement, displaced persons are those who are physically displaced (relocation, loss of residential land, or loss of shelter) and/or economically displaced (loss of land, assets, access to assets, income sources, or means of livelihoods) because of (i) involuntary acquisition of land, or (ii) involuntary restrictions on land use or on access to legally designated parks and protected areas. It covers them whether such losses and involuntary restrictions are full or partial, permanent or temporary.



- (ii) To conduct meaningful consultations, create people's participation in the project, conductverification surveys; and
- (iii) To update respective Resettlement Plan, if required, in line with the Resettlement PlanningFramework for ASRIP.

3. Scope of Services/ Tasks of the consultant

3.1 The tasks of the consultant shall inter alia include:

- A. Documentation and Due Diligence during Direct Purchase of land through negotiated settlementunder Direct Purchase Policy of the State.
- B. Resettlement of non-titled displaced persons and displaced persons of Land Acquisition throughAssam RFCTLARR Rules 2015:
 - (i) conducting detailed verification survey of physically and economically displaced persons and identifying poor, female headed and vulnerable households affected by the project;
 - (ii) preparing the list of the actually affected persons and update Resettlement Plan Database
 - (iii) facilitating process of disbursement of compensation to the displaced persons, coordinating with the revenue department and informing the displaced persons of the compensation disbursement process and timeline;
 - (iv) assisting displaced persons in opening joint bank accounts, explaining the implications, rules, and obligations of a joint account and how (s)he can access the resources (s)he is entitled to;
 - (v) Identify training needs of the displaced persons and recommend suitable training programs for income restoration;
- C. Resettlement planning and implementation:
 - (i) supporting PIU in ensuring a smooth transition (during the partial or full relocation of the displaced persons), helping them to take salvaged materials and shift from the affected structure, if required;
 - (ii) conducting meaningful, consultation and ensuring disclosure of Resettlement Plans in an accessible manner to the affected persons;
 - (iii) establishing a grievance redress mechanism;
 - (iv) keeping detailed records of progress and establishing monitoring and reporting systems of resettlement;
 - (v) acting as the information source for community interaction with the project, and liaising between Community, Contractors, Authority Engineer/ CSC, PIU, PMU and other relevant stakeholders, if any, during the execution of the works; and
 - (vi) providing advice and other support to PIUs as required.

3.2 Responsibilities for Implementation of the RP



- > The Consultant shall verify information in the RP and update RP, if required.
- Verify and if require, append, actual losses of the non-titled Displaced Persons (DP) and validate data provided in RP and make suitable changes with supporting documentary evidence, if required.
- Prepare Micro Plans of the non-titled displaced families, update and submit to the PIU and PMU.
- The Consultant shall establish rapport with DPs, consult and provide information to them about the respective entitlements as proposed under the RP.
- All meetings and decisions taken in the meeting regarding RP implementation and other social issues of the project shall be documented.
- During the verification of the eligible DPs, the Consultant shall ensure that all the DFs are contacted and consulted either in groups or individually. The Consultant shall specially ensure consultation with Women DPs, Indigenous Peoples, Tribal Populations and other vulnerable groups from the DFs, especially women headed households and affected tribal households.
- Participatory methods should be adopted in assessing the needs of the DPs, especially with regard to the vulnerable groups of DPs. The methods of contact may include gram sabhas, village level meetings, gender participation through group's interactions, and Individual meetings and interactions.
- The Consultant shall explain to the DPs, the provisions of the policy and the entitlements under the RP. This shall include communication to the roadside squatters and encroachers and respective villages/ community, if required, about the need for their affection, thetimeframe for their removal and their entitlements.
- The Consultant shall disseminate information to the DPs on the possible consequences of the project on the communities' livelihood systems and the options available, so that theydo not remain ignorant.
- > The Consultant will monitor to restrict involvement of child labour in the civil construction work in each package.
- The Consultant shall assist the project authorities in ensuring a smooth transition (during the part or full relocation of the DPs), helping the DPs to take salvaged materials and shift.
- In close consultation with the DPs, the Consultant shall inform the PIU/ PMU/ Contractor(s)/CSC/ Authority Engineer about the shifting dates agreed with the DPs in writing and the facilitate feasible arrangements required by the DPs with respect to their entitlements.
- The Consultant shall assist the DFs in opening joint bank accounts explaining the implications, the rules and the obligations of a joint account and how s/he can access the resources s/he is entitled to.
- > The Consultant should assist the DFs for electronic transfer of Compensation/



Assistance.

> The Consultant shall facilitate the DPs in finding suitable livelihood restoration options and help them in regaining their loss of livelihoods.

3.3 Accompanying and Representing the DPs at the Grievance Redress Committee (GRC) Meetings

- The Consultant shall nominate a suitable person(s) (from their staff) with dedicated mobile number(s) in suitable smart phone(s), to be member(s) of the GRCs.
- > The Consultant shall make the DPs aware of the existence and functioning of GRCs
- > The Consultant shall help the DPs in filling the grievance application and also in clearing their doubts about the procedure as well as the context of the GRC award.
- The Consultant, on behalf of the PIU, shall record the grievances, investigate about their authenticity and bring it to the notice of the GRCs within stipulated time of receipt of the grievances from the DPs. They shall submit a draft resolution with respect to the particular grievance of the DPs, suggesting multiple solutions, if possible, and deliberate on the samein the GRC meeting.
- Accompany the DPs to the GRC meeting on the decided date, help the DPs to express his/ her grievance in a formal manner, if requested by the GRC, and again inform the DPs of the decisions taken by the GRC within stipulated time of receiving a decision from the GRC.

3.4 Carry out Public Consultation

- In addition to counselling and providing information to DPs, the Consultant will carry out frequent and periodic meaningful consultation, Gender Consultation and Tribal Consultation (if any), with DPs and other stakeholders in all affected habitation/ hamlets/villages of the road stretches.
- The Consultant would organise meaningful awareness campaign on Road Safety in all major habitation/ hamlets/ villages of the road stretches.
- > The Consultant, along with the PIU, would also organise meaningful HIV/ AIDS awareness campaign in all major habitation/ hamlets/ villages of the road stretches.

3.5 Assisting the PIU with the Project's Social Responsibilities

- The Consultant, along with the PIU, has to pursue and expedite the Direct Purchase procedure of Land and Land Acquisition procedures, if any, with the district administration and Revenue Department, if required.
- The Consultant shall support and assist the PIU to implement the project in field and all other project related activities in social aspects, HIV/AIDS awareness, including collaborationwith the line agencies.



3.6 Monitoring and Reporting

The RP includes provision for monitoring by Consultant and quarterly and mid-term monitoring and evaluation by independent external agency. The Consultant involved in the implementation of the RP will be required to supply all relevant information, documents to the external monitoring consultants.

3.7 Administrative Responsibilities of the RP Implementation Agency (RIA)

The administrative responsibilities of the RIA will include:

- Site offices shall be established by the Consultant in near each of the road corridors of ASRIP, where the DPs of the respective roads can have easy access. The Team Leader office/ Main office may be at Guwahati or double up with any of the site offices. The Consultant may propose different location in project region as they deem best fit for delivering the assignment, but the same has to be consistent with the financial proposal.
- Establish proper office with adequate office infrastructure, e.g., Office furniture, Computers,Printers, Scanners, internet connectivity etc. so that the work will not be hampered.
- There should be at least one female person in the main office (preferably as Key Personnel) as well as at least one female person in each of the site offices.
- Working in close co-ordination with the Social Specialist of Program Coordinating and Management Consultant (PCMC) and/or Program Management Unit (PMU), Asom Mala;
- Supporting the PIU in implementation of RP.
- The Consultant has to closely coordinate and cooperate with the Construction Supervision Consultant(s)/ Authority Engineer(s), Civil Work Contractors and other relevant Stakeholdersin favour of the ASRIP.
- The Consultant should assist the PIU to prepare/ update all relevant information, data and reports as per the instruction and guidance from PMU and PCMC and provide all data and reports to PMU & PCMC on their requirement
- Co-ordinate with different levels of the Grievance Redress Committees in redressing grievances;
- Conduct all public meetings, information campaigns and provide full information to the stakeholders and affected community;

4. Inputs for Professionals

The composition and inputs of professionals is given in Annexure 1B



5. Qualification Requirements for the Key Experts

SI.	Designation	Qualification	Experience	Remarks
	Key Experts			
1.	Team Leader cum Resettlement Expert	Post Graduate in Social Subject, viz., Social Work/ Sociology/ Political Sciences/ Economics/ Socio- economics/ Public Administration/ Anthropology/ Philosophy/ Gender Studies/ Rural Development etc. or equivalent	10 years' experience with R&R implementation experience of at least three projects assisted by MDB	1 Person fulltime for entire duration of assignment
2.	Social cum Gender Specialist	Post Graduate in Social Subject, viz., Social Work/ Sociology/ Political Sciences/ Economics/ Socio- economics/ Public Administration/ Anthropology/ Philosophy/ Gender Studies/ Rural Development etc. or equivalent Or, Graduate in any discipline withPost Graduate in Gender Studies or equivalent	7 years' experience with R&R implementation/ Gender study experience of at least one project assisted byMDB	1 person fulltime for entire duration of assignment
3.	Community Mobiliser	Graduate in Social Subject, viz., Social Work/ Sociology/ Political Sciences/ Economics/ Socio- economics/ Public Administration/ Anthropology/ Philosophy/ Gender Studies/ Rural Development etc. or equivalent	5 years' experience with R&R implementation and/ or Gender study experience of at least one project assisted by MDB	At least 1 person in Main Office and at least 1 person for each road corridor of the assignment
	Support Staff			
4	Documentation Assistant cum Office Manager	Preferably Graduate in any discipline	Preferably 3 years of experience	1 person each in Main office and all site offices
5	Social Surveyors	Preferably Graduate in any discipline	Preferably 1-3 years of experience	At least 2 persons for each road corridor of the assignment
6	Computer Assistant		Preferably 3 years of experience	1 person each in Main office and all site offices
7	Cook cum Multipurpos e Assistant	y propose addition/alteration in t	he tentative personnel	1 person each in Mainoffice and all site offices

The **consultant** may propose addition/ alteration in the tentative personnel requirement, but those have to be correctly reflected in the financial proposal.



6. Responsibility of the Key Persons:

Sl.	Designation	Responsibilities
1.	Team Leader cum Resettlement Expert	 Overall responsibilities on all the work of implementation of Resettlement Plan Close Coordination with the Social Specialist of PCMC and PMU, Asom Mala Overall coordination with the PMU, PIU and District Administration and other departments Attend and present in all meetings with PMU and PCMC Provide Training, Guidance and coordinate with the team on RP Implementation Preparation and submission of deliverables in time Updation of Resettlement Plan, if required Assist PIU in RP Implementation, GRC etc. Overall coordination for organizing meetings, participate in all requisite meetings etc.
2.	Social cum Gender Specialist	 Assist the Team Leader of RP Implementation Agency in all implementation aspects Assessing women issues and devising programmes for women Designing and implementing community outreach and awareness programmes Needs assessment for preparing mitigation programmes for women and other marginalized sectors Coordination HIV/ AIDS awareness programmes Educate DPs on entitlements and requirement to relocate Prepare income restoration plans Participatory exercises Report preparation
3.	Community Mobiliser	 First level field coordination officer for RP Implementation Coordinate field verification, Socio-Economic Surveys, land measurements and updation of land records Educate DPs on entitlements and requirement to relocate Prepare income restoration plans Coordinate participatory exercises Coordination of Asset valuation Negotiations of consent awards and new land for relocation Coordinate to resolve land disputes, if any Identification and coordination of relocation of individual properties and CPRs Field Coordination On-site Verification Socio-Economic Survey Micro Plan Preparation

The responsibilities of the Key Personnel to be performed are summarized below:



7. Reporting Requirements and Time Schedule for Deliverables

The Consultant will prepare and submit the qualitative reports as listed or any other report as required by PCMC or Employer, presentations as and when required and minutes of meetings held time to time in the format prepared by the Consultant and approved by the Employer/ (except for inception report).

Reports to be submitted	

Sl.	Report	Frequency	Due Date	Hard copy Submission to
1.	Inception Report	One Time	Within 30 days after commencement of services.	All PIUs, PMU & PCMC
2.	Monthly Progress Reports of each road corridors	monthly	By 5th day of month following the reporting month	Respective PIU, respective Authority Engineer/ CSC
3.	Quarterly Progress Reports	Quarterly	By 10th day of month following every quarter since start of assignment	All PIUs, Authority Engineer, CSC, PMU, PCMC
4.	Assignment completion report	One time for each corridor	Within 30 days after commencement of services of the corridor	Respective PIU, respective Authority Engineer/ CSC, PMU, PCMC
5.	Final Report (assignment completion report)	One Time	Within 30 days of completion of total services	All PIUs, PMU & PCMC

Proper documentation will be done with all photographs, documents, photocopies etc. along with the soft copies of the documents and files used and prepared for the assignment. All reports will be in English language, however supporting documents may be in local languages, for which summaries and outcomes will be provided in English. A hard copy of the report along with the soft copies in E-mails in pdf to be submitted to the agencies/ authorities as mentioned in the above table. Whereas, on requirement, soft copies of reports in Ms-word, compiled as well as Raw data in Ms-excel format and in other formats, as required, have to be submitted to the respective PIU, PMU & PCMC.

The following documents will be submitted by the Consultant:

1) Inception Report

The Inception Report with detailing plan of action, manpower deployment, time schedule and detailed methodology, will be submitted within 30 days of the commencement of the assignment

2) Monthly Progress Report

The Monthly Progress Report (MPR), on activities carried out during the month and proposedactivities for the coming month for each of the road corridors, will be submitted simultaneously on 5th day of every month. The MPR will contain data on personnel



mobilization, input and output indicators, work charts as against the schedule time frame of RP implementation, consultation and counseling processes, process of identification of the resettlement sites, description of imparted or facilitated training programs, progress achieved in land acquisition as per entitlements etc.

3) Quarterly Progress Report

The Quarterly Progress Report (QPR), on activities carried out during last quarter and proposed activities for the coming quarter, will be submitted simultaneously on 5th day of the month following each quarter since the start of the assignment. The QPR will contain data on personnel mobilization, input and output indicators, work charts as against the schedule time frame of RP implementation, consultation and counseling processes, process of identification of the resettlement sites, description of imparted or facilitated training programs, progress achieved in land acquisition as per entitlements etc.

4) Record of Meetings

The minutes of meetings of GRC, Gram Sabhas, meetings between PIU and DPs etc. will be documented and submitted to PIU on monthly basis, to PMU and PCMC on quarterly basis.

5) <u>Record of Grievances</u>

The RIA will record and document all grievances and the process of redress and submitted to the PIUand soft copies to PMU and PCMC on monthly basis.

6) Submissions of Micro Plans

The RIA will submit and update, if any changes occur on relevant plans, the Micro Plans with the status of disbursement and payment of compensation on monthly basis to PIU, and soft copies to PMU and PCMC.

7) Assignment Completion Report

The Assignment completion report of RP Implementation of each road corridor will be prepared at the end of the assignment of that particular corridor, summarizing the actions taken, methods and personnel mobilized in the assignment, summary of support/ assistance given to the DPs and overall physical progress along with the key activities performed under RP implementation. The Assignment Completion Report will be submitted to the respective PIU, PMU and PCMC.

8) <u>Final Completion Report</u>

The completion report of RP Implementation will be prepared at the end of the contract period summarizing the actions taken during the project, the methods and personnel mobilized in the assignment, summary of support/assistance given to the PAPs and overall physical progress along with the key activities performed under RAP implementation. The Final Report will be submitted to the PIU, PMU and PCMC.

8. Client's Input and Counterpart Personnel

- (a) Services, facilities and property to be made available to the Consultant by the Client:
 - The PIU will act as the client in district level and PMU will act as the client in State level
 - The Client will provide all relevant report and documents, viz., Resettlement



PlanningFramework, Resettlement Plan (RP), RP Database, Indigenous Peoples Plan (IPP), if any,

- The Client will provide all administrative support, permissions and certifications for carryingout the assignment
- The Client will provide contact details of all relevant key persons of all institutionalstakeholders of PMU, PIU, PCMC, Authority Engineer, CSC, Contractor etc.
- The Client will provide all the comments/ suggestion from the AIIB on Resettlement and Rehabilitation.
- (b) Professional and support counterpart personnel to be assigned by the Client to the Consultant's team:
 - The Social Specialist of the PCMC/ PMU will directly coordinate, guide and assist the Consultants Team
 - The Environmental Specialist and other staffs of PCMC/ PMU will assist the ConsultantsTeam as and when necessary

9. Code of Conduct to be followed by the Consultant:

A satisfactory code of conduct will contain obligations on all Consultant's Experts that are suitable to address the following issues, as a minimum. Additional obligations may be added to respond toparticular concerns of the region, the location and the project sector or to specific project requirements. The code of conduct shall contain a statement that the term "child" / "children" means any person(s) under the age of 14 years.

- (i) Compliance with applicable laws, rules, and regulations
- (ii) Compliance with applicable health and safety requirements to protect the local community (including vulnerable and disadvantaged groups), the Consultant's Experts, the Client's personnel, and the Contractor's personnel, including sub-contractors and day workers (including wearing prescribed personal protective equipment, preventing avoidable accidents and a duty to report conditions or practices that pose a safety hazard or threaten the environment)
- (iii) The use of illegal substances
- (iv) Non-Discrimination in dealing with the local community (including vulnerable and disadvantaged groups), the Consultant's Experts, and the Contractor's personnel, including sub-contractors and day workers (for example, on the basis of family status, ethnicity, race, gender, religion, language, marital status, age, disability (physical and mental), sexual orientation, gender identity, political conviction or social, civic, or health status)
- Interactions with the local community(ies), members of the local community (ies), and any affected person(s) (for example to convey an attitude of respect, including to their culture and traditions)
- (vi) Sexual harassment (for example to prohibit use of language or behavior, in particular towards women and/or children, that is inappropriate, harassing, abusive, sexually provocative, demeaning orculturally inappropriate)



- (vii) Violence, including sexual and/or Gender Based Violence (GBV), e.g., acts that inflict physical, mental or sexual harm or suffering, threats of such acts, coercion, and deprivation of liberty
- (viii) Exploitation including sexual exploitation and assault, e.g., the prohibition of the exchange of money, employment, goods, or services for sex, including sexual favors or other forms of humiliating, degrading behavior, exploitative behavior or abuse of power
- (ix) Protection of children (including prohibitions against sexual activity or abuse, or otherwise unacceptable behavior towards children, limiting interactions with children, and ensuring their safetyin project areas)
- (x) Sanitation requirements, e.g., to ensure workers use specified sanitary facilities provided by their employer and not open areas)
- (xi) Avoidance of conflicts of interest (such that benefits, contracts, or employment, or any sort of preferential treatment or favors, are not provided to any person with whom there is a financial, family, or personal connection)
- (xii) Respecting reasonable work instructions (including regarding environmental and social norms)
- (xiii) Protection and proper use of property (for example, to prohibit theft, carelessness or waste)
- (xiv) Duty to report violations of this Code
- (xv) Non-retaliation against personnel who report violations of the Code, if that report is made in goodfaith.

The Code of Conduct should be written in plain English language and signed by each Expert toindicate that they have:

- 1. received a copy of the code;
- 2. had the code explained to them;
- 3. acknowledged that adherence to this Code of Conduct is a condition of employment; and
- 4. understood that violations of the Code can result in serious consequences, up to and including dismissal, or referral to legal authorities



Annexure 1A: Tentative Consultancy Package & Timeline

Sl.	Roads	District(s)	Length (km)				
	Package 1						
1	Majuli to Bhogalmara via Dhunaguri	Majuli& Lakhimpur	19.24				
2	Dhakuakhana Butikur Tiniali Telijan	Lakhimpur & Dhemaji	33.29				
			52.53				
	Package 2						
1	Kamargaon to Kamarbandha	Golaghat	42.13				
2	Sibsagar to Chumoni & Balighat Tiniali to Nakachari	Sibsagar, Jorhat & Golaghat	63.4				
3	Moran to Kathalguri via Disan Kinar Bangali	Charaideo & Dibrugarh	72.0				
4	Sarthebari to Pathsala	Barpeta & Bajali	17.65				
			195.18				

Tentative Packages for Consultancy of implementation of Resettlement Plan

These Packages are tentative and may be further divided or altered in next stage.

Tentative Timeline

The service of the Consultant will tentatively start from second half of year 2021 and will continue for

- Package 1: 18 months (Main Office) and 12 months in each of the 2 site offices
- **Package 2:** 30 months (Main Office) and 18 months in each of the 4 site offices



Annexure 1B: Tentative Staff Input Requirement

Tentative Staffing Requirements

SI. No.	Position	Total Input in Person Month			
NU.			Pkg 2		
Α	A Key Professional Staff				
1	Team Leader cum Resettlement Expert	18	30		
2	Social cum Gender Specialist (Preferably Female)	18	30		
3	Community Mobiliser at Main Office (1 person for entire period)	18	30		
4	Community Mobiliser at Site Offices (1 person for each site office)	24	72		
	Sub-Total of Key Professional	78	162		
В	Non-Key Experts (Support Staff)				
1	Office Manager cum Documentation Assistant at Main Office (1 person for entireperiod)	18	30		
2	2 Office Manager cum Documentation Assistant at Site Offices (1 person for each site office)				
3	Social Surveyor at Site Offices (2 persons for each site offices)	48	144		
4	Computer Assistant at Main Office (1 person for entire period)	18	30		
5	Computer Assistant at Site offices (1 person for each site offices)	24	72		
6	Cook cum Multitask Helper at Main Office (1 person for entire duration)	18	30		
7	Cook cum Multitask Helper at Site Offices (1 person for each site offices)	24	72		
	Sub-Total of Support Staffs	174	450		
	Total Staffs	252	612		



Annexure 11

Consultation Attendance Sheet

Attendance Sheet

Road Distance:

Project Name: Axom mala Road Project

Road No.:

Participants:

Surveyor/ Supervisor:

ace of Co	nsultation:	Date of Consultation:		
Sr. No	Name of the Participants	Phone Number	Signature	





Annexure 12

Consultations Conducted on Proposed Road



Sr. No.	Type of Consultations	Village Name	Date	Key Participants
1	Village Consultation - 1 No.	Borkola Garh gaon	26.08.2020	Males-13
		Simulaguri	16.10.2020	Males- 12
2	Women consultation - 1 No.	Cherekapar Village	15.10.2020	Females- 16
3	Commercial Affected	Lakhami Nagar,	16.10.2020	Males-09
	Consultations - 2 No.	Shivsagar Town		Females-02
		Sivasagar Main Town	23.02.2021	Males-15
4	Common Property	Cherekapar Masjid	07.03.2020	Male- 6
	Resources - 2 Nos.	Kajubali hahsora,	22.02.2021	Male- 12
		Shiv Mandir		
5	Land less/ Daily labour	Sivsagar	17.02.2021	Males- 12
	Consultation - 1 No.			
	Total	08 Consultations		94 Participants
				(79 Males & 18
				Females)



Date		26.08.2020			
Venue	Venue		Borkola Garh gaon		
Number of Stakeh	olders Attended	13 Males			
Stakeholder Categ	ory	Village Level Cons	ultation-1		
Queries and feedback of Participants and Response from Consultant	 <i>Issues Discussed</i> What are the bend Are there any women empower Appropriate component of the second secon	efits of this road? benefits for the ment?	 <i>Response from Consultant</i> Benefits of the roads are - Market Connectivity, getting good product value, facilitate access to better health and educational facilities, development of villages, saving travel time, etc. Yes, after the implementing the project Assam government has plans for skill training program for the Women under Self Help Group (SHG). It will be a fair compensation based 		





			5	
Date		16.10.2020		
Venue		Char Ali, Simulguri Town		
Number of Stakeh	olders Attended	12 Males		
Stakeholder Categ	ory	Village Level Cons	ultation-2	
Queries and	Issues Discussed		Response from Consultant	
feedback of	 As the junction 	n point are too	• Most of junction is considered while	
Participants and	congested, they	requested to	designing the road. We will discuss	
Response from Consultant	develop the jun	ction point with	with the Authority if any specific	
Consultant	traffic control sys	tem.	junction needs to be developed.	
	• They demand for	or sufficient road	• Contractor will be instructed to	
	safety protocol d	uring construction	follow the safety protocol during	
	and after construe	ction	construction of road.	
	• The rate of land ir	n Simulaguriis very	• As per the LARR Act 2013, Assam	
	high. But officia	al circle rate of	LARR Rules 2015 and R&R policy	
	-	very low as we		
	expect.	2	paid.	
	-	re willing to part	• Adequate compensation will be paid	
	0	and structures for		
		ment provided	0 1	
	adequate compen	-	and R&R policy framework.	
		batton is payed.		
	1			



	Carte	Itation Attendance Shatt	
d No. dciper veyer)	ene hoornale koed traject A-201 AMR ee 1seennee: A700 BOT construction: Simmallerge	mon, Prana	e 157 000, 6 geograf anner 16/101
Ne	Ners of the Participants	Phone Runder	Sprays ,
1	O.L.J. S.kie	4435059728	Purs
	g Solin	29543 42982	The second se
1	Hous Ra Sahn	9101852453	Happ Ray Sol
1	O Build John	8822451034	ALLEL.
1	Luju Chetia	9957064899	abetia.
	Money Vano Sale	985132861	Mary How Soly.
8			
8. 7.	Son ast Safet	9854188156	San jaly Sch
<u> </u>	Som ay Safet	9854188156	oronora
1.	Som ay Saber	8676251251	Brown Bra
7.	Som all Safer Sum a sahn Mony sahu	967843264	Standia Man-Jole Blid Ab Saki
7. 8. 5. 18.	San ay Sahu Sun a sahu Many sahu Biptal sahu Holy sahu	8676251251 967843269 9957674510	Bildab Sakel Midab Sakel Midab Sakel
7. 8. 5.	San ay Sahu Sun a sahu Many sahu Biptal sahu Holy sahu	967843264	Standia Man-Jole Blid Ab Saki
1. 1. 11.	Som ay Saher Given of a Sahn Many Sahar BiRlab Sahar	8676251251 967843269 99576745%	Bildab Sakel Midab Sakel Midab Sakel
	San ay Sahu Sun a sahu Many sahu Biptal sahu Holy sahu	8676251251 967843269 99576745%	Bildab Sakel Midab Sakel Midab Sakel



Date		15.10.2020		
Venue		Cherekapar		
Number of Stakeh	olders Attended	16 Females		
Stakeholder Categ	gory	Women consultat	ion -1	
Stakeholder Categ Queries and feedback of Participants and Response from Consultant	 Issues Discussed The commercial community are well and on the compensation Women employment of well in this are well in this are well in this are service. People are deministry of the service of	and residential villing to give their basis of good nent facilities are rea. anding for street p and drainage side. on the road side	 <i>Response from Consultant</i> The compensation will be given through the LARR Act 2013, Assam 	



	Los	suitation Annuslanus Sheet	
	lama: Assessmalla Road Project		
and here	- AMR/ A-20	Read Process	2500/68+0
rticipa	= Women Grou	P E Admin Blog!	: Chron Praulis
	Isource Arup Ban		
	Consumation CHEREKAM		warman 15/10/20
L Au	Rome of the Parlaments	Phone Aunter	linder
L	Panking chatia	6000056763	Patin 61
1	Satia Chette	9451425709	CAR (Sen
1	Inumoni D. Grago i	81 38 145533	4nd agoi
4	ROOM GED 901	3357441532	Rangel
\$	Bikakon Genna		Bikzam Gay
6	Meusuner Lawooh		1000
8.	Ministe Callis median	7836506330	Miked pr
*	John addin Board	7435583072	almed
3	Madhunina Boga	8761836783	MORTHE
10.	travely ciedle	881106 9342	Pakelia
14.	Alchiel Gadal	9957995565	*
#	Miner Chastin.	49546m213	Bhatia-
18.	Bonts order		Bonti Goderi
	Stri Lika Booth	887216513	
11.	Biswiji fogg	8812653682	
14.	Homey Benglini	9678780041	Mar South
10.			
11.			



Date		16.10.2020		
Venue		Lakhami Nagar, Sivasagar Town		
Number of Stakeh	olders Attended	09 Males & 2 Females		
Stakeholder Categ	gory	Commercial Consultations		
Queries and	Issues Discussed		Response from Consultant	
feedback of Participants and Response from Consultant	 light, water ta facilities on the refacilities on the refacilities on the refactor taken by the proj Women empowe in the area, basi 	p and drainage oad asures have to be ect proponent. rment is also good cally shopkeeping oon occupation of	 Provisions of adequate street lighting, drainage facility and road safety measures will be incorporated in the road design. Yes, all road safety measurement will be taken care at the time of designing of road Livelihood Action Plan will be included in the resettlement policy and Gender Action Plan will be prepared for upliftment the condition/ status of the women. 	



	Name: Assemble Real Proper	Canadiation Attendance Meet	6	
**				
-	= A-20/ AMS на Изанна: Avry B	arman	- 027000/62	
ha	CITE OF COMPANY OF COMPANY	Agar, Sie Segara a Ca		020
2	Kinan Bermale	35570v2034	X. Bennah	
2	Bhara h Mehan	967839NES	Bimelion	
	Mr. Resolution Bins	a 6900125375	Barrely	
÷.,	Rishal Smeh	6001696577	Gud	
1	My Mitseel, Gara			
6	17 Later	3638936509	Qui	
	Mr Nirmaly Sonn	\$63893,6009 7002482303	an .	
	Mily Boyn;	7002482303 9954551399	and the second	
-	Mily Boyn;	7002482303 3354551399 99254764844	A yogal	
	Horisana gog	7002482303 3354551299 995476486 9678812498	A state	
	Horizana Gogo Lingh Day Kungd Oching	7002482303 3954651399 9954651399 9954651399 9678612499 9678612499 9157187321	and the second se	
	Horisana gog	7002482303 3354551299 995476486 9678812498	Alertados Destados	
	Horizana Gogo Lingh Day Kungd Oching	7002482303 3954651399 9954651399 9954651399 9678612499 9678612499 9157187321	Metrof 65	
	Horizana Gogo Lingh Day Kungd Oching	7002482303 3954651399 9954651399 9954651399 9678612499 9678612499 9157187321	Alertados Destados	
	Horizana Gogo Lingh Day Kungd Oching	7002482303 3954651399 9954651399 9954651399 9678612499 9678612499 9157187321	Alertados Destados	
	Horizana Gogo Lingh Day Kungd Oching	7002482303 3954651399 9954651399 9954651399 9678612499 9678612499 9157187321	Alertados Destados	



Date		23.02.2021			
Venue		Sivasagar Town, City main road			
Number of Stakeh	olders Attended	15 Males	es		
Stakeholder Categ	gory	Commercial Consu	ultations		
Queries and	·		Response from Consultant		
feedback of			• The engineering designs are under		
Participants and	willing to pro	vide the land/	preparation and the construction		
	esponse from structure for the onsultant road.		work will start as soon as the design		
Consultant			works get approved.		
• Will we lose our la		and or structures?	• All efforts will be made to keep the		
	 In case there will structure, what v 		loss at minimum.		
			• It will be a fair compensation based		
	compensation?		on LARR Act 2013 and Assam LARR		
			Rules 2015 and R&R policy		
	 Issues regarding 	g congested road	framework.		
	and traffic on the	e project road and	• Government is improving and		
	the parking issue	s occurring due to	upgrading the existing road to solve		
	this congestion w	vere raised.	the daily traffic problem in the city		
			area.		
	Toward of all stars				
	• Tenant of shops s	nould also be paid	• Tenants will also be paid		
	compensation		compensation as per the		
			Resettlement Policy Framework.		

-	Att. Records Read Project		
-	A_2.0	Facilities.	- 19-540
-	- M_15		74.040
-	here PRANCO	Genteri	
-	manna Shinanan		
CM.			
0.000	of Rends State Party sure ()		A A DE WOOD OF THE PARTY
-	Alighe the	A 43574300	S M2
-	Frid Orko M-	#158.830548	160
-	BZTTO Annally	\$\$11.901100	-Stat.
	and the second se	0.92517720	-are f
	Pitustens Roser	HELEONERSE.	Ar. Hannetter
1.	Byrown America	2252.13.16	0.5 De 1
		220230200	Born filmed
	MUAN .	4002642422	MADAN
-	, Pitte Buldet ALL	11317 44230	(195
46	Major Adament	73 2.57.26402.	Ohin .
- 84	West Know April	7135248512	104-
. 84	wind thank Radio	#\$38341+39	Sauta
88.	Runjest Dev.	and the second second	Singert. Dav
- 10	Pranah (rean)	9854257741	dert.cox
88.	10.000	11.0 C 10	
10.			
- 14			1





Date		07.03.2020		
Venue		Cherekapar Masji	d	
Number of Stakeh	olders Attended	6 males (including maulavi of masjid)		
Stakeholder Categ	gory	Common Property	pperty Resources Consultation- 1	
Queries and feedback of Participants and Response from Consultant	How much portion of the Masjid will get affected due to road improvement project?		 Response from Consultant Only boundary wall and small portion of land is getting impacted. The Government will appoint a contractor for reconstruction of land is getting in the second s	
	 improvement of n The road conditabsence of streed accidents during As part of roas street lighting footpath along the should be c 	road? tion is poor and et lights leads to night.	 boundary wall of Masjid. Provision of Street light will be incorporated in the designs. Government will take decision for all these facilities. As a consultant, we will forward your suggestions to the authority and discuss it while designing the road. 	



Place :-	Cherckapor	Masjid (1	common Property
	PRESENT	TEOPLE	
D RAKIBI	IDDIN AHME	ь.	
2) Bhaska	r Baruah		
on sontom	u		
M PRANA	s Gramoi		
5) Ronjit	Das		
s Bimol	kishan		



Date		22.02.2021	
Venue		Kajubali hahsora, (shiv mandir)	
Number of Stakeho	olders Attended	12 males	
Stakeholder Catego	ory	Common Property	Resources Consultation- 1
Queries and feedback of Participants and Response from Consultant	<i>Issues Discussed</i>People suggested	d to slightly shift for saving the ion of Temple is ion is poor hence	<i>Response from Consultant</i>All efforts will be made to save the



hani hani davanda daga bagan haniha: AMR-A-28 hanihana: M-12- hanihana: R.Conr ¹	And Passe	= CH N6,7+250
Kojabali	Nohtorawarawa	ann 22/02/2021
Advantante provense a Advanta (202) Canno Advanta (202) Canno Advanta A	Antimeters Arts in the second Arts in the se	And



Date		17.02.2021			
Venue		Sivsagar Main Road			
Number of Stakeholders Attended		12- Males			
Stakeholder Category		Land Less/ daily wages labour			
Queries and	Issues Discussed		Response from Consultant		
feedback of	• This proposed	road should	• The road construction will start as		
Participants and Response from Consultant	improve as so	on as possible	soon as designs get approved.		
	because it connects to other city for				
	our work.				
	• Because of the congested road the accident rates are increasing day by day.		 Government is improving/widening the road with all safety provision, which will decrease rate of accidents. 		
	• Daily wages are very low in this area because of the road connectivity and migrants from the other city/district/state		• Contractor will be asked to give preference to the local labor's including women at the time of construction.		
	 Women are gettin compared to me paid equally in th 	en. They are not	• Women will be paid equally for same type of work and hours. As part of the project a Gender Action Plan will be prepared to help in upliftment of the condition/ status of the women.		

Germ	Station Attainment Deut	
the product the transmitter that the product of th	Raujest Dev	Autor 17/02/201
 Ropers (Jor) Rema Garger Antiperson digen Hargerson digen Hargerson digen Hargerson digen 	10041314474 223657878023 8584635577 9439785378	Aller Terr gall Burgetont Burgetont Burgetont Marco





Annexure 13

Sample Grievance Registration Form



Annexure 13-: Sample Grievance Registration Form

(To be available in Assamese)

- 1. The Asom Mala Program welcomes complaints, suggestions, queries, and comments regarding project implementation. We encourage persons with grievance to provide their name and contact information to enable us to get in touch with you for clarification and feedback.
- 2. Should you choose to include your personal details but want that information to remain confidential, please inform us by writing/typing *(CONFIDENTIAL)* above your name.

Date		Place of Registration				
Contact Information/Personal Details						
Name:			Gender: Male	_Female	Age:	
Home Address			1		1	
Village / Town						
District						
Phone no.						
E-mail						
Complaint/Suggestion/Comment/Question Please provide the details (who, what, where and how)						
of yourgrievance below: If included as attachment/note/letter, please tick here:						
How do you want us to reach you for feedback or update on your comment/grievance?						
FOR OFFICIAL USE ONLY						

Registered by: (Name of Official registering grievance)						
Verified through:	Note/Letter	E-r	nail	Verbal/Telephonic		
Reviewed by: (Names/Positions of Official(s) reviewing grievance)						
Action Taken:						
Whether Action Taken D	isclosed:		Yes	No		
Means of Disclosure:						



Annexure 14

Terms of Reference for Monitoring and Evaluation Consultants



A. Introduction

The PWRD intends to hire the services of an independent consultant to monitor and evaluate implementation of the RP being carried out by the PIU with the support of the Implementation Agencies deployed. Monitoring and evaluation will include, but will not be limited to, (i) the progress and effectiveness of the implementation of the RP; and (ii) the evaluation of income restoration and post- resettlement conditions of the displaced persons (DPs) and affected communities, including host communities.

B. Objectives and Requirements of Monitoring and Evaluation

The objectives of the M&E consultancy services are (i) to assess the implementation of the RP; (ii) to monitor the schedules and the achievement of targets; and (iii) to evaluate whether the outcomes of social development objectives of the project are being achieved. The objectives of monitoring and evaluation are to assess whether the LARP is implemented on schedule and within budget and whether the goals and principles of the LARP are achieved. Specifically, monitoring and evaluation will focus on the following aspects of the DPs' situation and the resettlement process.

- Social and economic situation prior to and after land acquisition and/or resettlement;
- Timely disbursement of funds;
- > Functioning of the grievance redress mechanism
- Environmental conditions;
- Social adaptability after resettlement;
- Rehabilitation of vulnerable groups
- Special items related to the vulnerable groups;
- Conditionand qualityoflandtemporarilyacquired whenitisreturned to theoriginal land users;
- > Measures taken to restore affected livelihoods; and,
- Living conditions and economic status of DPs following resettlement in comparison to the "without project" scenario.

C. Scope of Services

The Consultant will undertake to do the following assignments:

- i. Undertake the supervision of RP implementation to ensure the delivery of entitlements to DPs inaccordance with the provisions and procedures of R&R Policy;
- ii. Advise and guide the RP Implementation Agency to implement the RP in accordance with theirTerms of Reference;
- iii. Assist the PIU and field units to oversee the implementation of RP;
- iv. Participate in periodical meetings held between PIU and RP Implementation Agency/ district administration to assist the PIU for successful outcomes of the meetings;
- v. Undertake reviews on behalf of PIU of all documents and reports related to land acquisition and resettlement received from the RP Implementation Agency and



consultants and advise the PIU for taking appropriate decisions on such reports;

- vi. Assist the PIU to respond to the World Bank on any matters related to the implementation of RAP and related matters;
- vii. Provide certification prior to invitation of bid of the milestone confirming the completion of land acquisition, payment of compensation, mitigation of resettlement impacts and reconstruction of community properties in the respective stretches;
- viii. Ensure synchronization of R&R implementation with civil works timetable to avoid time and cost over runs. This should be done in close co-ordination with the construction supervision consultants;
 - ix. Assist PIU in reviewing any additional reports submitted by the consultants or RAP Implementation Agency during the implementation;
 - x. Prepare annual reports on the implementation of Resettlement Plan including land acquisition and payment of compensation;
 - xi. Organization of periodical training in the implementation of RP and delivering of entitlements, consultations etc. to PIU staff and RP Implementation Agency as necessary.

Monitoring and evaluation will include (i) the verification or establishment of a socioeconomic baseline of the DPs prior to actual {land acquisition, physical displacement/relocation, loss of assets or disruption of businesses (as relevant)}; (ii) verification of internal monitoring data and reports; (iii) the regular monitoring of their {resettlement or displacement/relocation (as relevant)} and adjustment during Project implementation; and (iv) evaluation of their situation for a period of {one or two years} after land acquisition or displacement or relocation (as relevant)}. In addition, qualitative and quantitative evaluation will be made on the sustainability of living conditions of DPs. Investigation will include consultations and observations with DPs, IAs, local officials, village leaders, as well as a quantitative sample survey of at least 20% of displaced households. Focus group discussion will be conducted with male and female DPs, and vulnerable groups.

If the findings of the EM indicate significant compliance gaps, the EM will work with the EA and PIU to prepare a separate corrective action plan (CAP) in cooperation with the relevant stakeholders, to address pending or new LAR impacts. The EM will monitor and report on the implementation of the CAP.

The consultant will carry out impact assessment four times during the contract period, one at the end of each year of the contract period. Each evaluation will cover all AFs who have spent more than 6 months after receiving compensation or assistance or both.

For concurrent Impact Evaluation the M& E Consultant shall:

- i. Verify whether the objectives of resettlements have been realized, particularly the changes in the living standards;
- ii. Impact assessment is to be compared with the baseline values for key socioeconomic as given in the RP. If such information is not available information based on the same time of survey, has to be collected on recall basis;



- iii. to assess whether the compensation is adequate to replace the loss assets;
- iv. to assess how the compensation has been utilized;
- v. assess the perceived benefits and losses of resettlement
- vi. Assess the level of satisfaction of the various assets provided as part of R&R implementation;
- vii. Based on the impact assessment, suitable remedial measure is to be proposed for anyshortcomings and;
- viii. Remedial measure if DPs are not able to improve their living standards.

D. Monitoring Indicators

Monitoring will include process, output and outcome indicators. The monitoring framework and formatsstipulated in the RPF and RP will be adopted. The following general indicators will be covered.

- i. Disbursement of entitlements to DPs and enterprises/businesses: compensation, relocation,housing, cultivated farmland, and employment as specified in the LARP.
- ii. Provision of relocation options: the displaced persons must move into chosen resettlement/ housing option at least one month before physical displacement/relocation; for those opting for self-construction, payment of compensation and provision of housing sites should be completed at least three months before physical displacement/relocation; the compensation for construction of houses should be equivalent to the replacement cost; the DPs must receive their entitlements and allowances on time.
- iii. Development of economic productivity: re-allocation of cultivated land, land restoration, job opportunities available to DPs, number of DPs employed or unemployed.
- iv. Standard of living: Throughout the implementation process, the trends in standards of living will be observed and the potential problems in the way of restoration of standards of living will be identified and reported. The Monitor will carry out a comprehensive socio-economic survey after the completion of resettlement implementation to document the standards of living and the conditions of the DPs after resettlement. The survey will be updated annually.
- v. Restoration of civic infrastructure: all necessary infrastructure should be restored at the resettlement sites at least up to a standard equal to the standard at the original location; the compensation for all infrastructure should be sufficient to reconstruct it to the same quality
- vi. Effectiveness of Resettlement Planning. Adequacy of assets measurement, entitlements, sufficiency of budget, and timeliness of mitigation measures.
- vii. Level of satisfaction of DPs: level of satisfaction of DPs with various aspects of the resettlement program; the operation of the mechanisms for grievance redress will be reviewed and the speed and results of grievance redress measures will be monitored.



- viii. Social adaptability and cohesion: impact on children, indigenous peoples/ethnic minorities and other vulnerable groups, public participation, DPs' attitudes and reaction to post resettlement situation, number of complaints and appeal procedures, implementation of preferential policies, income restoration measures, and improvements in women's status in villages.
- ix. Other Impacts. The monitor will verify if there are unintended environmental impacts and impacts on employment and incomes.

E. Special Considerations

Special attention will be paid to women, indigenous peoples/ethnic minorities/groups, as well as the poor and vulnerable groups during monitoring; these include:

- i. The status and roles of women: Closely monitor any change in women's status, function and situations. At least 40% of DPs surveyed will be women.
- ii. Differential impacts on indigenous peoples/ethnic minority groups. Closely monitor the socio- economic status of indigenous peoples to ensure that they have not been further marginalized. Monitoring indicators should to the extent possible be disaggregated by gender and ethnicity.
- iii. Care and attention to vulnerable groups: Closely monitor living conditions of the poor, the elderly, the handicapped, female headed households and other vulnerable groups after resettlement, to ensure that their livelihood is improved.
- iv. Monitoring and evaluation will provide information on the utilization and adequacy of resettlement funds.

F. Reporting

The Consultant shall submit the following reports:

- i. Inception Report with mobilization details
- ii. Quarterly Monitoring Reports
- iii. Evaluation Reports(four)
- iv. Annual progress Reports
- v. Final Completion Report containing implementation experience and lessons learned. All reports should be submitted in hard copy and soft copy in MS Word for easy transmission.

G. Methodology

As a part of the proposal, the consultants will propose the methodology to carry out the assignment. Themethodology shall describe briefly (3-5 pages) the approach the consultant will adopt in carrying out the assignment and realize the objectives of the assignment.

H. Time line

The Consultant shall be hired for the period of project implementation that is 3 years.



I. Team for the Assignment

The Consultant shall deploy a team of which the positions and minimum qualification are stated in the following, with least one woman professional:

Team Leader: S/he should be a post-graduate in social sciences with at least 10 years of experience in the field of social development and projects requiring land acquisition. (Experience in land Acquisition is mandatory) S/he should have monitoring and evaluation experience of more than 5 projects, and should have held responsible positions in the previous assignments including as team leader. S/he should have adequate managerial skill and should be conversant with the region and the regional language.

Sub-Professional I: S/he should be a graduate in social sciences with at least 7 years of experience in the field of social development and participating rural appraisal. S/he should adequate knowledge of computers and should be conversant with the region and the regional language.

Sub-Professional II: S/he should be a graduate in statistics with good knowledge of computerized database development and management and should be conversant with the region and the regional language.

Sub-Professional III: S/he should be a graduate in civil engineering with at least 7 years of experience in construction/maintenance of infrastructure projects. S/he should good knowledge of land measurement and should be conversant with the region and the regional language.

Support Staff: There should be an adequate number of support staff. They should be able to perform as asked be the members of the team. There should be a good mix of women and men.

J. Location of office

The Consultant is required to have an office in Guwahati.

K. Payment Schedule

The payment schedule will be made against outputs as decided by the PMU.



Annexure 15 Revenue Circle Rate



1. <u>Sivasagar circle rates (District – Sivasagar)</u>

55	Fixation of Zonal Valuation of Lan	ation of Dist.	Land Valuation Committee,	
	[Vide file no. SVRS. 31/2019/	Dated /2020] W.E.F. 16/D3/2020 SIVASAGAR REVENUE CIRCLE	P	2

Name of Revenue town with Ward No.	Zone No.	Class of Land	Roadsid	le land	Enhance %	Insid	e land	Enhance %	Remarks
			Existing Zonal value (Per Bigha) Rs.	Proposed value (Per Bigha)Rs.		Existing Zonal value (Per Bigha) Rs.	Proposed value (Per Bigha)Rs.		10
1	2	3	4	5	6	7	8	9	10
Sivasagar Town	Zone- 2	Industry		1,50.00,000/-					
Ward No		Trade Site-I	1,10,00,000/-	1,20,00,000/-	9.09%		-		
VII, VIII, X. XI, XII,		Trade Site-II	85.00.000/-	95.00.000/-	11.76%			-	
&XIII. (Sivasagar		Trade Site-III	70,00,000/-	80,00,000/-	14.28%				-
Town		1st Basti	50,00,000/-	55,00,000/-	10%				-
Part-		2nd Basti	40,00,000/-	45,00.000/-	12.50%				-
IV(pt.), V.		3rd Basti	35,00.000/-	38,50,000/-	10%	1	-		
VI,VII, IX, X & XII)	-	Bha Ba	50.00,000/-	\$\$,00,000/-	10%				
	-	Bari	40,00,000/-	45,00,000/-	12.5%		a sinte		1
		Ta. Ba.	35,00,000/-	38,50,000/-	10%				
		Da Sa	1	25,00.000/-					
	-	8a. 5a.		25,00.000/			-	1	
		Da. Aa		25,00,000/					
	1	Ba. Aa	1	25,00,000/					
		Da Ba		25.00,000/					
		Ba Ba		25,00,000/		1			
		Da. Ja.	22,00,000/-	24,00,000/-	9.09%				
	-	Ba 4.	22,00,000/-	24,00,000/-	9.09%				
		Fong	35.00.000/	38,50,000/	10%				1
	-	Bi-Fong	35,00,000/-	38,50,000/	10%		201		10
14	-	Seshuk	1	18,00,000/-				· ·	
	-	Tea		30,00,000/-					
	-	Brick Kilo		90,00.000/-					

Scanned with CamScanner



2. <u>Nazira circle rates (District - Sivasagar)</u>

n of Zonal Valuation of L gal file no. SVRS. 31/2019/	W.E.F.	/202 16/03/2020 VENUE CIR	03	eluation Comm	i≉tea,	B)
-	FORING					
	TAKALA BARI	300000	320000	6.66%	300000	300000
10.00	DA ALATIA	300000	320000	6.66%	300000	300000
	BAM ALATIA	300000	120000	6.66%	300000	300000
	BARI	100000	170000	0.66%	150000	170000
	BHAL BARI	400000	420000	5.00%	400000	400000
1	DA JALATAK	450000	460000	3.22%	450000	450000
KHELUA	SESUK	150000 80000	170000	13.33%	150000	150000
STELEN.	BAM	80000	90000	1.50%	80000	80000
	SAWANIA	90000	100000	11.10%	90000	90000
	DA SAWANIA	90000	100000	11.10%	90000	90000
	BAM	2000		-	1.0000	100000
	IALATAK	90000	100000	11.10%	90000	90000
	SAH TAU	.0	0	0.00%	0	0
	BUSINESS	300000	320000	6.66%	300000	300000
	INDUSTRY	0	0	6.66%	0	0
	FORING	300000	320000	5.66%		1 - 1 - 1 - 1 - 1 - 1 - 1 - 1 - 1 - 1 -
	TAKALA BARI	300000	320000	5.66%	300000	The sub-sub-sub-sub-sub-sub-sub-sub-sub-sub-
	DA ALATIA	300000	320000	6.66%	100000	300000
	SAM ALATIA	100000	170000	6.66%	150000	
	SARI	400000	420000	5,009	400000	100 000 000 00 00 00 00 00 00 00 00 00 0
	BHAL BARI	450000	460000	2.229	450000	450000
	DA IALATAK	150000	170000	13.339	5 15000	
NOTED COMPLEXITY	SESUK	80000	90000	1.509	€ 8000	0 30000
HATIMURIA	BAM	90000	100000	11.10	s. 9000	the second se
	DA SAWANIA	90000	1000000	11.10	% 9000	90000
	BAM	90000	100000	11.10	% 900X	
	and the second s	0	0	0.00	%	0
	SAH TALI	300000		6.66	55 3000	80 30000
	BUSINESS INDUSTRY	300000	Contraction of the local division of the loc	0.00		0





	31/2019/	WEEN	/2020] /2020] 5/03/2020 /ENUE CIRCLE	- Land Valuation C	ommittee,	(19) ,
Aller .	3RD BOSTI	1500000				1
	INDUSTRY	0	1700000	13.33%	0	1500000
	HALI TOLI	450000	6000000	0	0	5500000
	LAHI TOLI	350000	600000	3.33%	0	450000
Contract Col	JALATAK	0	400080	14.28%	0	350000
	1 NO	0	400000	0	0	350000
	BUSINESS 2 NO	35000000	40,00,000	8.57	o	35000000
	BUSINESS	3000000	3300000	10%	0	3000000
(12)	3 NO BUSINESS	1000000000	049350	A PARTICIPAL DE		1
ORDUWARMUKH	1 M BOSTI	2500000	2800000	12%	0	2500000
ORDOWARMUKH	2 ND BOSTI	2500000	2800000	12%	0	2500000
		2000000	2200000	10%	0	2000000
	3RD BOSTI	1500000	1700000	13.33%	0	1500000
	INDUSTRY	0	6000000	0	0	450000
	HALI TOLI	450000	600000	3.33%	0	350000
	JALATAK	350000	400000	14.28%	0	350000
STATEMENT SHOV	VING THE ZOINA		AZIRA REVEN 100 MTRS)	UE CIRCLE (WITH	IIN 100 MTR	S & MORE
DHUPABAR MOUZ		THAN FOR THE		UE CIRCLE (WITH	FOR THE YEAR	S & MORE
		THAN	100 MTRS)	UE CIRCLE (WITH PERCENTAGE %	FOR THE	
DHUPABAR MOUZ	CLASS OF	FOR THE YEAR 2016-17 WITHIN 100	FOR THE YEAR 2020- 21 WITHIN 100	PERCENTAGE	FOR THE YEAR 2016-17 MORE THAN 100	FOR THE YEAR 2020-21 MORE THAN 100
DHUPABAR MOUZ	CLASS OF LAND	THAN FOR THE YEAR 2016-17 WITHIN 100 METERS	FOR THE YEAR 2020- 21 WITHIN 100 METERS	PERCENTAGE %	FOR THE YEAR 2016-17 MORE THAN 100 METERS	FOR THE YEAR 2020-21 MORE THAN 100 METERS
DHUPABAR MOUZ	CLASS OF LAND FORING	THAN FOR THE YEAR 2016-17 WITHIN 100 METERS 1,00,000	100 MTRS) FOR THE YEAR 2020- 21 WITHIN 100 METERS 1,10,000	PERCENTAGE % 10.00%	FOR THE YEAR 2016-17 MORE THAN 100 METERS 1,00,000	FOR THE YEAR 2020-21 MORE THAN 100 METERS 1,00,000 1,00,000
DHUPABAR MOUZ	CLASS OF LAND FORING TAKALA BARI DA ALATIA	THAN FOR THE YEAR 2016-17 WITHIN 100 METERS 1,00,000 1,00,000	100 MTRS) FOR THE YEAR 2020- 21 WITHIN 100 METERS 1,10,000 1,10,000 80,000	PERCENTAGE % 10.00% 10.00%	FOR THE YEAR 2016-17 MORE THAN 100 METERS 1,00,000 1,00,000 70,000	FOR THE YEAR 2020-21 MORE THAN 100 METERS 1,00,000 1,00,000 70,000
DHUPABAR MOUZ	CLASS OF LAND FORING TAKALA BARI DA ALATIA BAM ALATIA	THAN FOR THE YEAR 2016-17 WITHIN 100 METERS 1,00,000 1,00,000 70,000	100 MTRS) FOR THE YEAR 2020- 21 WITHIN 100 METERS 1,10,000 1,10,000	PERCENTAGE % 10.00% 10.00% 14.28% 14.28%	FOR THE YEAR 2016-17 MORE THAN 100 METERS 1,00,000 1,00,000 70,000 70,000	FOR THE YEAR 2020-21 MORE THAN 100 METERS 1,00,000 1,00,000 70,000 70,000
DHUPABAR MOUZ	CLASS OF LAND FORING TAKALA BARI DA ALATIA BAM ALATIA BARI	THAN FOR THE YEAR 2016-17 WITHIN 100 METERS 1,00,000 1,00,000 70,000 1,50,000	100 MTRS) FOR THE YEAR 2020- 21 WITHIN 100 METERS 1,10,000 1,10,000 80,000 80,000 1,60,000	PERCENTAGE % 10.00% 10.00% 14.28% 14.28% 6.6%	FOR THE YEAR 2016-17 MORE THAN 100 METERS 1,00,000 1,00,000 70,000 70,000 1,50,000	FOR THE YEAR 2020-21 MORE THAN 100 METERS 1,00,000 1,00,000 70,000 70,000 1,50,000
DHUPABAR MOUZ NAME OF THE VILLAGE	CLASS OF LAND FORING TAKALA BARI DA ALATIA BAM ALATIA BARI BHAL BARI	THAN FOR THE YEAR 2016-17 WITHIN 100 METERS 1,00,000 1,00,000 70,000 1,50,000 2,00,000	100 MTRS) FOR THE YEAR 2020- 21 WITHIN 100 METERS 1,10,000 1,10,000 80,000 1,60,000 2,10,000	PERCENTAGE % 10.00% 10.00% 14.28% 14.28% 6.6% 5%	FOR THE YEAR 2016-17 MORE THAN 100 METERS 1,00,000 1,00,000 70,000 70,000 1,50,000 2,00,000	FOR THE YEAR 2020-21 MORE THAN 100 METERS 1,00,000 1,00,000 70,000 1,50,000 2,00,000
DHUPABAR MOUZ	CLASS OF LAND FORING TAKALA BARI DA ALATIA BAM ALATIA BARI BHAL BARI DA JALATAK	THAN FOR THE YEAR 2016-17 WITHIN 100 METERS 1,00,000 1,00,000 70,000 1,50,000 2,00,000 70,000	100 MTRS) FOR THE YEAR 2020- 21 WITHIN 100 METERS 1,10,000 1,10,000 80,000 80,000 1,60,000 2,10,000 80,000	PERCENTAGE % 10.00% 10.00% 14.28% 14.28% 6.6% 5% 14.28%	FOR THE YEAR 2016-17 MORE THAN 100 METERS 1,00,000 1,00,000 70,000 70,000 1,50,000 2,00,000 70,000	FOR THE YEAR 2020-21 MORE THAN 100 METERS 1,00,000 1,00,000 70,000 1,50,000 2,00,000 70,000
DHUPABAR MOUZ NAME OF THE VILLAGE	CLASS OF LAND FORING TAKALA BARI DA ALATIA BAM ALATIA BARI BHAL BARI DA JALATAK SESUK	THAN FOR THE YEAR 2016-17 WITHIN 100 METERS 1,00,000 1,00,000 70,000 1,50,000 2,00,000	100 MTRS) FOR THE YEAR 2020- 21 WITHIN 100 METERS 1,10,000 1,10,000 80,000 1,60,000 2,10,000	PERCENTAGE % 10.00% 10.00% 14.28% 14.28% 6.6% 5%	FOR THE YEAR 2016-17 MORE THAN 100 METERS 1,00,000 1,00,000 70,000 70,000 1,50,000 2,00,000	FOR THE YEAR 2020-21 MORE THAN 100 METERS 1,00,000 1,00,000 70,000 1,50,000 2,00,000
DHUPABAR MOUZ NAME OF THE VILLAGE	CLASS OF LAND FORING TAKALA BARI DA ALATIA BAM ALATIA BARI BHAL BARI DA JALATAK SESUK BAM SAWANIA	THAN FOR THE YEAR 2016-17 WITHIN 100 METERS 1,00,000 1,00,000 70,000 1,50,000 2,00,000 70,000	100 MTRS) FOR THE YEAR 2020- 21 WITHIN 100 METERS 1,10,000 1,10,000 80,000 80,000 1,60,000 2,10,000 80,000	PERCENTAGE % 10.00% 10.00% 14.28% 14.28% 6.6% 5% 14.28%	FOR THE YEAR 2016-17 MORE THAN 100 METERS 1,00,000 1,00,000 70,000 70,000 1,50,000 2,00,000 70,000	FOR THE YEAR 2020-21 MORE THAN 100 METERS 1,00,000 1,00,000 70,000 1,50,000 2,00,000 70,000 60,000
DHUPABAR MOUZ NAME OF THE VILLAGE	CLASS OF LAND FORING TAKALA BARI DA ALATIA BAM ALATIA BARI BHAL BARI DA JALATAK SESUK BAM	THAN FOR THE YEAR 2016-17 WITHIN 100 METERS 1,00,000 1,00,000 70,000 1,50,000 2,00,000 70,000 60,000	100 MTRS) FOR THE YEAR 2020- 21 WITHIN 100 METERS 1,10,000 1,10,000 80,000 80,000 1,60,000 2,10,000 80,000 65,000	PERCENTAGE % 10.00% 10.00% 14.28% 6.6% 5% 14.28% 8.33%	FOR THE YEAR 2016-17 MORE THAN 100 METERS 1,00,000 70,000 70,000 1,50,000 2,00,000 70,000 60,000	FOR THE YEAR 2020-21 MORE THAN 100 METERS 1,00,000 1,00,000 70,000 1,50,000 2,00,000 70,000 60,000 70,000

Deputy Wasagar. M.



12	Fixation of Zonal Valuation Sivasagar [Vide file no. SVRS. 31/2019	0/ Dated W.E.		020] 020			8
	MOUZA : LOT NO-3						
	NAME OF VILLAGE	CLASS OF LAND	FOR THE YEAR 2016- 17 WITHIN 100 METRES	FOR THE YEAR 2020- 21 WITHIN 100 METRES	Percentage(%)	FOR THE YEAR 2016- 17 MORE THAN 100 METRES	FOR THE YEAR 2020- 21 MORE THAN 100
		FORING	300000	320000	6.66%	300000	METRI
		TAKALA BARI	300000	320000	6.66%	300000	30000
	1 1 1 1 1	DA ALATIA	150000	170000	5.66%	150000	17000
		BAM ALATIA	150000	170000	6.66%	150000	17000
- 1		BARI	400000	420000	5.00%	400000	40000
		BHAL BARI	450000	460000	2.22%	450000	45000
	DA JALATAK	150000	170000	13.33%	150000	15000	
1	SINGHADUWAR GRANT	SESUK	80000	90000	1.50%	80000	8000
1		BAM SAWANIA	90000	100000	11,10%	90000	9000
1		DA SAWANIA BAM	90000	100000	11.10%	90000	9000
I.		JALATAK	90000	100000	11.10%	90000	9000
L		SAH TALI	0	0	0.00%	0	
t.		BUSINESS	300000	320000	6.66%	300000	30000
-		INDUSTRY	0	0	5.66%	0	
E.		FORING	300000	320000	б.66%	300000	30000
		TAKALA BARI	300000	320000	6.66%	300000	30000
		DA ALATIA	300000	320000	6.66%	300000	30000
		BAM ALATIA	100000	170000	6.66%	150000	17000
		BARI	400000	420000	5.00%	400000	40000
		BHAL BARI	450000	460000	2.22%	450000	45000
		DA JALATAK	150000	170000	13.33%	150000	15000
	CHANGMAI GAON	SESUK	80000	90000	1.50%	80000	8000
	Strateging Charles	BAM SAWANIA	90000	100000	11.10%	90000	9000
		DA SAWANIA	90000	100000	11.10%	90000	9000
		BAM JALATAK	90000	100000	11.10%	90000	9000
		SAH TALI	0	0	0.00%	0	
		BUSINESS	300000	320000	6.66%	300000	30000
		INDUSTRY	0	0	6.66%	0	

Section Centientel



Sivisiagar [Vide file no, sviks, as/2018/	W.E.F. NAZIRA R	/201 16/03/202 EVENUE CII	0 RCLE			1
STATEMENT SHOWING THE	ZOINAL VELUE OF MORE THA	NAZIRA RE N 100 MTR	VENUE CIR SI	OLE (WITHIN 100)	MTRS &	
HAHCHARA MOUZA LOT						-
ND-2 NAME OF VILLAGE	CLASS OF LAND	0 FDR THE YEAR 2016- 17 WITHIN 100 METRES	FOR THE YEAR 2020- 11 WITHIN 100 METRES	Percentage(%)	THE	FOR THE YEAR 2020- 21 MORE THAN 100 METRES
	FORING	100000	120000	20%	100000	100000
-	TAXALA BARI	100000	120000	X0./2	100000	100000
	DA ALATIA	90000	100000	11.11%	90000	90000
	BAM ALATIA	90000	100000	31.33%	90000	90000
	843)	100000	120000	20%	100000	100000
	BHAL BARI	100000	220000	10%	200000	200000
f	DAJALATAK	90000	100000	11.11%	90000	50000
LONKAK GOHAN	SESUK BAM SAWANIA	50000	70000	11.11%	90000	90000
	DA 54WANIA	50000	100000.	11,11%	90000	90000
	BAM JALATAK	80000	90000	22.50%	80000	30000
1	SAH TAU	0	0	0%	0	0 320005£
	BUSINESS	300000	320000	6.66%	300000	D
	INDUSTRY	0	120000	20%	100000	100000000000000000000000000000000000000
	FORING TAKALA BARI	100000	120000	20%	100000	
	OA ALATIA	90000	100000	13:11%	90000	
	BAM ALATIA	90000	100000	11.11%		
	BARI	100000	120000			
	BHAL BARI	200000	220000		0.000000	
	DA JALATAK	90000	100000			
AN INCOMENTAL	SESUK	60000	70000		A	
ATIPOTIA	BAM SAWANIA	90000	100000	in more	9000	9000
	DA SAWANIA BAM	90000	100000		1	
	IALATAK	80000				
	SAH TALI	0		1		0
	BUSINESS	300000				
4.4	INDUSTRY	0				0



no. SVRS. 31/2019/	W.E.I NAZIRA FORING	16/02/20		nd Valuation Com	nittee	(28)"
	FORING					21
	TAKALA BARI	100000	120000	20%	1000	
	DA ALATIA	100000	120000	20%	100000	100000
	BAM ALATIA	90000	100000	11.11%	100000	100000
	BARI	90000	100000	20.00%	90000	90000
	BHAL BARI	100000	120000	20%	90000	90000
1	DA JALATAK	200000	220000	10%	200000	200000
GOHAIN GAON	SESUK	90000	100000	11.11%	90000	90000
	BAM	60000	70000	16.66%	60000	60000
	SAWANIA	80000	90000			
	DA SAWANIA	80000	90000	12.50%	00008	80000
1	BAM		90000	12.50%	80000	80000
	JALATAK	80000	20000	12.50%	80005	80000
	SAH TALI	0	0	0%	00000	00008
	BUSINESS	300000	320000	6.66%	300000	300000
	INDUSTRY	0	0	-	0	0
	FORING	100000	120000	20%	100000	100000
	TAKALA BARI	100000	120000	20%	100000	100000
	DA ALATIA	90000	100000	11.11%	90000	90000
	BAM ALATIA	90000	120000	20.00%	90000	90000
	BARI	100000	120000	20%	90000	90000
	BHAL BARI	200000	220000	10%	200000	200000
	DA JALATAK	90000	100000	11.11%	90000	90000
CHETIA GAON	SESUK	60000	70000	16.66%	60000	60000
	BAM SAWANIA	90000	100000	11.11%	90000	90000
	DA SAWANIA	90000	100000 •	11.11%	90000	90000
	BAM JALATAK	80000	20000	22.500	10000	
	SAH TALI	00000	90000	22.50%	80000	80000
	and the second se	(D) (0	0%	0	
	BUSINESS	300000	320000	6.66%	300000	-
	INDUSTRY	0	0	10-11-020-07	0	
F	FORING	100000	120000	20%	100000	100000
10	TAKALA BARI	100000	120000	- 20%	100000	100000
1	DA ALATIA	80000	90000	12.50%	80000	80000
L	BAM ALATIA	80000	90000	12.50%	80000	80000
	BARI	80000	90000	12,50%	8000	
MOIRAMORA HANDIQUE	BHAL BARI	100000	120000	20%	10000	and the second s
	DA JALATAK	80000	90000	12.50%	8000	
	SESUK	60000	70000	16.66%	100	-
	BAM			10.00%	6000	0 6000
A CONTRACT OF A DESCRIPTION OF A DESCRIP	SAWANIA	80000	90000	12.50%	8000	0 8000



nd, SVRS. 31		Dated W.E.F. 16/0 AZIRA REVEN	/2020j 03/2020				٢
HUPABAR MOU	A LOT NO 1						
NAME OF THE VILLAGE	CLASS OF LAND	FOR THE YEAR 2016-17 WITHIN 100 METERS	FOR THE YEAR 2020- 21 WITHIN 100 METERS	PERCENTAGE	FOR THE YEAR 2016-17 MORE THAN 100 METERS	MC THA	2012-11
	FORING	4,00,000	4,10,000	2.50%	4,00,000	4,0	0,000
	TAKALA BARI	4,50,000	4,60,000	2.22%	4,50,000	-	0,000
	DA ALATIA	3,50,000	3,60,000	2.85%	3,50,000		0,000
	BAM ALATIA	4,50,000	4,60,000	2.22%	4,50,000		0,000
	BARI	5,00,000	5,20,000	2%	5,00,000	1.2	000,000
	BHAL BARI	10,00,000	10,10,000	1%	10,00,000	-	00,000
37	DA JALATAK	80,000	90,000	12.05%	80,000	1	00,000
POHUCHUNGI	SESUK	1,00,000	1,10,000	10%	1,00,000	1 40	00,000
DEODHAI	BAM SAWANIA	1,00,000	1,10,000	10%	1,00,000	1	000,000
	DA SAWANIA	1,00,000	1,10,000	10%	1,00,000	1	000,000
	BAM	1,00,000	1,10,000	10%	1,00,00		00,000
	JALATAK	4,00,000	4,10,000	2,50%	4,00,00		1,00,000
	SAH TALI	4,00,000	4,10,000	2.50%	4,00,00		4,00,000
	BUSINESS	4,50,000	4,60,000		4,50,00		4,50,000
	INDUSTRY	4,00,000	4,10,000	2.50%	4,00,00	the state of the s	4,00,000
	FORING			2.22%	4,50,0		4,50,000 3,50,000
	TAKALA BARI	3,50,000		2.85%			4,50,000
	DA ALATIA	4,50,000	1 1 1 1 1 1 1 1 1 1 1 1 1 1 1 1 1 1 1				5,00,000
	BAM ALATIA	5,00,000			5,00,0		10,00,000
	BARI	10,00,00		0 1%	10,00,		80,000
	BHAL BARI	80,000	90,000	12.50	Contraction of the		
= 6	DA JALATAK	1,00,000	1,10,00	0 10%	1,00,	000	1,00,000
LUTHURI	SESUK BAM SAWANIA	1,00,00		10 033	1,00	000,	1,00,000
	DA	1,00,00		109	6 1,00	000	1,00,000
	BAM	1,00,00				0,000 0,000,0	1,00,000
	SAH TALI	2,50,00				0,000	4,00,000
	BUSINESS	4,00,00	the second se		10.00	0,000	
	INDUSTRY	4,50,00	4,60,0	00 2.2	10 410		

FORTRESS



		W.E.F. 16/	/1020 01/2020		ommitter.	
		NAZIRA REVE	NUE CIRCLE			1
						2,00,000
	BAII	7,00,000	2,10,000	5.00%	2.00,000	2,00,000
	BHAL BARI	2,20,000	2,23,000	2.27%	2,20,000	2,20,000 80,000
	DA IALATAK	80,000	70.000	14.28%	900,08	60,000
	SESUR	60,000	55,000	8.33%	60.000	80,000
	SAMANIA DA	80,000	90.000	12.50%	80,000	80,000
	SAWANIA BAM	\$0,000	90,000	12.50%	80,000	80,000
	IALATAK	80,006	90,000	12.50%	80.000	80,000 2,50,000
	SAH TALI	2,50,000	2,60,600	4.00%	2,50,000	1,00,000
	BUSINESS	3,00.000	3.20.000	6.66%	3,00,000	4,00,000
	INDUSTRY	4,00,000	4,10,000	2.50%	4,00,000	1,00,000
	FORING	1,00,000	\$,10,000	10.00%	1,00,000	1,00,000
	TAKALA BARI	1,00,000	1,19,000	10.00%		80,000
	DA ALATIA	80,000	90,000	12.50%	80,000	80,000
	BAM ALATIA	80,000	90,000	12.50%	\$0,000 1,50,000	1,50,000
	8ARi	1,50,000	5,60,000	5.86%	1,50,000	1,50,000
	BHAL BAR	1,50,000	1,60,000	8.56%	80,000	80,000
	NATAJALAD	83,000	80,000	12.50%	60,000	60,000
CHETIA HANDIQUE	SESUK	60,000	65,000	8.33%	- Gettinge	Belines
	BAM	80.000	10,000	12.50%	80,000	80,000
	DA	80,000	99.000	12,50%	80,090	80.000
	SAWANIA BAM JALATAK	80,000	90,000	12.50%	80,000	80,000
	Construction of the local division of the	1,50,000	1.60,000	¢ 00%	2,50,000	2,50,000
	SAH TAU	3,00,000	1,20,000	6.66%	3,00.000	3,00,000
	BUSINESS	4,00,000	4,05,000	1.25%	4,00,000	4,00.000
	INDUSTRY	80,000	30,000	17.50%	80,000	80,000
	FORING		90,000	12 50%	80,000	80,000
	TAKALA BAR		30,000	14.28%	70,000	70,000
	DA ALATIA	70,800	90.000	12.50%	80.000	80,000
	BAM RIATIA	80,000	the second se	6.66%	1,50,00	0 1,50,00
BENGMURIA	BARI	1,50,000	1.60,000	0.06%	1,50,00	
KONWAR	BHAL BARL	1.50,000		12.50%	\$0,00X	Contraction of the second
	OA IALATAK	80.000	90,000		60,000	100 000
	SESUK	50,000	65,000	8.33%		
	BAM	80,000	90,000	12 50%	50,00	0 80,000



Shot an OnePlus



BAM SAWANIA DA SAWANIA BAM IALATAK SAH TALI BUSINESS INDUISTRY FORING TAKALA BARI DA JALATAK BARI BHAL BARI DA JALATAK	16/03/202 EVENUE C 90000 90000 80000 0 300000 0 100000 90000 90000	RCLE 100000 100000 90000 0 320000 0 120000 120000	11.11% 11.11% 12.50% 0% 6.66%	90000 90000 80000 0 300000	90000 90000 \$0000 0
SAWANIA DA SAWANIA BAM JALATAK SAH TALI BUSINESS INDUSTRY FORING TAKALA BARI DA ALATIA BAM ALATIA BARI BHAL BARI	90000 80000 0 300000 0 100000 100000 90000 90000	100000 90000 0 320000 0 120000 120000	11.11% 12.50% 0% 6.65%	90000 80000 0 300000	90000 \$0008
DA SAWANIA BAM IALATAK SAH TALI BUSINESS INDUSTRY FORING TAKALA BARI DA ALATIA BAM ALATIA BARI BHAL BARI	90000 80000 0 300000 0 100000 100000 90000 90000	100000 90000 0 320000 0 120000 120000	11.11% 12.50% 0% 6.65%	90000 80000 0 300000	90000 \$0008
BAM IALATAK SAH TALI BUSINESS INDUSTRY FORING TAKALA BARI DA ALATIA BAM ALATIA BAM ALATIA BARI BHAL BARI	90000 80000 0 300000 0 100000 100000 90000 90000	100000 90000 0 320000 0 120000 120000	11.11% 12.50% 0% 6.65%	90000 80000 0 300000	90000 \$0008
IALATAK SAH TALI BUSINESS INDUSTRY FORING TAKALA BARI DA ALATIA BAM ALATIA BARI BHAL BARI	80000 0 300000 0 100000 100000 90000 90000	90000 0 320000 0 120000 120000	12.50% 0% 6.65%	80000 0 300000	90000 \$0008
SAH TALI BUSINESS INDUSTRY FORING TAKALA BARI DA ALATIA BAM ALATIA BARI BHAL BARI	0 300000 0 100000 100000 30000 90000	0 320000 0 120000 120000	0% 6.66%	0 300000	12.1
BUSINESS INDUSTRY FORING TAXALA BARI OA ALATIA BAM ALATIA BAM ALATIA BARI BHAL BARI	000000 0 100000 100000 00000 90000	0 320000 0 120000 120000	0% 6.66%	0 300000	12.1
INDUSTRY FORING TAKALA BARI OA ALATIA BAM ALATIA BAM ALATIA BARI BHAL BARI	0 130000 130000 90000 90000	320000 0 120000 120000	6.66%	300000	0
FORING TAKALA BARI DA ALATIA BAM ALATIA BARI BHAL BARI	130300 130300 100300 90300	0 120000 120000	-		a character of
TAKALA BARI DA ALATIA BAM ALATIA BARI BHAL BARI	100000 90000 90000	120000	21376	0	300000
DA ALATIA BAM ALATIA BARI BHAL BARI	90000 90000	the second se		100000	100000
BAM ALATIA BARI BHAL BARI	90000	1000.00	20%	100000	100000
BARI BHALBARI		100000	11.11%	90000	90000
BHAL BAR	100000	100000	15.11%	90000	90000
the second s	100000	120000	20%	100000	100000
DA JALATAK	200303	220000	20%	200000	200000
	90000	100000	11.11%	90000	90000
SESUK	60000	70000	15.66%	60000	60000
BAM				and the second second	
SAWANIA	90000	100000	11.11%	90000	90000
	90000	100000	11.11%	90000	90000
	1.1.1.1				
201616 0017			1000		10000
					0
	and the second se				300000
and the strength of the strength os strength of the strength os st	and the second se		22155	Concernance in Section	0
			00114		100000
and a property of the second second	and the second se		174000		100000
					90000
and the second se					90000
and the second se					100000
a pro al desta anticipatione en la					100000
3ATAIDI AC	90000			and a second second	90000
1	60000	70000	35.66%	60000	60000
	000000	100000	11.110	30000	93630
		Contration in the		Contract of the local diversion of the local	
of place party of place second and	90000	100000	11.1.16	90000	90000
CONTRACTOR AND	400.00	00000	12.50%	80000	80000
			Contrast and	And a support of the second se	- Onnor
Contraction of Statistics		1			300000
the second s			3.00%	0	
NDUSTRY	0	-0			
	DA SAWANIA BAM IALATAK SAH TALI BUSINESS INDUSTRY FORING TAKALA BAR DA ALATIA BAM ALATIA BAM ALATIA BAR BAR BAR BAR BAR BAR BAR BAR BAR BA	BAM BODO IALATAK 80900 SAH TALI 0 BUSINESS 300000 NDUSTRY 0 FORING 100000 TAKALA BARI 100000 DA ALATIA 90000 BARI 100000 BARI 100000 BARI 100000 BARI 100003 BHALBARI 200000 BAM 200000 BAM 90000 BAM 90000	BAM 80900 90000 IALATAK 80900 90000 SAH TALI 0 0 BUSINESS 300000 170000 INDUSTRY 0 0 FORING 100000 120000 TAKALA BARI 100000 120000 DA ALATIA 90000 100000 BARI 100003 120000 BARI 90000 100000 BARI 90000 100000 BAM 90000 100000	BAM 90000 12.50% IALATAK 80900 90000 12.50% SAH TALI 0 0 0% BUSINESS 300000 120000 6.66% NDUSTRY 0 0 - FORING 100000 120000 20% TAKALA BARI 100000 120000 20% DA ALATIA 90000 100000 11.11% BAM ALATIA 90000 100000 11.11% BARI 100903 120000 20% 20% SHAL BARI 200000 220000 20% 30% ALATIA 90000 100000 11.11% 34M ALATAK 90000 100000 11.11% IALATAK 90000 100000 11.11% IAW 34M 34M 34M IAWA 90000 100000 11.11% IAM 90000 100000 11.11% IAM 90000 100000	BAM 30000 90000 12.50% 80000 SAH TALI 0 0 0 0% 0 BUSINESS 300000 120000 6.66% 300000 NDUSTRY 0 0 0 0 0 FORING 100000 120000 20% 100000 100000 TAKALA BARI 100000 120000 20% 100000 100000 DA ALATIA 90000 100000 11.11% 90000 100000 BARI 1000003 120000 20% 100000 11.11% 90000 BARI 1000003 120000 20% 100000 11.11% 90000 BARI 1000003 120000 20% 200000 20% 200000 BARI 200000 20000 11.11% 90000 100000 11.11% 90000 DA JALATAE 90000 100000 11.11% 90000 14.4M 90000 15.66% 600000 14.4M



sivalagar [Vide file no. \$VRS	31/2019/	Dated W.E.F. 16 NAZIRA REVI	/2020] /03/2020 ENUE DIRCLE			
	SAH TALI	2.50.000	2,60,000	4,00%	2,50,000	2,50,000
	BUSINESS	2,50,000	2,60,000	4.00%	2,50,000	2,50,00G
	INDUSTRY	3,00,000	3,20,000	6.66%	3,00,000	3,00,000
	FORING	1,00,000	1,10,000	10.00%	1,00,000	1,00,000
	TAKALA BAR	1,00,000	1,10,000	10.00%	1,00,000	1,00,000
	DA ALATIA	80,000	90,000	12.50%	80,000	80,000
	BAM ALATIA	80,000	90,000	12.50%	80,000	80,000
	BARI	1,50,000	1,60,000	6.6615	1,50,000	1,50,000
	BHAL BARI	1,50,000	1,60,000	6.66%	1,50,000	1,50,000
	DA IALATAK	80,000	90,000	12.50%	80,000	60,000
	SESUK	60,000	45,000	8.33%	50,000	60,000
MIRI GAON	8AM	11.972.34	122220	114 124 21	316,000	mana
	SAWANIA	85,000	90,000	12.50%	80,000	80,000
	DA SAWANIA	80.000	90.000	12.50%	80,000	80,000
	BAM	80.000	90,000	12.50%	80,000	80,000
	SAH TALI	2,50.000	2,60.000	4.00%	2,50,000	2,50,000
	BUSINESS	3,00.000	1,20,000	6.66%	3,00,000	3.00.000
	INDUSTRY	4,00.000	4,05,000	1.25%	4,00,000	4.00,000
	FORING	1,00.000	1,10,000	10.00%	1.00,000	1,00,000
	TAKALA BARI	1.00.000	1,10,000	10.00%	1.00.000	1.00,000
	DA ALATIA	80.000	90,000	12.50%	80,000	80.000
	BAM ALATIA	80.000	90,000	12.50%	80,000	80,000
	BARI	1,50,000	1,55,000	3.33%	1,50,000	1.50.000
	BHAL BARI	2,20,000	2,25,000	2.27%	2.20.000	2,20,000
	DA IALATAK	70.000	80,000	14:28%	70.000	70.000
	SESUX	60,000	65,000	8.33%	60,000	60.000
CHULADHARA	BAM	00,000	03/100	0.3374	(INVARIA	Sectore .
	SAWANIA	30,000	90,000	12.50%	80,000	80,000
	DA SAWANIA	80,000	90,000	12.50%	80.000	80,000
	BAM JALATAK	80,000	90,000	12.50%	80,000	80,000
	a construction of the second se	and the second second	Contraction of the local distance of the loc	And a second sec		and the second second
	SAH TAU	2,50,000	2,60,000	4.00%	1.50,000	and the second se
	BUSINESS	3,00,000	1,20,000	3.66%	3.00,000	
	INDUSTRY	4,00,000	4,10,000	2.50%	4,00,000	
	FORING	1,00,000	1,10,000	10.00%	1,00,000	1,00,00
TIPOMIA	TAKALA BARI	1,00,000	1,10,000	10.00%	1,00,000	1.00.00
	DA ALATIA	80,000	90,000	12.50%	80,000	80,000
	BAM ALATIA	80,000	90,000	12.50%	80,000	80,000

Bhót on CinePiUs Hiless Syduis China (Cin

Dep lasagar. M



Shresagar [Vide fite no. SVRS. 3	W.L.F.	/202 15/03/2020 EVENUE CIR)			4
	SAH TALI	0	0	0%	0	0
	BUSINESS	0	0	0.00%	0	0
	INDUSTRY	0	0		0	0
	FORING	100000	120000	20%	100000	100000
	TAKALA BARI	100000	120000	20%	100000	100000
	04 ALATIA	90000	100000	11.11%	90000	90000
	BAM ALATIA	90000	100000	11,11%	90000	90000
	BARI	100000	120000	20%	100000	100000
	BHAL BARI	200000	220000	20%	200000	200000
in an and the second se	DA JALATAK	90000	100000	11,11%	90000	90000
KU/IBALI HA	BAM	60000	70000	16,66%	90000	90000
	SAWANIA	90000	100000		90000	90000
	DA SAWANIA BAM	90000	100000	11.11%	20000	20010
	JALATAE	80000	90000	12.50%	90000	90000
	SAHTAL	0	0	0%	0	0
	BUSINESS	100000	350000	16.66%	300000	300000
	INDUSTRY	0	0		0	0
	FORING	100000	120000	20%	100000	100000
	TAKALA BARI	100000	120000	20%	100000	100000
	DA ALATIA	90000	100000	11.11%	90000	90000
1	SAM ALATIA	90000	120000	20.00%	90000	90000
1	6451	100000	120000	20%	100000	100000
	BHAL BABI	200000	220000	10%	200000	200000
	DA JALATAK	90000	100000	11.11%	90000	90000
240000000	SESUE	60000	70000	16.66%	60000	50000
LATUM GAO	SAWANIA	90000	100000	11.11%	90000	90000
	OA SAWANIA	90000	100000	11.11%	90000	90000
	BAM JALATAK	80000	90000	12.50%	30000	80000
	N. S. C.	0	0	0%	1	4
	SAH TAU	300000	350000	16.65%		
	BUSINESS	0	0	10007.5		
	INDUSTRY		and the second second second	2015		
	FBRING	100000	120000	190717		
	TAKALA BARI	100000	120000	20%		
	OA ALATIA	90000	100000	11.11%		
DHEKERIGAD	BAM ALATIA	90000	100000	11.118		21 3 2 4 4 2
Lotter terres	BARI	100000	120000	20%		
	BUALBARD	200000	220000	501	1 1 1 1 1 1 1 1 1 1 1 1 1 1 1 1 1 1 1	
	OA HALATAK	93000	100000	11.11%	Concerns of the local division of the local	
	SESUK	60000	7/30/30	16.669	6000	0 6000



ager a alle no. SVR5. 31/2019/	Dated W.E.I		los(nd Valuetion Com	nitice,	(29),
1	BAM MLATAX	80000	90000	12 50%	Distant	No.
	SAH TAU	0	0	0%	80000	80000
	BUSINESS	300000	320000	6.66%	500000	0 100000
-	INDUSTRY	0	0	0.0076	0	0
	FORING	100000	120000	20%	100000	100000
	TAKALA BARI	100000	120000	20%	100000	100000
	DA ALATIA	\$0000	90000	12.50%	80000	80000
	BANTALATIA	80000	90000	12.50%	80000	80000
	BAR)	80000	90000	12.50%	80000	80000
	BHAL BARI	1000000	120000	20%	100000	100000
	DA JALATAK	80000	90000	12.50%	80000	80008
HAILUNG CHETIA	SESUK	60000	70000	16.55%	60000	60000
	BAM SAWANIA	80000	90000	12.50%	80000	80000
	DA SAWANEA BAM	80000	90000	12.50%	80000	80000
	IALATAK	80000	90000	12:50%	80000	80000
	SAH TALL	0.000	0	0%	8	0,000
	BUSINESS	300000	320000	6.66%	300000	300000
	INDUSTRY	0	0	0.0031	300007	0
HAHCHARA MOUZA : LOT		-	×.			~
NO-1	Conservation of the	0				
NAME OF VILLAGE	CLASS OF LAND	FOR THE YEAR 2015- 17 WITHIN 100 METRES	FOR THE YEAR 2020- 21 WITHIN 100 METRES	Percentage(%)	FOH THE YEAR 2016- 17 MORE THAN 100 METRES	FOR THE YEAR 2020- 21 MORE THAN 100 METRES
SUNPURA GOHAIN	FORING	100000	120000	201%	100000	100000
	TAKALA BARI	100000	120000	20%	100000	100000
	DA ALATIA	90000	100000	11.11%	90000	90000
	BAM ALATIA	90000	100000	11.11%	. 50000	90000
	BARI	100000	120000	20%	100000	100000
	BHAL BAR	200000	220000	20%	200000	200000
	DA JALATAK	90000	120000	20.00%	40000	90000
	SESUK	50000	70000	16.55%	-50000	60000
	BAM	90000	100000	11.11%	90000	1.000
	DA SAWANIA	90000	120000	20.00%	90000	
	Service and any processing.	100000				30000

Commissione Svanagar July



3. <u>Sonari circle rates (District – Sivasagar)</u>

NAMEST TANAT	22455	QI THE LAND	ZONAL VALUE IN THE YEAR, 2014-35 (PER BIGHA)	PROPOSED ZONAL VALUE IN THE YEAR, 2020-21	PERSENTAGE	REMARKS
1	T	TRACIE SITE 4	25,00.000/-	32,50,000/-	30%	Within 100Mtrs. Of both side of Dhudar All Including Ramu Gaon & Borkola Gargaon.
		TRADE SITE IL	20,00,000/-	26,00,000/-	30%	Main Road Connecting Unudar Alt, 100Mtrs Beyond trade Site-1.
	t	TRACE STEM	12,00,000/-	15,60,000/-	30%	Within next 100Mtrs. Of both ide Byeond Trade Side-II used for Commercia Porposed.
BORKOU GADN/7 GAD	AWO	NEERSESTING STREE	12,00,000/-	15,60,000/-	30%	Within next 100Mtrs. Of both ide of Main Road Connecting With Dhudar A Including Part of Tamu Gaon And Borkola Gargaon.
3	a [RESIDENTIAL STEP	10,00,000/-	13,00,000/-	30%	With 100Mtrs. Of toth side Beyond Residential Side-I.
The second		HEROENAL STR	7.00,000/-	9,10,000/-	30%	With 100Mtrs. Of bith side Beyond Residential Side-II.
		AGREEN TURNELS	ND 5,00,000/-	6,50,000/-	30%	Use only for Agricultural Porpose.
		LAN & HALITO	4,90,060/-	5,20,000/-	30%	As per Local Market value.
1		IATATAL	3,00,000/-	3,90,000/-	30%	As periocal Market value.
						Circle Officer Sonari Revenut Circle
						9

Deputy Commissioner Sivasagar, Ha



Annexure 16

List of Titleholders



Sl. No.	Side	Village name as per LAP	Daag No.	Land use Type	Affected Area	Name of Owner	Subordinate TH	Use	Social Category
1	LHS	Sivasagar town 6th and 7th part	3325	Da-Aa	259.88	Naresh Agarwar	0	СОММ	GEN
2	LHS	Sivasagar town 6th and 7th part	3026	1st Class Business	81.7845	Likheswar Phukan	1	СОММ	OBC
3	LHS	Sivasagar town 6th and 7th part				Babu Lal kedia		RESI CUM COMM	GEN
4	LHS	Sivasagar town 6th and 7th part				Lt.Bulin Patar		СОММ	OBC
5	LHS	Sivasagar town 6th and 7th part	3036	2nd Class	98.9097	Sanjib Barpatra Gohain	4	RESI CUM COMM	OBC
6	LHS	Sivasagar town 6th and 7th part		Business		Bogadhar Patar		СОММ	OBC
7	LHS	Sivasagar town 6th and 7th part				Mitali Patar		СОММ	GEN
8	LHS	Sivasagar town 6th and 7th part			Diganta Borpatra Gohain		СОММ	OBC	
9	LHS	Sivasagar town 6th and 7th part				Kiron Kumar Gogoi		СОММ	OBC
10	LHS	Sivasagar town 6th and 7th part				Kiran Gogoi		СОММ	GEN
11	LHS	Sivasagar town 6th and 7th part				Bulon Gogoi		СОММ	GEN
12	LHS	Sivasagar town 6th and 7th part				Nirupona Gogoi		СОММ	GEN
13	LHS	Sivasagar town 6th and 7th part				Archadit Gogoi		RESI CUM COMM	GEN
14	LHS	Sivasagar town 6th and 7th part		2nd Class		Rituraj Gogoi		СОММ	GEN
15	LHS	Sivasagar town 6th and 7th part	3039	Business	157.9474	Sam Lal Bhatter	6	СОММ	GEN
16	LHS	Sivasagar town 6th and 7th part		Dubinebb		PM.Agarwal		СОММ	GEN
17	LHS	Sivasagar town 6th and 7th part				Anwar Hussain		RESI CUM COMM	GEN
18	LHS	Sivasagar town 6th and 7th part				Anuar Hussain		СОММ	GEN
19	LHS	Sivasagar town 6th and 7th part			Mubarak Hussain		СОММ	GEN	
20	LHS	Sivasagar town 6th and 7th part			PM.Agarwal		СОММ	GEN	
21	LHS	Sivasagar town 6th and 7th part				JP Agarwal		СОММ	GEN
22	LHS	Sivasagar town 6th and 7th part	3205		262.439	Alish Ali	3	СОММ	GEN



SI. No.	Side	Village name as per LAP	Daag No.	Land use Type	Affected Area	Name of Owner	Subordinate TH	Use	Social Category
23	LHS	Sivasagar town 6th and 7th part				Khutaja Begum		СОММ	GEN
24	LHS	Sivasagar town 6th and 7th part				Sultan Ahmed Hussain		RESI CUM COMM	GEN
25	LHS	Sivasagar town 6th and 7th part				Ulila Khan		СОММ	SC
26	LHS	Sivasagar town 6th and 7th part				Toibullan Khan		СОММ	GEN
27	LHS	Sivasagar town 6th and 7th part				Rich Baba Ali		СОММ	GEN
28	LHS	Sivasagar town 6th and 7th part		2nd Class residential		Govardhan Modi		RESI CUM COMM	GEN
29	LHS	Sivasagar town 6th and 7th part				Motiboba Hussain		СОММ	GEN
30	LHS	Sivasagar town 6th and 7th part				Rijul Hussain		СОММ	GEN
31	LHS	Sivasagar town 6th and 7th part				Anuar Hussain		СОММ	SC
32	LHS	Sivasagar town 6th and 7th part				Anuar Hussain		СОММ	OBC
33	LHS	Sivasagar town 6th and 7th part				Anuar Hussain		СОММ	OBC
34	LHS	Sivasagar town 6th and 7th part				Boikunda Borah		СОММ	OBC
35	LHS	Sivasagar town 6th and 7th part				Tara Devi Kedia	1	СОММ	GEN
36	LHS	Sivasagar town 6th and 7th part	3207	2nd Class Business	254.0159	Runtu Dutta		СОММ	OBC
37	LHS	Sivasagar town 6th and 7th part		Dusiness		Dheren Dutta		СОММ	GEN
38	LHS	Sivasagar town 6th and 7th part				Bijoy KR Chittanat		СОММ	GEN
39	LHS	Sivasagar town 6th and 7th part				Durgeswar Borah		СОММ	GEN
40	LHS	Sivasagar town 6th and 7th part				Pramod Kumar Agarwal		RESI CUM COMM	GEN
41	LHS	Sivasagar town 6th and 7th part				Biman Borah		СОММ	GEN
42	LHS	Sivasagar town 6th and 7th part	3206	2nd Class Business	137.6972	Pramod Kumar Agarwal	rwal 1	RESI CUM COMM	GEN
43	LHS	Sivasagar town 6th and 7th part	F	240111000		Anita Rassak		СОММ	OBC
44	LHS	Sivasagar town 6th and 7th part				Anuar Khan		СОММ	GEN
45	LHS	Sivasagar town 6th and 7th part				Lakibur Hussain		СОММ	GEN
46	LHS	Sivasagar town 6th and 7th part				Ansar Khan		СОММ	GEN



SI. No.	Side	Village name as per LAP	Daag No.	Land use Type	Affected Area	Name of Owner	Subordinate TH	Use	Social Category
47	LHS	Sivasagar town 6th and 7th part				Ansar Khan		СОММ	GEN
48	LHS	Sivasagar town 6th and 7th part				Rusena Begum	-	СОММ	GEN
49	LHS	Sivasagar town 6th and 7th part				Firuj Khan		СОММ	GEN
50	LHS	Sivasagar town 6th and 7th part				Nijora Das		СОММ	SC
51	LHS	Sivasagar town 6th and 7th part	3208	2nd Class	47.3051	Moti Khan	0	СОММ	ST
52	LHS	Sivasagar town 6th and 7th part	5208	Business	47.3051	Manik Khan	0	СОММ	GEN
53	LHS	Sivasagar town 6th and 7th part				Arief Khan		СОММ	GEN
54	LHS	Sivasagar town 6th and 7th part	3209	2nd Class Business	31.0264	Jamikuddin Khan	1	СОММ	GEN
55	LHS	Sivasagar town 6th and 7th part	NO.DAG.No.	NA	105.9905	Unknown Name	NA	OPEN LAND	-
56	LHS	Sivasagar town 6th and 7th part	27	NA	44.1706	Unknown Name	NA	OPEN LAND	-
57	LHS	Sivasagar town 6th and 7th part	3035	2nd Class Bussiness	97.2518	Thanuram Gogoi Memorial H.S. School	0	OPEN LAND	-
58	LHS	Sivasagar town 6th and 7th part	3210	Bam Alatia	8.9559	Dinanath Sharma	0	OPEN LAND	GEN
59	LHS	Sivasagar town 6th and 7th part	3260	1st Class Residential	31.6363	Nabin Ch. Gogoi	0	OPEN LAND	GEN
60	LHS	Sivasagar town 6th and 7th part	3298	1st Class Residential	40.4844	Nabin Ch. Gogoi	0	OPEN LAND	GEN
61	LHS	Sivasagar town 6th and 7th part	3263	1st Class Residential	36.4889	Nabin Ch. Gogoi	0	OPEN LAND	GEN
62	LHS	Sivasagar town 6th and 7th part	3292	1st Class Residential	60.2745	Nabin Ch. Gogoi	0	OPEN LAND	GEN
63	LHS	Sivasagar town 6th and 7th part	3015	NA	2.1719	Unknown Name	NA	OPEN LAND	-
64	LHS	Sivasagar town 6th and 7th part	30015	NA	38.0323	Unknown Name	NA	OPEN LAND	-
65	RHS	Sivasagar town 8th and 9th part	4088	NA	42.8827	Unknown Name	NA	OPEN LAND	-
66	RHS	Sivasagar town 8th and 9th part	4083	NA	26.5827	Unknown Name	NA	OPEN LAND	-
67	RHS	Sivasagar town 8th and 9th part	3007	NA	37.7558	Unknown Name	NA	OPEN LAND	-
68	RHS	Sivasagar town 8th and 9th part	4086	NA	14.465	Unknown Name	NA	OPEN LAND	-
69	RHS	Sivasagar town 8th and 9th part	2720	NA	512.0742	Unknown Name	NA	OPEN LAND	-



Sl. No.	Side	Village name as per LAP	Daag No.	Land use Type	Affected Area	Name of Owner	Subordinate TH	Use	Social Category
70	RHS	Sivasagar town 8th and 9th part	2725	NA	81.6523	Unknown Name	NA	OPEN LAND	-
71	RHS	Sivasagar town 8th and 9th part	2726	NA	68.0201	Unknown Name	NA	OPEN LAND	-
72	RHS	Sivasagar town 8th and 9th part	2727	NA	34.8437	Unknown Name	NA	OPEN LAND	-
73	RHS	Sivasagar town 8th and 9th part	3954	3rd Class Residential	378.5761	Nabudha Gogoi	8	OPEN LAND	GEN
74	RHS	Sivasagar town 8th and 9th part	3957	3rd Class Residential	26.474	Robin Boruah	4	OPEN LAND	GEN
75	RHS	Sivasagar town 8th and 9th part	3953	NA	978.8064	Unknown Name	NA	OPEN LAND	-
76	RHS	Sivasagar town 8th and 9th part	No.DAG NO.	NA	1119.4474	Unknown Name	NA	OPEN LAND	-
77	RHS	Sivasagar town 8th and 9th part	4510	NA	25.2527	Unknown Name	NA	OPEN LAND	-
78	RHS	Sivasagar town 8th and 9th part	3405	3rd Class Residential	24.3419	Na Budha Gogoi	8	OPEN LAND	GEN
79	RHS	Sivasagar town 8th and 9th part	3406	3rd Class Residential	47.8985	Robin Boruah	4	OPEN LAND	OBC
80	RHS	Sivasagar town 8th and 9th part	3407	3rd Class Residential	82.804	Guluk Ahom	8	OPEN LAND	OBC
81	RHS	Sivasagar town 8th and 9th part	3408	3rd Class Residential	161.4488	Lakeswar Gogoi	0	OPEN LAND	GEN
82	RHS	Sivasagar town 8th and 9th part	4482	3rd Class Residential	58.7361	tankeswar Gogoi	0	OPEN LAND	GEN
83	RHS	Sivasagar town 8th and 9th part	4309	NA	314.8949	Unknown Name	NA	OPEN LAND	-
84	RHS	Sivasagar town 8th and 9th part	No.DAG NO.	NA	65.5008	Unknown Name	NA	OPEN LAND	-
85	RHS	Sivasagar town 8th and 9th part	No.DAG NO.	NA	1034.5499	Unknown Name	NA	OPEN LAND	-
86	RHS	Sivasagar town 8th and 9th part	4470	3rd Class Residential	45.7775	Hemakanta Gogoi	0	OPEN LAND	GEN
87	RHS	Sivasagar town 8th and 9th part	3410	3rd Class Residential	330.8021	Ratneswar Ahom	14	OPEN LAND	OBC
88	RHS	Sivasagar town 8th and 9th part	3411	3rd Class Residential	503.878	Khageswar Ahom	10	OPEN LAND	OBC
89	LHS	Hathimuria gaon	802	Bari	109.1768	Haren Borgohain	11	HANDPUMP + BW	OBC



Sl. No.	Side	Village name as per LAP	Daag No.	Land use Type	Affected Area	Name of Owner	Subordinate TH	Use	Social Category
90	LHS	Hathimuria gaon				Prabin Borgohain		OPEN LAND + BW	OBC
91	LHS	Hathimuria gaon				Lt. Nabin Borgohain		OPEN LAND + BW	OBC
92	LHS	Hathimuria gaon	801	Bari	83.7082	Mridusmita Borgohain Handique	1	OPEN LAND + BW	OBC
93	LHS	Hathimuria gaon				Anjali Borah		COMM + BW	OBC
94	LHS	Hathimuria gaon				Monumati Gogoi		RESI + BW	OBC
95	LHS	Hathimuria gaon	799	Bari	82.6032	Luhit Baruah	1	RESI + BW	OBC
96	LHS	Hathimuria gaon				Loknath Borgohain		OPEN LAND	OBC
97	RHS	Hathimuria gaon				Mousumi Lahon Changmai		СОММ	OBC
98	RHS	Hathimuria gaon	818	NA	52.3814	Bipul Changmai	0	OPEN LAND	OBC
99	RHS	Hathimuria gaon	010	INA	52.5014	Nila Changmai	0	СОММ	OBC
100	RHS	Hathimuria gaon				Binu Changmai		OPEN LAND + BW	OBC
101	RHS	Hathimuria gaon				RUBUL GOGOI		OPEN LAND	OBC
102	RHS	Hathimuria gaon				RITUPON BEZBORUAH		OPEN LAND	OBC
103	RHS	Hathimuria gaon				MANOJ GOGOI		OPEN LAND	OBC
104	RHS	Hathimuria gaon	1222	Bari	87.9226	RITUPON BEZBORUAH	0	OPEN LAND	OBC
105	RHS	Hathimuria gaon	1222	Dall	07.9220	Bireshwar Bora	0	OPEN LAND	OBC
106	RHS	Hathimuria gaon				UPENDRANATH GOGOI		COMM + BW	OBC
107	RHS	Hathimuria gaon				Tridib Kumar Neog		OPEN LAND	OBC
108	RHS	Hathimuria gaon				HEM GOGAI		OPEN LAND	OBC
109	RHS	Hathimuria gaon	1221	Be thai (business)	58.0353	RAHMAT VLLAH	0	СОММ	GEN
110	RHS	Hathimuria gaon	1227	Ta-Ba	59.6221	MIDUL ANDREW	0	OPEN LAND	GEN
111	RHS	Hathimuria gaon	1447	I a-Da	37.0221	MRAZAUDDIN SAIKIA	0	OPEN LAND	GEN
112	RHS	Hathimuria gaon	1228	Та-Ва	33.2762	MUHAN GOGOI	1	OPEN LAND + BW	OBC



SI. No.	Side	Village name as per LAP	Daag No.	Land use Type	Affected Area	Name of Owner	Subordinate TH	Use	Social Category
113	RHS	Hathimuria gaon	1244	To Do	(0.0104	KAMALESHWAR GOGOI	2	СОММ	OBC
114	RHS	Hathimuria gaon	1244	Ta-Ba	68.8184	MANIKGOGOI	3	СОММ	OBC
115	RHS	Hathimuria gaon				Durgeshwar Gogoi		RESI	OBC
116	RHS	Hathimuria gaon	1245	Bhal-bari	45.8962	Himanta Gogoi	2	OPEN LAND	OBC
117	RHS	Hathimuria gaon				Dipa Moni Gogoi		OPEN LAND	OBC
118	LHS	Hathimuria gaon	733	Bari	26.6954	Sarifun Nisha Ahmed	6	OPEN LAND	GEN
119	LHS	Hathimuria gaon	1265	Ta-Ba	56.2102	Sureshkumar Gogoi	0	OPEN LAND	OBC
120	LHS	Hathimuria gaon	1203	Ta-Da	50.2102	Mriduk Rahman	0	СОММ	GEN
121	LHS	Hathimuria gaon				Sailya Gogoi		RESI CUM COMM + BW	OBC
122	LHS	Hathimuria gaon		fong		Sailya Baruah		OPEN LAND + BW	GEN
123	LHS	Hathimuria gaon	1266		153.1835	Bidyamohan Baruah	5	OPEN LAND	OBC
124	LHS	Hathimuria gaon				Rakibuddin Ahmed		OPEN LAND	GEN
125	LHS	Hathimuria gaon				Jharna Begum		OPEN LAND + BW	GEN
126	LHS	Hathimuria gaon	1275	Bha-Ba	573.5511	Mahmad Sharif	0	COMM + BW	GEN
127	LHS	Hathimuria gaon	No dag no.	NA	53.4124	Probin Konwar	NA	OPEN LAND	OBC
128	LHS	Hathimuria gaon	1277	Bha-Ba	149.7642	Jamiru Hussain	4	OPEN LAND	OBC
129	LHS	Hathimuria gaon	1278	Bari	126.4536	Kulsuma Hussain	5	СОММ	GEN
130	LHS	Hathimuria gaon	1284	Bha-Ba	108.5585	Mofizuddin Ahmed	4	COMM + BW	GEN
131	LHS	Hathimuria gaon	1286	Bha-Ba	183.952	Ranjan Borgohain	1	СОММ	OBC
132	LHS	Hathimuria gaon	1200	Dild-Dd	103.752	Arup Borgohain	L	СОММ	OBC
133	LHS	Hathimuria gaon				Mohammuddin Ahmed		OPEN LAND + BW	GEN
134	LHS	Hathimuria gaon	1287	Bha-Ba	204.5104	Rahan Ahmed	10	COMM + BW	GEN
135	LHS	Hathimuria gaon				Lt. Jarlish Hussain		OPEN LAND + BW	GEN



SI. No.	Side	Village name as per LAP	Daag No.	Land use Type	Affected Area	Name of Owner	Subordinate TH	Use	Social Category
136	LHS	Hathimuria gaon				Khiradhar Konwar		OPEN LAND + BW	OBC
137	LHS	Hathimuria gaon	1295	Bha-Ba	427.0808	Rekibuddin Ahmed	7	COMM + BW	GEN
138	LHS	Hathimuria gaon	1295	Dila-Da	427.0000	Ibtaruddin Ahmed	,	OPEN LAND + BW	GEN
139	LHS	Hathimuria gaon				Sumi Archima Ahmed		COMM + BW	GEN
140	LHS	Hathimuria gaon	817	1st Class Residential	656.1268	Nabin Ch. Gogoi	0	OPEN LAND	GEN
141	LHS	Hathimuria gaon	815	1st Class Residential	131.1414	Nabin Ch. Gogoi	0	OPEN LAND	GEN
142	LHS	Hathimuria gaon	813	1st Class Residential	84.9611	Nabin Ch. Gogoi	0	OPEN LAND	GEN
143	LHS	Hathimuria gaon	811	Basi	175.2221	Ramprasad Sarmah, S/O Durganath	0	OPEN LAND	OBC
144	LHS	Hathimuria gaon	797	Basi	3.8936	Luknath Gohain, S/O Jiuram Gohain	3	OPEN LAND	OBC
145	LHS	Hathimuria gaon	NO.DAG.No.	NA	34.5816	Unknown Name	NA	OPEN LAND	-
146	LHS	Hathimuria gaon	1261	Basi	153.1957	Rehena Akhtar,W/O Iyanyr Hussain	0	OPEN LAND	GEN
147	LHS	Hathimuria gaon	1262	Basi	56.8257	Sekh Faijotddin S/O Kerim	0	OPEN LAND	OBC
148	LHS	Hathimuria gaon	1263	Ta-Ba	89.1046	Sekh Somsul Alom, S/O Hekim	2	OPEN LAND	OBC
149	LHS	Hathimuria gaon	1264	Ta-Ba	73.0828	Sekh Nurul Alom, S/O Hekim	2	OPEN LAND	OBC
150	LHS	Hathimuria gaon	1274	Bha-Ba	91.6783	Shri Aniram Gogoi , s/0. Manuram)	4	OPEN LAND	GEN
151	LHS	Hathimuria gaon	1280	Ta-Ba	85.8924	Sekh Hobibul Jamal, S/O Khijisatddin	12	OPEN LAND	GEN
152	LHS	Hathimuria gaon	1281	Basi	173.7317	Sekh Hobibul Jamal, S/O Khijisatddin	12	OPEN LAND	GEN
153	LHS	Hathimuria gaon	1283	Bha-Ba	189.5008	Somsun Nahar. W/O Somi Nahar	2	OPEN LAND	OBC



SI. No.	Side	Village name as per LAP	Daag No.	Land use Type	Affected Area	Name of Owner	Subordinate TH	Use	Social Category
154	LHS	Hathimuria gaon	1285	Bha-Ba	142.0902	Rouful Rohaman, S/O Azijur	4	OPEN LAND	OBC
155	RHS	Hathimuria gaon	819	NA	8.4482	Unknown Name	NA	OPEN LAND	-
156	RHS	Hathimuria gaon	1199	NA	14.1733	Unknown Name	NA	OPEN LAND	-
157	RHS	Hathimuria gaon	1223	Та-Ва	21.1205	Sri Prabitr ku. Gogoi S/O Priyaram Gogoi	2	OPEN LAND	GEN
158	RHS	Hathimuria gaon	1224	Та-Ва	24.0337	Sri Prabitr ku. Gogoi S/O Priyaram Gogoi	2	OPEN LAND	GEN
159	RHS	Hathimuria gaon	1226	Basi	107.3542	Santaba Thinsin W/O Michel	6	OPEN LAND	OBC
160	RHS	Hathimuria gaon	1229	Ta-Ba	19.8988	Pradip Gogoi. S/O Mohendra	2	OPEN LAND	OBC
161	RHS	Hathimuria gaon	1241	Basi	83.2934	Moni Hatimuria, S/O Munu Hatimuria	0	OPEN LAND	OBC
162	RHS	Hathimuria gaon	1246	Basi	16.771	Ranapratap Gogoi, S/O Hema Gogoi	11	OPEN LAND	OBC
163	LHS	Kheluwa	770	Fong	119.9728	Skan Ahmed	1	OPEN LAND + BW	GEN
164	LHS	Kheluwa	//0	Fong	119.9728	Jamaluddin Ahmed	1	OPEN LAND + BW	GEN
165	LHS	Kheluwa				Abdul Jamim		СОММ	GEN
166	LHS	Kheluwa	784	Bari	33.7123	Ahidur Rahman	1	OPEN LAND + BW	GEN
167	LHS	Kheluwa	833	Bari	112.7274	Dandhidar Gogoi	5	OPEN LAND + BW	OBC
168	LHS	Kheluwa				Hemanta Bharali		СОММ	GEN
169	LHS	Kheluwa	830	Bari	900.7823	Soneswar Rukan	10	OPEN LAND + BW	OBC
170	LHS	Kheluwa	830 Bari 9	700.7823	Prasanta Nada	10	OPEN LAND + BW	OBC	
171	LHS	Kheluwa				Pradip Konwar		СОММ	OBC
172	LHS	Kheluwa	772	Basi	46.7874	Sekh Motlib. S/O Farija	1	OPEN LAND	GEN



Sl. No.	Side	Village name as per LAP	Daag No.	Land use Type	Affected Area	Name of Owner	Subordinate TH	Use	Social Category
173	LHS	Kheluwa	783	Ba-Ta	74.3911	Purnakanta Konwar, S/O Romakanta	7	OPEN LAND	OBC
174	LHS	Kheluwa	732	Ta-Ba	56.9403	Sri Gaurav Gogoi S/O Amulya Gogoi	14	OPEN LAND	OBC
175	LHS	Kheluwa	831	Fong	113.5345	Smt Anita Devi Agarwala W/O Subhash Agarwala	0	OPEN LAND	GEN
176	LHS	Kheluwa	878	Basi	691.502	Labarny Gogoi. W/O Durganath	24	OPEN LAND	GEN
177	LHS	Kheluwa	902	Basi	193.8932	Labarny prabha Gogoi. W/O Durganath	0	OPEN LAND	GEN
178	LHS	Kheluwa	903	Be-Thai	973.6833	Labarny prabha Gogoi. W/O Durganath	7	OPEN LAND	GEN
179	RHS	Singhaduwar	60	Ba-ta	1160.4985	Binod kr Singha	20	COMM + BW	OBC
180	RHS	Singhaduwar	68	Da-la	1100.4985	Nabin Boruag	20	СОММ	OBC
181	RHS	Singhaduwar	143	Bari	745.105	CHANDRAKANTA BARUA	3	SHED + BW	OBC
182	RHS	Singhaduwar	144	Bari	573.25	GOLAP HANDIQUE	21	OPEN LAND + BW	OBC
183	RHS	Singhaduwar	146	Bari	363.974	LT. KHOGEN GOGOI	20	СОММ	OBC
184	RHS	Singhaduwar	140	Dall	303.974	MRIDUL KUMAR GOGOI	20	СОММ	OBC
185	RHS	Singhaduwar				PUTUL CHETIA		СОММ	OBC
186	RHS	Singhaduwar	147	Bari	426.5585	LT. DASARATH CHETIA	18	СОММ	OBC
187	RHS	Singhaduwar	147	Dall	420.3303	HEMANTA CHETIA	10	СОММ	OBC
188	RHS	Singhaduwar				MRIDUL CHETIA		СОММ	OBC
189	RHS	Singhaduwar	148	Ba-ta	123.7672	ASHINI CHETIA	20	СОММ	OBC
190	RHS	Singhaduwar	140	Da-la	123./0/2	RAKESH BURAGOHAIN	20	СОММ	OBC
191	LHS	Changmai	710	Bari	63.0431	SHASMIRANI DEVI	0	OPEN LAND + BW	OBC
192	LHS	Changmai	/10	Dall	05.0451	RUKMINI SINGH	U	OPEN LAND + BW	OBC



SI. No.	Side	Village name as per LAP	Daag No.	Land use Type	Affected Area	Name of Owner	Subordinate TH	Use	Social Category
193	LHS	Changmai				SONATON SINGH		OPEN LAND + BW	OBC
194	LHS	Changmai				DHAN SINGH		OPEN LAND + BW	OBC
195	LHS	Changmai			2222 4524	SIDHESHWAR BORGOHAIN		COMM + BW	OBC
196	LHS	Changmai	715	Bari	3290.4584	NIRANJAN BORGOHAIN	3	POND + BW	OBC
197	LHS	Changmai				TUTU BHARALI		COMM + BW	OBC
198	LHS	Changmai	617	Bari	200.1452	Samsul Ali, S/o Suleman	0	OPEN LAND	GEN
199	LHS	Changmai	619	Bari	160.0879	Rajendranath Singh, S/o Amjad Sing	0	OPEN LAND	GEN
200	LHS	Changmai	620	Da-Aa	324.0017	Bhuban Ch. Boruah, S/o Sumeswar	3	OPEN LAND	OBC
201	LHS	Changmai	621	Da-Aa	346.1153	Pramud Chetia, S/o Ruheteswar Chetia	0	OPEN LAND	OBC
202	LHS	Changmai	NO.DAG.No.	NA	1391.3999	Unknown Name	NA	OPEN LAND	-
203	LHS	Changmai	898	Bari	327.1295	Rupam kumar Borah, S/o Bulu Borah	0	OPEN LAND	OBC
204	LHS	Changmai	622	Da-Aa	754.359	Joykumar Singh. S/o Babuld	11	OPEN LAND	GEN
205	LHS	Changmai	640	Da-Aa	235.6176	Sekh Akhawatddib, S/o monti	6	OPEN LAND	GEN
206	LHS	Changmai	NO.DAG.No.	NA	320.3216	Unknown Name	NA	OPEN LAND	-
207	LHS	Changmai	NO.DAG.No.	NA	88.5282	Unknown Name	NA	OPEN LAND	-
208	LHS	Changmai	NO.DAG.No.	NA	854.7041	Unknown Name	NA	OPEN LAND	-
209	LHS	Changmai	646	Da-Aa	219.515	Muhubulla Kerani S/o Dehnur	0	OPEN LAND	OBC
210	LHS	Changmai	NO.DAG.No.	NA	327.3536	Unknown Name	NA	OPEN LAND	-
211	LHS	Changmai	NO.DAG.No.	NA	522.0158	Unknown Name	NA	OPEN LAND	-
212	LHS	Changmai	673	Da-Al	465.8457	Sheikh Samsul S/o Mohabuddin	6	OPEN LAND	OBC



Sl. No.	Side	Village name as per LAP	Daag No.	Land use Type	Affected Area	Name of Owner	Subordinate TH	Use	Social Category
213	LHS	Changmai	674	Da-Al	376.4116	Sri Pradip Phukan S/O Lt Nilakanta Phukan	3	OPEN LAND	OBC
214	LHS	Changmai	676	Be-Thai	239.9935	Sri Hemraj Sharma S/o Lt Rameswar Sharma	2	OPEN LAND	GEN
215	LHS	Changmai	NO.DAG.No.	NA	211.2593	Unknown Name	NA	OPEN LAND	-
216	LHS	Changmai	NO.DAG.No.	NA	127.1168	Unknown Name	NA	OPEN LAND	-
217	LHS	Changmai	NO.DAG.No.	NA	516.5812	Unknown Name	NA	OPEN LAND	-
218	LHS	Changmai	NO.DAG.No.	NA	174.6955	Unknown Name	NA	OPEN LAND	-
219	LHS	Changmai	NO.DAG.No.	NA	107.0552	Unknown Name	NA	OPEN LAND	-
220	LHS	Changmai	NO.DAG.No.	NA	57.7211	Unknown Name	NA	OPEN LAND	-
221	LHS	Changmai	381	Bari	57.0424	Sri Padma Nath Dihingia S/o Lt Naranath	3	OPEN LAND	OBC
222	RHS	Gohain gaon	649	Da-al	187.5409	DILIP GOGOI	0	СОММ	OBC
223	RHS	Gohain gaon	640	Da-al	652.2526	NOKUL GOGOI	0	OPEN LAND + BW	OBC
224	RHS	Gohain gaon	72	Da-al	184.1009	POBITRA CHETIA	2	OPEN LAND + BW	OBC
225	RHS	Gohain gaon				NABA KN CHETIA		СОММ	OBC
226	RHS	Gohain gaon	73	Da-al	449.5093	PANKAJ RAJKONWAR	6	OPEN LAND + BW	OBC
227	RHS	Gohain gaon				PABITRA CHETIA		COMM + BW	OBC
228	RHS	Gohain gaon	81	Ba-al	109.8861	BUDDHA KONWAR	4	СОММ	OBC
229	RHS	Gohain gaon		Duur	10,0001	HAMO GOGOI	-	OPEN LAND + BW	OBC
230	RHS	Gohain gaon				SANJIB BARUAH		СОММ	OBC
231	RHS	Gohain gaon	386	Ba-sa	649.2842	JAYASHRI DEVI	4	OPEN LAND + BW	OBC
232	RHS	Gohain gaon	391	Bari	739.0215	RITU BORA	8	OPEN LAND + BW	OBC



Sl. No.	Side	Village name as per LAP	Daag No.	Land use Type	Affected Area	Name of Owner	Subordinate TH	Use	Social Category
233	RHS	Gohain gaon				ASHOK AGARWALLA		OPEN LAND + BW	GEN
234	RHS	Gohain gaon	697	Bari	261.0558	LILA KANTA GOGOI	3	OPEN LAND + BW	OBC
235	RHS	Gohain gaon				THANESWAR GOGOI		СОММ	OBC
236	RHS	Gohain gaon	398	Ta-ba	615.9247	GOBIN GOGOI	1	OPEN LAND + BW	OBC
237	RHS	Gohain gaon				JINI DEVI		COMM + BW	OBC
238	RHS	Gohain gaon				RIDIP GOGOI		OPEN LAND + BW	OBC
239	RHS	Gohain gaon	404	Bari	137.2522	TAMALE DEVI	3	OPEN LAND + BW	OBC
240	RHS	Gohain gaon				RANI TOMBI DEVI	-	COMM + BW	OBC
241	RHS	Gohain gaon				RUSHI SINGH		RESI + BW	OBC
242	RHS	Gohain gaon	403	Bari	1172.8409	KIRAN BORUAH	1	OPEN LAND + BW	OBC
243	RHS	Gohain gaon				SAN SINGH		COMM + BW	OBC
244	RHS	Gohain gaon	405	Fong	274 2007	UTPAL DEHINGIA	0	COMM + TEMPLE + BW	OBC
245	RHS	Gohain gaon	405	Fong	274.2097	ATUL GOGOI	0	OPEN LAND + BW	OBC
246	RHS	Gohain gaon	422	Foring	259.1501	PUNANADA THUKAR	0	COMM + BW	OBC
247	RHS	Gohain gaon	428	Fang	459.6861	RANJIT CHETIA	0	СОММ	OBC
248	RHS	Gohain gaon	420	Fong	459.0801	PADMAI GOGOI	0	RESI + BW	OBC
249	RHS	Gohain gaon				BONTI CHETIA		OPEN LAND + BW	OBC
250	RHS	Gohain gaon	429	Fong	412.523	APURBA CHETIA	0	COMM + BW	OBC
251	RHS	Gohain gaon				KHOGEN KONWAR		COMM + BW	OBC
252	RHS	Gohain gaon				ANANDARAM BORUAH		COMM + BW	OBC
253	RHS	Gohain gaon	410	Fong	393.0874	JIBON CHANDRA BORUAH	0	СОММ	OBC

FORTRESS



Sl. No.	Side	Village name as per LAP	Daag No.	Land use Type	Affected Area	Name of Owner	Subordinate TH	Use	Social Category
254	RHS	Gohain gaon	512	Fong	257.9393	PRAFULLA CHUTIA	1	COMM + BW	OBC
255	RHS	Gohain gaon	60	Bari	801.4551	Md. Sahabuddin, S/O Munchi	5	OPEN LAND	OBC
256	RHS	Gohain gaon	61	Da-Alatia	304.9959	M. haidor Ali	5	OPEN LAND	OBC
257	RHS	Gohain gaon	64	Da-Alatia	602.8377	Momtaj Ali, S/O Mohbat Ali	7	OPEN LAND	GEN
258	RHS	Gohain gaon	644	Ba-Jalatak	491.4935	Inani Sharma, S/O lt. Gokulananda Sharma	0	OPEN LAND	GEN
259	RHS	Gohain gaon	390	Bha-Bari	468.4544	Ram prasad Segnalal	7	OPEN LAND	OBC
260	RHS	Gohain gaon	393	Ta-Bari	419.1603	Ashok Kr. Agarwala, S/O Sri Nibash.	0	OPEN LAND	GEN
261	RHS	Gohain gaon	394	Bari	145.9064	arun Bora Gogoi, S/O Lt. Chandra Bora	2	OPEN LAND	OBC
262	RHS	Gohain gaon	NO.DAG NO.	NA	98.4827	Unknown Name	NA	OPEN LAND	-
263	RHS	Gohain gaon	648	Bari	253.0527	Niru Konwar Boruah, S/O Puspa Boruah	0	OPEN LAND	GEN
264	RHS	Gohain gaon	421	Faring	32.4337	Benuram Chutia, S/O Piwan Adiram Chutia	0	OPEN LAND	OBC
265	RHS	Gohain gaon	541	Fong	306.2955	Sorukan hatimuria. S/O Lt. Muluka	0	OPEN LAND	OBC
266	RHS	Gohain gaon	412	Fong	148.5316	Nilakanta Ahom, S/O Piwan Baba Ahom	4	OPEN LAND	GEN
267	RHS	Gohain gaon	514	Special Faring	619.1379	Bhuban Konwar, S/O Piwan Telishan	6	OPEN LAND	OBC
268	RHS	Gohain gaon	518	Faring	251.5847	Krishnanath Bhalacharya, S/O Piwan Thireshwar	0	OPEN LAND	OBC
269	RHS	Kugibali Habi				PANCHYAT		СОММ	OBC
270	RHS	Kugibali Habi	No dag no.	NA	72.7984	PANCHAYET	NA	СОММ	OBC
271	RHS	Kugibali Habi	110 uag 110.	INA	/ 2./ 704	PANCHAYAT	INA	СОММ	OBC
272	RHS	Kugibali Habi				PANCHAYAT		СОММ	OBC



SI. No.	Side	Village name as per LAP	Daag No.	Land use Type	Affected Area	Name of Owner	Subordinate TH	Use	Social Category
273	RHS	Kugibali Habi	7	Bari	170.3	Swarna Das	11	СОММ	SC
274	RHS	Kugibali Habi				TAPAN DAS		COMM + BW	OBC
275	RHS	Kugibali Habi	8	Bari	226.2513	MADHAB DAS	3	OPEN LAND + BW	SC
276	RHS	Kugibali Habi				BULI DAS		OPEN LAND + BW	OBC
277	RHS	Kugibali Habi	9	Taha	275.2535	TULUMONI SAIKIA	0	OPEN LAND + BW	OBC
278	RHS	Kugibali Habi	9	Ta-ba		NIRAN SAIKIA	0	OPEN LAND + BW	OBC
279	RHS	Kugibali Habi	31	Ba-ja	661.8792	BINA HAZARIKA	6	OPEN LAND + BW	OBC
280	RHS	Kugibali Habi	32	Ba-al	1534.9298	AMAL ARANDHAR	9	COMM + BW	OBC
281	RHS	Kugibali Habi		Ba-al	1803.9273	PARIMAL BORTHAKUR		СОММ	GEN
282	RHS	Kugibali Habi	50			Bulbul Konwar	20	OPEN LAND + BW	OBC
283	RHS	Kugibali Habi			366.5892	Kashi Konwar	2	OPEN LAND + BW	OBC
284	RHS	Kugibali Habi				Sourav Jyoti Konwar		OPEN LAND + BW	OBC
285	RHS	Kugibali Habi	90	Bari		Prakanla Kownar		OPEN LAND + BW	OBC
286	RHS	Kugibali Habi				Makhani Chetia		OPEN LAND + BW	OBC
287	RHS	Kugibali Habi				Diml Konwar		OPEN LAND + BW	OBC
288	RHS	Kugibali Habi				Arup Chanda Dutta	0	СОММ	OBC
289	RHS	Kugibali Habi				Madhurajya Dutta		СОММ	GEN
290	RHS	Kugibali Habi	327	Bari	260.2099	Arun Dutta		OPEN LAND + BW	OBC
291	RHS	Kugibali Habi				Hemanta Dutta		OPEN LAND + BW	OBC



Sl. No.	Side	Village name as per LAP	Daag No.	Land use Type	Affected Area	Name of Owner	Subordinate TH	Use	Social Category
292	RHS	Kugibali Habi	2	Bari	143.575	Sri Guruprasad Borthakur. S/O Nandanath	2	OPEN LAND	GEN
293	RHS	Kugibali Habi	6	Bari	324.6865	Sri Guruprasad Borthakur. S/O Nandanath	2	OPEN LAND	GEN
294	RHS	Kugibali Habi	NO.DAG NO.	NA	38.2906	Unknown Name	NA	OPEN LAND	-
295	RHS	Kugibali Habi	10	Ta-Bari	709.7232	Ramakanta kaiwatta. S/O Namniram	11	OPEN LAND	SC
296	RHS	Kugibali Habi	11	Faring	282.1122	Bamnath chutia, S/O Tuvapad chutia	0	OPEN LAND	OBC
297	RHS	Kugibali Habi	12	Faring	363.255	Bhabo Baruah, S/O late Gunda	0	OPEN LAND	OBC
298	RHS	Kugibali Habi	298	Ta-Bari	323.1559	Ghanakanta Swarnakar. S/O lt. Padmakanta	1	OPEN LAND	GEN
299	RHS	Kugibali Habi	253	Ba-Alatia	729.0119	bishwa Saikia Chutia, S/O Jageshwar	0	OPEN LAND	OBC
300	RHS	Kugibali Habi	254	Ta-Bari	193.6003	Mohikanta Dutta, S/O Nastaram	5	OPEN LAND	GEN
301	RHS	Kugibali Habi	48	Ba-Alatia	284.1295	Jadav ch. Chutia, S/O Karneswar chutia	7	OPEN LAND	OBC
302	RHS	Kugibali Habi	49	Ba-Alatia	1006.7484	Anupam Handique, S/O Lt. Tilakchandra	0	OPEN LAND	GEN
303	RHS	Kugibali Habi	321	Ta-Bari	179.9056	pranab Handique, S/O Deban handique	1	OPEN LAND	GEN
304	RHS	Kugibali Habi	89	Ba-Saniga	1029.2881	Kuladhar Handique, S/O Lt. Taliram	0	OPEN LAND	GEN
305	RHS	Railung Chetia				ANUPAM CHETIA		COMM + BW	OBC
306	RHS	Railung Chetia	498	Bha-bari	2784.0138	TULAN CHANDA CHETA	27	OPEN LAND + BW	OBC
307	LHS	Railung Chetia	498	Dila-Dail	2/04.0130	RITUL CHETIA	27	COMM + BW	OBC
308	LHS	Railung Chetia				LT MUKHACHAR CHETIA		OPEN LAND + BW	OBC



Sl. No.	Side	Village name as per LAP	Daag No.	Land use Type	Affected Area	Name of Owner	Subordinate TH	Use	Social Category
309	LHS	Railung Chetia				JATIN CHETIA		OPEN LAND + BW	OBC
310	LHS	Railung Chetia				PRNAB CHETIA		OPEN LAND + BW	OBC
311	RHS	Railung Chetia				JATIN CHETIA		COMM + BW	OBC
312	LHS	Railung Chetia				CHIKON CHETIA		OPEN LAND + BW	OBC
313	LHS	Railung Chetia	510	Bha-bari	153.5127	NOBIN CHETIA	4	СОММ	OBC
314	LHS	Railung Chetia				JINTU CHETIA		OPEN LAND + BW	OBC
315	LHS	Railung Chetia	533	Ta-ba	246.7569	JINTU CHETIA	3	СОММ	OBC
316	LHS	Railung Chetia				TIKENDRAJIT CHETIA		СОММ	OBC
317	LHS	Railung Chetia				RUPAM CHETIA		СОММ	OBC
318	LHS	Railung Chetia	- 546	Ta-ba	202.689	RAJIN KONWAR	- 4	OPEN LAND + BW	OBC
319	LHS	Railung Chetia	540			KIRN CHNDRA KONWAR		OPEN LAND + BW	OBC
320	LHS	Railung Chetia	555	Da-al	180.4924	NITU BORPATRA GOHAIN	0	СОММ	OBC
321	LHS	Railung Chetia				PRANTIK BORUAH		СОММ	OBC
322	LHS	Railung Chetia	No dag no.	NA	2160.9951	BIDVUT CHUTI	NA	СОММ	OBC
323	LHS	Railung Chetia	No dag 110.	INA	2100.9951	ANUPAL CHUTIA	INA	СОММ	OBC
324	LHS	Railung Chetia				BISHNU CHETIA		RESI + BW	OBC
325	LHS	Railung Chetia	No dag no.	NA	47.2174	PRONITA BORTHAKUR	NA	COMM + BW	GEN
326	LHS	Railung Chetia	no uag ilo.	INA	47.21/4	PRABIN BORA	INA	СОММ	OBC
327	LHS	Railung Chetia				GUBIN CHUTIA		СОММ	SC
328	LHS	Railung Chetia	487	Da-al	28.4088	PABITRA CHETIA	32	RESI + BW	OBC
329	LHS	Railung Chetia		Da-ai	20.4000	LALIT DAS	32	OPEN LAND + BW	OBC



Sl. No.	Side	Village name as per LAP	Daag No.	Land use Type	Affected Area	Name of Owner	Subordinate TH	Use	Social Category
330	LHS	Railung Chetia				REBA DAS		OPEN LAND + BW	SC
331	LHS	Railung Chetia				PARAGJYOTI SAIKIA		СОММ	OBC
332	LHS	Railung Chetia	448	Da-sa	5.5905	KALPAJYOTI SAIKIA	9	СОММ	OBC
333	LHS	Railung Chetia				KALPAJYOTI SAIKIA		СОММ	OBC
334	LHS	Railung Chetia				KIRAN DAS		СОММ	SC
335	LHS	Railung Chetia				GOPAL DAS		СОММ	ST
336	LHS	Railung Chetia				GOPALDAS		COMM + BW	ST
337	LHS	Railung Chetia	484	Ta-ba	193.8	KAMAL DAS	0	OPEN LAND + BW	ST
338	LHS	Railung Chetia				MONUMATI THAPA		OPEN LAND + BW	OBC
339	LHS	Railung Chetia				CHIDANANDA HAZARITA		OPEN LAND + BW	SC
340	LHS	Railung Chetia	NO.DAG.No.	NA	96.2994	Unknown Name	NA	OPEN LAND	-
341	LHS	Railung Chetia	NO.DAG.No.	NA	159.4742	Unknown Name	NA	OPEN LAND	-
342	LHS	Railung Chetia	508	Da-Jalatak	747.1676	Nabin Chetia, S/O Lt. Padmeswar	4	OPEN LAND	OBC
343	LHS	Railung Chetia	536	Da-Alatia	280.7634	Robindra Nath Gogoi, S/O Lt. Horinath	4	OPEN LAND	GEN
344	LHS	Railung Chetia	534	Bari	193.2771	Puna Pator, S/O Gori	16	OPEN LAND	OBC
345	LHS	Railung Chetia	545	Da-Sao	315.3116	Ananda Chetia, S/o Lt. Humbor	7	OPEN LAND	OBC
346	LHS	Railung Chetia	537	Та-Ва	227.3843	Sri hunti chetia S/o Indeswar Chetia	2	OPEN LAND	OBC
347	RHS	Sunpura Habigaon	11	Fong	886.1295	Mohan Das	0	СОММ	SC
348	RHS	Sunpura Habigaon				Mohendra Handique		СОММ	OBC
349	RHS	Sunpura Habigaon	15	Fong	531.0193	Subha Handique	11	COMM + BW	OBC
350	RHS	Sunpura Habigaon				Dambaru Handique		OPEN LAND + BW	OBC



Sl. No.	Side	Village name as per LAP	Daag No.	Land use Type	Affected Area	Name of Owner	Subordinate TH	Use	Social Category
351	RHS	Sunpura Habigaon				Utpal Handique		СОММ	OBC
352	RHS	Sunpura Habigaon	21	Ba-al	908.3972	Minakanta Mech	4	OPEN LAND + BW	OBC
353	RHS	Sunpura Habigaon			339.0706	Dipit Mech		OPEN LAND + BW	GEN
354	RHS	Sunpura Habigaon				Bibekananda Kachari		OPEN LAND + BW	ST
355	RHS	Sunpura Habigaon	26	Ta-ba		Puneshwar Mech	0	OPEN LAND + BW	ST
356	RHS	Sunpura Habigaon				Anil Mech		OPEN LAND + BW	ST
357	RHS	Sunpura Habigaon]			Rajen Mech		COMM + BW	OBC
358	RHS	Sunpura Habigaon				Anjana Mech		OPEN LAND + BW	OBC
359	RHS	Sunpura Habigaon		Ba-al		Ranjan Borah	1	OPEN LAND + BW	OBC
360	RHS	Sunpura Habigaon	124		256.2753	Sunil Mech		OPEN LAND + BW	ST
361	RHS	Sunpura Habigaon				Pinky Gogoi Mech		OPEN LAND + BW	GEN
362	RHS	Sunpura Habigaon	125	Ba-al	482.8893	Niranjan Mech	4	OPEN LAND + BW	OBC
363	RHS	Sunpura Habigaon				Susil Dihingia		СОММ	OBC
364	RHS	Sunpura Habigaon	No Jones	NA	200 0227	Aroti Mech	NA	OPEN LAND + BW	OBC
365	RHS	Sunpura Habigaon	No dag no.	NA	389.8327	Aroti Mech	NA	OPEN LAND + BW	GEN
366	RHS	Sunpura Habigaon				Subhaschandra Mech	0	OPEN LAND + BW	ST
367	RHS	Sunpura Habigaon	127	Ba-al	786.4199	Ritu Mech		OPEN LAND + BW	OBC
368	RHS	Sunpura Habigaon				Bhajwati Mech		OPEN LAND + BW	ST



Sl. No.	Side	Village name as per LAP	Daag No.	Land use Type	Affected Area	Name of Owner	Subordinate TH	Use	Social Category
369	RHS	Sunpura Habigaon				Jayanta Mech		СОММ	OBC
370	RHS	Sunpura Habigaon				Mustakim Ali		СОММ	GEN
371	RHS	Sunpura Habigaon				Pranjal Handique		OPEN LAND + BW	OBC
372	RHS	Sunpura Habigaon	129	Ta-ba	1760.1309	Sarala Mech	0	OPEN LAND + BW	ST
373	RHS	Sunpura Habigaon				Lt. Anil Mech		OPEN LAND + BW	ST
374	RHS	Sunpura Habigaon				Lokshi Mech		OPEN LAND + BW	ST
375	RHS	Sunpura Habigaon				Puna Mech		OPEN LAND + BW	ST
376	RHS	Sunpura Habigaon	No dag no.	NA	2302.8584	Naren Mech	NA	СОММ	ST
377	RHS	Sunpura Habigaon				Amulya Gogoi		RESI + BW	OBC
378	RHS	Sunpura Habigaon				Lakhinath Mech		СОММ	OBC
379	RHS	Sunpura Habigaon				SIRAJUDDIN AHMED		COMM + BW	GEN
380	RHS	Sunpura Habigaon	166	Da-ja	776.1496	RIYAJUDDIN AHMED	6	OPEN LAND + BW	GEN
381	RHS	Sunpura Habigaon				Abidur Rahman Hazarika		COMM + SHED + BW	OBC
382	RHS	Sunpura Habigaon	- 165	Bari	537.136	ABDUL ALI	NA	COMM + BW	GEN
383	RHS	Sunpura Habigaon	105	Bari	537.130	SAFIK ALI	NA	COMM + BW	GEN
384	RHS	Sunpura Habigaon	164	Ta-ba	225.5519	Samsul Hussain	6	OPEN LAND + BW	OBC
385	RHS	Sunpura Habigaon				AJIJUR HUSSAIN		COMM + BW	GEN
386	RHS	Sunpura Habigaon	- 381	Ba-sa	359.9789	Imamul Hussain	0	СОММ	GEN
387	RHS	Sunpura Habigaon	301	Da-sa	557.7/09	Imad Ali	0	OPEN LAND	GEN
388	RHS	Sunpura Habigaon	- 171	Bari	1872.2365	Abidur Rahman/ Hazarika	- 9	RESI	GEN
389	RHS	Sunpura Habigaon	1/1	Dall	1072.2303	IFTARUL HUSSAIN HAZARIKA	,	СОММ	GEN

FORTRESS



SI. No.	Side	Village name as per LAP	Daag No.	Land use Type	Affected Area	Name of Owner	Subordinate TH	Use	Social Category
390	RHS	Sunpura Habigaon				IFTARUL HUSSAIN HAZARIKA		СОММ	GEN
391	RHS	Sunpura Habigaon	215	Ta-ba	570.5127	SYED ABDUL RAKIM	4	СОММ	GEN
392	RHS	Sunpura Habigaon				YOGADA HANDIQUE		COMM + BW	OBC
393	RHS	Sunpura Habigaon	217	Bari	1092.8758	LT. ISMAIL ALI	0	RESI CUM COMM	GEN
394	RHS	Sunpura Habigaon	217	Dall	1092.0730	SUJINA BEGUM	0	RESI	GEN
395	RHS	Sunpura Habigaon				ABIDUR RAHMAN		RESI CUM COMM	GEN
396	RHS	Sunpura Habigaon	237	Fong	586.6299	LT. GULAPJAN HAZARIKA	1	OPEN LAND	GEN
397	RHS	Sunpura Habigaon				LT. GULAP HAZARIKA		OPEN LAND	GEN
398	RHS	Sunpura Habigaon	221	Ta-ba	147.1142	BADIYAT HAZARIKA	0	OPEN LAND	GEN
399	RHS	Sunpura Habigaon				SAFIKUL HAZARIKA		СОММ	GEN
400	RHS	Sunpura Habigaon	8	Fong	422.2927	Manik Borgohain, S/O Lt. Gouri	4	OPEN LAND	GEN
401	RHS	Sunpura Habigaon	NO.DAG NO.	NA	107.8868	Unknown Name	NA	OPEN LAND	-
402	RHS	Sunpura Habigaon	NO.DAG NO.	NA	169.2816	Unknown Name	NA	OPEN LAND	-
403	RHS	Sunpura Habigaon	NO.DAG NO.	NA	5834.688	Unknown Name	NA	OPEN LAND	-
404	RHS	Sunpura Habigaon	13	Bari	1395.0066	Sri Deepak Kumar Singh S/o Lt Monivodro	10	OPEN LAND	GEN
405	RHS	Sunpura Habigaon	No.Convt.No	NA	32.5489	Unknown Name	NA	OPEN LAND	-
406	RHS	Sunpura Habigaon	No.Convt.No	NA	45.9281	Unknown Name	NA	OPEN LAND	-
407	RHS	Sunpura Habigaon	24	Ba-Al	261.6729	Shri Manik Chandra Gogoi , (S/o Surendra	0	OPEN LAND	GEN
408	RHS	Sunpura Habigaon	27	Та-Ва	183.9413	Sri Dibya Gohain Gogoi w/o Muhichandra	1	OPEN LAND	GEN
409	RHS	Sunpura Habigaon	NO.DAG NO.	NA	63.9065	Unknown Name	NA	OPEN LAND	-
410	RHS	Sunpura Habigaon	249	Та-Ва	58.7298	Sri Bindaban Gogoi S/o Lombudhar	1	OPEN LAND	GEN



Sl. No.	Side	Village name as per LAP	Daag No.	Land use Type	Affected Area	Name of Owner	Subordinate TH	Use	Social Category
411	RHS	Sunpura Habigaon	250	Ta-Ba	194.2178	Smt Swarnalata Gogoi W/o Lt Ballav gogoi	2	OPEN LAND	GEN
412	RHS	Sunpura Habigaon	253	Та-Ва	194.2178) Sri Lambodar Gogoi , (S/o Hemeshwar)	0	OPEN LAND	GEN
413	RHS	Sunpura Habigaon	128	Ba-Al	419.3705	Mr. Priyadhar Kashari	1	OPEN LAND	OBC
414	RHS	Sunpura Habigaon	137	Sa-Tali	572.3899	Shri Ram Pati Bagti , S/o Lt Mahendra	0	OPEN LAND	OBC
415	RHS	Sunpura Habigaon	138	Sa-Tali	1769.1293	Mr. Son Gohain , (Father Teleka)	3	OPEN LAND	OBC
416	RHS	Sunpura Habigaon	383	Ta- Bari	223.6011	Allam Ali, S/O Lt. Jaan	0	OPEN LAND	GEN
417	RHS	Sunpura Habigaon	394	Bari	218.1095	Sri Chitaram Puri (rameshwar Puri)	2	OPEN LAND	OBC
418	LHS	Jathipatiya Gaon	6	Da-al	45.5133	NABIN ARANCHARA	4	OPEN LAND + BW	OBC
419	LHS	Jathipatiya Gaon	8	Bari	408.9079	PRAFULLA SWARNAKAR	1	OPEN LAND + BW	SC
420	LHS	Jathipatiya Gaon	9	Bari	36.3436	ATUL SWAR NAKAR	1	OPEN LAND + BW	SC
421	LHS	Jathipatiya Gaon				CHANDARAKAML SWARMAKAR		OPEN LAND + BW	SC
422	LHS	Jathipatiya Gaon	10	Bari	1177.302	RUBUL SWARNAKAR	0	OPEN LAND + BW	SC
423	LHS	Jathipatiya Gaon				CHIDANANDA HAZARITA		COMM + BW	SC
424	LHS	Jathipatiya Gaon	43	Bari	101.1334	LT. RATNESHWAR CHANGMAI	8	OPEN LAND + BW	OBC
425	LHS	Jathipatiya Gaon	173	Bari	360.5954	BIREN HANDIQUE	9	OPEN LAND + BW	OBC
426	LHS	Jathipatiya Gaon	1/3	Dari	300.3934	LT JALIRAM HANDIQUR	7	OPEN LAND + BW	OBC
427	LHS	Jathipatiya Gaon	175	Ba-sa	228.229	BIREN HANDIQUE	10	OPEN LAND + BW	OBC



SI. No.	Side	Village name as per LAP	Daag No.	Land use Type	Affected Area	Name of Owner	Subordinate TH	Use	Social Category
428	LHS	Jathipatiya Gaon	191	Bari	128.9944	Bholanath Konwar	5	OPEN LAND + BW	OBC
429	LHS	Jathipatiya Gaon				Pradip Gohain		OPEN LAND + BW	OBC
430	LHS	Jathipatiya Gaon	193	Bari	341.9605	Kalpana Changmai	0	СОММ	OBC
431	LHS	Jathipatiya Gaon				Lt. Bhuban Buragohain		OPEN LAND + BW	GEN
432	LHS	Jathipatiya Gaon	225	Da-al	747.155	Rupam Das	7	COMM + BW	OBC
433	LHS	Jathipatiya Gaon	269	Bari	130.6777	Ranu Dutta	2	OPEN LAND + BW	GEN
434	LHS	Jathipatiya Gaon				Ratul Konwar		СОММ	OBC
435	LHS	Jathipatiya Gaon	430	Fong	2374.518	Prakash Bortakur	0	СОММ	GEN
436	LHS	Jathipatiya Gaon				Ranjit Kalita		COMM + BW	OBC
437	LHS	Jathipatiya Gaon				Madhujya Bora		СОММ	OBC
438	LHS	Jathipatiya Gaon	439	Bari	814.0959	Kabita Bora	2	OPEN LAND + BW	OBC
439	LHS	Jathipatiya Gaon	438	Bari	328.7245	Dharmeshwar Bora	- 3	СОММ	GEN
440	LHS	Jathipatiya Gaon	430	Dall	526.7245	Uttam Bora	5	СОММ	OBC
441	LHS	Jathipatiya Gaon				Khagen Borah		OPEN LAND + BW	OBC
442	LHS	Jathipatiya Gaon	739	Bari	171.816	Khagen Borah	4	OPEN LAND + BW	OBC
443	LHS	Jathipatiya Gaon				Sonmai Borah		СОММ	OBC
444	LHS	Jathipatiya Gaon	479	Ba-al	341.6706	Jagat Borah	7	OPEN LAND + BW	OBC
445	LHS	Jathipatiya Gaon	480	Bari	165.903	Thaneswar Gogoi	0	OPEN LAND + BW	GEN
446	LHS	Jathipatiya Gaon	481	Ba-al	256.6923	Bharati Gogoi	10	OPEN LAND + BW	OBC
447	LHS	Jathipatiya Gaon	516	Da-sa	198.2112	Ranjit Chelia	3	COMM + BW	OBC



SI. No.	Side	Village name as per LAP	Daag No.	Land use Type	Affected Area	Name of Owner	Subordinate TH	Use	Social Category
448	LHS	Jathipatiya Gaon	47	Bari	27.5794	Sri Bangshidhar Neog S/o Lt Hemchandra	6	OPEN LAND	OBC
449	LHS	Jathipatiya Gaon	46	Bari	136.6255	Smt Podumi Neog W/o Lt Sandi	8	OPEN LAND	OBC
450	LHS	Jathipatiya Gaon	No.Convt.No.	NA	108.7365	Unknown Name	NA	OPEN LAND	-
451	LHS	Jathipatiya Gaon	NO.DAG.No.	NA	173.6904	Unknown Name	NA	OPEN LAND	-
452	LHS	Jathipatiya Gaon	52	Bari	258.861	Sri Dilip Boruah S/o Lt Luknath Boruah	1	OPEN LAND	GEN
453	LHS	Jathipatiya Gaon	177	Ta-Ba	90.9826	Sri Nilambor Gogoi S/o Benudhar	5	OPEN LAND	GEN
454	LHS	Jathipatiya Gaon	176	Ta-Ba	271.0775	Sri Nilambor Gogoi S/o Benudhar	5	OPEN LAND	GEN
455	LHS	Jathipatiya Gaon	673	Ba-Al	17.8616	Sri jugeswar Changmai S/O Lt Rongaimuri	10	OPEN LAND	OBC
456	LHS	Jathipatiya Gaon	190	Ta-Ba	72.6944	Sri Luknath Boruah S/o Akon	1	OPEN LAND	GEN
457	LHS	Jathipatiya Gaon	657	Ba-Al	192.0725	Sri jugeswar Changmai S/O Lt Rongaimuri	10	OPEN LAND	OBC
458	LHS	Jathipatiya Gaon	192	Bari	10.5057	Uma Boruah S/o Fonidhar	14	OPEN LAND	GEN
459	LHS	Jathipatiya Gaon	224	Ba-Al	82.3393	Anil Boruah S/O Lt Priyaram	0	OPEN LAND	OBC
460	LHS	Jathipatiya Gaon	596	Da-Al	144.8458	Sri Gulap Chutia S/o Lt Noga	3	OPEN LAND	OBC
461	LHS	Jathipatiya Gaon	717	Ba-Al	100.9616	Sri Indeswar Boruah S/o Lt Jageswar Boruah	2	OPEN LAND	GEN
462	LHS	Jathipatiya Gaon	748	Ba-AL	81.0638	Sri Bharat Gogoi S/o Lt Punaram	2	OPEN LAND	GEN
463	LHS	Jathipatiya Gaon	441	Bari	351.1179	Sri Rupeswar chutia s/o Lt Hunai	0	OPEN LAND	OBC
464	LHS	Jathipatiya Gaon	442	Bari	258.5502	Sri Kameswar Chutia S/O Lt Dutiram	2	OPEN LAND	OBC



SI. No.	Side	Village name as per LAP	Daag No.	Land use Type	Affected Area	Name of Owner	Subordinate TH	Use	Social Category
465	LHS	Jathipatiya Gaon	443	Bari	277.4047	Sri Durgeswar S/o Lt Priyaram	5	OPEN LAND	GEN
466	LHS	Jathipatiya Gaon	444	Bari	392.3214	Sri Horumoina Chutia S/o Lt Kandu	6	OPEN LAND	OBC
467	LHS	Jathipatiya Gaon	445	Bari	296.0561	Sri Prasanta S/O Rupeswar	3	OPEN LAND	GEN
468	LHS	Jathipatiya Gaon	735	Bari	96.368	Sri Bharat Gogoi S/o Lt Punaram	2	OPEN LAND	GEN
469	LHS	Jathipatiya Gaon	447	Fong	193.4271	Sri Harikanta Chutia S/o Lt Kalia	4	OPEN LAND	OBC
470	LHS	Jathipatiya Gaon	478	Ba-Al	563.6591	Smt Muhinibala Chutia (Lt Budheswar Chutia)	9	OPEN LAND	OBC
471	LHS	Jathipatiya Gaon	485	Bari	155.547	Nobin Ch. Das, S/o Lt. Gunaram	0	OPEN LAND	GEN
472	LHS	Jathipatiya Gaon	484	Bari	165.9767	Phuleswar Das, S/o Lt. Malbhog,	3	OPEN LAND	GEN
473	LHS	Jathipatiya Gaon	508	Ta-Ba	349.4521	Sri Trailukya Chutia S/o Lt Bhola Chutia	2	OPEN LAND	OBC
474	LHS	Jathipatiya Gaon	509	Ta-Ba	241.0555	Sri Gubin Chutia S/O Lt Gubindra	1	OPEN LAND	OBC
475	LHS	Jathipatiya Gaon	512	Bari	680.8605	Sri Rameswar S/o Lt Montan	3	OPEN LAND	GEN
476	LHS	Jathipatiya Gaon	513	Ta-Ba	240.0347	Sri Rameswar S/o Lt Montan	3	OPEN LAND	GEN
477	LHS	Jathipatiya Gaon	517	Bari	78.1472	Sri Rameswar S/o Lt Montan	3	OPEN LAND	GEN
478	LHS	Jathipatiya Gaon	518	Bari	42.3942	Sri Padma S/o Lt Bomnath	1	OPEN LAND	GEN
479	LHS	Jathipatiya Gaon	NO.DAG.No.	NA	21.798	Unknown Name	NA	OPEN LAND	-
480	LHS	Jathipatiya Gaon	521	Fong	39.6535	Sri Moheswar S/o Lt Dhanbar	8	OPEN LAND	GEN
481	LHS	Jathipatiya Gaon	NO.DAG.No.	NA	49.014	Unknown Name	NA	OPEN LAND	-



Sl. No.	Side	Village name as per LAP	Daag No.	Land use Type	Affected Area	Name of Owner	Subordinate TH	Use	Social Category
482	LHS	Sonpura Gohain gaon	423	Bari	180.9776	Arun Boragohain, S/o lt. Hemakanta , 5 others	5	OPEN LAND	GEN
483	LHS	Sonpura Gohain gaon	421	Ba-Sa	373.6653	Rajani Kanta Bora, S/o Lt Balikanta	0	OPEN LAND	SC
484	LHS	Sonpura Gohain gaon	422	Bari	304.0024	Pitambar, S/o lt. Meghnath, 82 others	82	OPEN LAND	SC
485	LHS	Sonpura Gohain gaon	NO.DAG.No.	NA	191.6235	Unknown Name	NA	OPEN LAND	-
486	LHS	Sonpura Gohain gaon	431	Ba-Sa	96.9625	Triduliya Nath Bora, S/o, Khokhidhar	0	OPEN LAND	SC
487	LHS	Sonpura Gohain gaon	NO.DAG.No.	NA	24.8859	Unknown Name	NA	OPEN LAND	-
488	LHS	Sonpura Gohain gaon	432	Bari	627.978	Dulal Bora, S/o Lt. Umananda, 82 Others	82	OPEN LAND	SC
489	LHS	Borkola garh				Allauddin Ahmed		СОММ	OBC
490	LHS	Borkola garh	455	Be-thai	136.1893	JANMONI PHUKON	0	СОММ	GEN
491	LHS	Borkola garh				BIJU PHUKAN		СОММ	GEN
492	LHS	Borkola garh	557	Bari	8.2038	BASUDEV SINGH	NA	СОММ	OBC
493	LHS	Borkola garh	1168	Ta-ba	26.763	BUDHIN KUMAR GOGOI	0	SHED	GEN
494	LHS	Borkola garh	1100	I d-Da	20.703	PUNA PHUKON	0	SHED	OBC
495	LHS	Borkola garh	805	Ta-ba	11.9337	Sarif Ali	22	СОММ	GEN
496	LHS	Borkola garh	805	1 a-Da	11.9557	Jiban Chitrakar	22	СОММ	OBC
497	LHS	Borkola garh	NO.DAG.No.	NA	615.4685	Unknown Name	NA	OPEN LAND	-
498	LHS	Borkola garh	26	Fong	89.9816	Chandra Gogoi, S/o Mularam Gogoi	0	OPEN LAND	GEN
499	RHS	Borduwar Mukh				BABULAL MECH		OPEN LAND + BW	OBC
500	RHS	Borduwar Mukh	14	Resi	134.1327	PITAMBAR SINGHATWAR	0	COMM + BW	OBC
501	RHS	Borduwar Mukh				HIMA BORGOHAIN		СОММ	OBC
502	RHS	Borduwar Mukh	21	Deri	66.3798	MINTU BORUAH	7	SHED	OBC
503	RHS	Borduwar Mukh	21	Bari	00.3798	LT.LAKHI GOGOI	/	СОММ	OBC



Sl. No.	Side	Village name as per LAP	Daag No.	Land use Type	Affected Area	Name of Owner	Subordinate TH	Use	Social Category
504	RHS	Borduwar Mukh	4	Bari	38.7352	Mrs. Renu Kumbhakar W/o (Mr. Naren Kumbhakar)	2	OPEN LAND	GEN
505	RHS	Borduwar Mukh	15	RESI	147.0632	Narayan Sing, S/o late purna Sing	3	OPEN LAND	GEN
506	RHS	Borduwar Mukh	16	Bari	36.6519	Shri Shivnarayan Singh , (Father Puran)	0	OPEN LAND	GEN
507	RHS	Borduwar Mukh	17	RESI	219.8895	Jiten Ghatuwar, S/o Lt. Lakhinaray Ghatuwar	5	OPEN LAND	GEN
508	RHS	Borduwar Mukh	No dag no.	NA	293.3451	Unknown Name	NA	OPEN LAND	-
509	RHS	Borduwar Mukh	65	Fong	61.1624	Sri Kalyan Mohar S/o Suson Mohar	0	OPEN LAND	ST
510	RHS	Pahuchungi Deodhai	120	Bari	131.3262	Md. Alish Ali	NA	RESI CUM COMM	GEN
511	RHS	Pahuchungi Deodhai				Abeda Begum		SHED	GEN
512	RHS	Pahuchungi Deodhai	124	Ta-ba	158.7224	Md. Abdul Hanan Borboruah	7	СОММ	GEN
513	RHS	Pahuchungi Deodhai				Maajumuddin Borboruah		RESI	GEN
514	RHS	Pahuchungi Deodhai	125	NA	134.4847	Suren Sharma Majindra	NA	СОММ	OBC
515	RHS	Pahuchungi Deodhai	126	Bari	119.3755	Babita Begum	6	СОММ	GEN
516	RHS	Pahuchungi Deodhai	120	Dall	119.3733	Nargish Begum	0	СОММ	GEN
517	RHS	Pahuchungi Deodhai				BINOD HARLALKA (AGARWAL)		RESI CUM COMM	OBC
518	RHS	Pahuchungi Deodhai				Lt. Hariprasad Agarwala		RESI	GEN
519	RHS	Pahuchungi Deodhai	273	Resi	121.5037	Lt. Hariprasad Agarwalla	1	СОММ	GEN
520	RHS	Pahuchungi Deodhai				Lt. Hariprasad Agarwalla		OPEN LAND	GEN
521	RHS	Pahuchungi Deodhai				Tilak Agarwalla		RESI	GEN



SI. No.	Side	Village name as per LAP	Daag No.	Land use Type	Affected Area	Name of Owner	Subordinate TH	Use	Social Category
522	RHS	Pahuchungi Deodhai				Lt. Hariprasad Agarwalla		OPEN LAND	GEN
523	RHS	Pahuchungi Deodhai	No dag no.	NA	23.784	Lt. Moniram Mohan	NA	OPEN LAND + BW	OBC
524	RHS	Pahuchungi Deodhai				Abul Hussain		RESI + BW	GEN
525	RHS	Pahuchungi Deodhai	No dag no.	NA	54.4567	Hamidur Rahman	NA	RESI CUM COMM + BW	GEN
526	RHS	Pahuchungi Deodhai	277	Resi	239.212	Isfakul Hussain	0	RESI + BW	GEN
527	RHS	Pahuchungi Deodhai	277	Kesi	239.212	Isfakul Hussain	0	RESI + BW	GEN
528	RHS	Pahuchungi Deodhai				HAHENDRA GOGOI		СОММ	OBC
529	RHS	Pahuchungi Deodhai				AJOY BORAH	-	СОММ	OBC
530	RHS	Pahuchungi Deodhai				Biren Tanti		RESI CUM COMM	GEN
531	RHS	Pahuchungi Deodhai	282	Resi	1055.6875	Diganta Jyoti Borah	22	OPEN LAND + BW	OBC
532	RHS	Pahuchungi Deodhai				Mohmed Haque		OPEN LAND + BW	GEN
533	RHS	Pahuchungi Deodhai				Hussain Ali		OPEN LAND	GEN
534	RHS	Pahuchungi Deodhai				Ranjit gogoi		COMM + BW	OBC
535	RHS	Pahuchungi Deodhai	283	Resi	200.2515	Abhijit gogoi	0	СОММ	OBC
536	RHS	Pahuchungi Deodhai	283	Kesi	200.2515	Bhuden Saikia	0	OPEN LAND	OBC
537	RHS	Pahuchungi Deodhai				ranjit gogoi		СОММ	OBC
538	RHS	Pahuchungi Deodhai	- 285	RESI	647.4018	AJOY CHETIA	- 13	OPEN LAND + BW	OBC
539	RHS	Pahuchungi Deodhai	285	KESI	047.4018	LT PROFULLA KUMAR DOWARAH	13	RESI CUM COMM	OBC
540	RHS	Pahuchungi Deodhai	5	Bari	389.8118	Mrs. Jayanti Gogoi W/o Lt Akonman Gogoi	5	OPEN LAND	GEN
541	RHS	Pahuchungi Deodhai	11	NA	147.3097	No Record Found	NA	OPEN LAND	-
542	RHS	Pahuchungi Deodhai	36	NA	308.7417	No Record Found	NA	OPEN LAND	-



SI. No.	Side	Village name as per LAP	Daag No.	Land use Type	Affected Area	Name of Owner	Subordinate TH	Use	Social Category
543	RHS	Pahuchungi Deodhai	44	AGRL	125.1431	Schidor Rohman, S/O Late Habibur Rohman	0	OPEN LAND	GEN
544	RHS	Pahuchungi Deodhai	45	AGRL	73.6504	Mustafijur Rohman, S/O Late Schidur Rohman	2	OPEN LAND	GEN
545	RHS	Pahuchungi Deodhai	46	RESI	157.1444	Schidur Rohman, S/O Late Habidur Rohman	5	OPEN LAND	GEN
546	RHS	Pahuchungi Deodhai	47	RESI	255.7624	Nofij Ahmed, S/O Late Wahid Ahmed	0	OPEN LAND	OBC
547	RHS	Pahuchungi Deodhai	109	AGRL	332.2863	Kamal Uddin, S/O Late Bosirotdin	12	OPEN LAND	OBC
548	RHS	Pahuchungi Deodhai	114	Та-Ва	8.6539	Sri Hiren Gohain S/o Lt Buparam	0	OPEN LAND	OBC
549	RHS	Pahuchungi Deodhai	123	Та-Ва	435.2565	Sri Bipul Gogoi S/o Tipeswar	0	OPEN LAND	GEN
550	RHS	Pahuchungi Deodhai	272	RESI	59.2027	Nasiram K sinide	0	OPEN LAND	GEN
551	RHS	Pahuchungi Deodhai	274	RESI	69.0788	Faizuddin, S/O Late Abdul	9	OPEN LAND	GEN
552	RHS	Pahuchungi Deodhai	NO.DAG NO.	Bari	52.7384	Isfakul Hussain S/o Mohmmad Hussain	0	OPEN LAND	OBC
553	RHS	Pahuchungi Deodhai	278	RESI	303.1159	Smt.Patasidevi Kansiria. W/O Haribosk	10	OPEN LAND	OBC
554	RHS	Pahuchungi Deodhai	279	RESI	230.6701	Horibokot Agarwala S/O Late Hiranada Agarwala	7	OPEN LAND	GEN
555	RHS	Pahuchungi Deodhai	280	RESI	128.641	Konthiram Bora S/O Late Kamaluswar Bora	1	OPEN LAND	SC
556	RHS	Pahuchungi Deodhai	281	RESI	423.9489	Shyamlal Agarwal, S/O Late Horiboks Agarwal	7	OPEN LAND	GEN
557	RHS	Pahuchungi Deodhai	284	RESI	525.3124	Podeswar Bosa, S/O Late Sitaram Bosa	0	OPEN LAND	SC
558	LHS	Ramu gaon	308	Bari	86.5854	Buddheshwar Dubara	0	OPEN LAND + BW	OBC



SI. No.	Side	Village name as per LAP	Daag No.	Land use Type	Affected Area	Name of Owner	Subordinate TH	Use	Social Category
559	LHS	Ramu gaon				Naba Borgohain		RESI CUM COMM	OBC
560	LHS	Ramu gaon				Anupama Borgohain		СОММ	OBC
561	LHS	Ramu gaon				Ananta Borgohain		СОММ	OBC
562	LHS	Ramu gaon	307	Ta-ba	186.5255	Manik Borgohain	1	RESI + BW	OBC
563	LHS	Ramu gaon				Bakhonti Borgohain		СОММ	OBC
564	LHS	Ramu gaon				Basanti Borgohain		СОММ	OBC
565	LHS	Ramu gaon	314	Bha-ba	122.7132	Sushil Phukon	3	СОММ	OBC
566	LHS	Ramu gaon	514	Dila-Da	122./132	Ashrumaya Sarma	3	SHED + BW	GEN
567	LHS	Ramu gaon	315	Bha-ba	71.8451	Rubuluddin Borboruah	0	СОММ	GEN
568	LHS	Ramu gaon	515	Dila-Da	/1.8451	Rubuluddin Borboruah	0	СОММ	GEN
569	LHS	Ramu gaon				Allauddin Borboruah		OPEN LAND + BW	GEN
570	LHS	Ramu gaon	320	Fong	52.8681	Allauddin Borboruah	- 4	COMM + BW	GEN
571	LHS	Ramu gaon	320	Fong	52.8081	Md. Sonfar Borboruah	4	RESI CUM COMM	GEN
572	LHS	Ramu gaon				Ahsimidin Borboruah		СОММ	GEN
573	LHS	Ramu gaon				Md. Ashad Ullah		СОММ	GEN
574	LHS	Ramu gaon	318	Bari	60.3126	Md. Ashad Ullah	0	СОММ	GEN
575	LHS	Ramu gaon	510	Dall	00.3120	Ashadullah	0	СОММ	OBC
576	LHS	Ramu gaon				Ashadullah		СОММ	GEN
577	LHS	Ramu gaon				Bapan Deb		СОММ	OBC
578	LHS	Ramu gaon	319	Be-thai	55.7421	Phani Deb	0	СОММ	GEN
579	LHS	Ramu gaon				Lt. B.L. Agarwalla		СОММ	GEN
580	LHS	Ramu gaon				Nekibul Haque		СОММ	GEN
581	LHS	Ramu gaon	(00	Dathai	70 50(2	Nekibul Haque		СОММ	OBC
582	LHS	Ramu gaon	608	Be-thai	795963	Nekibul Haque	3	COMM + BW	GEN
583	LHS	Ramu gaon				Nekibul Haque		СОММ	GEN



Sl. No.	Side	Village name as per LAP	Daag No.	Land use Type	Affected Area	Name of Owner	Subordinate TH	Use	Social Category
584	LHS	Ramu gaon				Tulan Konwar		SHED + BW	OBC
585	LHS	Ramu gaon				Md. Mokbul Hussain		RESI CUM COMM + BW	GEN
586	LHS	Ramu gaon	609	Bha-ba	284.0976	Lt. Ayub Ali	7	RESI + BW	GEN
587	LHS	Ramu gaon				Lt. Ayub Ali		RESI CUM COMM + BW	GEN
588	LHS	Ramu gaon				Lt. Sitaram Beria		СОММ	GEN
589	LHS	Ramu gaon				Najirul Hussain		COMM + BW	GEN
590	LHS	Ramu gaon	610	Bha-ba	198.9288	Najirul Hussain	- 1	OPEN LAND + BW	GEN
591	LHS	Ramu gaon	010	Dila-Da	190.9200	Lt. Abdul Haque		RESI	GEN
592	LHS	Ramu gaon				Sweet Hoque		OPEN LAND + BW	GEN
593	LHS	Ramu gaon	618	bHA-ba	24.3853	Hanuma Mal Oswal	- 2	RESI + BW	GEN
594	LHS	Ramu gaon	010	DITA-Da	24.3033	Hanuma Mal Oswal	2	COMM + BW	GEN
595	LHS	Ramu gaon	860	Da-aa	281.6791	Lt. Premedhar Gogoi	- 4	OPEN LAND + BW	OBC
596	LHS	Ramu gaon	000	Da-aa	201.0791	Lt. Premedhar Gogoi	Ŧ	OPEN LAND + BW	OBC
597	LHS	Ramu gaon				Fatik gogoi		RESI + BW	OBC
598	LHS	Ramu gaon	897	Da-aa	56.2841	Fatik gogoi	2	COMM + SHED + BW	OBC
599	LHS	Ramu gaon	899	Da-aa	65.1966	Nirmal Lahon	0	RESI + BW	OBC
600	LHS	Ramu gaon	901	Da-aa	183.154	Prabhat Rajkoowar	0	COMM + BW	OBC
601	LHS	Ramu gaon	900	Da-aa	235.0766	AHIDUR RAHMAN	- 0	OPEN LAND + BW	GEN
602	LHS	Ramu gaon	900	Da-aa	233.0700	Sehidur Rohman	0	OPEN LAND + BW	GEN
603	LHS	Ramu gaon	908	Ta-ba	80.1373	Najarul Islam	0	OPEN LAND + BW	GEN



SI. No.	Side	Village name as per LAP	Daag No.	Land use Type	Affected Area	Name of Owner	Subordinate TH	Use	Social Category
604	LHS	Ramu gaon				Najarul Islam		OPEN LAND + BW	GEN
605	LHS	Ramu gaon				Naimul Islam		OPEN LAND + BW	GEN
606	LHS	Ramu gaon]			Nurul Samaul Islam		COMM + BW	GEN
607	LHS	Ramu gaon				Nurul Samaul Islam		OPEN LAND + BW	GEN
608	LHS	Ramu gaon				Aabidul Islam		OPEN LAND + BW	GEN
609	LHS	Ramu gaon				Bhadeswar Gogoi		OPEN LAND + BW	OBC
610	LHS	Ramu gaon	911	Ba-aa	124.9416	Bhadeswar Gogoi	0	СОММ	OBC
611	LHS	Ramu gaon				Krishna Saikia		СОММ	OBC
612	LHS	Ramu gaon				Krishna Saikia		СОММ	OBC
613	LHS	Ramu gaon				NAZIRUL ALI		OPEN LAND + BW	GEN
614	LHS	Ramu gaon	907	Ta-ba	206.1882	Azizur Rohman	0	СОММ	GEN
615	LHS	Ramu gaon				Lt. Sofiul Hussain		СОММ	GEN
616	LHS	Ramu gaon				Lt. Khadimul Hussain		СОММ	GEN
617	LHS	Ramu gaon				Sweet Ali		COMM + BW	GEN
618	LHS	Ramu gaon				NAZIM ALI		OPEN LAND + BW	GEN
619	LHS	Ramu gaon	909	Ta-ba	51.7188	Abdul Ajij	0	SHED + BW	GEN
620	LHS	Ramu gaon	909	I d-Da	51.7100	Nitill Hussain	- 0	OPEN LAND + BW	GEN
621	LHS	Ramu gaon				Lt. Chiraj Ali		СОММ	GEN
622	LHS	Ramu gaon				Lt. Chiraj Ali		СОММ	GEN
623	LHS	Ramu gaon	931	Da-aa	282.4735	LATE IMRAN ALI	0	OPEN LAND + BW	GEN
624	LHS	Ramu gaon				Late Imran Ali		RESI	GEN



Sl. No.	Side	Village name as per LAP	Daag No.	Land use Type	Affected Area	Name of Owner	Subordinate TH	Use	Social Category
625	LHS	Ramu gaon	-			AANOBAR HUCHEIN AND BABUL HUCHEIN		OPEN LAND + BW	GEN
626	LHS	Ramu gaon				AANOBAR HUCHEIN AND BABUL HUCHEIN		СОММ	GEN
627	LHS	Ramu gaon				AANOBAR HUCHEIN AND BABUL HUCHEIN		OPEN LAND + BW	GEN
628	LHS	Ramu gaon				AZAD ALI		OPEN LAND + BW	GEN
629	LHS	Ramu gaon	932	Bari	196.0273	SANJIB BORGOHAI	0	OPEN LAND + BW	OBC
630	LHS	Ramu gaon	933	Ta-ba	54.0639	LT. UNION NISHA	4	OPEN LAND + BW	GEN
631	LHS	Ramu gaon				MD MOTIUR ROHMAN		OPEN LAND + BW	SC
632	LHS	Ramu gaon				NAJIMUDDIN AHMED		OPEN LAND + BW	GEN
633	LHS	Ramu gaon	934	Ta-ba	187.9974	RUNU ALI	7	OPEN LAND + BW	GEN
634	LHS	Ramu gaon				RUNU ALI		OPEN LAND + BW	GEN
635	LHS	Ramu gaon				RUNU ALI		COMM + BW	GEN
636	LHS	Ramu gaon	935	Ta-ba	131.4707	LT. GAKHIMAL BEGUM	1	RESI	GEN
637	LHS	Ramu gaon	937	Ta-ba	150.6552	LT. CHIDANANDA GOGOI	0	OPEN LAND + BW	OBC
638	LHS	Ramu gaon	944	Agri	216.3248	SARIF ALI	1	RESI	GEN
639	LHS	Ramu gaon				LT NURUL HUSSAIN		OPEN LAND + BW	GEN
640	LHS	Ramu gaon	945	Ta-ba	161.9197	LT. NURUL HUSSAIN	0	RESI	GEN
641	LHS	Ramu gaon				LT- NURUL HUSSAIN		RESI CUM COMM + BW	GEN
642	LHS	Ramu gaon	946	Bari	284.8111	MD. RIAZUDDIN AHMED	0	OPEN LAND + BW	GEN



Sl. No.	Side	Village name as per LAP	Daag No.	Land use Type	Affected Area	Name of Owner	Subordinate TH	Use	Social Category
643	LHS	Ramu gaon				LT. VMION NISHA		OPEN LAND + BW	GEN
644	LHS	Ramu gaon]			BUBUL HUSSAIN		SHED	GEN
645	LHS	Ramu gaon				MUKUL HUSSAIN		COMM + SHED	GEN
646	LHS	Ramu gaon				LT. NURUL HUSSAIN		RESI CUM COMM + SHED	GEN
647	LHS	Ramu gaon				AANALRUL HUCHEIN		СОММ	GEN
648	LHS	Ramu gaon				AANALRUL HUCHEIN		OPEN LAND + BW	GEN
649	LHS	Ramu gaon				LT. NURUL HUSSAIN		OPEN LAND + BW	GEN
650	LHS	Ramu gaon				LT. MAKBUL HUSSAIN		RESI + BW	GEN
651	LHS	Ramu gaon				LT. MAKBUL HUSSAIN		OPEN LAND + BW	GEN
652	LHS	Ramu gaon				SIRAJUL ASSSUAIN		СОММ	GEN
653	LHS	Ramu gaon				AZIJUL HUSSAIN		OPEN LAND + BW	GEN
654	LHS	Ramu gaon				JITEN GOGOI		OPEN LAND + BW	OBC
655	LHS	Ramu gaon	960	Da-aa	728.724	JITEN GOGOI	0	OPEN LAND + BW	OBC
656	LHS	Ramu gaon				NATYA GOGOI		OPEN LAND + BW	OBC
657	LHS	Ramu gaon				SAJIDUR RAHMAN		OPEN LAND + BW	GEN
658	LHS	Ramu gaon	959	hari	440.0204	RATUL ALI	0	RESI + BW	GEN
659	LHS	Ramu gaon	959	bari	448.0304	MD NADIM UDDIN AHMED		RESI + BW	GEN
660	LHS	Ramu gaon				DDHEWAR PHUKAN		СОММ	OBC
661	LHS	Ramu gaon				RABIN SAIKIA		RESI + BW	OBC
662	LHS	Ramu gaon	969	Da-aa	506.2603	LT. KAKHIRAM GOGOI	13	OPEN LAND + BW	OBC

XFORTRESS



SI. No.	Side	Village name as per LAP	Daag No.	Land use Type	Affected Area	Name of Owner	Subordinate TH	Use	Social Category
663	LHS	Ramu gaon				LT. LAKHU GOGOI		RESI + BW	OBC
664	LHS	Ramu gaon				LT JIBAKANTA CHATRAKAR		OPEN LAND + BW	OBC
665	LHS	Ramu gaon				LT. PRADIP PHUKAN		OPEN LAND + BW	OBC
666	LHS	Ramu gaon				UMA KANTA GOGOI		OPEN LAND + BW	OBC
667	LHS	Ramu gaon	306	Ta-Ba	90.3002	Miss Samsun Nahar Begum (Lt kutubuddin Ahmed)	0	OPEN LAND	OBC
668	LHS	Ramu gaon	310	Ta-Ba	247.7951	Sri Uday Buragohain S/O Lt Nilakanta Buragohain	0	OPEN LAND	GEN
669	LHS	Ramu gaon	311	Ta-Ba	167.7455	Smt Joymoti Buragohain S/O Lt Jitendra Nath Buragohain	4	OPEN LAND	GEN
670	LHS	Ramu gaon	312	Ta-Ba	108.2502	Sri Khogeswar Gohain S/o Lt Horunath Gohain	14	OPEN LAND	OBC
671	LHS	Ramu gaon	616	Ba-Ja	27.3672	Smt Bimala Agarwala w/o Lt Satya Narayan Agarwala	6	OPEN LAND	GEN
672	LHS	Ramu gaon	617	Be-Thai	52.8344	Sri Sanjay Asuwal S/o Lt Nimson Asuwal	1	OPEN LAND	OBC
673	LHS	Ramu gaon	619	Bha-Ba	57.4404	Sri Hanumanmol Asuwal	2	OPEN LAND	OBC
674	LHS	Ramu gaon	620	Bari	50.675	Miss Samsun Nahar Begum (Lt kutubuddin Ahmed)	7	OPEN LAND	GEN
675	LHS	Ramu gaon	891	Da-Aa	295.7411	Ramakanta Singh	2	OPEN LAND	GEN
676	LHS	Ramu gaon	894	Da-Aa	31.9144	Benachi Koiri, S/o Narshing Koiri	0	OPEN LAND	SC
677	LHS	Ramu gaon	895	Da-Aa	71.7909	Binud Borah, S/o Baluram Borah.	0	OPEN LAND	ST



SI. No.	Side	Village name as per LAP	Daag No.	Land use Type	Affected Area	Name of Owner	Subordinate TH	Use	Social Category
678	LHS	Ramu gaon	896	Da-Aa	44.1205	Binud Borah, S/o Baluram Borah.	0	OPEN LAND	ST
679	LHS	Ramu gaon	898	Da-Aa	64.7019	Ramrati Koiri, S/o Lt. Mohit Koiri	0	OPEN LAND	SC
680	LHS	Ramu gaon	902	Do-Sa	158.6617	Sekh Edis	13	OPEN LAND	GEN
681	LHS	Ramu gaon	903	Bari	247.0511	Sekh Edis	13	OPEN LAND	GEN
682	LHS	Ramu gaon	904	To-Bari	187.9971	Sekh Edis	13	OPEN LAND	GEN
683	LHS	Ramu gaon	984	Ba-Aa	124.9416	Kekharam Phukon	2	OPEN LAND	GEN
684	LHS	Ramu gaon	995	Da-Aa	102.5779	Girin Gogoi, S/o Durgasaran Gogoi	1	OPEN LAND	GEN
685	LHS	Ramu gaon	936	Da. Cha	135.3494	Samsur Rahman, S/o Sahjamal	4	OPEN LAND	OBC
686	LHS	Ramu gaon	941	Da. Cha	211.5328	Abdul Munaf, S/o Lt. Abdul Rahman	5	OPEN LAND	GEN
687	LHS	Ramu gaon	942	Та-Ва	129.3799	Fijat Uddin	0	OPEN LAND	OBC
688	LHS	Ramu gaon	943	Da-Aa	122.1924	Fijartuddin, S/o Fajiratddin	1	OPEN LAND	OBC
689	LHS	Ramu gaon	947	Bhari	273.5474	Issuf Ali, S/o Eaqub Ali	0	OPEN LAND	OBC
690	RHS	Tipomiya				LT . DULASWAR GOGOI		OPEN LAND + BW	OBC
691	RHS	Tipomiya	1	Resi	357.8356	Lt. Duleswar Gogoi	0	OPEN LAND + BW	OBC
692	RHS	Tipomiya				TARA GOGOI		СОММ	OBC
693	RHS	Tipomiya				Lt. Diluwar Hussain		СОММ	GEN
694	RHS	Tipomiya	7	Resi	336.2394	Lt. Khadimul Hussain	8	RESI + SHED	GEN
695	RHS	Tipomiya				Lt. khadimul Hussain		RESI	GEN
696	RHS	Tipomiya				Siddique Ali		OPEN LAND + BW	GEN
697	RHS	Tipomiya	8	Resi	191.7487	SIDDIQUE ALI	0	COMM + SHED	GEN
698	RHS	Tipomiya				LT MAHAMMAD ALI		OPEN LAND + BW	GEN

FORTRESS



Sl. No.	Side	Village name as per LAP	Daag No.	Land use Type	Affected Area	Name of Owner	Subordinate TH	Use	Social Category
699	RHS	Tipomiya	11	Resi	260.5272	PRASANTA GOGOI	0	СОММ	OBC
700	RHS	Tipomiya				NAZAMAL HUSSAIN		RESI	GEN
701	RHS	Tipomiya				MD.AINUL HAQUE		RESI + BW	GEN
702	RHS	Tipomiya	69	Resi	456.0357	SAZAD ALI	2	RESI	GEN
703	RHS	Tipomiya				L.T ICHRAIL ALI HORGAN		RESI + BW	GEN
704	RHS	Tipomiya	71	Resi	495.7303	BALURAM BAI LUNG AND 3BR	2	COMM + SHED	OBC
705	RHS	Tipomiya		Resi	1012.5407	L.T kesab Bailung		OPEN LAND + BW	OBC
706	RHS	Tipomiya	9			LT KESHAB BAILUNG	5	RESI + SHED + BW	OBC
707	RHS	Tipomiya				DURIOVE PHUKAN		СОММ	OBC
708	RHS	Tipomiya			360.2663	Lt. Suren Bargohain	2	OPEN LAND + BW	OBC
709	RHS	Tipomiya				Lt. Suren Bara Gohain		СОММ	OBC
710	RHS	Tipomiya				SUREN BORGOHAI		OPEN LAND + BW	OBC
711	RHS	Tipomiya	73	Resi		MORAM JYOTI BORGOHAIN		OPEN LAND + BW	OBC
712	RHS	Tipomiya	73	Kesi		BHARDA KANTA BURAGOAIN		COMM + BW	OBC
713	RHS	Tipomiya				KANAK BORGOHAIN		СОММ	OBC
714	RHS	Tipomiya				Bakul Bargohain		RESI CUM COMM + BW	OBC
715	RHS	Tipomiya				RANTU BORGOHAIN		OPEN LAND + BW	OBC
716	RHS	Tipomiya				MAHANANDA PATUR		СОММ	OBC
717	RHS	Tipomiya	70	Resi	341.5474	SHIBANI DEY	0	OPEN LAND + BW	GEN
718	RHS	Tipomiya				Lt. Boluram Bora		СОММ	OBC



Sl. No.	Side	Village name as per LAP	Daag No.	Land use Type	Affected Area	Name of Owner	Subordinate TH	Use	Social Category
719	RHS	Tipomiya				IT SOFIUL HUSSAIN		RESI CUM COMM + BW	GEN
720	RHS	Tipomiya	72	Resi	1410.4348	LT SOFIUL HUSSAIN	2	OPEN LAND	GEN
721	RHS	Tipomiya				SHWAFUL HUSSAIN		RESI + BW	GEN
722	RHS	Tipomiya				TILAK BORAH		OPEN LAND + BW	OBC
723	RHS	Tipomiya	74	Resi	639.8012	BINOD BORGOHAIN	0	OPEN LAND + BW	OBC
724	RHS	Tipomiya	-			LA BOR GOHAIN		СОММ	OBC
725	RHS	Tipomiya				SHRI BHUPEN GOGOI		OPEN LAND	OBC
726	RHS	Tipomiya	75 Resi	631.9945	LT. SALADHAR SAIKIA	0	OPEN LAND + BW	OBC	
727	RHS	Tipomiya	78	Resi	488.4618	PREMA GOGOI	1	СОММ	OBC
728	RHS	Tipomiya	76	Dagi	481.837	NABUL AHMED	0	RESI CUM COMM	GEN
729	RHS	Tipomiya	70	Resi	401.057	LT KARIMUDDI AHMED	0	OPEN LAND + BW	GEN
730	RHS	Tipomiya				LT. SALDHAR SAIKIA		СОММ	OBC
731	RHS	Tipomiya	77	Resi	481.837	LT. CHENIRAM SAIKIA	0	RESI + STORE ROOM + BW	GEN
732	RHS	Tipomiya				JATIN CHANDRA HANDIQUE		RESI + SHED + BW	OBC
733	RHS	Tipomiya				LT. ABIDUB RAHMAN		RESI + BW	GEN
734	RHS	Tipomiya	79	Resi	656.0419	ZAKIRUL ROHMAN	4	RESI CUM COMM	GEN
735	RHS	Tipomiya				MUKTAR RAHMAN ANDY BRO		RESI CUM COMM	GEN
736	RHS	Tipomiya				AFTAR RAHMAN		SHED	GEN
737	RHS	Tipomiya	80	Resi	440.8857	PRAKSH AGWAL	0	СОММ	GEN
738	RHS	Tipomiya	2	Resi	2299.845	MINUDDIN ALI	1	RESI	GEN



SI. No.	Side	Village name as per LAP	Daag No.	Land use Type	Affected Area	Name of Owner	Subordinate TH	Use	Social Category
739	RHS	Tipomiya	4	RESI	329.3417	Sri Bhuban Bora, S/O Late Bogadhar	3	OPEN LAND	ST
740	RHS	Tipomiya	6	RESI	552.4447	Wahidul Hok S/O Abdul Rohim	1	OPEN LAND	OBC
741	RHS	Tipomiya	10	RESI	263.053	Kekha Tipomia, S/O Late Rakheswar	0	OPEN LAND	GEN
742	RHS	Tipomiya	12	RESI	499.6731	Hidheswar Ahom	0	OPEN LAND	OBC
743	RHS	Tipomiya	13	RESI	556.5113	Bonthi Gogoi, S/O Late Hidheswar	3	OPEN LAND	GEN
744	RHS	Tipomiya	15	RESI	237.8063	Pranab Gogoi S/O Jugeswar	0	OPEN LAND	GEN
745	RHS	Tipomiya	81	RESI	277.1406	Durga Prasad Agarwala, S/O late Bajararglal	0	OPEN LAND	GEN
746	RHS	Tipomiya	82	RESI	502.5906	Durgarasad Agarwala, S/O Late Baiararglal	2	OPEN LAND	GEN
747	LHS	Chumoni				MUNIN GOGOI		СОММ	OBC
748	LHS	Chumoni				SIMANTA GOGOI		СОММ	OBC
749	LHS	Chumoni	391	Agri	26.7265	SIMANTA GOGOI	3	СОММ	OBC
750	LHS	Chumoni				MUNIN GOGOI		OPEN LAND + BW	OBC
751	LHS	Chumoni	394	Agri	403.9271	IWNIN CHITRAKAR	0	COMM + BW	OBC
752	LHS	Chumoni	393	Agri	298.5368	Mafjul Hussain, Lt. Mahbat Hussain	0	OPEN LAND	GEN