

Existing Carriageway & Right of Way (RoW)



Sr.	Design C	Chainage	Length	Existing Carri	iageway (Mtr)	Existing RoW		
No.	From	To	(Mtr)	Left	Right	(Mtr)		
1	0+000	0+100	100	-	-	-		
2	0+100	0+200	100	-	-	-		
3	0+200	0+300	100	-	-	-		
4	0+300	0+400	100	-	-	-		
5	0+400	0+500	100	-	-	-		
6	0+500	0+600	100	-	-	-		
7	0+600	0+700	100	-	-	-		
8	0+700	0+800	100	-	-	-		
9	0+800	0+900	100	-	-	-		
10	0+900	1+000	100	-	-	-		
11	1+000	1+100	100	2.7	2.7	10.3		
12	1+100	1+200	100	2.7	2.7	13.2		
13	1+200	1+300	100	2.7	2.7	9.4		
14	1+300	1+400	100	2.7	2.7	11.9		
15	1+400	1+500	100	2.7	2.7	14.4		
16	1+500	1+600	100	2.7	2.7	12		
17	1+600	1+700	100	2.7	2.7	11.7		
18	1+700	1+800	100	2.7	2.7	9.8		
19	1+800	1+900	100	2.7	2.7	9.3		
20	1+900	2+000	100	2.7	2.7	10		
21	2+000	2+100	100	2.7	2.7	10		
22	2+100	2+200	100	2.7	2.7	10.6		
23	2+200	2+300	100	2.7	2.7	11.7		
24	2+300	2+400	100	2.7	2.7	11.3		
25	2+400	2+500	100	2.7	2.7	9.4		
26	2+500	2+600	100	2.7	2.7	10.4		
27	2+600	2+700	100	2.7	2.7	12.5		
28	2+700	2+800	100	2.7	2.7	9.5		
29	2+800	2+900	100	2.7	2.7	18.4		
30	2+900	3+000	100	2.7	2.7	14.6		
31	3+000	3+100	100	2.6	2.6	14.4		
32	3+100	3+200	100	2.6	2.6	13.9		
33	3+200	3+300	100	2.6	2.6	13.4		
34	3+300	3+400	100	2.6	2.6	13.4		
35	3+400	3+500	100	2.5	2.5	14.7		
36	3+500	3+600	100	2.5	2.5	16.3		
37	3+600	3+700	100	2.5	2.5	17		
38	3+700	3+800	100	2.5	2.5	13.1		
39	3+800	3+900	100	2.5	2.5	13.4		
40	3+900	4+000	100	2.5	2.5	14.6		
41	4+000	4+100	100	2.5	2.5	13.7		





Sr.	Design C	Chainage	Length	Existing Carri	ageway (Mtr)	Existing RoW		
No.	From	To	(Mtr)	Left	Right	(Mtr)		
42	4+100	4+200	100	2.5	2.5	12.6		
43	4+200	4+300	100	2.5	2.5	13.7		
44	4+300	4+400	100	-	-	-		
45	4+400	4+500	100	-	-	-		
46	4+500	4+600	100	-	-	-		
47	4+600	4+700	100	-	-	-		
48	4+700	4+800	100	-	-	-		
49	4+800	4+900	100	-	-	-		
50	4+900	5+000	100	-	-	-		
51	5+000	5+100	100	-	-	-		
52	5+100	5+200	100	-	-	-		
53	5+200	5+300	100	-	-	-		
54	5+300	5+400	100	-	-	-		
55	5+400	5+500	100	-	-	-		
56	5+500	5+600	100	2.7	2.7	11.5		
57	5+600	5+700	100	2.7	2.7	13.8		
58	5+700	5+800	100	2.7	2.7	12		
59	5+800	5+900	100	2.7	2.7	10.4		
60	5+900	6+000	100	2.7	2.7	11.7		
61	6+000	6+100	100	2.7	2.7	12.5		
62	6+100	6+200	100	2.7	2.7	11		
63	6+200	6+300	100	2.7	2.7	12.4		
64	6+300	6+400	100	2.7	2.7	16.2		
65	6+400	6+500	100	2.7	2.7	11.7		
66	6+500	6+600	100	2.7	2.7	11.8		
67	6+600	6+700	100	2.7	2.7	12.4		
68	6+700	6+800	100	2.7	2.7	12.2		
69	6+800	6+900	100	-	-	-		
70	6+900	7+000	100	-	-	-		
71	7+000	7+100	100	2.6	2.6	15.5		
72	7+100	7+200	100	2.6	2.6	12.9		
73	7+200	7+300	100	2.6	2.6	13.2		
74	7+300	7+400	100	2.6	2.6	9.6		
75	7+400	7+500	100	2.6	2.6	12.9		
76	7+500	7+600	100	2.6	2.6	11.9		
77	7+600	7+700	100	2.6	2.6	13.4		
78	7+700	7+800	100	2.7	2.7	13.7		
79	7+800	7+900	100	2.7	2.7	12.3		
80	7+900	8+000	100	2.7	2.7	12		
81	8+000	8+100	100	2.7	2.7	16.6		
82	8+100	8+200	100	2.7	2.7	13.1		
83	8+200	8+300	100	2.8	2.8	16.4		



Sr.	Design C	hainage	Length	Existing Carri	ageway (Mtr)	Existing RoW		
No.	From	To	(Mtr)	Left	Right	(Mtr)		
84	8+300	8+400	100	2.8	2.8	13.6		
85	8+400	8+500	100	2.8	2.8	12.2		
86	8+500	8+600	100	2.8	2.8	15.1		
87	8+600	8+700	100	2.8	2.8	14.3		
88	8+700	8+800	100	2.8	2.8	11.1		
89	8+800	8+900	100	2.8	2.8	11.8		
90	8+900	9+000	100	2.8	2.8	16.6		
91	9+000	9+100	100	2.7	2.7	13.7		
92	9+100	9+200	100	2.7	2.7	19		
93	9+200	9+300	100	2.7	2.7	13.5		
94	9+300	9+400	100	2.7	2.7	10.9		
95	9+400	9+500	100	2.7	2.7	15.2		
96	9+500	9+600	100	2.7	2.7	14.3		
97	9+600	9+700	100	2.7	2.7	14.7		
98	9+700	9+800	100	2.7	2.7	14.4		
99	9+800	9+900	100	2.6	2.6	14.5		
100	9+900	10+000	100	2.6	2.6	20		
101	10+000	10+100	100	2.6	2.6	10.2		
102	10+100	10+200	100	2.6	2.6	15.1		
103	10+200	10+300	100	2.6	2.6	15.6		
104	10+300	10+400	100	2.6	2.6	19.2		
105	10+400	10+500	100	2.6	2.6	13.6		
106	10+500	10+600	100	2.6	2.6	12.4		
107	10+600	10+700	100	2.6	2.6	12.9		
108	10+700	10+800	100	2.6	2.6	12.2		
109	10+800	10+900	100	2.6	2.6	12.1		
110	10+900	11+000	100	2.6	2.6	16		
111	11+000	11+100	100	2.8	2.8	15.9		
112	11+100	11+200	100	2.8	2.8	14.9		
113	11+200	11+300	100	2.8	2.8	17.6		
114	11+300	11+400	100	2.8	2.8	14.3		
115	11+400	11+500	100	2.8	2.8	12		
116	11+500	11+600	100	2.8	2.8	16.4		
117	11+600	11+700	100	2.8	2.8	16		
118	11+700	11+800	100	2.8	2.8	15.8		
119	11+800	11+900	100	2.8	2.8	13.5		
120	11+900	12+000	100	2.8	2.8	14.4		
121	12+000	12+100	100	2.8	2.8	10.6		
122	12+100	12+200	100	2.8	2.8	12.3		
123	12+200	12+300	100	2.8	2.8	13		
124	12+300	12+400	100	2.7	2.7	12.1		
125	12+400	12+500	100	2.7	2.7	12.5		



Sr.	Design C	hainage	Length	Existing Carri	ageway (Mtr)	Existing RoW		
No.	From	To	(Mtr)	Left	Right	(Mtr)		
126	12+500	12+600	100	2.7	2.7	11.6		
127	12+600	12+700	100	2.7	2.7	13.7		
128	12+700	12+800	100	2.7	2.7	11.7		
129	12+800	12+900	100	2.7	2.7	11.7		
130	12+900	13+000	100	2.7	2.7	10.9		
131	13+000	13+100	100	2.7	2.7	11.1		
132	13+100	13+200	100	2.7	2.7	11		
133	13+200	13+300	100	2.7	2.7	12.8		
134	13+300	13+400	100	2.7	2.7	16.5		
135	13+400	13+500	100	2.7	2.7	14.3		
136	13+500	13+600	100	2.7	2.7	11.3		
137	13+600	13+700	100	2.7	2.7	13.6		
138	13+700	13+800	100	2.7	2.7	16.2		
139	13+800	13+900	100	2.7	2.7	12		
140	13+900	14+000	100	-	-	-		
141	14+000	14+100	100	-	-	-		
142	14+100	14+200	100	-	-	-		
143	14+200	14+300	100	-	-	-		
144	14+300	14+400	100	-	-	-		
145	14+400	14+500	100	2.7	2.7	13.9		
146	14+500	14+600	100	2.7	2.7	14		
147	14+600	14+700	100	2.7	2.7	15.2		
148	14+700	14+800	100	-	-	-		
149	14+800	14+900	100	-	-	-		
150	14+900	15+000	100	2.7	2.7	14.1		
151	15+000	15+100	100	2.7	2.7	14		
152	15+100	15+200	100	2.7	2.7	15		
153	15+200	15+300	100	2.7	2.7	14		
154	15+300	15+400	100	2.7	2.7	14.8		
155	15+400	15+500	100	2.7	2.7	14.7		
156	15+500	15+600	100	-	-	-		
157	15+600	15+700	100	-	-	-		
158	15+700	15+800	100	-	-	-		
159	15+800	15+900	100	-	-	-		
160	15+900	16+000	100	-	-	-		
161	16+000	16+100	100	-	-	-		
162	16+100	16+200	100	2.7	2.7	17.3		
163	16+200	16+300	100	2.7	2.7	12.4		
164	16+300	16+400	100	2.7	2.7	9.1		
165	16+400	16+500	100	2.7	2.7	12.3		
166	16+500	16+600	100	2.7	2.7	11		
167	16+600	16+700	100	2.7	2.7	12.6		





Sr.	Design C	Chainage	Length	Existing Carri	ageway (Mtr)	Existing RoW		
No.	From	To	(Mtr)	Left	Right	(Mtr)		
168	16+700	16+800	100	2.7	2.7	12.1		
169	16+800	16+900	100	2.7	2.7	11.5		
170	16+900	17+000	100	2.7	2.7	12		
171	17+000	17+100	100	2.7	2.7	9.6		
172	17+100	17+200	100	2.7	2.7	14.1		
173	17+200	17+300	100	2.7	2.7	12.9		
174	17+300	17+400	100	2.7	2.7	13.1		
175	17+400	17+500	100	2.7	2.7	12.2		
176	17+500	17+600	100	2.7	2.7	13.6		
177	17+600	17+700	100	2.7	2.7	13.3		
178	17+700	17+800	100	2.7	2.7	14		
179	17+800	17+900	100	2.7	2.7	13.1		
180	17+900	18+000	100	2.7	2.7	15.5		
181	18+000	18+100	100	2.7	2.7	13.6		
182	18+100	18+200	100	2.7	2.7	17.4		
183	18+200	18+300	100	-	-	-		
184	18+300	18+400	100	-	-	-		
185	18+400	18+500	100	-	-	-		
186	18+500	18+600	100	-	-	-		
187	18+600	18+700	100	-	-	-		
188	18+700	18+800	100	-	-	-		
189	18+800	18+900	100	-	-	-		
190	18+900	19+000	100	-	-	-		
191	19+000	19+100	100	2.8	2.8	12.4		
192	19+100	19+200	100	2.8	2.8	13.1		
193	19+200	19+300	100	2.8	2.8	13.5		
194	19+300	19+400	100	2.8	2.8	11.6		
195	19+400	19+500	100	2.8	2.8	13.6		
196	19+500	19+600	100	2.8	2.8	12.2		
197	19+600	19+700	100	2.7	2.7	14.4		
198	19+700	19+800	100	2.7	2.7	14.2		
199	19+800	19+900	100	2.7	2.7	12.2		
200	19+900	20+000	100	2.7	2.7	14.5		
201	20+000	20+100	100	2.7	2.7	13.05		
202	20+100	20+200	100	2.7	2.7	12.8		
203	20+200	20+300	100	2.8	2.8	11.5		
204	20+300	20+400	100	2.8	2.8	12.3		
205	20+400	20+500	100	2.8	2.8	11.6		
206	20+500	20+600	100	2.8	2.8	10.3		
207	20+600	20+700	100	2.8	2.8	13.6		
208	20+700	20+750	50	2.8	2.8	12.4		
209	20+750	20+750 20+850		2.8	2.8	9.5		



Sr.	Design C	hainage	Length	Existing Carri	iageway (Mtr)	Existing RoW
No.	From	To	(Mtr)	Left	Right	(Mtr)
210	20+850	20+950	100	2.8	2.8	9.4
211	20+950	21+050	100	2.8	2.8	9.1
212	21+050	21+150	100	2.8	2.8	9.0
213	21+150	21+250	100	2.8	2.8	11.0
214	21+250	21+350	100	2.7	2.7	8.6
215	21+350	21+450	100	2.7	2.7	10.3
216	21+450	21+550	100	2.7	2.7	10.4
217	21+550	21+650	100	2.7	2.7	11.5
218	21+650	21+750	100	2.7	2.7	12.1
219	21+750	21+850	100	2.7	2.7	13.1
220	21+850	21+950	100	-	-	-
221	21+950	22+050	100	-	-	-
222	22+050	22+150	100	-	-	-
223	22+150	22+200	50	2.6	2.6	10.0
224	22+200	22+250	50	2.8	2.8	10.2
225	22+250	22+320	70	2.8	2.8	10.0
226	22+320	22+430	110	2.5	2.5	9.0
227	22+430	22+500	70	2.5	2.5	6.4
228	22+500	22+600	100	-	-	-
229	22+600	22+700	100	2.5	2.5	6.3
230	22+700	22+800	100	2.5	2.5	6.3
231	22+800	22+900	100	2.5	2.5	6.3
232	22+900	23+030	130	2.5	2.5	6.3
233	23+030	23+100	70	-	-	-
234	23+100	23+200	100	-	-	-
235	23+200	23+300	100	-	-	-
236	23+300	23+400	100	-	-	-
237	23+400	23+500	100	-	-	-
238	23+500	23+600	100	-	-	-
239	23+600	23+700	100	-	-	-
240	23+700	23+800	100	-	-	-
241	23+800	23+900	100	-	-	-
242	23+900	24+000	100	-	-	-
243	24+000	24+100	100	-	-	-
244	24+100	24+150	50	2.6	2.6	8.0
245	24+150	24+250	100	2.6	2.6	6.4
246	24+250	24+350	100	2.7	2.7	6.4
247	24+350	24+450	100	2.6	2.6	6.2
248	24+450	24+550	100	2.6	2.6	6.2
249	24+550	24+630	80	2.6	2.6	6.2
250	24+630	24+720	90	2.6	2.6	7.4
251	24+720	24+830	110	2.6	2.6	5.5





Sr.	Design C	Chainage	Length	Existing Carri	ageway (Mtr)	Existing RoW		
No.	From	To	(Mtr)	Left	Right	(Mtr)		
252	24+830	24+950	120	2.7	2.7	7.0		
253	24+950	25+050	100	2.7	2.7	10.8		
254	25+050	25+100	50	2.6	2.6	9.6		
255	25+100	25+300	200	2.6	2.6	13.0		
256	25+300	25+400	100	2.7	2.7	10.4		
257	25+400	25+450	50	2.7	2.7	11.2		
258	25+450	25+600	150	2.7	2.7	9.5		
259	25+600	26+000	400	2.7	2.7	10.0		
260	26+000	26+130	130	2.6	2.5	7.2		
261	26+130	26+160	30	2.7	2.7	9.5		
262	26+160	26+200	40	2.7	2.7	8.5		
263	26+200	26+250	50	2.7	2.7	9.5		
264	26+250	26+400	150	2.5	2.5	8.5		
265	26+400	26+500	100	2.5	2.5	9.5		
266	26+500	26+550	50	2.6	2.6	10.5		
267	26+550	26+670	120	2.6	2.6	8.8		
268	26+670	26+740	70	2.6	2.6	11.5		
269	26+740	26+850	110	2.6	2.6	12.5		
270	26+850	26+900	50	2.6	2.6	7.5		
271	26+900	26+950	50	2.6	2.6	6.3		
272	26+950	27+010	60	2.6	2.6	9.0		
273	27+010	27+120	110	2.6	2.6	8.2		
274	27+120	27+240	120	3.0	3.0	6.0		
275	27+240	27+350	110	2.5	2.5	8.0		
276	27+350	27+400	50	2.5	2.5	7.2		
277	27+400	27+440	40	2.5	2.5	6.0		
278	27+440	27+500	60	2.5	2.5	9.5		
279	27+500	27+580	80	2.5	2.5	7.2		
280	27+580	27+710	130	2.5	2.5	10.5		
281	27+710	27+770	60	2.5	2.5	8.6		
282	27+770	27+870	100	2.8	2.8	10.5		
283	27+870	28+050	180	2.5	2.5	9.0		
284	28+050	28+150	100	2.5	2.5	10.5		
285	28+150	28+250	100	2.3	2.3	8.5		
286	28+250	28+300	50	2.2	2.2	11.5		
287	28+300	28+400	100	2.2	2.2	11.5		
288	28+400	28+490	90	2.5	2.5	11.5		
289	28+490	28+500	10	2.6	2.6	12.0		
290	28+500	28+670	170	2.7	2.7	11.2		
291	28+670	28+750	80	2.7	2.7	12.2		
292	28+750	28+880	130	2.7	2.7	12.0		
293	28+880	28+900	20	2.7	2.7	10.0		



Sr.	Design C	Chainage	Length	Existing Carri	ageway (Mtr)	Existing RoW		
No.	From	To	(Mtr)	Left	Right	(Mtr)		
294	28+900	29+150	250	2.7	2.7	11.5		
295	29+150	29+250	100	2.7	2.7	7.7		
296	29+250	29+350	100	2.7	2.7	6.8		
297	29+350	29+450	100	2.7	2.7	6.6		
298	29+450	29+550	100	2.7	2.7	6.5		
299	29+550	29+650	100	2.7	2.7	6.2		
300	29+650	29+750	100	2.7	2.7	6.1		
301	29+750	29+850	100	2.7	2.7	4.7		
302	29+850	29+950	100	2.7	2.7	8.2		
303	29+950	30+050	100	2.7	2.7	8.8		
304	30+050	30+150	100	2.7	2.7	8.4		
305	30+150	30+250	100	2.6	2.6	10.0		
306	30+250	30+350	100	2.6	2.6	8.7		
307	30+350	30+450	100	2.6	2.6	9.0		
308	30+450	30+550	100	2.6	2.6	9.0		
309	30+550	30+650	100	2.6	2.6	8.3		
310	30+650	30+750	100	2.6	2.6	8.4		
311	30+750	30+850	100	2.6	2.6	11.5		
312	30+850	30+950	100	2.6	2.6	7.6		
313	30+950	31+050	100	2.6	2.6	7.7		
314	31+050	31+150	100	2.6	2.6	8.5		
315	31+150	31+250	100	2.6 2.6		8.1		
316	31+250	31+300	50	2.6 2.6		9.7		
317	31+300	31+350	50	2.6	2.6	84.0		
318	31+350	31+420	70	2.6	2.6	12.0		
319	31+420	31+500	80	2.6	2.6	10.0		
320	31+500	31+630	130	2.6	2.6	11.0		
321	31+630	31+670	40	2.6	2.6	8.0		
322	31+670	31+800	130	2.6	2.6	10.0		
323	31+800	31+900	100	2.6	2.6	8.5		
324	31+900	32+000	100	2.6	2.6	7.5		
325	32+000	32+250	250	2.5	2.5	8.0		
326	32+250	32+430	180	2.5	2.5	8.5		
327	32+430	32+520	90	2.5	2.5	6.5		
328	32+520	33+050	530	2.5	2.5	8.8		
329	33+050	33+190	140	2.5	2.5	9.5		
330	33+190	33+320	130	2.5	2.5	10.5		
331	33+320	33+400	80	2.5 2.5		7.3		
332	33+400	33+520	120	2.5	2.5	9.3		
333	33+520	33+640	120	2.5	2.5	8.0		
334	33+640	33+770	130	2.5	2.5	11.0		
335	33+770	33+770 33+850		2.5	2.5	7.0		



Sr.	Design C	Chainage	Length	Existing Carri	ageway (Mtr)	Existing RoW		
No.	From	To	(Mtr)	Left	Right	(Mtr)		
336	33+850	33+900	50	2.5	2.5	9.4		
337	33+900	33+930	30	2.5	2.5	11.9		
338	33+930	34+070	140	2.5	2.5	9.5		
339	34+070	34+120	50	2.5	2.5	11.7		
340	34+120	34+170	50	2.5	2.5	6.5		
341	34+170	34+270	100	2.5	2.5	8.6		
342	34+270	34+320	50	2.5	2.5	10.2		
343	34+320	34+450	130	2.5	2.5	7.0		
344	34+450	34+550	100	2.5	2.5	11.0		
345	34+550	34+680	130	2.5	2.5	9.5		
346	34+680	34+780	100	2.5	2.5	11.0		
347	34+780	34+850	70	2.5	2.5	9.0		
348	34+850	35+020	170	2.5	2.5	7.8		
349	35+020	35+250	230	2.5	2.5	10.0		
350	35+250	35+320	70	2.5	2.5	9.0		
351	35+320	35+500	180	2.5	2.5	8.8		
352	35+500	35+620	120	2.5	2.5	6.2		
353	35+620	35+700	80	2.5	2.5	8.0		
354	35+700	35+760	60	2.5	2.5	6.0		
355	35+760	36+070	310	2.5	2.5	9.2		
356	36+070	36+120	50	2.5	2.5	6.0		
357	36+120	36+200	80	2.5	2.5	7.0		
358	36+200	36+460	260	2.5	2.5	7.5		
359	36+460	36+560	100	2.5	2.5	8.5		
360	36+560	36+660	100	2.5	2.5	6.0		
361	36+660	36+740	80	-	-	-		
362	36+740	36+850	110	2.5	2.5	10.0		
363	36+850	36+950	100	2.5	2.5	7.7		
364	36+950	37+050	100	2.5	2.5	5.7		
365	37+050	37+150	100	2.5	2.5	10.0		
366	37+150	37+250	100	2.5	2.5	8.0		
367	37+250	37+290	40	2.5	2.5	9.6		
368	37+290	37+350	60	2.5	2.5	11.1		
369	37+350	37+480	130	2.5	2.5	11.5		
370	37+480	37+680	200	2.5	2.5	8.8		
371	37+680	37+800	120	2.5	2.5	8.8		
372	37+800	37+850	50	2.5	2.5	9.5		
373	37+850	38+000	150	2.5	2.5	8.5		
374	38+000	38+060	60	2.5	2.5	9.5		
375	38+060	38+220	160	2.5	2.5	7.6		
376	38+220	38+300	80	2.5	2.5	8.5		
377	38+300	38+370	70	2.5	2.5	6.2		

Consultancy Services for Preparation of Detailed Project Report for Improvement and Upgradation of SH & MDRs under Axom Mala– Kamargaon to Kamarbandha – A15 (L:42.094 Km) District: Golaghat – Social Impact Assessment & Resettlement Action Plan Report (Draft)



Sr.	Design C	hainage	Length	Existing Carr	iageway (Mtr)	Existing RoW
No.	From	To	(Mtr)	Left	Right	(Mtr)
378	38+370	38+410	40	2.5	2.5	9.0
379	38+410	38+460	50	2.5	2.5	6.0
380	38+460	38+520	60	2.5	2.5	9.1
381	38+520	38+600	80	2.4	2.4	6.5
382	38+600	38+650	50	2.3	2.3	7.8
383	38+650	38+700	50	2.3	2.3	6.0
384	38+700	38+770	70	2.3	2.3	9.5
385	38+770	38+930	160	2.2	2.2	7.5
386	38+930	38+970	40	2.2	2.2	9.6
387	38+970	39+150	180	2.2	2.2	11.0
388	39+150	39+240	90	2.3	2.3	7.8
389	39+240 39+450		210	2.4	2.4	9.5
390	39+450 39+530		80	2.4	2.4	8.2
391	39+530	39+710	180	2.4	2.4	9.0
392	39+710	39+750	40	2.4	2.4	7.1
393	39+750	39+800	50	2.3	2.3	8.9
394	39+800	39+850	50	2.3	2.3	9.8
395	39+850	40+070	220	2.3	2.3	7.5
396	40+070	40+200	130	2.3	2.3	8.3
397	40+200	40+350	150	2.3	2.3	6.5
398	40+350	40+400	50	2.3	2.3	7.6
399	40+400	40+450	50	2.3	2.3	8.8
400	40+450	40+550	100	2.3	2.3	9.8
401	40+550	40+660	110	2.3	2.3	7.1
402	40+660	40+740	80	2.3	2.3	12.0
403	40+740	40+810	70	2.3	2.3	7.2
404	40+810	40+910	100	2.3	2.3	10.0
405	40+910	40+950	40	2.3	2.3	7.1
406	40+950	41+000	50	2.3	2.3	9.5
407	41+000	41+100	100	2.3	2.3	6.5
408	41+100	41+300	200	-	-	-
409	41+300	41+700	400	2.3	2.3	7.1
410	41+700	41+870	170	2.3 2.3		6.4
411	41+870	41+900	30	2.3	2.3	9.0
412	41+900	41+970	70	2.3	2.3	4.4
413	41+970	42+094	124	2.3	2.3	13.0
		Total	42094			





Typical Cross Sections





S. No.	Chair	nage	Length (m)	Proposed Road Type	Carria	osed geway n)		ved der (m)	_	then der (m)	Foo	ain/ tpath drain	Crash E Guar	Barrier/ d Rail		ility ridor	Type of TCS	Required Row
	From	То		Турс	Left	Right	Left	Right	Left	Right	Left	Right	Left	Right	Left	Right		
1	0+000	1+000	1000	Flexible	3.5	3.5	1.5	1.5	1	1	1.5	1.5	-	-	1	1	Ш	22
2	1+000	1+100	100	Flexible	3.5	3.5	1.5	1.5	1	1.5	1.5	-	-	Right	1	1	Ш	22
3	1+100	1+820	720	Flexible	3.5	3.5	1.5	1.5	1	1	1.5	1.5	-	-	1	1	V	25
4	1+820	2+470	650	Flexible	3.5	3.5	1.5	1.5	1	1	1.5	1.5	-	ı	1	1	1	20
5	2+470	3+300	830	Flexible	3.5	3.5	1.5	1.5	1	1.5	1.5	-	-	Right	1	1	IV	20
6	3+300	3+400	100	Flexible	3.5	3.5	1.5	1.5	1	1.5	1.5	-	-	Right	1	1	==	22
7	3+400	3+500	100	Flexible	3.5	3.5	1.5	1.5	1	1	1.5	1.5	-	ı	1	1	=	22
8	3+500	4+350	850	Flexible	5.5	5.5	-	-	-	ı	-	-	Left	Right	1	-	VI	12
9	4+350	5+500	1150	Flexible	3.5	3.5	1.5	1.5	1	1	1.5	1.5	-	ı	1	1	=	22
10	5+500	6+415	915	Flexible	3.5	3.5	1.5	1.5	1	1	1.5	1.5	-	ı	1	1	-	20
11	6+415	6+785	370	Flexible	5.5	5.5	-	-	-	ı	1	-	Left	Right	ı	-	VI	12
12	6+785	7+170	385	Flexible	3.5	3.5	1.5	1.5	1	1	1.5	1.5	-	ı	1	1	1	20
13	7+170	7+380	210	Flexible	3.5	3.5	1.5	1.5	1	1.5	1.5	-	-	Right	1	1	IV	20
14	7+380	13+850	6470	Flexible	3.5	3.5	1.5	1.5	1	1	1.5	1.5	-	ı	1	1	1	20
15	13+850	14+280	430	Flexible	3.5	3.5	1.5	1.5	1	1	1.5	1.5	-	ı	1	1	=	22
16	14+280	14+400	120	Flexible	3.5	3.5	1.5	1.5	1	1.5	1.5	-	-	Right	1	1	==	22
17	14+400	14+800	400	Flexible	3.5	3.5	1.5	1.5	1	1	1.5	1.5	-	-	1	1	1	20
18	14+800	15+100	300	Flexible	3.5	3.5	1.5	1.5	1	1	1.5	1.5	-	1	1	1	П	22
19	15+100	15+500	400	Flexible	3.5	3.5	1.5	1.5	1	1	1.5	1.5	-	-	1	1	1	20
20	15+500	16+200	700	Flexible	3.5	3.5	1.5	1.5	1	1	1.5	1.5	-	-	1	1	П	22
21	16+200	18+140	1940	Flexible	3.5	3.5	1.5	1.5	1	1	1.5	1.5	-	-	1	1	1	20
22	18+140	19+000	860	Flexible	3.5	3.5	1.5	1.5	1	1	1.5	1.5	-	-	1	1	Ш	22
23	19+000	21+850	1700	Flexible	3.5	3.5	1.5	1.5	1	1	1.5	1.5	-	-	1	1	I	20
24	21+850	22+760	910	Flexible	3.5	3.5	1.5	1.5	1	1	1.5	1.5	-	-	1	1	II	22

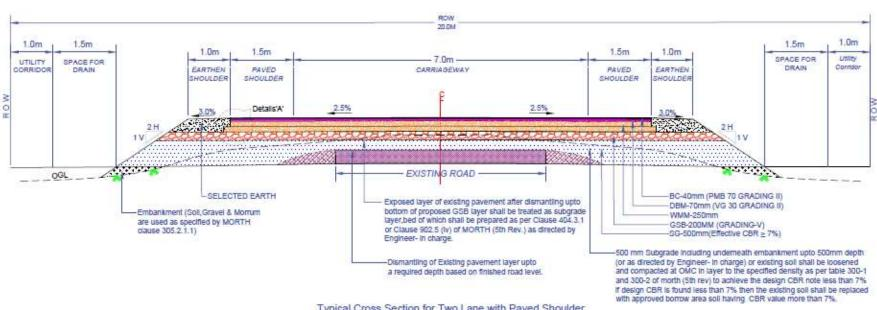
Consultancy Services for Preparation of Detailed Project Report for Improvement and Upgradation of SH & MDRs under Axom Mala – Kamargaon to Kamarbandha – A15 (L:42.094 Km) District: Golaghat – Social Impact Assessment & Resettlement Action Plan Report (Draft)



S. No.	Chai	nage	Length (m)	Proposed Road	Carria	osed geway n)	_	Paved shoulder (m)		Earthen Drain/ Shoulder (m) Footpath over drain				Shoulder (m) Footpath		Crash Barrier/ Guard Rail		Utility Corridor		•		Type of TCS	Required Row
	From	То		Туре	Left	Right	Left	Right	Left	Right	Left	Right	Left	Right	Left	Right							
25	22+760	23+010	250	Flexible	3.5	3.5	1.5	1.5	1	1	1.5	1.5	-	-	1	1	I	20					
26	23+010	24+100	1090	Flexible	3.5	3.5	1.5	1.5	1	1	1.5	1.5	-	-	1	1	II	22					
27	24+100	29+000	4900	Flexible	3.5	3.5	1.5	1.5			1.5	1.5	-	-	1	1	VII	15					
28	29+000	36+600	7600	Flexible	3.5	3.5	1.5	1.5	1	1	1.5	1.5	-	-	1	1	I	20					
29	36+600	36+800	200	Flexible	3.5	3.5	1.5	1.5	1	1	1.5	1.5	-	-	1	1	II	22					
30	36+800	41+100	4300	Flexible	3.5	3.5	1.5	1.5	1	1	1.5	1.5	-	-	1	1	I	20					
31	41+100	41+500	400	Flexible	3.5	3.5	1.5	1.5	1	1	1.5	1.5	-	-	1	1	II	22					
32	41+500	42+094	594	Flexible	3.5	3.5	1.5	1.5	1	1	1.5	1.5	-	-	1	1	I	20					
	TOTA	L LENGTH	42094																				

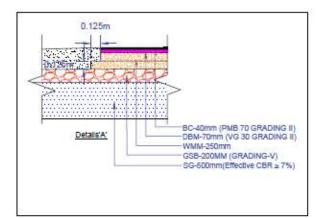


TCS TYPE-I



Typical Cross Section for Two Lane with Paved Shoulder and Earthen Shoulder.

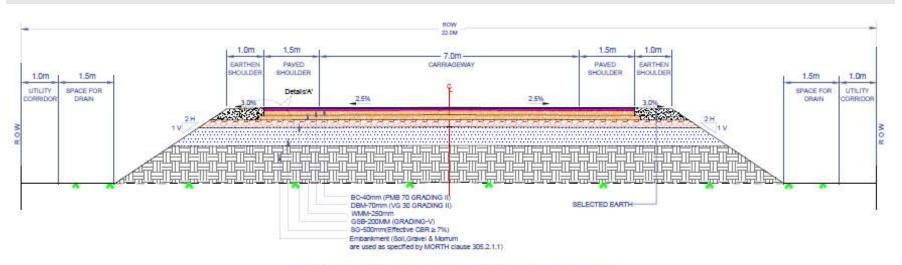
TCS-I





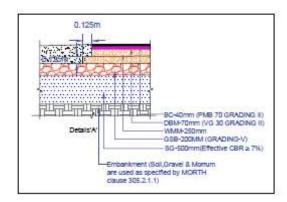


TCS TYPE-II



TYPICAL CROSS SECTION FOR TWO LANE WITH PAVED AND EARTHEN SHOULDER, (NEW CONSTRUCTION OPEN COUNTRY)

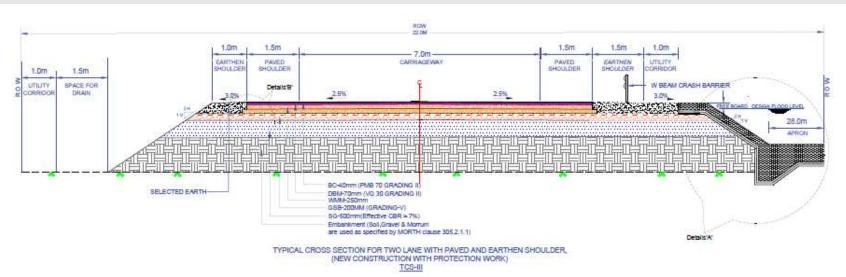
TCS-II

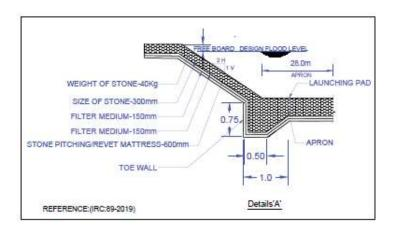


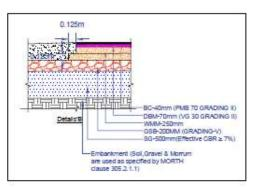




TCS TYPE-III

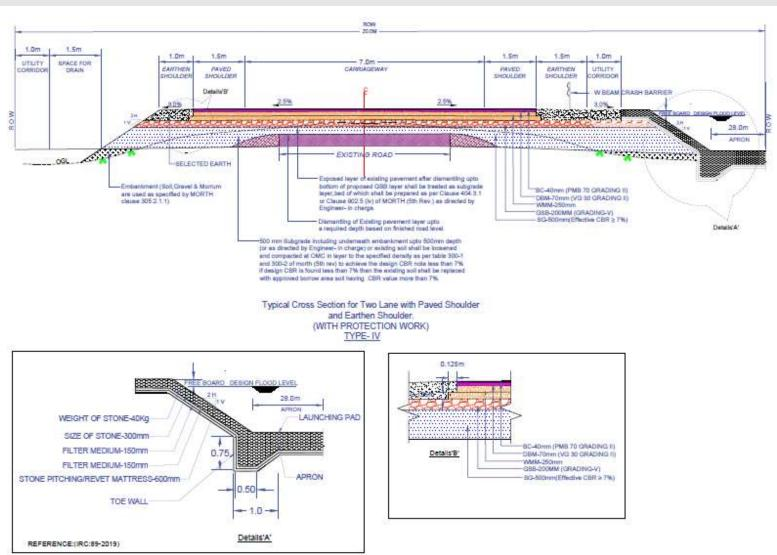




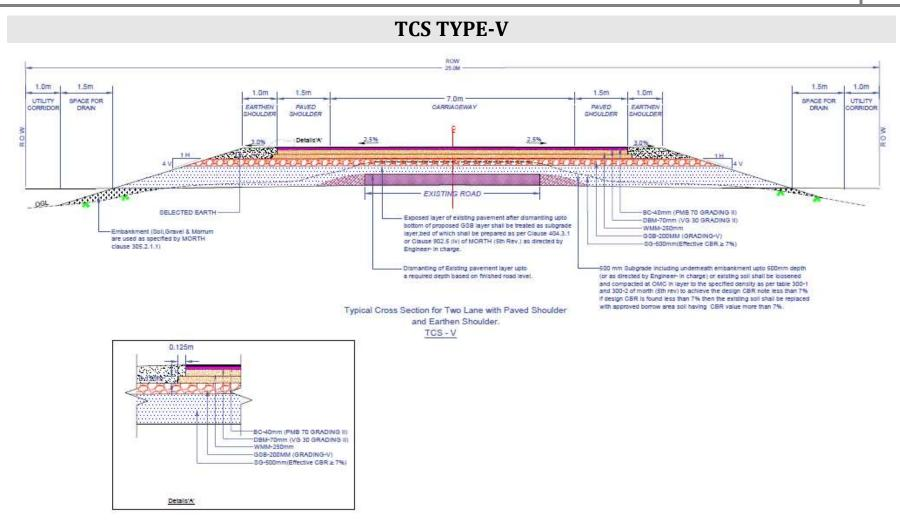




TCS TYPE-IV

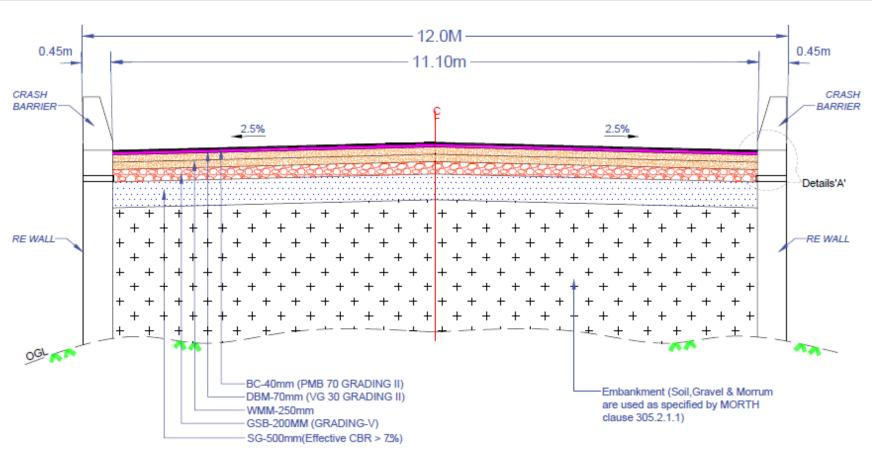








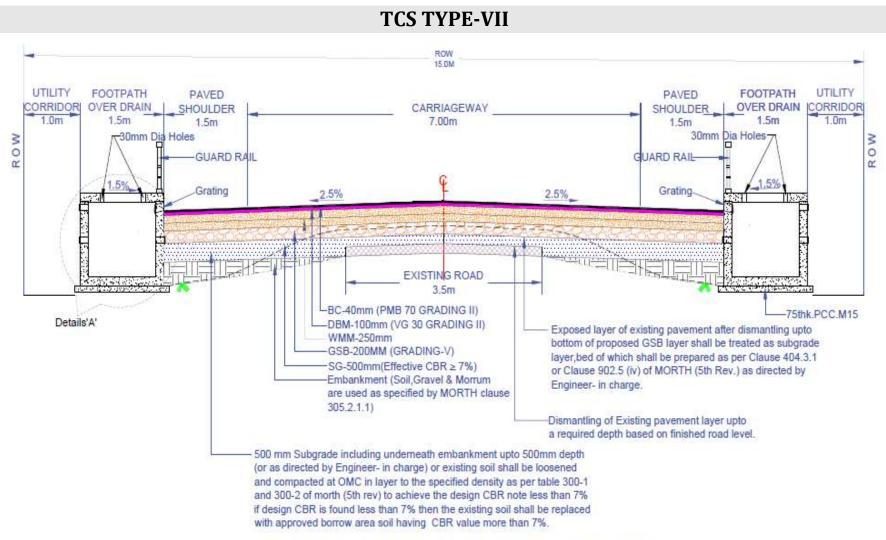
TCS TYPE-VI



TWO LANE CARRIAGEWAY FOR UNDERPASS APPROACHES







TYPICAL CROSS SECTION FOR TWO LANE WITH PAVED SHOULDER, AND FOOTPATH OVER DRAIN BOTH SIDES(BUILT-UP AREA)



Questionnaire for Collecting Information







		Pa	art – A - Ce	nsu	ıs Sı	ırvey Qu	iesti	onna	aire						
Date							v	Illage	ID		9	lde	T 1	lumb	er
	2 0	2 0	Structu	re ID I	No.			- a	Ī		+		+	T	
		Щ													
											-		٠.		
Chainage N Start	o. End		Househo	old ID	No.	\vdash	V	lllage	ID .	_	+ *	ilde	-	lumb	91
otalt	Liiu														
							_								
Name of Project Roa	d						+								\dashv
Name of Agency							+								-
Name of Investigato	r						\bot								
Supervisor Name							\bot								
Respondent Name (about the family)	One t	hat can	Provide the n	naxim	num	Information	וי								
Name of Owner of La	nd/D	nnerty	(Structure				+								\dashv
Father Name of Own				uro			+								\dashv
rauler Name of Own	91 011	Lanurri	opertyration	ule			+								\dashv
Address, Phone Nun	nber a	ind LAN	IDMARK												
							+								\dashv
Name of the Present			•				+								\dashv
Father Name of the P	reser	nt Land	/Property/Stru	icture	Holo	ier/Occupie	ər								\blacksquare
Address, Phone Nun	nber a	ind LAN	NDMARK												
If Tenant; Name, Add	iress.	and Pi	none Number	of the	Own	ег									
ID Proof (AADHAR C Licence, any ONE) R				PAN	Card	Driving	+								\dashv
Year of Construction		ule de	tallo				+								\dashv
Type of Construction							+								\dashv
No. of years in the S		ont					+								\dashv
Year of Establishmen		IOIIL					+								\dashv
		lalaal 6					+								\dashv
Whether Licensed by	Mun	icipai c	orporation				+								\dashv
Usage of Structure							+								\dashv
Type & Nature of Act	lvity														
Type of the Use															
Residential	1	Comn	nerdal		2	Residentia	l cum	Comn	nerdal	П	3				
Open Land/Plot	4		ation/ Orchard	\neg	5	Graveyard				\neg	6	1	No o	f Stor	evs
Educational Property	7	PHC/	Hosp./Dispensa	агу.	8	Industrial					9	ŀ	G		1
Mazar	10	Temp	le		11	Masjid					12	ł	G+1		2
Church	13	Shrine	9			VIIIage Co	mmur	ilty/			45	-			-
Agriculture	16	Waste	e/ Grazing/ Ban	ren	17	Panchaya Others (sp				\dashv	15 99	l	G+2		3
A. IDENTIFICATIO		77.000													
A.1 General Identific		_													
State		Dist	rict		ВІ	ock/Panch	ayat				Tow	n//VI	lage		
A.2 Type of Property	/														

Trust

Structure

Encroacher

2

Community

Squatter

Land and Structure

2

Census and Socioeconomic Survey Questionnaire

Government

2

Land only

Tenant

A.3.1

Titleholde

5

Others

Other

3

Share

cropper

Private

A.3 Ownership

A.3.2 IMPACT ON

PROPERTIES:

1

Owner





SI. No	1 144	lities			SI.No		Utilities				
	No. 19.00	littes	Total	Impacted	Contraterate				Total	Impa	cte
1.	Trees		-		8.	Cattle S		ina	4	-	
3.	Dug wells Tube wells				10		upply pipel ry/Compou		*	+	
4.	Lift Irrigatio	n Points	*		11		wire fence	na wan		1	
5.	Water Tap		-		12	Pond			4 -		
6.	Water Tank				13	Others (Specify)			1	
7.	Hand Pump		27	3	35	ė.			\$ 1		
A.5 Wh	at are the type	es of trees	that are like	y to be affect	ted						
Tre Type/N											
No		- 3			8	3	10			34	
1 Coc	onut, 2. Banan	a 3 Retel	nut 4 Noom	5 Ramboo	6 Raho	ol 7 Man	no 9 Other	re /eneci	fu)	8	
			nut, 4. 140011	, o. Daniboo,	o. Dabo	Oi, 7. Main	go, J. Othici	a (apec			
	SET DETAILS					SI .					
7.00 C 120 C 1	on the Year sind		perating fron	this structure)						
	lature of struc		Movable	1	4	lmi	movable	Ť	2		
B 1 3 1	Market value o	f the struct	ure /Approx).		82		-02			
ANTONIO A	IMPACT ON	Tule struct	Yes	1	No	Ť		2			
If Yes,	toration-c	- 3	Losing	1	Losing			g Busine		3	
	Measurement o		siness Space (In mts.)	e	Rent		space	and inco	ome	701	
L	ength:	Wie	dth:	Are	ea:	D	istance	-	.		
Total	112 22 11 20 12	Total		<u> </u>	22	100	n Centre	Sta	2000	End	
	Affected		Affected	Total	Affect	ed	Line:	Cinan	lage	Oname	ge
	leasurement o			.)		-	- Landard Control		- T		
Total	ength:	Wie	dth:	Are		2012	n Centre	Sta		End	
Total	Affected	Total	Affected	Total / A	Affected		Line:	Chair	age	Chaina	ge
	Is the remaining	ng part of th	e Structure s	ufficient to cor	ntinue to I	Live / do b	usiness	١	res 1	No	2
B.1.7			Y_	Walter Walter	nlanna m	ention) Lo	cation/ Surv	ival/ Dura	ation/ Nee	ds are	
	Migration duri 1. Yes 2. No	ng rainy sea	son 3.	Yes- (If yes taken care b		endon) co					
B.1.8	Migration duri 1. Yes 2. No			taken care b	y whom			No			
B.1.7 B.1.8 B.1.9	Migration duri	season, yo	u 1.	Do you return Do you cons	m back to struct the t helps in	the same house aga house con	area- Yes; in- Yes; No struction- Y				
B.1.8 B.1.9	Migration duri 1. Yes 2. No	season, yo the same a	u 1. rea 2. 3.	Do you return Do you consi	m back to struct the t helps in	the same house aga house con	area- Yes; in- Yes; No struction- Y				
B.1.8 B.1.9	Migration durit 1. Yes 2. No After the rainy return back to	season, yo the same a	u 1. rea 2. 3. 4.	Do you return Do you cons Government How the exp	m back to struct the t helps in	the same house aga house con	area- Yes; iin- Yes; No struction- Y iged-			3	
B.1.8 B.1.9	Migration during 1. Yes 2. No After the rainy return back to pology of the second control of the second contr	season, yo the same a Structure:	u 1. rea 2. 3. 4.	Do you return Do you cons Government How the exp	m back to struct the t helps in senditures	the same house aga house con	area- Yes; iin- Yes; No struction- Y iged-	es; No		No o	
B.1.8 B.1.9 B2. Typ	Migration during 1. Yes 2. No After the rainy return back to pology of the sporary	season, yo the same a Structure:	u 1. rea 2. 3. 4.	Do you return Do you consider Government How the exp	m back to struct the t helps in penditures	the same house aga house con	area- Yes; iin- Yes; No struction- Y iged-	es; No			
B.1.8 B.1.9 B2. Typ	Migration during 1. Yes 2. No After the rainy return back to pology of the sporary Roof BC	season, yo the same a	u 1. rea 2. 3. 4. Semi- Permane	Do you return Do you cons Government How the exp	m back to struct the t helps in penditures	the same house aga house con s are mana	area- Yes; iin- Yes; No struction- Y iged- Peri Boundar	manent y 1 2		No o	
B.1.9 B2. Tyl Tem RCC/R Thatche Mud	Migration during 1. Yes 2. No After the rainy return back to pology of the sporary Roof BC ed	Structure:	u 1. rea 2. 3. 4. Semi- Permane Brick Wood Pla Mud	Do you return Do you cons Government How the exp	m back to struct the thelps in cenditures	b the same house aga house con s are mana Brick Barbed Wi Wood	area- Yes; iin- Yes; No struction- Y iged- Peri Boundar	manent y 1 2 3		No o	
B.1.8 B.1.9	After the rainy return back to pology of the sporary Roof BC ed	season, yo the same a	u 1. rea 2. 3. 4. Semi- Permane Brick Wood Pla	Do you return Do you cons Government How the exp	m back tot struct the t helps in henditures	b the same house aga house con s are mana Brick Barbed Wi	area- Yes; iin- Yes; No struction- Y iged- Peri Boundar	manent y 1 2		No o	





B3.	what Type	of busines	s are yo	u doi	ng, In c	ase	of comm	nercial	use?							
	Tea Stall			_			Shop			18	15.	Blacks	smith			
2.	17.17.7330,-0.	General/Kira	na Store		1.77.77		tional Ins	titution	Di-	_	16.		er/meat			
3.	Vegetable		2000	1	0. Ho	tel/F	Restaura	nt Mote	el	18	17.	Barbe	r Shop	W		
4.	Cloth/Gar			7.3	20.00	ectri			131	-	18.		ine Sho	OD.		
5.	Tailor sho			.7.5	W. T. C. C. C.	rnitu	ire			_	19	Wine	2.2	S. E. C.		
6.	The state of the s	arette Shop		_			Pump			_	20		- 000 Sept #51	copy sh	ion	
7.		Lubricant Sh	on	_			crafts				99.			ease sp	20.5	
	Garagein	Lubi idanii dir	ор	23	7. 110	IIII	stana			. 8	00.	Ally 0	aioi, pi	odae ap	cuity	
	1 – Owners	hip ow many par	42			,	Yes		1		8	No)		2	
		ny people ha		olame	ved?											_
	CF35617	ould you pref						D	istance	in Kms	from	CULTE	at locati	on		
(Res	sidential and	Commercia				O	utside Vill					Village			t Requ	ire
locat	tion?				80		1	100		78		2		-20	3	
B.3.5		ave alternati	ve land/s	structi			Yes	680	1	1.5		No		5	2	
	La	nd	-		Struct	ure		-				Plac	е			
n 4	A C DICUI	TUDAL DE	TAIL C					3								_
		TURAL DE	130000000000000000000000000000000000000	d		1	- Yes / 2	- No		(Qty	/ In a	cres)				
Туре	of land	1. Irrigate	d 2.	Unir	rigated	3.	Waste	land		9. (Other	(Speci	fy)			
	e and content of	ave any lan	NAME OF THE PERSON OF THE PERS	20-20-20-20	370 XXX 11.	1	- Yes / 2	- No		272.5		cres)	(5.50)			
256754	e of land	1. Irrigate	er Par	1617316340	rigated	1	Waste	2107009			5 2-972-575-5	(Speci	fv)			
	3 Duration		. 2	Orni	gated	0.	vvasie	rand record	Amoun	-	20.1001-01	Coheci	11			_
	A STATE OF THE STA	many years	vouher	Ir one	actors	are	cultivati		100		2000	(ears)				
	6 Crops	many years	you/you	ar and	estors	are	Cultivati	ng this	land	(nos	s. ift y	rears)			0.0	
Grov		1. Paddy	2. M	aize	3. B	ajra	4. Je	owar	5. Wi	neat	6. B	larley	7. Ba	mboo	9. Ot (Spe	
Qty	per acre		98		1				Ċ.	_	1		(
					1		- 1		1							
in ca	ase of Loss	of agricult	ural land	d only	is the	ren	naining p	art of	land is	viable			j.		8	
	ase of Loss ontinue cu	s of agricult ltivation?	ural land	donly	, is the	ren	naining p	art of	land is	viable		Yes	1	No		2
to co	ontinue cu			d only	, is the	ren	naining p	art of	land is	viable	I	Yes	1	No		2
to co	ontinue cu ': LIVESTO	Itivation?	s	d only		ren		oart of	land is			Yes	8 3	No	Other	2
B4.7	ontinue cu : LIVESTO E	Itivation?	s	1202422		2,0,000						ANTENNA.	8 3	No	66 1	2
to co B4.7 TYP Nos.	ontinue cu 7: LIVESTO E	Itivation? CK DETAIL Pig	S Buf	1202422		2,0,000						ANTENNA.	8 3	No	66 1	2
to co B4.7 TYP Nos.	ontinue cu T: LIVESTO E HOUSEH	CK DETAIL Pig OLD DETAI	S Buf	1202422	Sh	еер	G		Fis			Poult	try		Other	
to co B4.7 TYP Nos.	ontinue cu 7: LIVESTO E	CK DETAIL Pig OLD DETAI	S Buf	1202422	Sh	uslin	G		Fis			Poult	try		Other	
to co B4.7 TYP Nos.	ontinue cu T: LIVESTO E HOUSEH	CK DETAIL Pig OLD DETAI	S Buf	1202422	Sh	еер	G		Fis			Poult	try		Other	
Nos. C.1.	HOUSEH 1. Religion 2. Social	CK DETAIL Pig OLD DETAI	S Buf	1202422	Sh	uslin	G		Fis			Poult	ian		Other	ecif
Nos. C.1.	continue cu 7: LIVESTO E - HOUSEH 1. Religion	CK DETAIL Pig OLD DETAI	S Buf	1202422	Sh	uslin	G		Fis Sikh			Poult Christ	ian		Other	ecif
to co B4.7 TYP Nos. C.1. C.1.1	HOUSEH 1. Religion 2. Social	Itivation? PCK DETAIL Pig OLD DETAIL	S Buf	falo	Sh	uslin 2 SC 2) G		Sikh 3 OBC			Poult Christ 4 Gene	ian		Other	ecif
B4.7 TYP Nos. C.1. C.1. Cate	HOUSEH 1. Religion 2. Social egory 3. Mother	Itivation? PCK DETAIL Pig OLD DETAIL Nai	S But	falo	Mi	uslin 2 SC 2	р:		Sikh 3 OBC			Poult Christ 4 Gene	ian ral	Othe	Other	ecif
B4.7 TYP Nos. C.1. C.1. Cate	HOUSEH 1. Religion 2. Social egory 3. Mother	Itivation? PCK DETAIL Pig OLD DETAIL Nai	S But	falo	Mi	uslin 2 SC 2	n G		Sikh 3 OBC			Poult Christ 4 Gene	ian ral	Othe	Other 9 Others 9	ecif
Nos. C.1. C.1. Tong	HOUSEH 1. Religion 2. Social egory 3. Mother	Itivation? ICK DETAIL Pig OLD DETAIL Nai	S But LS Hindu 1 ST 1 me of Tr.	falo	Me thnic G	uslin 2 SC 2 Frou	n G		Sikh 3 OBC 3			Poult Christ 4 Gene 4 Englis 4	ian ral	Othe	Other 9 Others 9 ers (spe	ecif
Mos. C.1. C.1. C.1. C.1.	HOUSEH 1. Religion 2. Social egory 3. Mother gue	Itivation? ICK DETAIL Pig OLD DETAIL Nai	S But LS Hindu 1 ST 1 me of Tr.	falo Ye	Mills Sh	uslin 2 SC 2 Frou	n G		Sikh 3 OBC 3		N	Poult Christ 4 Gene 4 Englis 4	ian ral	Othe	Other 9 Others 9 ers (spe	ecif
C.1.3 C.1.4 C.1.4 C.1.4 C.1.5 C.1.5 C.1.5 C.1.6 C.1.6 C.1.6	HOUSEH 1. Religion 2. Social egory 3. Mother gue 4 Whether ded House	Itivation? ICK DETAIL Pig OLD DETAIL Nai Women hold	S But LS Hindu 1 ST 1 me of Tr. Assames	falo	Mills Sh	uslin 2 SC 2 Frou	p:	oat	Sikh 3 OBC 3 Hindi 3		N	Poult Christ 4 Gene 4 Englis 4	ian ral	Othe	Other 9 Others 9 ers (spe	ecif
C.1.3 C.1.4 C.1.4 C.1.4 C.1.5 C.1.5 C.1.6	HOUSEH 1. Religion 2. Social egory 3. Mother gue 4 Whether ded House 5 VULNER.	Itivation? ICK DETAIL Pig OLD DETAIL Nai Women hold	S But LS Hindu 1 ST 1 me of Tr.	falo // ibal/E	Mills of the state	uslin 2 SC 2 Frou	n G	oat	Sikh 3 OBC 3 Hindi 3		N 2	Poult Christ 4 Gene 4 Englis 4	ian ral	Othe	Others 9 Others 9	ecif
C.1.3 C.1.4 C.1.4 C.1.5 C.1.5 C.1.6	HOUSEH 1. Religion 2. Social egory 3. Mother gue 4 Whether ded House 5 VULNER.	Itivation? ICK DETAIL Pig OLD DETAIL Nai Women hold	S But LS Hindu 1 ST 1 me of Tr. Assames	falo Yee 1	Mills of the state	uslim 2 SC 2 Frou 2	p:	s/Desti	Sikh 3 OBC 3 Hindi 3	3	N 2	Poult Christ 4 Gene 4 Englis 4	ian ral	Othe	Others 9 Others 9	cif
C.1.3 C.1.4 C.1.5 C.1.6	HOUSEH 1. Religion 2. Social egory 3. Mother gue 4 Whether ded House 5 VULNER.	Itivation? ICK DETAIL Pig OLD DETAIL Nai Women hold	S But LS Hindu 1 ST 1 me of Tr. Assames 1 BPL	falo Yee 1	Mills of the state	uslin 2 SC 2 Frou 2	p: Orphan	s/Desti	Sikh 3 OBC 3 Hindi 3	3	N 2	Poult Christ 4 Gene 4 Englis 4 lo 2	ian ral	Othe	Others 9 Others 9 ers (spe	cif







C. 2. Family Profile:

Member Number	1	2	3	4	5	6	7	8	9	10	11	12	
C.2.1 Name							3						Write down the names of all persons who live and eat together in this household starting with head exclude persons under the age of 14 years.
C.2.2 Relationship	нн		8 B				8 3				55 6 63 4		Codes as given above
	Is the	NAME	male o	r fema	le?			6	56 3	i.c	56 6	16	W.
C.2.3 Sex	M	M	M	M	M	M	M	M	M	M	M	M	
	F	F	F	F	F	F	F	F	F	F	F	F	
1111	How o	ld was	NAME	on the	e last b	irthda	y?	7)	34 3	7	O4 8	X	360
C.2.4 Age							88 8						Record the age on last birthday
	1	(I)	1	①	1	1	1	1	0	①	0	1	Married
	2	2	2	2	2	2	0	2	(2)	2	(2)	2	Unmarried
C.2.5 Marital	3	3	(3)	(3)	(3)	3	3	3	(3)	(3)	(3)	3	Divorced
Status	4	(4)	(a)	④	④	4	4	(4)	(4)	4	4	(4)	Separated
	(2)	(5)	(5)	(5)	(3)	(5)	3	(\$)	(3)	(3)	(3)	(3)	Widow/Widower
	The cla	ass till	which	the pe	rson h	as bee	n edu	cated.					
	①	1	0	1	0	1	0	1	1	1	1	0	Illiterate
	0	0	0	0	0	①	0	①	0	0	0	0	Literate
C.2.6	②	0	(2)	0	2	0	(2)	②	2	②	(2)	2	Primary (class 1-5)
Education	3	3	3	3	3	3	3	3	3	3	3	3	Secondary (Class 6- 12)
	(4)	(4)	(a)	4	(4)	(4)	(4)	(4)	④	4	4	④	Higher (graduate)
	(2)	(3)	(3)	(3)	(3)	(3)	(3)	(3)	(3)	(3)	(3)	(3)	Technical
	6	6	6	6	6	6	6	6	6	6	6	6	Vocational
	1	①	0	①	0	0	0	1	0	0	0	1	Handicap by birth
C.2.7 Health	2	0	2	2	@	0	2	0	0	0	2	2	Handicap later due to other reasons
nealth	3	3	(3)	3	(3)	3	3	3	3	3)	3	3)	Any other chronic health problems

Codes for Relationship

1	Head of the House Hold	2	Wife	3	Husband	4	Son
5	Daughter	6	Son-in-law	7	Daughter-in-law	8	Grandfather
9	Grandmother	10	Grandson	11	Grand daughter	12	Grandson-in-law
13	Grand daughter-in-law	14	Brother	15	Sister	16	Brother-in-law
17	Sister-in-law	18	Father	19	Mother	20	Father-in-law
21	Mother-in-law	22	Uncle	23	Aunt	24	Cousin
25	Nephew	26	Niece	27	Any other (specify)		

C.3. Employment Status of the Family Members

C.3.1	Is the N	AME w	orking	?	7.	8 -10	х	0; (0	X	9 8		0 0	
Employment	(1)	0	1	1	1	①	(I)	1	0	0	1	1	Yes
Status	2	2	2	②	2	2	2	2	2	2	2	2	No
	The ma	in activ	ity at t	he pla	ce of jo	b?						0 .= 0	This may have multiple entries
	0	0	(D)	1	①	0	①	0	0	0	0	1	Agriculture
	2	2	2	0	2	2	2	2	2	0	0	0	Agri. Labour
C.3.2	3	3	3	3	3	3	(3)	3	3	3	3	3	Non Agri. Labour
Occupation	(4)	(4)	(4)	(4)	(4)	④	(4)	@	4	4	(4)	(4)	Business/Trade
	(5)	(3)	3	(3)	3	(3)	(2)	(5)	(3)	(3)	(3)	(3)	Govt. Service
	6	6	6	6	6	6	6	6	6	6	6	6	Private Service
	0	0	0	0	0	0	9	Ø	(2)	Ø	0	0	Maid Servant
	®	B	8	8	8	8	8	8	8	8	(B)	8	Others







	What w	as the i	main re	eason	for the	NAME	not w	orking	1?		1 5 %		To be filled for persons who are not working.
0.0.11	①	1	1	1	1	1	1	1	①	0	1	1	No work available
C.3.Non-	2	2	2	2	2	0	2	0	0	(2)	2	2	Seasonal inactivity
Working Status	3	3	(3)	3	(3)	3	(3)	3	3	3	3	3	Household family duties
	4	(4)	4	(4)	4	(4)	(4)	(4)	4	(4)	(4)	4	Old/young
up postenciare tas	(3)	(3)	(3)	(3)	(3)	(3)	(3)	(3)	3	(5)	(3)	(3)	Handicapped
	6	6	6	6	6	6	6	6	6	6	6	6	Others
	How mu	ich doe	s the I	NAME	earn in	a mo	nth?	(A)	70	X4 A		XII.	No.
C.3.4 Income	0	1	1	0	1	0	0	0	0	0	0	(I)	Less than Rs.10000
C.3.4 income	2	0	2	0	2	2	0	2	0	0	2	2	Rs.10000 - 20000
	3	3	3	3	3	3	3	3	3	3	3	3	Rs. 20000 and above
	What is	the ski	II poss	sessed	by the	perso	n?	7H - 5		10.		0.:	06
C.3.5 Skills	-3	100											This may have Multiple answers

D.1 AWARENESS REGARDING HIV/AIDS

Are you aware of the disease	Yes	1	No	2
Do you know how it spreads	Yes	1	No	2
Is there any HIV/AIDS cases	Yes	1	No	2
Is there any Sex-worker nearby	Yes	1	No	2

D.2 PROJECT RELATED

	Are you aware of the posed project			3	Yes		No		
	If yes what is the urce	TV	1	Newspa	per	Govt. officials	Other villagers	Othe	er
C.	What is your opinion	8	Go	od		Bad	Can't s	say	
D.	D1. Perceived Benefits			Yes	No	D2. Expected Adver	se Impacts	Yes	No
E.	Reduce Traffic Congest				8	Loss of Land			
F.	Saving in Travel Time			8 19 8		Loss of Property		3 8	
G.	Enhanced Value of Land	d		0 1		Indigenous or Involu	ntary resettlement		
H.	Road Improvement to p	revent accide	ents	ĺ		Loss of trees/ comm	unity structure		
1.	Increase in Employmen			ñ	43	Migration due to eco	nomic displacement	8	
J.	Increase in business op	portunity			8	Migration due to phy	sical displacement		
K.	Improve in connectivity with other villages, Medical, Education etc.					Increase in road acc			

D.3 MAJOR AND MINOR IMPACT

A. After the acquisition of land/structure, will you able to continue faming/business in the unaffected land/structure	Yes	0	No	2
B. If No, are you willing to give up the residual land / structure to the project authority against suitable compensession or assistance	Yes	1	No	0
C. Whether any plans or possibility to relocate out side the RoW	Yes	0	No	2

D.4	Overall Impact						
D.4.1	Loss of Land & Pro	operty or both					
	Less th	nan 10%	C.				
	> 10% to	30%	ŝ				
	> 30% to	50%	2				
	> 50% to	70%	<u>.</u>				
	> 70% &	above					
D.4.2	Overall Impact	Significant	Non-Significa	nt			
D.4.3	Vulnerability	> Yes	➤ No				
D.4.4	Photograph of the	Affected Land, Structure or	r other with interviewer	Yes	1	No	2
D.4.5	Geo Coordinates of	of the Affected Land, Struct	ture or other				

Census and Socioeconomic Survey Questionnaire

.







D.5	Gender Preferences						
D.5.1	Is the lady of the household / adult women of	the house is involved in financia	Il decisions	Yes	1	No	2
D.5.2	Who fetches drinking water for the house	1-Lady of the house; 2-Girl of (specify)	hild; 3- Other				
D.5.3	Where did the child-delivery take place	1-Govt Hospital; 2- Private H 3- Midwife at home; 4- Village	CONTRACTOR OF THE PARTY OF THE	ne; 5-Ot	her (speci	fy)
D.5.4	At times of illness, where does the women take treatment	1-Govt PHC; 2-Privat Doctor. healing Practitioners; 5-Self- 7- Alternate Practitioners (ho Practices/ others)	medication; 6	- Traditio	nal	medic	
	Does the women have title for land or house						
D.5.5	1-Agriculture Land	1-Yes; 2-No					
D.J.J	2-House	1-Yes; 2-No					
	3- Specify	1-Yes; 2-No					
D.5.6	How does women in the family commute to market / work / hospital etc.	1-Bus; 2-Auto; 3-Private Van 6-Own four vehicle; 7-Walk; t required					
D.5.7	Will the women of the household be interested activity for income generation	d in doing some economic	1-Yes; 2-N	lo			
D.5.8	Will the women of the household be interested in training for any skill development course	1-Yes; 2-No If yes, please specify:					
D.5.9 S	Suggestions/ Recommendations of Interview	er					

D.6 RESETTLEMENT AND REHABILITATION OPTIONS

S. No.	Resettlement Option for Residential (owner)	Choice	Commercial (owner)	Choice	Residential (Tenant)	Choice	Commercial (Tenant)	Choice
1	Constructed house Assistance	2.	Constructed shop		Shifting assistance		Shifting assistance	ex.
2	House site		Shop site		Cash grant		Cash grant	
3	House construction		Economic Rehabilitation Assistance (ERA)					10.
4	Shifting assistance		Shifting assistance					
5	Rehabilitation grant							9
	Are you ready to	resettle	Yes	1	No	2	Can't say	3
D.6.2	In case you are a er of the property; v mpensation would	what kind	Land for land	Property to property	Cash compensation	Part property and part cash	Commercial developments	Others Specify
	e 3 options in order erence)	of	1	2	3	4	5	6









Part - B - Socioeconomic Survey Questionnaire

D. 7. A.) INCOME AND EXPENDITURE (Per Month)

Income		Expenditure								
Sources	In Rupees	Items	In Rupees	Items	In Rupees					
Fishing		Food	33	Electricity/ Utilities						
Commercial		Cooking fuel	1 3	Water						
Service (Pvt./ Govt.)		Clothing	8	Social events/ Entertainment	3					
Livestock		Transport		Agriculture (labour tools						
Remittance (Money order etc.)		Healthcare Medicines/ Sanitation		Seeds/ Fertilizers/ Pesticides						
Others (Specify)		Remittance to Dependents outside Mumbai		Others (Specify)						
		Education			90					
Total		Rent		Total	4					

D. 7. B.) Periodic/ Occasional Expenses last 12 months & Average Monthly Savings

Expenditure	(Annually)	Average Monthly Savings
Items	In Rupees	In Rupees
Purchase of Durables	B .	
Clothing	0	,a c
Medical Treatment		
Repair of house	1	
Festivals		(I)
Travel (Outside)	8	
Marriages/ Ceremonies)		9
Any other		

D. 8. Indebtedness:

D.8.1	Are you in any debt	1-Yes; 2-No	
D.8.2	Loan Outstanding in	1-Banking Institutions; 3-Relatives;	2-Private Lenders- 4-others-
D.8.3	Loan Amount/s in (RS)	1-Bank; 3-Relatives;	2-Private Lenders 4-Others-
D.8.4	Reason for Loan 1-Agriculture; 2-Business / trade; 3- Medical Expenditure; 4-Wedding / family function; 5- House construction / repair; 6-Educational loan; 7- Others (specify)	1-Bank; 3-Relatives;	2-Private Lenders- 4 Others-
D.8.5	Asset Pledged/ Security (if any)	1-Bank; 3-Relatives;	2-Private Lenders 4-Others-

D.9	Economic Indicators:	
D.9.A	Part -A - House Conditions	We are the second of the secon
D.9.1	Type of roof	1-Thatched; 2- Tiled; 3- Concrete; 4- Bamboo
D.9.2	Type of wall	1-Thatched / Wooden / Tin; 2-Mud; 3-Brick; 4- Bamboo
D.9.3	Type of Floor	1-Mud; 2-Wooden; 3-Tiled; 4-Concrete
D.9.4	Ownership of the house	1-Own; 2-Rented
D.9.5	Do you have separate Kitchen	1-Yes; 2-No
D.9.6	Do you have separate toilet	1-Yes; 2-No
D.9.7	Do you have separate bathroom	1-Yes; 2-No
D.9.8	Is electricity available	1-Yes; 2-No; Number of Hours
D.9.9	Is drinking water available	1-Yes; 2-No; Number of Hours 1-House Tap; 2- Public tap/Hand pump; 3-Own bore/open well; 4-Common well; 5-Pond/Lake; 6-Other (specify)
D.9.10	Method of Cooking	1-LPG Gas; 2- Gobar Gas; 3-Kerosene; 4-Firewood; 6-Smokeless Chulha; 5- Others (specify)
D.9.11	Living in the house since (In case of <1-year mention 0)	

D.9.B	Availability of the following Asset in the House	•					
D.9.12	Television	Y	es	- 0	1	No	2
D.9.13	Fridge	Y	es	31	1	No	2
D.9.14	Washing Machine	Y	es	50 00 0	1	No	2
D.9.15	Facility for Hot water such as geyser or other	Yes	. 1	No	2	If yes please spec	ify
D.9.16	Cycle	Yes	1	No	2		188-





D.9.17	Two-Wheeler			- 1	Yes	8 1	1 1	No.	2	If yes please	Mention	
D.9.18	Four-Wheeler				Yes	8	1 1	No	2	If yes please	Mention	
D.9.19	Mobile Phone				Yes	1	1 1	No	2	88		
D.9.C	Accessibility to Public Ame	nities (Fa	acilities)							Accessibilitie	es (Yes/N	0)
D.9.20	Hospital/Dispensary	and a side bis								A CONTRACTOR OF THE PARTY OF TH	A STATE OF THE PARTY OF THE PAR	200
D.9.21	Educational institution									ñ		
D.9.22	Bank/ATM									8		
D.9.23	Post Office											
D.9.24	Police Station									ĺ.		
D.9.25	Anganwadi									ĺ.		
D.9.D	Health Status of Children		*									
-		The second second		-	112111		11.112.111	-	4000			4 4 4 4 4
D.9.26	During illness children get their treatment at	Practi	tioners;	5 - 5	Self-m	edic	ation	6	- Tr	 Pharmacy; aditional medic itional Practices 	ine; 7 -	
D.9.26 D.9.27		Practi Practi	tioners;	5 - 5	Self-mopathy	edic	ation	6	- Tr	aditional medic	cine; 7 - d/others)	
SERVICE THE C	their treatment at	Practi Practi Own	tioners; t	5 - 8 omed	Self-mopathy	nedic y/ Ay Marke	ation rurved et	6 ta /	- Tradi	aditional medic itional Practices For Children	cine; 7 - d/others)	Alternate
D.9.27	their treatment at Access to food	Practi Practi Own	tioners; t tioners (h Grown 1 - Yes	5 - 8 omed	Self-m opathy	nedic y/ Ay Marke	ation rurved et	6 ta /	- Tradi	aditional medic itional Practices For Children Anganwadi	cine; 7 - d others)	Alternate 3
D.9.27 D.9.28	Access to food Food Availability throughout the Status of Malnutrition among	Practi Practi Own the year	tioners; t tioners (h Grown 1 - Yes	5 - S some 1 2 -	Self-m opathy	nedic y/ Ay Marke	ation rurved et	6 ta /	- Tradi	aditional medic itional Practices For Childrer Anganwadi re Vaccinated	others)	3 2 - No
D.9.27 D.9.28 D.9.30 D.9.31	Access to food Food Availability throughout the Status of Malnutrition among Children In children's' diet Milk, curd, fr	Practi Practi Own the year ruits, vege cluded	tioners; tioners (h Grown 1 - Yes Y etables,	5 - S some 1 2 -	Self-mopathy No	nedic y/ Ay Marke D.9	ation rurved et .29 C	6 fa / 2 hild	- Tradi	aditional medic itional Practices For Childrer Anganwadi re Vaccinated	others)	3 2 - No
D.9.27 D.9.28 D.9.30	Access to food Food Availability throughout the Status of Malnutrition among Children In children's' diet Milk, curd, freggs, fish, chicken etc. are ince	Practi Practi Own the year ruits, vegecluded urity in the	tioners; tioners (h Grown 1 - Yes Y etables,	1 2 -	Self-mopathy No	nedic y/ Ay Marke D.9	ation rurved et .29 C	6 fa / 2 hild	- Tradi	aditional medic itional Practices For Childrer Anganwadi re Vaccinated	others)	Alternate 3 2 - No 2

Provide a hand sketch drawing indicating the dimensions of the property (structure/land) in this blank space below:

Signature of Respondent/HH & Date

Signature of Surveyor & Date





Summary of the Right to Fair Compensation and Transparency in Land Acquisition, Rehabilitation and Resettlement Act, 2013





Annexure 4: Summary of the Right to Fair Compensation and Transparency in LandAcquisition, Rehabilitation and Resettlement Act, 2013

- 1. The Right to Fair Compensation and Transparency in Land Acquisition, Rehabilitation and Resettlement Act, 2013 has been effective from January 1, 2014 to the whole of India. The Act repealed the Land Acquisition Act, 1894.
- 2. The aims and objectives of the Act include: (i) to ensure, in consultation with institutions of local self-government and Gram Sabha established under the Constitution of India, a humane, participative, informed and transparent process for land acquisition for industrialization, development of essential infrastructural facilities and urbanization with the least disturbance to the owners of the land and other displaced families; (ii) provide just and fair compensation to the displaced families whose land has been acquired or proposed to be acquired or are affected by such acquisition; (iii) make adequate provisions for such displaced persons for their rehabilitation and resettlement; (iv) ensure that the cumulative outcome of compulsory acquisition should be that displaced persons become partners in development leading to an improvement in their post-acquisition social and economic status and for matters connected therewith or incidental thereto.
- 3. Section 27 of the Act defines the method by which market value of the land shall be computed under the proposed law. Schedule I outlines the proposed minimum compensation based on a multiple of market value. Schedule II through VI outline the resettlement and rehabilitation entitlements to land owners and livelihood losers, which shall be in addition to the minimum compensation per Schedule.
- 4. Preparation of Social Impact Assessment Study under section 4(1): it is obligatory for the appropriateGovernment intends to acquire land for a public purpose to carry out a Social Impact Assessment study in consultation with concern Panchayat, Municipality or Municipal Corporation, as the case may be, at village level or ward level in the affected area. The Social Impact Assessment study report shall be made available to the public in the manner prescribed under Section 6.
- 5. **Notification under Section 11** (1): Whenever, it appears to the appropriate Government that land in any area is required or likely to be required for any public purpose, a notification to that effect along with details of the land to be acquired in rural and urban shall be published in the official Gazette in two daily newspapers circulating in the locality of such area of which one shall be in the regional language; in the local language in the *Panchayat*, Municipality or Municipal Corporation, as the case may be and in the officers of the District Collector, The Sub-divisional Magistrate and the *Tehsil*; uploaded on the website of the appropriate Government in the affected areas.
- 6. **Hearing of Objection under section 15** (1): any person interested in any land which has been notified under sub-section (1) of section II, as being required or likely to be required for a public purpose, may within sixty days from the date of the publication of the





preliminary notification makeshis/ her objection, if any, to the collector in writing and shall be heard by the collector or by any person authorized by him/her in this behalf or by an Advocate. After hearing all such objections and after making such further inquiry, if any, as he/she thinks necessary, either make a report in respect of the land which has been notified under sub-section (1) of Section II, or make different reports in respect of different parcels of such land, to the appropriate Government, containing his/her recommendations on the objections, together with the records of the proceedings held by him/her along with a separate report giving therein the approximate cost of land acquisition, particulars as to the number of displaced families likely to be resettled, for the decision of that Government.

- 7. **Publication of declaration and summary of Rehabilitation and Resettlement under Section 19** (1): when the appropriate Government is satisfied, after considering the report, if any, made under sub- section (2) of Section 15, that any particular land is needed for a public purpose, a declaration shall be made to that effect, along with a declaration of an area identified as the "resettlement area" for the purpose of rehabilitation and resettlement of the displaced families. It is obligatory for the State to publish declaration in the official Gazette; in two daily newspapers circulating in the locality of such area of which one shall be in the regional language; in the local language in the *Panchayat*, Municipality or Municipal Corporation, as the case may be and in the offices of the District Collector, The Sub-Divisional Magistrate and the *Tehsil*; uploaded on the website of the appropriate Government; in the affected areas.
- 8. After declaration the Collector shall take order for acquisition. The Collector then causes the land to be marked out, measured and planned. The Collector then causes public notice to be given at convenient places on or near the land to be taken, stating the intention of the Government to take possession of the land, and that claims to compensation may be made.
- 9. **Enquiry and Land Acquisition award by Collector under Section 23:** on the day so fixed, or any otherday to which the enquiry has been adjourned, the Collectors shall proceed to enquire into the objections (if any) which any person interested has stated pursuant to a notice given under section 21, to the measurements made under Section 20, and into the value of the land at the date of the publication of the notification, and into the respective interest of the persons claiming the compensation and rehabilitation and resettlement, shall make an award under his/ her hand of:
 - i. the true area of the land;
 - ii. the compensation as determined under Section 27 along with Rehabilitation and Resettlement award as determined under Section 31 and which in his/her opinion should be allowed for the land, and;
 - iii. the apportionment of the said compensation among all the persons known or believed to be interested in the land, of whom, or of whose claims, he has information, whether or not they have respectively appeared before him.





- iv. **Period within which an Award shall be made:** under Section 25, it is obligatory for the Collectors to make an Award within a period of twelve months from the date of publication of the declaration under Section 19 and if no Award is made within the period, the entire proceedings for the acquisition of the land shall lapse.
- 10. **Determination of market value of land by Collector under Section 26 (1):** The Collector shall adopt the following criteria's in assessing and determining the market value of the land, namely:
 - i. the market value, if any, specified in the Indian Stamp Act, 1899 for the registration of sale deeds or agreements to sell, as the case may be, in the area, where the land is situated; or
 - ii. the average sale price for similar type of land situated in the nearest village or vicinity area; or
 - iii. consented amount of compensation as agreed upon under sub-section (2) of section 2 in case of acquisition of lands for private companies or for public private partnership projects. Wherever is higher.
- 11. **Determination of amount of Compensation under section 27:** The Collector having determined the market value of the land to be acquired shall calculated the total amount of compensation to be paid to the landowner (whose land has been acquired) by including all assets attached to the land.
- 12. **Determination of value of things attached to land or building under section 29 (1):** The Collector in determining the market value of the building and other immovable property or assets attached to the land or building which are to be acquired, use the services of a competent engineer or any other specialist in the relevant field, as may be considered necessary by him/her. Under Section 29 (2), the Collector for the purpose of determining the value of trees and plants attached to the land acquired, use the services of experienced persons in the field of agriculture. In the same manner, the Collector under Section 29(3), for the purpose of assessing the value of standing crops damaged during the process of land acquisition, may use the services of experience persons in the field of agriculture.
- 13. Rehabilitation and Resettlement Award for displaced families by Collector under Section 31(1) of Section V: The Collector shall pass Rehabilitation and Resettlement Awards for each displaced family in terms of the entitlements provided in the second schedule. As per Section 31 (1), the Rehabilitation and Resettlement Award shall include all the following, namely;
 - i. Rehabilitation and resettlement amount payable to the family;
 - ii. Bank account number of the person to which the rehabilitation and resettlement awardamount is to be transferred;
 - iii. Particulars of house site and house to be allotted, in case of displaced families;



- iv. Particulars of the land allotted to the displaced families;
- v. Particulars of one-time subsistence allowance and transportation allowance in case ofdisplaced families;
- vi. Particulars of payment for cattle shades and petty shops;
- vii. Particulars of one-time amount to artisans and small traders;
- viii. Details of mandatory employment to be provided to the members of the displaced families;
- ix. Particulars of any fishing rights that may be involved;
- x. Particulars of annuity and other entitlements to be provided;
- xi. Particulars of special provisions for the scheduled caste and the scheduled tribes to be provided.
- 14. **Special powers in case of urgency to acquire land in certain cases under Section 40 (1):** in case of urgency, whenever the appropriate Government so directs, the Collector, though no such award has been made, may, on the expiration of thirty days from the publication of the notice mentioned in section 21, take possession of any land needed for a public purpose and such land shall thereupon vest absolutely in the Government, free all encumbrances.
- 15. **Special Provision for Scheduled Caste and Scheduled Tribes under Section 41 (1):** as far as possible, no acquisition of land shall be made in the Scheduled Areas. As per section 41 (2), where such acquisition does take place it shall be done only as a demonstrable last resort. As per section 41 (3), in case of land acquisition in Scheduled Area, the prior consent of the concern *Gram Sabha* or the *Panchayats* or the autonomous District Councils shall be obtained.
- 16. In case of a project involving land acquisition on behalf of a Requiring Body which involves involuntary displacement of the Scheduled Caste or the Scheduled Tribes families, a Development Plan shall be prepared (section 41 [4]). As per section 41 (5), the Development Plan shall also contains program for development of alternate fuel, fodder and non-timber forest produce resources on non-forest lands within a period of five years.
- 17. In case of land being acquired from members of Scheduled Caste or the Scheduled Tribes, at least one-third of the compensation amount due shall be paid to the displaced families initially as first installment and the rest shall be paid after taking over of the possession of the land. The displaced families of the Scheduled Tribes shall be resettled preferably in the same Scheduled Area in a compact block so that they can retain their ethnic, linguistic and cultural identity.
- 18. Under Section 42 (1), all benefits including the reservation benefits available to Scheduled Caste and the Scheduled Tribes in the affected areas shall continue in the resettlement area.



Direct Purchase Policy of Assam, 2021





পঞ্জীভুক্ত নম্বৰ - ৭৬৮ /৯৭



THE ASSAM GAZETTE

অসাধাৰণ EXTRAORDINARY প্ৰাপ্ত কৰ্ত্তত্বৰ দ্বাৰা প্ৰকাশিত PUBLISHED BY THE AUTHORITY

নং 53 দিশপুৰ, শুক্ৰবাৰ, 22 জানুৱাৰী, 2021, 2 মাঘ, 1942 (শক) No. 53 Dispur, Friday, 22nd January, 2021, 2nd Magha, 1942 (S. E.)

GOVERNMENT OF ASSAM ORDERS BY THE GOVERNOR PUBLIC WORKS ROADS (DEVELOPMENT A-1 BRANCH) DEPARTMENT

NOTIFICATION

The 20th January, 2021

No. DA5R.80/2020/3.-The Governor of Assam is pleased to order "Land acquisition through direct purchase by way of negotiated settlement for improvement and upgradation of State Highways and Major District Roads under Asom Mala Program and Externally Aided Projects (EAPs)" as enunciated in the enclosed document in Annexure 1. It will come into force with effect from the date of publication in the Assam Gazette and will remain in operation till such time as the State Government may consider fit and proper. The Government also reserves the right to make any amendment to the Policy from time to time.





Annexure-1

Land acquisition through Direct Purchase by way of negotiated settlement for improvement and upgradation of State Highways and Major District Roads under Asom Mala Program and Externally Aided Projects

- Government of Assam has initiated the flagship program Asom Mala for improvement and
 widening of State Highways and Major District Roads. It would be a large and prestigious long-term
 road infrastructure development program which in addition to State funded works, would also
 include several Externally Aided Projects (EAP) under its umbrella. The works under Asom Mala
 would involve big highway contracts with substantial land acquisition. The readiness criteria for
 EAPs require completion of 50% of land acquisition for a project before loan negotiation. Ministry
 of Road Transport & Highways (MoRTH) stipulates 90% land availability before starting the works.
- 2. The Right to Fair Compensation and Transparency in Land Acquisition, Rehabilitation and Resettlement Act, 2013 (RFCTLARRA) enacted by Government of India, with effect from 1st January 2014, superseded all previous land acquisition Acts and Rules in India. It includes provision for Rehabilitation and Resettlement (R&R) of project affected families and persons in addition to cost of acquiring land. The State of Assam made the Assam RFCTLARR Rules 2015 on the provisions of the RFCTLARR Act, 2013 with a number of sequential compulsory processes, involvement of number of bodies as well as statutory waiting time between different processes. Acquisition of land as per the general procedure laid down in the said Act and Rules require a very long time from Notification to possession of land.
- Asom Mala being a fiagship programme of Government of Assam, calls for expeditious acquisition
 of land for speedy implementation of the programme. Section 46(1) of the RFCTLARRA has been
 considered for direct purchase of land for the programme.
- 4. Government of Assam has adopted land acquisition through Direct Purchase by way of negotiated settlement for improvement and upgradation of State Highways and Major District Roads under Asom Mala Program and Externally Aided Projects. The important steps and features of the Direct Purchase include the following:
 - 4.1. Step 1: The Requisitioning Department i.e. PWRD shall finalise the minimum extent of land required for each road project under Asom Mala and EAP. The Requisitioning agency shall give the requisition to the concerned Deputy Commissioner/District Collector (DC) in Form-A.
 - 4.2. Step 2: A District level Land Purchase Committee (DLLPC) under chairmanship of concerned DC is to be constituted for direct purchase of land as well as fixation of market value, etc. The DLLPC will be constituted of the following concerned persons:
 - · Deputy Commissioner/District Collector Chairman
 - Additional Deputy Commissioner (Revenue) Member Secretary
 - Executive Engineer, PWRD Member
 - Executive Engineer, Building, PW (Bldg & NH) Deptt. Member
 - · Revenue Circe Officer Member
 - Sub-Registrar Member
 - Representatives from other departments, as decided by the Convener





- 4.3. Step 3: Concerned Revenue Circle Officer, concerned Executive Engineer of PWD (Building) along with representative of Requiring Department will conduct joint inspection of the requisite land. The area of the land and immovable properties attached on it will be measured and mapped.
- 4.4. Step 4: General notice shall be issued by the District Level Land Purchase Committee inviting the attention of the land owners regarding purchase of the land.
- 4.5. Step 5: The owners of the land who may agree to sell the land may be identified and a list may be prepared after ascertaining the actual owner of the land.
- 4.6. Step 6: The list may be published inviting objections, if any, regarding interest and ownership of the land, etc. There may be one (1) month of waiting period for receiving objections from the Land Owners, if any.
- 4.7. Step 7; DLLPC will prepare the valuation of land and assets. The requisitioning agency may also define a few typical immovable assets of different categories and fix the guidance price through appropriate authority. This price of the assets attached to the land may be calculated on pro-rata basis on typical immovable assets mentioned above.
- 4.8. Step 8: The valuation of the land and assets, if any thereon, the particulars of the land, name of owners, etc. shall be prepared.
- 4.9. Step 9: The Direct Purchase Price shall be 25% higher on the compensation calculated as per provisions of Section 26 to 30 & Schedule I of RFCTLARR Act 2013 with multiplier of market rate of land defined through the Assam Land Acquisition Notification No. RLA 300/2013/Pt-II/7 dated 22nd December, 2014 (in compliance with Section 26 (2) and Serial 2 of First Schedule of RFCTLARR Act 2013). The R&R benefit will be deemed included in it.
- 4.10. Step 10: On completion of the Statutory waiting period specified in step 6, the DLLPC will inform the respective land owners, who are interested or not raising any objections for Negotiation.
- Step 11: Pre-informed negotiation(s) with the respective Land Owners will be carried out by DLLPC.
- 4.12. Step 12: The settlement reached in the negotiation shall be recorded as Agreement through Form-B and Form-C for land owners and for interested persons other than land owners, if any, respectively. An undertaking may be signed by the land owners declaring that they will not claim for payment of higher compensation in any court of law or any other forum and shall abide by the sale agreement finalized by the DLLPC. The land owners and other interested persons have to provide their electronic transfer details through electronic transfer mode.
- 4.13. Step 13: The Deputy Commissioner/ District Collector may requisition necessary funds from the Requiring Department.
- 4.14. Step 14: The Deputy Commissioner/ District Collector shall make an Award according to the terms of such Agreement by the DLLPC. The possession of the Land is taken through paying the negotiated Price directly to the land owners or interested persons other the land owner, if any, through electronic transfer to their respective bank accounts.





- 4.15. Step 15: The list of the rightful land owners so prepared may be communicated to the concerned Sub-Registry Office for registration of Conveyance Deed. The Stamp duty in the Indian Stamp Act, 1899, will be exempted, in respect of instrument executed by, or on behalf of, or in favour of Government.
- 4.16. Step 16: The concerned Deputy Commissioner/ District Collector will transfer the land in favour of the Requisitioning Agency.
- 4.17. Step 17: In the event of any owner refusing to sell the land or any of the owners has objected or not interested with the direct purchase through negotiation, the respective land may be acquired through land acquisition process of Assam Right to Fair Compensation and Transparency in Land Acquisition, Rehabilitation and Resettlement Rules 2015.
- The cost of Direct Purchase Price and process of Direct Purchase shall be borne by the Requisitioning Agency.
- 6. The Direct Purchase method will be all encompassing and inclusive of all compensation and R&R benefits, as specified in 2nd & 3rd Schedule of RFCTLARR Act 2013 or in R&R benefits of Multilateral Development Banks for Titleholders. The price of land shall be fixed based on negotiations and mutual consent, hence no separate rehabilitation and resettlement benefits shall be payable to the land owners.
- The Rehabilitation & Resettlement and Entitlements for non-Titleholders shall be considered separately, if applicable as per the guidelines of External Funding Agencies for EAPs.
- The formats for application and other requisition forms are enclosed as Annexure 2. The procedure for calculating the Direct Purchase Price of land, and other properties attached with it, is provided in Annexure 3.





-		THIS HOUSEN O	AZETTE, EXTR	nomanni,	JALI TOTAL	0220	31
						Ann	exure 2
			For	rm-A			
			Requisition for	Land Acquisition	Ĕ		
No.	7					Date	
Fron	3 =	<designation></designation>					
		< Requiring body>					
То	38	<the commi<br="" deputy=""><district name=""></district></the>	ssioner/ District Co	ollector>			
			_ project/ purpose	e and the details	are furnish	ed in Appendix	
lon	-	wo copies of tracing r					
info		certified that the re and assistance will be					ecessary
offic		requisite Price for d	irect purchase fin	alised through n	egotiation v	will be deposited	I in your
	417450000	Appendix 1, 2 & 3 & tv	wo copies of Tracir	ng Map in 1:3960	scale.		
Ette	Daure. P	ppenon 4, 6 st - 5 11		•		Yours fa	aithfully,
							gnation>
						<requirir< td=""><td>ng Booy></td></requirir<>	ng Booy>
Mer	no No.					Date	
	y to:						
1.		mmissioner and Spe ation.	cial Secretary to t	the Government	of Assam,	PWRD for favou	r of kind
2.		mmissioner and Secr formation.	etary to the Gove	rnment of Assam	, Revenue (Department, for	favour o
						<des< td=""><td>ignation:</td></des<>	ignation:

<Requiring Body>



			100000	ndix 1 to Form isition for Land					
i)	Name of the	e District							
ii)	Name of the	e Project					_		
iii)	Details of R	equisition of Lan	ad						
Distric	t			Reve	nue Circle				
3 1/10	lage/ Ward	Rural/ Urban	Mouza	Dag No.	Area to be		Boun	daries	
-	inge/ waru	normy ordan	mouta	Dag No.	acquired	N	5	E	W
+									
ļ					-				_
		gious structures, ns for such inclu			required for Ac	quisitio	n? (Yes	/ No)_	
	7107					7.7	_		
-								-	



THE ASSAM GAZETTE, EXTRAORDINARY, JANUARY 22, 2021

313

Appendix 2 to Form A Certificate with Requisition for Land

(1)	Certified that the project for which the land is required has administratively approved vid Department Letter No.: dated for direct purchase through negotiation with the land owners.
(2)	The estimated cost of the land is of Rs and necessary budget was sanctioned an
	funds are available towards cost of acquisition through direct purchase.
(3)	The Department undertakes to pay full amount in case of award by the District Level Land Purchas
	Committee (DLLPC), Rehabilitation and Resettlement Authority/ High Court/ Supreme Court as an
	when asked to do so by the Deputy Commissioner/ District Collector/ Appropriate Government.
	<designation< td=""></designation<>
	<requiring body<="" td=""></requiring>





For	rm-B: Agreement with Lar	d Owner	
hereinafter called the 'owner' (which	expression shall unless re	20 between pugnant to the context or meaning the	re o
		ncy represented by rt and recommended by District Level	
AND WHEREAS the right, titl hereinafter called the said land/ lands		vner/ owners in the following land/	land
	이 없다면 하는데 하는데 나는데 아니다 그 때문에 되었다.	erty or having an interest therein capab conveyed in the following shares, that	
(1)	S/D/W of	Share	
(2)	S/D/W of	Share	4
(3)	S/D/W of	ShareShare	
	overing Acres	in Village/ Wa	
			rd o
		rporation Sub-div	
mmovable property/ assets attached under the Act and over and above of	to the said land and value these, there are incentive	set value of the land including value of e of standing tree and crops, solatium, of direct purchase which also includes same among themselves as herein	etc.
AND WHEREAS the Owner have	e no intention to raise any	dispute regarding the contents and ma	nnei
of this Agreement and the owner have the compensation, contents and manne		reference to any court or authority, as forcerned.	ar as
		Signatures of the Land Ow	ners
		1.	
		2.	
		3.	
Signature of Requisitioning Agency			
		Attested by Member Secre	



THE	E ASSAM GAZETTI	E, EXTRAORI	DINARY, J	ANUARY 22	, 2021 315
Fo	rm-C: Agreement with	h Interested Per	sons other t	han the Land O	wner
An agreeme	ent made this	day of	20	between	
	nterested' (which expr accessors and assig hereinafter called	gnees) and t	he Requis	sitioning Agen	
by District Level Lan	nd Purchase Committee	e (DLLPC).			
	REAS the right, title a			owners in the	following land/ lands
Where the	land/ lands are held b	by the intereste	d party/ pa	rties under the	owners named herein
above with respecti	ive terms and nature o	of interest:			
(1)	S/D/W of	De	efinite Term	s and nature of	interest
(2)	S/D/W of	De	finite Term	s and nature of	interest
	S/D/W ofS/D/W of				
AND WHER	S/D/W of EEAS the Owner and the	De he Requisitioning	efinite Term	s and nature of	ent of compensation at
AND WHER Rsas a Lump-sum deal	S/D/W ofS/D/W of	he Requisitioning ring Acres ality/ Municipa	g Agency ag	s and nature of reed for payme in tion	ent of compensation at Village/ Ward of Sub-division
AND WHER Rsas a Lump-sum deal	S/D/W ofS/D/W of	he Requisitioning ring Acres ality/ Municipa	g Agency ag	s and nature of reed for payme in tion	ent of compensation at Village/ Ward of Sub-division
AND WHER Rs	S/D/W ofS/D/W of	he Requisitioning ering Acres ality/ Municipa eal represents th	g Agency ag	s and nature of reed for payme intiontion and Resett	ent of compensation at Village/ Ward of Sub-division tlement benefits as per
AND WHER Rs	S/D/W of	he Requisitioning ering Acres ality/ Municipal represents the erities have no interest.	g Agency ag Il Corpora e Rehabilita	reed for payme in tion ition and Resett	ent of compensation at Village/ Ward of Sub-division tlement benefits as per
AND WHER Rs. as a Lump-sum deal Dist the provisions. AND WHER and manner of this	S/D/W ofS/D/W of	he Requisitioning ering Acres ality/ Municipa eal represents the erties have no introwner have no	g Agency ag Il Corpora e Rehabilita ention to ra	s and nature of treed for payme intiontion and Resettition and resettitise any dispute if making a refe	village/ Ward or Sub-division alement benefits as per regarding the contents are court or cou
AND WHER Rs. as a Lump-sum deal Dist the provisions. AND WHER and manner of this	S/D/W of	he Requisitioning ering Acres ality/ Municipa eal represents the erties have no introwner have no	g Agency ag Il Corpora e Rehabilita ention to ra	s and nature of treed for payme intiontion and Resettition and resettitise any dispute if making a refe	village/ Ward or Sub-division alement benefits as per regarding the contents are court or cou
AND WHER Rs. as a Lump-sum deal Dist the provisions. AND WHER and manner of this	S/D/W ofS/D/W of	he Requisitioning ering Acres ality/ Municipa eal represents the erties have no introwner have no	g Agency ag al Corpora e Rehabilita ention to ra intention o	s and nature of treed for payme intiontion and Resett ise any dispute of making a referement are co	village/ Ward of Sub-division all Sub-division dement benefits as per regarding the contents arence to any court of incerned.
AND WHER Rs. as a Lump-sum deal Dist the provisions. AND WHER and manner of this	S/D/W ofS/D/W of	he Requisitioning ering Acres ality/ Municipa eal represents the erties have no introwner have no	g Agency ag al Corpora e Rehabilita ention to ra intention o	s and nature of treed for payme intiontion and Resett ise any dispute of making a referement are co	village/ Ward or Sub-division alement benefits as per regarding the contents are court or cou
AND WHER Rs. as a Lump-sum deal Dist the provisions. AND WHER and manner of this	S/D/W ofS/D/W of	he Requisitioning ering Acres ality/ Municipa eal represents the erties have no introwner have no	g Agency ag al Corpora e Rehabilita ention to ra intention o	reed for payme in tion ition and Resett ise any dispute if making a referement are co	village/ Ward of Sub-division all Sub-division dement benefits as per regarding the contents arence to any court of incerned.

Signature of Requisitioning Agency

Attested by Member Secretary District Level Land Purchase Committee





Annexure-3

Calculation of Direct Purchase Price

The Compensation of Land Acquisition as per Section 26 to 30 of the RFCTLARR Act 2013 is shown below:

Section 26 of RFCTLARR Act 2013

- a) The base rate of land (Sub-section (1) of Section 26 of RFCTLARR Act 2013) will be determined by the highest value among:
 - The market value, if any, specified in the Indian Stamp Act 1899 for the registration of sale deeds
 or agreements to sell, as the case may be, in the area, where the land is situated;
 - The average sale price of similar type of land situated in the nearest village or nearest vicinity area; and
 - Consented amount of compensation as agreed upon under sub-section (2) of section 2 of RFCTLARR Act 2013 in case of acquisition of lands for private companies or for public private partnership projects
- b) The market value of land shall be multiplied by a factor (Sub-section (2) of Section 26 of RFCTLARR Act 2013), of i) 1.00 (One) for land in urban areas or, ii) 1.5 (one and half) if the radial distance of the land is up to 10 km from the nearest urban area or, iii) 2.00 (two) if the radial distance of the land is beyond 10 km from nearest urban area (Ref. Notification No. RLA 300/2013/Pt-II/7 dated 22nd Dec 2014 of Govt. of Assam)

2. Section 29 of RFCTLARR Act 2013

- a) Market value of building and other immovable property and assets attached to the land will be calculated by the competent Engineer or any other specialist in the relevant field (Ref. sub-section (1) of Section 29).
- b) Value of trees and plants attached to the land will be calculated by the experienced persons in the field of agriculture, forestry, horticulture, sericulture or any other relevant field, as the case may land (Ref. sub-section (2) of Section 29).
- value of standing crops damaged during the process of land acquisition will be calculated by the experienced persons in the field of agriculture (Ref. sub-section (3) of Section 29).

3. Section 30 of RFCTLARR Act 2013

- a) A Solatium of 100% on the compensation amount of land, immovable assets attached with the land and standing crops will be added to determine the total compensation (Ref. sub-section (1) of Section 30 of RFCTLARR Act 2013)
- Individual awards detailing the particulars of compensation and details of payment of compensation as specified in Schedule I of the RFCTLARR Act 2013 will be issued (Ref. sub-section (2) of Section 30 of RFCTLARR Act 2013)
- c) The land value defined u/s 26 of RFCTLARR Act 2013, will also attract an amount calculated at 12% per annum for the period commencing on and from the date of notification till the date of award (Ref. sub-section (3) of Section 30 of RFCTLARR Act 2013).



317

4. Simple valuation of immovable assets attached to the land

To facilitate quicker and simpler valuation on immovable assets on the land to be acquired, a few typical specifications of different categories of all possible immovable assets, attached to land may be defined. The guidance price of these typical assets may be prepared and vetted through appropriate authority. The valuation of immovable assets attached to the land will be calculated on pro-rata basis of the guidance price, without depreciation, of the respective asset.

5. Direct Purchase Price

The land owners will get an incentive of 25%, inclusive of R&R Benefits, on the compensation calculated as per provisions of Section 26 to 30, Valuation of immovable assets & Schedule I of RFCTLARR Act 2013, as he has readily agreed to be a part of the project.

The Price of Direct Purchase (DP) will be:

$$DP = 2.5 \times \{\{R \times M \times A\} + \{B + O\}\} + \{0.12 \times Y \times \{\{R \times M \times A\} + \{B + O\}\}\}$$

where:

R is the base rate of Land
M is the Multiplier
A is the affected area
B is the market value of Buildings
O be cost of all immovable assets & standing crops
Y¹ is the year from date of notification to award of compensation

The Direct Purchase method will be all encompassing and inclusive of all compensation and R&R benefits, as specified in 2nd Schedule of RFCTLARR Act 2013 or in R&R benefits of Multilateral Development Banks (MDBs) for Titleholders. The purchase price of land shall be fixed based on negotiations and mutual consent, hence no separate rehabilitation and resettlement benefits shall be payable to the land owners.

RAJESH KEMPRAI,

Commissioner & Special Secretary to the Government of Assam, Public Works (Roads) Department.

Guwahati: Printed and Published by the Director, Directorate of Printing & Stationery, Assam, Guwahati-21.

Extraordinary Gazette No. 105 - 50 + 10 - 22 - 01-2021. (visit at - dpns.assam.gov.in)



Whole number or proper or improper fraction, as the case may be



Annexure 6 Labour Management Plan





Introduction

This Plan describes the requirements for the civil contractors about labour and working conditions applicable during the design, construction, and decommissioning phases of the ASOM-MALA project. It aims to ensure the management and control of activities that may pose labour-related risks. This Plan setsout potential impacts and consequences and describes how they will be mitigated.

Scope

This Plan describes the requirements and expectations in terms of compliance, reporting, roles, supervision, and training with respect to labour and working conditions, including camp accommodation. It covers all production activities for Upstream Facilities, the Pipelines, and the Power Plant. This Plan is expected to be adopted and applicable to all civil contractors.

Objectives

The objectives of this Plan are to:

- Promote fair and equitable labour practices for the fair treatment, non-discrimination and equal opportunity of workers.
- Establish, manage, and promote a healthy management-worker relationship.
- Protect workers' rights including migrant and third-party workers.
- Promote healthy, safe, secure, and comfortable accommodation that does not impact negatively on the communities in the surrounding area.



Labour and Working Conditions Management Plan

Sub- category	Worker impacts\risks	Project impacts\risks	Mitigation measures	Monitoring	Monitoring frequency	Responsibility
Recruitment andselection – how workers enter the organisation.	Perception of unfairrecruitment and selection practices.	Community tensions – stopwork practices that affect productivity.	Human Resources policy and/or procedure that covers recruitment andselection processes including at least: Selection criteria of each position Method of recruitment Places of recruitment Transparency clauses Use of Landowner Company\Integrated Land Group structures National content strategy that is transparent, well communicated and implemented to: Maximize work opportunities for local citizens and recruit in accordance with the geographic priorities determined by the production organization	Assessment	Quarterly Monthly	Contractor
			Enhance local employees' skills base through training and development programs			



Sub- category	Worker impacts\risks	Project impacts\risks	Mitigation measures	Monitoring	Monitoring frequency	Responsibility
	Recruitment of individuals who, by virtue of age, wouldbe exposed to hazardous situations and be subject to impaired social development.	Increased health and safety risk to workforce, potential noncompliancewith national labour laws,and reputational risk to Project.	Human Resources and contracting policies and/or procedures that cover recruitment and selection processes that specifically address issues associated with child labour.	Verification	Biannually	PWD/ Contractor
Conditions of employment -salaries/ wages/ benefits.	Perceptions that wages, salaries andbenefits are poor orthat foreigners are treated better and receive better conditions of employment.	Industrial action - work stoppages, absenteeism,sit- ins, sabotage.	Human Resources policy and/or procedure that describes at least the following: Contract arrangements and content Equal pay for equal work How wage surveys will be conducted to assess local conditions and industry averages Process for pay increases Work bands and parallel pay scales	Verification	Quarterly	Contractor
			An effective employee complaints/grievance process.	Assessment	Monthly	Contractor
Labour relations – cultural	• Different cultures meeting	Conflict arises between	Cultural awareness programs during induction and 'lunch and learns'.	Verification	Quarterly	Contractor
diversity.	in the workplace - feelings of	different cultures or tribes	Supervisors to undergo compulsory cultural awareness training.	Verification	Quarterly	Contractor



	distrust and suspicion of other cultural groups • Perception that one's culture is not respected or valued	resulting in tension, which could lead to violence and work stoppages. • Foreign workers feel threatened and leave, resulting in skills gap	 A code of conduct to cover: Respect for different cultures Acknowledgement of cultural differences in respect to diet, religious ceremonies and so forth Non-discrimination and equal opportunity Harassment, types and consequences Community "do's and don'ts" 	Verification	Quarterly	Contractor
Labour relations – conflict handling.	Workers feel aggrieved and don't know how to vent their grievances.	Workers embark on variousforms of industrial action. They take matters into theirown hands, which results inviolence and conflict that affects workplace harmony.	Human Resources policy and/or procedure that contains at least: • A worker grievance procedure • A disciplinary procedure • Workplace rules and regulations • A demobilization procedure • Industrial action handling protocols Workers to be informed of these procedures during induction training. Supervisors to undergo training on allthese procedures. Female grievance officers are made available tofemale members of the workforce. Metrics with leading and lagging indicators to be kept in order to highlight labour relations areas in need of remedial action.	Assessment	Monthly	Contractor
Labour relations – worker engagement mechanisms.	Workers are not informed of activities or	Industrial action due to rumours or incorrect	Effective communication and engagement mechanisms including atleast the following:	Assessment	Monthly	Contractor



	events that affect them • Workers are unable to communicate collective issues that bother them • Rumours\ misinformation spreads that concerns workers	perceptions Poor morale and an unproductive workforce	 Worker committees Regular written communications that go to all workers describing relevant operations activities Use of notice boards. Use of toolbox talks. Ongoing supervisor-led communications Workers have the right to form or joina workers' organization such as a union. 			
Project retrenchment effects on construction activities.	Loss of work and associated resentment towards Contractors Increased unemployme nt Community and household-level adjustments from cash- based to subsistence-based livelihoods for many demobilised workers Family and community impacts	 Increase in lawlessness of communities posing security threats for operations Decrease in morale of existing workers, leading to loss of productivity Blockades and disruption to supplylines Damage to Project assets resulting from retribution 	Comprehensive retrenchment procedure and strategy, which includes: • Timing and number of workers to be retrenched – a staggered approach • A communications strategy to minimise misinformation and rumours • Alignment with community development activities • Complaints/grievance process to facilitate employee and contractor dispute resolution relating to retrenchment • Personal viability training • Engagement and consultation of relevant stakeholders, including families of retrenched workers Consistent application of retrenchment packages to minimise the risk of inequitabletreatment	Assessment	Quarterly	PWD/ Contractor



Labour Accomm	generated through loss of work by community/ family members	anagement				
Labour accommodation building specifications (camps).	Accommodation is considered substandard which leads to discontent amongst the residents and concerns about perceived health risks.	Workers have low morale and perceive The Contractor to not care about their welfare, which in turn affects motivation and productivity.	Build camps to the minimum camp specifications for production accommodation. In the event of new construction, the following Construction phase plans will be applied as necessary: • Minimum Health Requirements for Project Execution • Minimum Camp Specifications for Operations Accommodation • HSE Plan • Emergency Response Plan. • Security Management Plan	Verification	Quarterly	PWD/Monitoring Consultant
Camp management practices.	Residents do not live in harmony and the potential for conflict rises. Residents do not know how to complain or make agrievance.	Conflict escalates.	If a contractor is used to manage camps, they must have a proven trackrecord. Implement an induction program to beattended by all residents that covers at least the following: Camp rules and regulations Code of conduct Camp grievance mechanism Camp disciplinary procedure Complaints system for food,dining,	Verification	Monthly	Monitoring Consultant





housekeeping and maintenance Camp committee system	
Community relations cultural awareness	
Health, safety and security	
Keep committee minutes, records of	
all training conducted, complaints, grievances and breaches of	
discipline. Use this information to	
track trends and for remedial action	
purposes. Implement a mechanism for dialogue	
with camp residents on key issues	
such as food, dining, housekeeping,	
recreational activities and camp	
rulesand regulations. Undertake room allocations in an	
open and transparent manner using	
only employment seniority as a	
criterion. Keep separate but equal male and female accommodation.	
Implement appropriate levels of safety and security practices and	
ensure that only residents are	
allowed in the accommodation – as	
well as day workers such as cleaning and maintenance staff. Strict ingress	
and egress control is required to	
ensure the security of the residents,	
particularly women.	



			Procure camp supplies according to the operations procurement and supply chain management practices. Do not procure from vendors if it may lead to higher prices for local communities or encourage inmigration into the area.			
Food and dining.	 Food is not culturally appropriate Queues arelong The dining experience is a frustrating one leading to incidents in the dining hall between workers and n kitchen staff 	Workers embark on industrial action Incidents increase in the dining halls which could escalate to violence. Morale is low which leads to poor productivity	 Provide food that will ensure a balanced diet, is culturally appropriate and has been approved by a qualified nutritionist. Provide safe, potable water at all work sites, accommodation, dining and recreation areas. Provide the opportunity for feedback on food and dining by a comments or complaints system that is easy for residents to use, as well as via regular meetings with worker nominated representatives. Complaints must be tended and tracked for remedial action. Ensure that dining halls have adequate seating, condiments, cutleryand crockery, serving areas and catering staff so that the dining experience is an efficient and pleasant one. Dining times to be communicated to all residents and to fit in with work requirements. Ensure that kitchen staff comply with all health regulations. Meet all the health, hygiene and food safetyrequirements described in 	Assessment and verification	Monthly	Monitoring Consultant



			the Minimum Health Specification Guidelines.			
Maintenance.	Equipment breaks down affecting accommodation standards.	Worker health, safety and general welfare are affected, which in turn could affect the motivation and productivity of workers.	 Provide an efficient system for routine and preventive maintenance. Ensure that there are enough spare parts available for all critical equipment. 	Verification	Monthly	Monitoring Consultant
Laundry.	Workers have to wear dirty Personal Protective Equipment (PPE) or have to be issued with extra PPE.	Workers do not wear the appropriate PPE or wear dirty PPE, which may affecttheir health and safety.	 Ensure workers are provided with sufficient quantities of PPE. Provide a laundry system with a 24-hour turnaround time available at least three times a week. Clean sanitary facilities daily to ensure health and hygiene standards are met. Issue camp residents with soap and towels. Ensure all sanitary facilities have paper towels/hand blowers, toilet paper and soap for hand washing. 	Verification	Monthly	Monitoring Consultant



Housekeeping.	The general appearance of the camp deteriorates making camp life unpleasant.	The overall camp experience is compromised which in turn leaves workers demoralized and unproductive.	 Ensure that campgrounds and common areas are routinely cleaned and organized with appropriate signages in place. Establish easily accessible, designated smoking areas which are clearly highlighted and regularly cleaned. 	Verification	Monthly	Monitoring Consultant
Recreation.	Workers spend most of their time inthe camps and could become disenchanted and bored. They may want to leave the camps and go into the local towns and villages in search ofrecreation.	Tensions arise from the local communities as workers impact their activities in search of recreation. An increase in alcohol consumption and prostitution could result due to the influx of workers into local communities.	 Provide appropriate recreational facilities and activities. These shouldbe discussed with the camp residents committee. Ensure that equipment and facilities are kept clean and well maintained. 	Assessment	Quarterly	Monitoring Consultant
Security.	• Inconsistent and aggressive behavior of security personnel towards workers can result in tensions and conflict in the workplace and a perception of	• Insufficient training and control of security personnel can lead to the inappropriate use of force, while protecting Project workers and assets, or	Ensure that camp security personnel meet at least the following requirements: • Have not been implicated in past abuses • Are trained in appropriate conduct towards workers and community members including: • Exercising constraint and caution and understand how force may be used	Assessment	Quarterly	Monitoring Consultant



	human rights abuses.	inappropriate behaviour towards local populations, resulting in human rights claims.	 Respecting human rights Behaving consistently Knowing and abiding by applicable laws Fostering good community relations through their interaction and behavior towards the workforce and communities 			
Community relations.	Communities are negatively impacted by camp activities: noise, waste, traffic, lighting and so forth. This may result in negative actions towards camp operations such as road closures and the prevention of workers or suppliers from entering the worksite.	Workers are stopped from going to work, which affects productivity	Implement control measures to avoid / minimize the impacts of camp and living conditions on communities. Limit foreign worker interaction with communities and provide cultural sensitivity awareness training to facilitate appropriate interaction with communities.	Assessment	Quarterly	Monitoring Consultant



Annexure 7 Gender Action Plan





Gender Action Plan

The Gender Action Plan covers two segments of women: one, the women workforce employed in the construction work and second, the local women and girls living in the villages located in the vicinity of the project. Regarding the first, there are various constitutional and legal provisions for gender equality and women's empowerment, some of which are listed below:

Equal Remuneration Act, 1973 provides for payment of equal remuneration to men and womenworkers for the same work of similar nature without any discrimination. To ensure social security to the workers including women in the unorganized sector, the Government has enacted the Unorganized Workers' Social Security Act 2008.

The Maternity Benefit Act, 1961 and The Maternity Benefit (Amendment) Act, 2017 regulateemployment of women in certain establishments for a certain period (26 weeks) before and afterchildbirth and provides for maternity and other benefits.

The Sexual Harassment of Women at Workplace (Prevention, Prohibition and Redressal) Act (POSH), 2013

The Vishakha Guidelines were a set of procedural guidelines for use in India in cases of sexual harassment. They were promulgated by the Indian Supreme Court in 1997 and were superseded in 2013 by the Sexual Harassment of Women at Workplace (Prevention, Prohibition and Redressal) Act, 2013, which covers all women, irrespective of their age or employment status and protect them against sexual harassment at all workplaces both in public and private sector, whether organized or unorganized.

Sexual harassment includes such unwelcome sexually determined behavior (whether directly or by implication) as a) physical contact and advances; b) a demand or request for sexual favors; c) sexually colored remarks; d) showing pornography; e) any other unwelcome physical verbal or non-verbal conduct of sexual nature.

Where any of these acts is committed in circumstances where the victim has a reasonable apprehension that in relation to the victim's employment or work whether she is drawing salary, or honorarium or voluntary, whether in government, public or private enterprise such conduct can be humiliating and may constitute a health and safety problem.

In addition to ensuring compliance with the other provisions stipulated, the Sexual Harassment Act casts certain obligations upon the employer to, inter-alia,

- > provide a safe working environment
- display conspicuously at the workplace, the penal consequences of indulging in acts that may constitute sexual harassment and the composition of the Internal Complaints Committee
- ➤ organize workshops and awareness programmes at regular intervals for sensitizing employees on the issues and implications of workplace sexual harassment and organizing orientation programmes for members of the Internal Complaints Committee
- treat sexual harassment as a misconduct under the service rules and initiate action for misconduct.



➤ The employer is also required to monitor the timely submission of reports by the Internal Complaints Committee.

Women in Construction Activities

The construction contractor will set up their construction camps on identified locations where labor force required for the construction activities will be provided with temporary residential accommodation and other necessary infrastructure facilities. The labor force required for the construction activities will mostly be of semi-skilled and high-skilled categories. In addition, there will be requirement of unskilled labor where women will certainly contribute. Apart from this, women as family members of the skilled and semi-skilled laborers may also stay in the construction camps and will be indirectly involved during the construction phase. The families of labor will include their children also. Foreseeing the involvement of women both directly and indirectly in the construction activities, certain measures are required to be taken towards welfare and wellbeing of women and children in particular during the construction phase.

Specific Provision for Women in the labour Camps

It needs to be pointed out that females along with the male members of the family may be engaged in the construction work and stay in temporary construction camps. They are likely to face many adverse conditions and realizing this, several welfare provisions mentioned under this section have been planned directed to cover all the women and children living in the construction camp.

Temporary Housing

During the construction work phase, the families of laborers/workers should be provided with residential accommodation suitable to nuclear families.

Health Centre

Health problems of the workers should be taken care of by providing basic health-care' facilities through health centers temporarily set up for the construction camp. The health center should have at least a visiting doctor, nurses, general duty staff, free medicines and minimum medical facilities to tackle first-aid requirements or minor accidental cases, linkage with nearest higher order hospital to refer patients of major illnesses and critical cases. Apart from this, the health center should be provided with regular vaccinations required for children.

Day Crèche Facilities

It is expected that among the women workers there will be mothers with infants and small children. Provision of a day crèche may solve the problems of such women who can leave behind their children in such crèche and work for the day in the construction activities. The crèche should be provided with at least a trained worker to look after the children. The worker, preferably women, may take care of the children in a better way. In cases of emergency, she, being trained, can tackle the health problems of the children and can organize treatment linking the nearest health center.



Proper Scheduling of Construction Works

Owing to the demand of a fast construction work it is expected that a 24 hours long work schedule would be in operation. Women should be exempted from night shifts works as far as possible.

Education Facilities for children

The construction workers are mainly mobile groups of people. They are found to move from one place to another taking along their families with them necessitating the need for educating their children at the place of their work. For this at least primary schools are required to be planned near the construction camps. Wherever feasible, day crèche facilities could be extended with primary educational facilities. Alternatively, evening classes can be arranged for these children in the local schools.

Women in the villages in the project area

There is likelihood of Sexual Harassment of women and instances of Gender Based Violence due to the influx of the large number of outsiders, construction labour who will be staying in the area for the entire duration of construction and the drivers, cleaners and a host of transporters and petty traders who will be frequenting the area. A proper code of conduct for the resident work force and guidelines for the visitors will be put in place to deter them from any unwarranted behavior towards local women and girls.

The POSH/PASH of the project proponent will be prominently displayed at the labor camps and work sites. Section on GBV and the salient features of PASH/POSH will also be included in the orientation training modules for the labour and staff. At the time of joining, the staff and labour will have to sign the Code of Conduct and give to the HR department for filing.

Gender Based Violence

GBV is any harmful act that is perpetrated against a person's will and that is based on socially-ascribed gender-related differences between people. It includes acts that inflict physical, sexual or mental harm or suffering, threats of such acts, coercion, and other deprivations of liberty. These acts can occur in public or in private.

Sexual exploitation and abuse (SEA) is any actual or attempted abuse of a position of vulnerability, differential power, or trust, for sexual purposes, including, but not limited to, profiting monetarily, socially or politically from the sexual exploitation of another. Project beneficiaries and members of project-affected communities, especially women, may experience SEA. Sexual harassment (SH) includes unwelcome sexual advances, requests for sexual favors, and other unwanted verbal or physical conduct of a sexual nature. SH may occur between personnel/staff working on the Project.

The Activity Plan defines Gender-Based Violence (GBV), describes the mechanism available to address such incidents, assesses the project scenario and potential risks for GBV and develops a plan for building capacity and increasing awareness amongst workers, laborers regarding socially/culturally appropriate behavior that would ensure that the project community and women in particular are safe, secured, and not vulnerable to abuse.



Table 7: Sample GBV Prevention Action Plan

Objective	Activity	Responsible Agency
Assess Potential Risk of GBV	Rapid assessment of worksite, project footprint (e.g. community structure, local self-governance, national regulations, history of incidence), type of workers (local ormigrant) for possible GBV risk.	As part of the social impact assessment (to be updated at the time of construction).
Inclusive development	 Engage women in project planning and implementation Incorporate women's feedback in project design and construction schedule Organize systematic consultations with women to ensure continuous feedback on projects and identify any gender- sensitive adverse impacts 	
Training – women	 Sensitization of women on GBV and women's rights to avoid/avert such incidents Sensitization of women on actions to be taken in caseof GBV 	
Training – Men	 Sensitization of male workers on GBV and women's rights to avoid/avert such incidents Sensitization of male workers on actions to be takenin case of GBV Sensitization of male workers on appropriate socially and culturally acceptable behaviour towards women Training of managers on methods of dealing with cases of GBV 	
Awareness generation	 Distribution of leaflets propagating gender-appropriate behaviour Signing of self-declaration format on commitment towards gender-sensitive behaviour 	

Special Measures for Controlling STD and AIDS

Solitary adult males usually dominate the labor force of construction camps. They play a significant role in spreading sexually transmitted diseases. In the construction camps as well as in the neighboring areas they are found to indulge in physical relations with different women. This unhealthy sexual behavior gives rise to STDs and AIDS. While it is difficult to stop such activities, it is wise to make provisions for means of controlling the spread of such diseases. Awareness camps for the target people, both in the construction camp and neighboring may help to a large extent in this respect for controlling the deadly disease.

Gender Monitoring Indicators

Following indicators would be used to adequately monitoring the Gender and Accountability Action Plan:

- Number of women employed as a percentage of total persons employed in construction activities.
- Number of women workers earning same wage as men workers, as a percentage of total womenworkers employed in construction activities.





- Availability of basic amenities and separate toilet at campsite.
- Constitution of "GRC" at site to register cases of sexual harassment.
- Number of CoCs signed vis-a-vis number of labour and staff.
- Addition of salient features of PASH/POSH in the TBT.

Appointment of Special Officer

An officer shall be inducted as GAAP officer and shall be responsible for the implementation of the GAAP, SMP and EMP along with grievance redressal. The Environment and Social Expert of the External Monitoring Consultant can be nominated as the GRO. He should maintain all records related to Actions taken under the Gender Action and Accountability Plan, grievances received, and decisions taken in the meetings of the GRC and also act as the coordinator between the different agencies involved in the implementation of the project.





Annexure 8

Assam Land Acquisition on Factor/ Multiplier of Acquired Rural Land



পঞ্জীভুক্ত নম্বৰ - ৭৬৮ /৯৭

Registered No.-768/97



THE ASSAM GAZETTE

অসাধাৰণ EXTRAORDINARY প্ৰাপ্ত কৰ্তৃত্বৰ দ্বাৰা প্ৰকাশিত PUBLISHED BY THE AUTHORITY

নং 295 দিশপুৰ, মঙ্গলবাৰ, 23 ডিচেম্বৰ, 2014, 2 পুহ, 1936 (শক) No. 295 Dispur, Tuesday, 23rd December, 2014, 2nd Pausa, 1936 (S.E.)

GOVERNMENT OF ASSAM

ORDERS BY THE GOVERNOR

REVENUE & D.M. (L.R.) DEPARTMENT : : LAND ACQUISITION BRANCH

NOTIFICATION

The 22nd December, 2014

No RLA 300/2013/Pt-167 - Whereas sub-section {1} of section 26 of the Right to Fair Compensation and Transparency in Land Acquisition, Rehabilitation and Resettlement Act, 2013 (30 of 2013) (hereinafter referred to as "the said Act) the Collector has to determine the market value of the land to be acquired;

And whereas, as per sub-section (2) of section 26 of the said Act, the market value calculated as per sub-section (1) of section 26 of the said Act shall be multiplied by a factor as specified in the First Schedule of the said Act;

And whereas, as per the First Schedule of the said Act, the manner of determination of value of land in case of rural areas is 1.00 (one) to 2.00 (two) which is based on the distance of project from Urban area, is to be notified by the appropriate Government;

And whereas, as per sub-clause (i) of clause (e) of section 3 of the said Act, the Government of Assam is an appropriate Government in relation to the land situated within the territory of the State of Assam; and

Now, therefore, in exercise of the powers conferred under sub-section (1) and (2) of section 26 read with First Schedule of the said Act, and of all other powers enabling on its behalf, the Government of Assam hereby notifies that when the land to be acquired is situated in rural area, the factor by which the market value as calculated by the Collector as per sub-section (1) of section 26 of the said Act, will be equal to 1.5 (one and half times) if the radial distance of the land is up to 10 Km. from urban area and equal to 2 (two times) if the radial distance of the land is beyond 10 Km from urban area.

S. C. DAS,

Addl. Chief Secretary to the Govt. of Assam, Revenue & D.M. Department, Dispur.

Guwahati - Printed and Published by the Dy. Director (P & S), Directorate of Ptg. & Sty. Assam, Guwahati-21.

Ex Gazette No. 589 - 300 + 10 - 23 - 12 - 2014.





Annexure 9

Addendum to R&R Policy Framework of Assam State Roads Project, Feb 2018





RP&F for Assam State Roads Project February, 2018 PWD, Government of Assam

ASSAM STATE ROADS PROJECT

Addendum to Resettlement Policy Framework

1. INTRODUCTION

The Policy and Legal Framework relating to land and resettlement and rehabilitation (R&R) of Assam State Roads Project was promulgated and in operation since year 2012 for the project. The Government approved the R&R policy framework and Entitlement Matrix indicating quantum of compensation/assistance to the various impact categories vide notification no. RBPC.723/2010/75 dtd 17th April,2012. The land acquisition process for the project are being followed under the provision of the Land Acquisition Act.1894 and 95% land for the project have already been acquired.

The revision of policy however becomes necessary as the Government of India has brought in force a new act viz, the "Right to Fair Compensation and Transparency in Land Acquisition and Rehabilitation and Resettlement Act.2013" (RFCTLARR) with effect from 1-1-2014. The existing project R&R Policy including Entitlement Matrixhas therefore been revised incorporating and incompliance to the provisions of the RFCTLARR. Since the LA process following the RFCTLARR Act.2013 will take considerable time and the project is in advance stage, the land acquisition for the project will follow the process of Assam Land (Requisition & Acquisition) Act.1964 by amending the Entitlement Matrix ensuring that the compensation and R&R assistance are as per prescribed in the RFCTLARR Act.2013. The land will be acquired following the process of Assam Land Act, 1964 but the compensation and R&R assistance will be paid as per the amended entitlements presented below. The revised entitlement provisons provided in this Addendum is applicable retroactively for land notified for acquisition after January 1, 2014.

THE KEY PROVISION OF ASSAM LAND (REQUISITION AND ACQUISITION) ACT, 1964.

The Assam Land (Requisition and Acquisition) Act.1964 has came into force from 3rd August,1964. If the opinion of the State Government or any person authorized in his behalf by the state Government it is necessary so to do, for maintaining supplies and services essential to the life of community of for providing proper facilities for accommodation, transport, communication, irrigation, flood control and anti erosion measures including embankment and drainage or for providing land individually or in groups to landless, flood affected or displace person, the state Government or the person so authorized, as the case may, may, by order in writing, requisition any land and may make such further orders as appear to it or to him be necessary or expedient in connection with the requisition.

 When it is necessary to requisition any land, the person interested in the land shall be informed of the intension of requisitioning his land in the form of a notice in Form "A". The person interested may make written representation, if any, against it within 15 days from





RP&F for Assam State Road's Project February, 2018 PWD, Government of Assam

the date of receipt of such information.

- 2. An order of requisition under S.3(1) shall be in Form "B"
- 3. An order S.4(1) of the Act. Shall be in Form "C" where the surrender or delivery of possession is to be made to any person other than the collector, the later shall issue an order authorizing the person before an order for surrender or delivery of possession is issued.
- 4. Where any land has been requisitioned under S.3, the state Government may acquire such land under S. 6(1) or S.9(1) publishing notice in official Gazette in Form "D" or Form "F"
- After the publication of a notice under S.6(1) or S.9(1), the collector shall cause public notice to be given at convenient place, stating that the State Government has acquire the land, and that claims to compensation for all interest in such land may be made to him.

THE RIGHT TO FAIR COMPENSATION AND TRANSPARENCY IN LAND ACQUISITION, REHABILITATION AND RESETTLEMENT (RFCTLARR) ACT, 2013

The Right to fair Compensation and Transparency in Land Acquisition, Rehabilitation and Resettlement Act (2013) is applicable to the whole of India except the state of Jammu and Kashmir. The provisions of this Act relating to land acquisition, compensation, rehabilitation and resettlement, shall apply, when:

- Government acquires land for its own use, hold and control, including land for Public sector undertakings.
- Government acquires land with the ultimate purpose to transfer it for the use of private companies for stated public purpose
- Government acquires land for Public Private Partnership Projects.
- Schedule I outlines the proposed minimum compensation based on a multiple of market value.
- Schedule II through VI outlines the resettlement and rehabilitation entitlements to land owners and livelihood losers, which shall be in addition to the minimum compensation per Schedule I.

Below elaborates some important provisions:

- Section 16 of the Act briefs on the preparation of RAP, publication and public hearing of RAP.
 Relevant points include: (a) Upon the publication of the preliminary notification by the collector, the Administrator for Rehabilitation and Resettlement shall conduct a survey and undertake a census of the affected families.
- A draft Rehabilitation and Resettlement Scheme shall be prepared by the Administrator which shall include particulars of the R&R entitlements of PAPs. The draft shall include time limit for implementing the Scheme. The Scheme shall be discussed in the concerned Gram Sabha or Municipalities.





RP&F for Assam State Roads Project February, 2018 PWD, Government of Assam

- A public hearing shall be conducted after adequate publicity about the date, time and venue in the affected area. Following the public hearing, the Administrator shall submit the draft Scheme along with a specific report on the claims and objections raised in the public hearing to the Collector.
- As per Section 25, the Collector shall make an award within a period of twelve months from the
 date of publication of the declaration and if no award is made within that period the entire
 proceedings for the acquisition of the land shall lapse, provided that the appropriate Government
 shall have the power to extend the period in circumstances justifying the same and any such
 decision to extend the period shall be recorded in writing and be notified and uploaded on the
 website of the authority concerned.
- Section 25, 29 and 30 of the Act briefs on the methodology of determining the market value of the land and other properties.
- After determining the total compensation to be paid, a "Solatium" as prescribed in the Act shall be added to the compensation.

Issues and Quantum of LA: After the effectiveness of RFCTLARR from January 1, 2014, the balance land remained to be acuired is 5.6 hectares. Differential compensation amount to be paid is for 13.5 hectares of land as the awards for this quantum of land was declared after January 1, 2014.

4. ENTITLEMENT MATRIX FOR RESETTLEMENT AND REHABILITATION

Following the principles and requirements of new LA and R&R Act 2013 (RFCTLARR), a revised Entitlement Matrix has been prepared for the project and presented in **Table 1**.

Entitlement Matrix (Table-1)

SI. No.	Category	Type of Loss	Entitlements	Details
1	Private Property	Loss of Land (Agricultural, Homestead, Commercial)	a, Land will be acquired under Assam Land (Requisition & Acquisition) Act. 1964 and compensation will be paid as per the provisions of RFCTLARR Act. 2013. b. Annuity/ lump sum or employment benefits as per schedule 2 of RFCTLARR Act2013, will be provided to all those who become landless or already be marginal land owners and also those who lose more than 1 hectare of unirrigated or half hectare of irrigated land	Higher of (i) market value as per Indian Stamp Act, 1899 for the registration of sale deed or agreements to sell, in the area where land is situated; or (ii) average sale price for similar type of land, situated in the nearest village or nearest vicinity area, ascertained from the highest 50% of sale deeds of the preceding 3 years;





RP&F for Assam State Roads Project February, 2018 PWD, Government of Assam

SI. No.	Category	Type of Loss	Entitlements	Details
200-110				Market value to be multiplied by factor 1.5 (one and half times) for land within the radial distance of 10 km from the urban area and 2 (Two times) if the radial distance of the land beyond 10 km from the urban area. Plus 100 % solatium and 12% interest from date of preliminary notification to award.
2	Private Property	Loss of residential structure	In addition to compensation for land and assistance above under sl. No.1 a. Replacement value of the structure and other assets as per current PWD scheduled rates without deducting depreciation value and with 100% solatium. b. Right to salvage material. c. All physically displaced families will receive one time subsistence allowance of Rs. 36000. d. All physically displaced families will receive one time shifting assistance of Rs. 50000. e. All physically displaced families will receive one time resettlement allowance of Rs. 50000. f. For those who lost a house and have to relocate will be provided an alternative house as per IAY specifications in rural areas; and in urban areas a house will be provided which will not be less than 50 sq. m. or cash Rs 1,50,000 in lieu of house g. For partially affected structure, additional 25% of structure value will be given.	The stamp duty and other fees payable for registration of house allottedshall be borne by the Project
3.	Private Property	Loss of commercial s	In addition to compensation for land and assistance above under sl. No.1 a. Replacement value of the structure and other assets as per current PWD scheduled rates without deducting depreciation value and with 100% solatium.	



RP&F for Assam State Roads Project February, 2018 PWD, Government of Assam

SI. No.	Category		Type of Loss	Entitlements	Details
				b. Right to salvage material. c. All physically displaced families will receive one time subsistence allowance of Rs. 36000. d. All physically displaced families will receive one time shifting assistance of Rs. 50000. e. All physically displaced families will receive one time resettlement allowance of Rs. 50000. f. For partially affected structure, additional 25% of structure value will be given.	
4.	Private Property	Impact to Tenants	Tenant Residential	a. One month notice to vacate the rental premises b. Rental allowance at Rs. 2000/- per month in rural area and Rs. 3000/- per month in urban areas for six month. c. Shifting assistance of Rs. 10,000/-	
			Tenant: Commercial	a. One month notice to vacate the rental premises b. Rental allowance at Rs. 2000/- per month in rural area and Rs. 3000/- per month in urban areas for six month. c. Shifting assistance of Rs. 10,000/- d. Commercial tenants will receive one time grant of Rs. 25000/- for loss of trade/self employment.	
			Tenant: Agricultural	In case of agricultural tenants advance notice to harvest crops or compensation for lost crop at market value of the yield determined by the Agricultural Department.	
5.	Illegal use of RoW	Impact to Non Title Holder	Encroachers	a. Replacement cost of the affected structure calculated at current PWD scheduled rates without deducting depreciation value. b. Right to salvage material. b. Advance notice for harvesting crop.	
			Squatters (Residential/Commercial)	a. Replacement cost of the affected structure calculated at current PWD scheduled rates without deducting depreciation value, b. Right to salvage material. c. Shifting allowance of Rs.10,000/-d. Transitional allowance of Rs.12000/-	



Annexure 10

Terms of Reference of RP Implementation Agency





1. Background

The Asom Mala program will be executed by the Chief Engineer (EAP), of PWRD, GoA. A Program Management Unit (PMU) at Guwahati is formed under the Chief Engineer (EAP). A Project Coordination and Management Consultant (PCMC) has been selected to assist the PMU for planning, execution and monitor the Asom Mala program. The Detailed Project Report (DPR) of roads is being prepared by the DPR Consultants. There will be Authority Engineer/ Construction Supervision Consultants (CSC), who will act as designated Engineer for the civil works contract with contractors to execute the civil construction. The Asom Mala program will be implemented through the Project Implementation Units (PIU) constituted as district level PWRD divisions.

The Assam Secondary Road Network Improvement Project (ASRIP), through loan assistance from the Asian Infrastructure Investment Bank (AIIB), is one of the projects under Asom Mala program. A Resettlement Planning Framework (RPF) for ASRIP, is being prepared with Direct Purchase Policy of the state, relevant national and state Acts, Rules, Policies and Guidelines and Environmental and Social Framework (ESF) of AIIB. The RPF outlines objectives, policy principles and procedures for land purchase, land acquisition, compensation, mitigation measures and other assistance for Displaced Persons (DP)¹ or Displaced Families (DF) including the mitigation measures of the non-titled Displaced Persons.

The detailed Social Impact Assessment (SIA) will be prepared based on complete enumeration of Displaced Families (DFs) and socio-economic data/ information of impacted DFs generated through sample surveys. The SIA of the DFs will be taken up for each road so as to determine the magnitude of displacement and potential losses, and identify vulnerable groups. The Resettlement Plan (RP) and Indigenous Peoples Plan (IPP), if required, will be prepared on the findings of the SIA and the guidelines of the RPF by ascertaining cost of resettlement and formulate a resettlement and rehabilitation plan for implementation for each road project falling under Involuntary Resettlement.

The Chief Engineer (EAP) intend to engage Consultancy services for implementation of Resettlement Plans of ASRIP Projects. The detail of the Consultancy packages and respective timeline for implementation of Resettlement Plans under these packages are provided in Annexure-1A and TentativeStaff Requirement for each package is provided in Annexure -1B of these terms of reference.

2. Objective(s) of the Assignment

The objectives of the assignment are:

(i) To implement the Resettlement Plan effectively for persons affected due to road improvement and widening works under the project;

¹ In the context of involuntary resettlement, displaced persons are those who are physically displaced (relocation, loss of residential land, or loss of shelter) and/or economically displaced (loss of land, assets, access to assets, income sources, or means of livelihoods) because of (i) involuntary acquisition of land, or (ii) involuntary restrictions on land use or on access to legally designated parks and protected areas. It covers them whether such losses and involuntary restrictions are full or partial, permanent or temporary.





- (ii) To conduct meaningful consultations, create people's participation in the project, conductverification surveys; and
- (iii) To update respective Resettlement Plan, if required, in line with the Resettlement PlanningFramework for ASRIP.

3. Scope of Services/ Tasks of the consultant

3.1 The tasks of the consultant shall inter alia include:

- A. Documentation and Due Diligence during Direct Purchase of land through negotiated settlementunder Direct Purchase Policy of the State.
- B. Resettlement of non-titled displaced persons and displaced persons of Land Acquisition through Assam RFCTLARR Rules 2015:
 - conducting detailed verification survey of physically and economically displaced persons and identifying poor, female headed and vulnerable households affected by the project;
 - (ii) preparing the list of the actually affected persons and update Resettlement Plan Database
 - (iii) facilitating process of disbursement of compensation to the displaced persons, coordinating with the revenue department and informing the displaced persons of the compensation disbursement process and timeline;
 - (iv) assisting displaced persons in opening joint bank accounts, explaining the implications, rules, and obligations of a joint account and how (s)he can access the resources (s)he is entitled to;
 - (v) Identify training needs of the displaced persons and recommend suitable training programs for income restoration;

C. Resettlement planning and implementation:

- supporting PIU in ensuring a smooth transition (during the partial or full relocation of the displaced persons), helping them to take salvaged materials and shift from the affected structure, if required;
- (ii) conducting meaningful, consultation and ensuring disclosure of Resettlement Plans in an accessible manner to the affected persons;
- (iii) establishing a grievance redress mechanism;
- (iv) keeping detailed records of progress and establishing monitoring and reporting systems of resettlement;
- (v) acting as the information source for community interaction with the project, and liaising between Community, Contractors, Authority Engineer/ CSC, PIU, PMU and other relevant stakeholders, if any, during the execution of the works; and
- (vi) providing advice and other support to PIUs as required.





3.2 Responsibilities for Implementation of the RP

- ➤ The Consultant shall verify information in the RP and update RP, if required.
- Verify and if require, append, actual losses of the non-titled Displaced Persons (DP) and validate data provided in RP and make suitable changes with supporting documentary evidence, if required.
- Prepare Micro Plans of the non-titled displaced families, update and submit to the PIU and PMU.
- ➤ The Consultant shall establish rapport with DPs, consult and provide information to them about the respective entitlements as proposed under the RP.
- All meetings and decisions taken in the meeting regarding RP implementation and other social issues of the project shall be documented.
- During the verification of the eligible DPs, the Consultant shall ensure that all the DFs are contacted and consulted either in groups or individually. The Consultant shall specially ensure consultation with Women DPs, Indigenous Peoples, Tribal Populations and other vulnerable groups from the DFs, especially women headed households and affected tribal households.
- ➤ Participatory methods should be adopted in assessing the needs of the DPs, especially with regard to the vulnerable groups of DPs. The methods of contact may include gram sabhas, village level meetings, gender participation through group's interactions, and Individual meetings and interactions.
- ➤ The Consultant shall explain to the DPs, the provisions of the policy and the entitlements under the RP. This shall include communication to the roadside squatters and encroachers and respective villages/ community, if required, about the need for their affection, thetimeframe for their removal and their entitlements.
- ➤ The Consultant shall disseminate information to the DPs on the possible consequences of the project on the communities' livelihood systems and the options available, so that theydo not remain ignorant.
- ➤ The Consultant will monitor to restrict involvement of child labour in the civil construction work in each package.
- > The Consultant shall assist the project authorities in ensuring a smooth transition (during the part or full relocation of the DPs), helping the DPs to take salvaged materials and shift.
- ➤ In close consultation with the DPs, the Consultant shall inform the PIU/ PMU/ Contractor(s)/ CSC/ Authority Engineer about the shifting dates agreed with the DPs in writing and the facilitate feasible arrangements required by the DPs with respect to their entitlements.
- ➤ The Consultant shall assist the DFs in opening joint bank accounts explaining the implications, the rules and the obligations of a joint account and how s/he can access the resources s/he is entitled to.



- ➤ The Consultant should assist the DFs for electronic transfer of Compensation/ Assistance.
- ➤ The Consultant shall facilitate the DPs in finding suitable livelihood restoration options and help them in regaining their loss of livelihoods.

3.3 Accompanying and Representing the DPs at the Grievance Redress Committee (GRC) Meetings

- The Consultant shall nominate a suitable person(s) (from their staff) with dedicated mobile number(s) in suitable smart phone(s), to be member(s) of the GRCs.
- ➤ The Consultant shall make the DPs aware of the existence and functioning of GRCs
- ➤ The Consultant shall help the DPs in filling the grievance application and also in clearing their doubts about the procedure as well as the context of the GRC award.
- ➤ The Consultant, on behalf of the PIU, shall record the grievances, investigate about their authenticity and bring it to the notice of the GRCs within stipulated time of receipt of the grievances from the DPs. They shall submit a draft resolution with respect to the particular grievance of the DPs, suggesting multiple solutions, if possible, and deliberate on the samein the GRC meeting.
- Accompany the DPs to the GRC meeting on the decided date, help the DPs to express his/her grievance in a formal manner, if requested by the GRC, and again inform the DPs of the decisions taken by the GRC within stipulated time of receiving a decision from the GRC.

3.4 Carry out Public Consultation

- In addition to counselling and providing information to DPs, the Consultant will carry out frequent and periodic meaningful consultation, Gender Consultation and Tribal Consultation (if any), with DPs and other stakeholders in all affected habitation/hamlets/villages of the road stretches.
- ➤ The Consultant would organise meaningful awareness campaign on Road Safety in all major habitation/ hamlets/ villages of the road stretches.
- ➤ The Consultant, along with the PIU, would also organise meaningful HIV/ AIDS awareness campaign in all major habitation/ hamlets/ villages of the road stretches.

3.5 Assisting the PIU with the Project's Social Responsibilities

- ➤ The Consultant, along with the PIU, has to pursue and expedite the Direct Purchase procedure of Land and Land Acquisition procedures, if any, with the district administration and Revenue Department, if required.
- ➤ The Consultant shall support and assist the PIU to implement the project in field and all other project related activities in social aspects, HIV/AIDS awareness, including collaborationwith the line agencies.



3.6 Monitoring and Reporting

➤ The RP includes provision for monitoring by Consultant and quarterly and mid-term monitoring and evaluation by independent external agency. The Consultant involved in the implementation of the RP will be required to supply all relevant information, documents to the external monitoring consultants.

3.7 Administrative Responsibilities of the RP Implementation Agency (RIA)

The administrative responsibilities of the RIA will include:

- Site offices shall be established by the Consultant in near each of the road corridors of ASRIP, where the DPs of the respective roads can have easy access. The Team Leader office/ Main office may be at Guwahati or double up with any of the site offices. The Consultant may propose different location in project region as they deem best fit for delivering the assignment, but the same has to be consistent with the financial proposal.
- ➤ Establish proper office with adequate office infrastructure, e.g., Office furniture, Computers, Printers, Scanners, internet connectivity etc. so that the work will not be hampered.
- Freshould be at least one female person in the main office (preferably as Key Personnel) as well as at least one female person in each of the site offices.
- Working in close co-ordination with the Social Specialist of Program Coordinating and Management Consultant (PCMC) and/or Program Management Unit (PMU), Asom Mala;
- Supporting the PIU in implementation of RP.
- ➤ The Consultant has to closely coordinate and cooperate with the Construction Supervision Consultant(s)/ Authority Engineer(s), Civil Work Contractors and other relevant Stakeholdersin favour of the ASRIP.
- ➤ The Consultant should assist the PIU to prepare/ update all relevant information, data and reports as per the instruction and guidance from PMU and PCMC and provide all data and reports to PMU & PCMC on their requirement
- ➤ Co-ordinate with different levels of the Grievance Redress Committees in redressing grievances;
- Conduct all public meetings, information campaigns and provide full information to the stakeholders and affected community;

4. Inputs for Professionals

The composition and inputs of professionals is given in Annexure 1B



5. Qualification Requirements for the Key Experts

Sl.	Designation	Qualification	Experience	Remarks
	Key Experts			
1.	Team Leader cum Resettlement Expert	Post Graduate in Social Subject, viz., Social Work/ Sociology/ Political Sciences/ Economics/ Socio- economics/ Public Administration/ Anthropology/ Philosophy/ Gender Studies/ Rural Development etc. or equivalent	10 years' experience with R&R implementation experience of at least three projects assisted by MDB	1 Person fulltime for entire duration of assignment
2.	Social cum Gender Specialist	Post Graduate in Social Subject, viz., Social Work/ Sociology/ Political Sciences/ Economics/ Socio- economics/ Public Administration/ Anthropology/ Philosophy/ Gender Studies/ Rural Development etc. or equivalent Or, Graduate in any discipline withPost Graduate in Gender Studies or equivalent	7 years' experience with R&R implementation/Gender study experience of at least one project assisted byMDB	1 person fulltime for entire duration of assignment
3.	Community Mobiliser	Graduate in Social Subject, viz., Social Work/ Sociology/ Political Sciences/ Economics/ Socio- economics/ Public Administration/ Anthropology/ Philosophy/ Gender Studies/ Rural Development etc. or equivalent	· · · · · · · · · · · · · · · · · · ·	At least 1 person in Main Office and at least 1 person for each road corridor of the assignment
	Support Staff			
4	Documentation Assistant cum Office Manager	Preferably Graduate in any discipline	Preferably 3 years of experience	1 person each in Main office and all site offices
5	Social Surveyors	Preferably Graduate in any discipline	Preferably 1-3 years of experience	At least 2 persons for each road corridor of the assignment
6	Computer Assistant	Preferably Graduate in any discipline or DCA in Computer Application	Preferably 3 years of experience	1 person each in Main office and all site offices
7	Cook cum Multipurpos e Assistant			1 person each in Mainoffice and all site offices

The consultant may propose addition/ alteration in the tentative personnel requirement, but those have to be correctly reflected in the financial proposal.



6. Responsibility of the Key Persons:

The responsibilities of the Key Personnel to be performed are summarized below:

	5 1 1	TO THE PROPERTY OF THE PROPERT
Sl.	Designation	Responsibilities
1.	Team Leader cum Resettlement	 Overall responsibilities on all the work of implementation of Resettlement Plan Close Coordination with the Social Specialist of PCMC and PMU, Asom Mala Overall coordination with the PMU, PIU and District Administration and other
	Expert	departments • Attend and present in all meetings with PMU and PCMC
		Provide Training, Guidance and coordinate with the team on RP Implementation
		 Preparation and submission of deliverables in time
		Updation of Resettlement Plan, if required
		Assist PIU in RP Implementation, GRC etc.
		Overall coordination for organizing meetings, participate in all requisite meetings etc.
2.	Social cum Gender	 Assist the Team Leader of RP Implementation Agency in all implementation aspects Assessing women issues and devising programmes for women
	Specialist	 Designing and implementing community outreach and awareness programmes
		 Needs assessment for preparing mitigation programmes for women and other marginalized sectors
		 Coordination HIV/ AIDS awareness programmes
		Educate DPs on entitlements and requirement to relocate
		Prepare income restoration plans
		Participatory exercises
3.	Community	Report preparation First local Galden and action of Garage RD Local and actions
3.	Mobiliser	 First level field coordination officer for RP Implementation Coordinate field verification, Socio-Economic Surveys, land measurements and updation of land records
		Educate DPs on entitlements and requirement to relocate
		Prepare income restoration plans
		Coordinate participatory exercises
		Coordination of Asset valuation
		 Negotiations of consent awards and new land for relocation
		Coordinate to resolve land disputes, if any
		• Identification and coordination of relocation of individual properties and CPRs
		Field Coordination
		On-site Verification
		Socio-Economic Survey
		Micro Plan Preparation



7. Reporting Requirements and Time Schedule for Deliverables

The Consultant will prepare and submit the qualitative reports as listed or any other report as required by PCMC or Employer, presentations as and when required and minutes of meetings held time to time in the format prepared by the Consultant and approved by the Employer/ (except for inception report).

Reports to be submitted

Sl.	Report	Frequency	Due Date	Hard copy Submission to
1.	Inception Report	One Time	Within 30 days after commencement of services.	All PIUs, PMU & PCMC
2.	Monthly Progress Reports of each road corridors	monthly	By 5th day of month following the reporting month	Respective PIU, respective Authority Engineer/ CSC
3.	Quarterly Progress Reports	Quarterly	By 10th day of month following every quarter since start of assignment	All PIUs, Authority Engineer, CSC, PMU, PCMC
4.	Assignment completion report	One time for each corridor	Within 30 days after commencement of services of the corridor	Respective PIU, respective Authority Engineer/ CSC, PMU, PCMC
5.	Final Report (assignment completion report)	One Time	Within 30 days of completion of total services	All PIUs, PMU & PCMC

Proper documentation will be done with all photographs, documents, photocopies etc. along with the soft copies of the documents and files used and prepared for the assignment. All reports will be in English language, however supporting documents may be in local languages, for which summaries and outcomes will be provided in English. A hard copy of the report along with the soft copies in E-mails in pdf to be submitted to the agencies/ authorities as mentioned in the above table. Whereas, on requirement, soft copies of reports in Ms-word, compiled as well as Raw data in Ms-excel format and in other formats, as required, have to be submitted to the respective PIU, PMU & PCMC.

The following documents will be submitted by the Consultant:

1) Inception Report

The Inception Report with detailing plan of action, manpower deployment, time schedule and detailed methodology, will be submitted within 30 days of the commencement of the assignment

2) Monthly Progress Report

The Monthly Progress Report (MPR), on activities carried out during the month and proposed activities for the coming month for each of the road corridors, will be submitted simultaneously on 5th day of every month. The MPR will contain data on





personnel mobilization, input and output indicators, work charts as against the schedule time frame of RP implementation, consultation and counseling processes, process of identification of the resettlement sites, description of imparted or facilitated training programs, progress achieved in land acquisition as per entitlements etc.

3) Quarterly Progress Report

The Quarterly Progress Report (QPR), on activities carried out during last quarter and proposed activities for the coming quarter, will be submitted simultaneously on 5th day of the month following each quarter since the start of the assignment. The QPR will contain data on personnel mobilization, input and output indicators, work charts as against the schedule time frame of RP implementation, consultation and counseling processes, process of identification of the resettlement sites, description of imparted or facilitated training programs, progress achieved in land acquisition as per entitlements etc.

4) Record of Meetings

The minutes of meetings of GRC, Gram Sabhas, meetings between PIU and DPs etc. will be documented and submitted to PIU on monthly basis, to PMU and PCMC on quarterly basis.

5) Record of Grievances

The RIA will record and document all grievances and the process of redress and submitted to the PIU and soft copies to PMU and PCMC on monthly basis.

6) Submissions of Micro Plans

The RIA will submit and update, if any changes occur on relevant plans, the Micro Plans with the status of disbursement and payment of compensation on monthly basis to PIU, and soft copies to PMU and PCMC.

7) Assignment Completion Report

The Assignment completion report of RP Implementation of each road corridor will be prepared at the end of the assignment of that particular corridor, summarizing the actions taken, methods and personnel mobilized in the assignment, summary of support/assistance given to the DPs and overall physical progress along with the key activities performed under RP implementation. The Assignment Completion Report will be submitted to the respective PIU, PMU and PCMC.

8) Final Completion Report

The completion report of RP Implementation will be prepared at the end of the contract period summarizing the actions taken during the project, the methods and personnel mobilized in the assignment, summary of support/assistance given to the PAPs and overall physical progress along with the key activities performed under RAP implementation. The Final Report will be submitted to the PIU, PMU and PCMC.





8. Client's Input and Counterpart Personnel

- (a) Services, facilities and property to be made available to the Consultant by the Client:
 - The PIU will act as the client in district level and PMU will act as the client in State level
 - The Client will provide all relevant report and documents, viz., Resettlement PlanningFramework, Resettlement Plan (RP), RP Database, Indigenous Peoples Plan (IPP), if any,
 - The Client will provide all administrative support, permissions and certifications for carryingout the assignment
 - The Client will provide contact details of all relevant key persons of all institutionalstakeholders of PMU, PIU, PCMC, Authority Engineer, CSC, Contractor etc.
 - The Client will provide all the comments/ suggestion from the AIIB on Resettlement and Rehabilitation.
- (b) Professional and support counterpart personnel to be assigned by the Client to the Consultant's team:
 - The Social Specialist of the PCMC/ PMU will directly coordinate, guide and assist the Consultants Team
 - The Environmental Specialist and other staffs of PCMC/ PMU will assist the ConsultantsTeam as and when necessary

9. Code of Conduct to be followed by the Consultant:

A satisfactory code of conduct will contain obligations on all Consultant's Experts that are suitable to address the following issues, as a minimum. Additional obligations may be added to respond toparticular concerns of the region, the location and the project sector or to specific project requirements. The code of conduct shall contain a statement that the term "child" / "children" means any person(s) under the age of 14 years.

- (i) Compliance with applicable laws, rules, and regulations
- (ii) Compliance with applicable health and safety requirements to protect the local community (including vulnerable and disadvantaged groups), the Consultant's Experts, the Client's personnel, and the Contractor's personnel, including subcontractors and day workers (including wearing prescribed personal protective equipment, preventing avoidable accidents and a duty to report conditions or practices that pose a safety hazard or threaten the environment)
- (iii) The use of illegal substances
- (iv) Non-Discrimination in dealing with the local community (including vulnerable and disadvantaged groups), the Consultant's Experts, and the Contractor's personnel, including sub-contractors and day workers (for example, on the basis of family status, ethnicity, race, gender, religion, language, marital status, age, disability (physical and mental), sexual orientation, gender identity, political conviction or social, civic, or health status)
- (v) Interactions with the local community(ies), members of the local community (ies), and any affected person(s) (for example to convey an attitude of respect, including to their



- culture and traditions)
- (vi) Sexual harassment (for example to prohibit use of language or behavior, in particular towards women and/or children, that is inappropriate, harassing, abusive, sexually provocative, demeaning or culturally inappropriate)
- (vii) Violence, including sexual and/or Gender Based Violence (GBV), e.g., acts that inflict physical, mental or sexual harm or suffering, threats of such acts, coercion, and deprivation of liberty
- (viii) Exploitation including sexual exploitation and assault, e.g., the prohibition of the exchange of money, employment, goods, or services for sex, including sexual favors or other forms of humiliating, degrading behavior, exploitative behavior or abuse of power
- (ix) Protection of children (including prohibitions against sexual activity or abuse, or otherwise unacceptable behavior towards children, limiting interactions with children, and ensuring their safetyin project areas)
- (x) Sanitation requirements, e.g., to ensure workers use specified sanitary facilities provided by their employer and not open areas)
- (xi) Avoidance of conflicts of interest (such that benefits, contracts, or employment, or any sort of preferential treatment or favors, are not provided to any person with whom there is a financial, family, or personal connection)
- (xii) Respecting reasonable work instructions (including regarding environmental and social norms)
- (xiii) Protection and proper use of property (for example, to prohibit theft, carelessness or waste)
- (xiv) Duty to report violations of this Code
- (xv) Non-retaliation against personnel who report violations of the Code, if that report is made in goodfaith.

The Code of Conduct should be written in plain English language and signed by each Expert toindicate that they have:

- 1. received a copy of the code;
- 2. had the code explained to them;
- 3. acknowledged that adherence to this Code of Conduct is a condition of employment; and
- 4. understood that violations of the Code can result in serious consequences, up to andincluding dismissal, or referral to legal authorities



Annexure 1A: Tentative Consultancy Package & Timeline

Tentative Packages for Consultancy of implementation of Resettlement Plan

Sl.	Roads	District(s)	Length (km)		
	Package 1				
1	Majuli to Bhogalmara via Dhunaguri	Majuli& Lakhimpur	19.24		
2	Dhakuakhana Butikur Tiniali Telijan	Lakhimpur & Dhemaji	33.29		
			52.53		
	Package 2				
1	Kamargaon to Kamarbandha	Golaghat	42.13		
2	Sibsagar to Chumoni & Balighat Tiniali to Nakachari	Sibsagar, Jorhat & Golaghat	63.4		
3	Moran to Kathalguri via Disan Kinar Bangali	Charaideo & Dibrugarh	72.0		
4	Sarthebari to Pathsala	Barpeta & Bajali	17.65		
			195.18		

These Packages are tentative and may be further divided or altered in next stage.

Tentative Timeline

The service of the Consultant will tentatively start from second half of year 2021 and will continue for

Package 1: 18 months (Main Office) and 12 months in each of the 2 site offices

Package 2: 30 months (Main Office) and 18 months in each of the 4 site offices





Annexure 1B: Tentative Staff Input Requirement

Tentative Staffing Requirements

Sl. No.	Position		nput in Month
1401		Pkg 1	Pkg 2
A	Key Professional Staff		
1	Team Leader cum Resettlement Expert	18	30
2	Social cum Gender Specialist (Preferably Female)	18	30
3	Community Mobiliser at Main Office (1 person for entire period)	18	30
4	Community Mobiliser at Site Offices (1 person for each site office)	24	72
	Sub-Total of Key Professional	78	162
В	Non-Key Experts (Support Staff)		
1	Office Manager cum Documentation Assistant at Main Office (1 person for entireperiod)	18	30
2	Office Manager cum Documentation Assistant at Site Offices (1 person for each site office)		72
3	3 Social Surveyor at Site Offices (2 persons for each site offices)		144
4	Computer Assistant at Main Office (1 person for entire period)	18	30
5			72
6	6 Cook cum Multitask Helper at Main Office (1 person for entire duration)		30
7	Cook cum Multitask Helper at Site Offices (1 person for each site offices)	24	72
	Sub-Total of Support Staffs	174	450
	Total Staffs	252	612





Annexure 11

Consultation Attendance Sheet



Consultancy Services for Preparation of Detailed Project Report for Improvement and Upgradation of SH & MDRs under Axom Mala– Kamargaon to Kamarbandha – A15 (L:42.094 Km) District: Golaghat – Social Impact Assessment & Resettlement Action Plan Report (Draft)



Attendance Sheet

Project Name: Axom mala Road Project	
Road No.:	Road Distance:
Participants:	
Surveyor/ Supervisor:	
Place of Consultation:	Date of Consultation:

Sr. No	Name of the Participants	Phone Number	Signature





Annexure 12

Consultations Conducted on Proposed Road





Sr.	Type of	Villaga Nama	Date	Number of Participants	
No.	Consultations	Village Name	Date	Males	Females
1	Village Consultation	Gosain Satra Gaon	24.08.2020	12	15
2	Village Consultation	Sungihula	15.08.2020	9	1
3	Women consultation	Khumtai Sungihulla	15.08.2020	0	14
4	ST Consultation	Thengal Gaon	17.09.2020	18	0
5	Commercial Affected Consultations	KamrgaonTinali	18.09.2020	26	5
6	Govt. / Common Property Resources	Napamua L.P. School	25.08.2020	18	4
7	Village Consultation	Bakultal Village	07.09.2020	17	8
8	Village Consultation	Dhanashripara Gaon	26.08.2020	12	14
9	General Consultation	Railway Gate No. 3	27.01.2021	11	3
10	Women consultation	Kamarbandha Thana Ali	19.09.2020	0	14
11	Commercial Affected Consultations	Golaghat Pancholi	02.09.2020	15	0
12	Common Property Resources	Temple(Namghar), Bongaon	18.09.2020	14	0
13	Common Property Resources	Masjid, Golagahat	31.08.2020	7	0
	Total	13 Consultations	Total	159	78
			Participants	2:	37



Date	24.08.2020
Venue	Gosain Satra Gaon
Number of Stakeholders Attended	Male-12; Female -5
Stakeholder Category	Village Consultation

Queries and feedback of Participants and Response from Consultant

Issues Discussed

- People asked about the safety measures of the road. According to them, curves are responsible for accidents of animals and human.
- Property affected people are ready to give their land if they get good compensation for their property.
- In rainy season the rain water from the roads enter their houses, government should provide safety measures. In rainy season we don't have the livelihood option.

- Proper safety measure will be considered and sharp curves will be improved while designing of road.
- Compensation will be paid as per LARR Act 2013 and Assam LARR Rules 2015 and R&R policy framework.
- The improved road will have proper drainage facility to protect the road and surroundings from flooding. Also, Livelihood Restoration Plan will be prepared to minimize the impact on the social life of project affected families

	ursiamini Ethalia, K.		
Mare of	Constitution CoSAIN AA1	KA GASA DIRECTOR	manim (1A) 8) 2.0:
3. 194	Name of the Participants	Phone Number	Signature
1	Do til Blooms	8822019354	Dieparis
4	Kisanet Eli	2204/5-2361	10 mueto
23.	Male Sun /buy	9854560031	42/
4	Mr Andsh Acr	6900994726	Anv V
5/	Nies mak's Boyum	80.880-22.248	Balin Ryan
6	Man Richtogo Bayerra	601416461	Loyum
>.	Jackada Rai	Geo 3/52758	delastr Sal
8	Jaghosla Bair	9101117397	W. COURT FOR
9.	Giapet theme	-43-m=344.	-90
p	file come The	a Halmira M	yatic.
h	Nepum ton-	Halmank.	Anthana.
12	Roma Boma	9101447452	Roma Barca
13	শী ৯% মুদ্র বর	d	
14	Sri Geografia Hastalik	CD00578018	(family
15.	Kaustou Hozazik	0	Rhode
16.	PRAMAS DUTTA		Butte
ŋ.	R.S. Shele		Solute







Date	15.08.2020
Venue	Sungihula
Number of Stakeholders Attended	Male -09; Female-01
Stakeholder Category	Village Consultation

Queries and feedback of Participants and Response from Consultant

Issues Discussed

- Most of the villagers are depend upon the agriculture. Work is available for 8-9 months annually. But they have to commute for 3-4 month to the other village for the employment.
- Daily wages worker losing their livelihood options because of the poor connectivity with city level.
- Women get less wages/income as compared to men

- The Project can be the opportunity to get employment for the villagers. We will request to authority to give priority to the locals while construction of road.
- Improved road will connect the city to the villages and form a good network.
 Also, Livelihood Restoration Plan will be prepared to minimize the impact on the social life of project affected families
- Gender Action Plan will be prepared to help in upliftment of the condition/ status of the women









Date	15.08.2020
Venue	Khumtai Sungihulla
Number of Stakeholders Attended	Females-14
Stakeholder Category	Women Consultation

Queries and feedback of Participants and Response from Consultant

Issues Discussed

- Government should give us good compensation affected land as we don't have other livelihood options.
- Unemployment is the major problem in this area.
- 30% women in the region are socially and economically active. They get less pay as compared to the Men.
- They suggested for improvement in education facility, health facility, police station and women counseling center in their surroundings.

- Compensation will be paid as per the LARR Act 2013 and Assam LARR Rules 2015 and R&R policy framework.
- The Project can be the opportunity to get employment for the villagers. We will request to authority to give priority to the locals while construction of road.
- Employment opportunities and equal pay will be given for equal work.
 Gender Action Plan will be prepared to help in upliftment of the condition/ status of the women.
- Improved road will improve the access to health centers& education institutions etc. and also boost the cultural activities in the region.











Date	17.09.2020
Venue	Thengal Gaon
Number of Stakeholders Attended	Males-18
Stakeholder Category	ST Consultation

Queries and feedback of Participants and Response from Consultant

Issues Discussed

- When will be the actual construction of road start?
- Apart from compensation for land, structure and other assets, what other benefits and support will be provided to the ST under the project?
- Present roads have curves, blind spots which need to be improved.
- What will be the impact on the community after the road construction?
- Due to a number of curves, frequent accidents occur and speed is not maintained.

- The road construction will start as soon as the design of the road gets approved i.e. in few months.
- Adequate compensation will be provided to the ST families as per the LARR Act 2013 and Assam LARR Rules 2015 and R&R policy framework.
- All safety measure will be considered while designing of road.
- Improved roads will boost economic opportunities and activities. A site Sokona Bills is close to the village which attracts visitors in winter due to migrants' birds. So, proposed road will play an important role in economic development and boost tourism of region.
- Curve will be improved by considering the design speed of 80km/hr. and all safety measures will be taken care of.









Date	18.09.2020	
Venue	Kamargaon Tinali	
Number of Stakeholders Attended	Males-26 & Females-05	
Stakeholder Category	Commercial Affected Consultations	

Queries and feedback of Participants and Response

Consultant

from

Issues Discussed

- Will the road actually be developed/improved?
- Will tenant get the compensation for loss of livelihood?
- They want to know exactly when the compensation will be paid
- One of the participants didn't get the compensation yet from Govt. for loss of land and structure in improvement of NH-37
- Appropriate cash compensation should be given for the affected land and structure.

- The road will be improved. The width of road will be increased with enough space for pavement, drainage facility and utilities.
- Yes, they will get compensation as per the LARR Act 2013 and Assam LARR Rules 2015 and R&R policy framework
- After verification of land measurement and legal documents of properties, compensation will be paid (before the construction starts and acquisition)
- This is a different project. We can only assure that all due compensation and assistance as per the entitlement will be paid to you.
- Adequate compensation will be paid through cheque. No cash payment will be made. The participants were also cautioned to remain careful from anyone if he promises payment of compensation in cash.







Public Consultation Summary 6			
Date	25.08.2020		
Venue	Venue Napamua L.P		School
Number of Stakeh	olders Attended	Males-18 & F	emales-04
Stakeholder Categ	ory	Govt. / Comn	non Property Resources Consultations
Queries and	Issues Discussed	1	Response from Consultant
feedback of	• How much po	ortion of the	• It was informed that it is only the boundary
Participants and	school will get a	affected due to	wall which will be shifted slightly inside and
Response from	road improven	ent project?	a small strip of land will be acquired for the
Consultant			road improvement.
	• They requested to arrange		• Yes, government will arrange the skilled
	skilled training program for		training program for the villagers for the
	the villagers		livelihood and economic growth. It is under
			consideration.
	• Provision of	proper street	• Proper safety measure will be considered
	lighting a	nd speed	while designing of road. Also, relevant
	maintenance w	as suggested.	signages will be fixed near curves, schools,
			hospitals etc.
	• Road amenitie	es should be	• Road amenities will be provided in the new



construction

provided in the new road



road construction







Date	07.09.2020
Venue	Bakultal Village
Number of Stakeholders Attended	Males-17; Females- 08
Stakeholder Category	Village Consultation

Queries and feedback of Participants and Response from Consultant

Issues Discussed

- Will we lose our land or structures? Will compensation be paid for the affected properties?
- Will no. of unnecessary speed breakers be removed in the improvement of road and shall we get facility like Zebra Crossing, Underpass, Street lights, etc.?
- What additional facility/ benefits will the villagers get?

- All care will be taken to keep the impact on land, structures and trees minimum.
 Wherever acquisition will happen, adequate compensation as per the LARR Act 2013 and Assam LARR Rules 2015 and R&R policy framework.
- Proper safety measure will be considered while designing of road. The requirement of facilities like street lights, underpass and zebra crossing will be informed to the project authorities
- Govt. will be preparing Gender Action Plan, indigenous people plan, labour management plan, livelihood Restoration plan etc. for the upliftment of the people in the region









Date	26.08.2020
Venue	Dhanashripara Gaon
Number of Stakeholders Attended	Male -12; Female - 14
Stakeholder Category	Village Consultation

Queries and feedback of Participants and Response from Consultant

Issues Discussed

- Villagers welcomed the project as they feel the proposed road will be useful to them in the growth and expansion of their business and other economic activities in Guwahati and Golaghat city.
- What compensation will be paid for our properties and assets?
- Whether Govt. will construct two lanes or four lane road?

- The engineering designs are under preparation and the construction work will start as soon as the design works get approved. It a matter of few months. It will definitely help in the smooth movement for the same.
- It will be a fair compensation based on LARR Act 2013 and Assam LARR Rules 2015 and Resettlement Framework.
- Authority will take a decision as per availability of RoW. But almost road is of 7meter width with 5 meters of paved and earthen pavement.











Date	27.01.2021
Venue	Railway Gate No.3
Number of Stakeholders Attended	Males -11; Females - 03
Stakeholder Category	General Consultation

Queries and feedback of Participants and Response from Consultant

Issues Discussed

- People impacted by the construction of the proposed road are willing to shift to another place if government gives them compensation.
- On railway land there are three houses (non-titleholder), which are affected fully. They are ready to move.
- People living in the houses are laboures and they requested for compensation.

Response from Consultant

- Fair Compensation will be paid as per LARR Act 2013 and Assam LARR Rules 2015 and Resettlement Framework.
- Compensation will be paid to the Nontitleholder also as per the entitlement Matrix prepared for the Axom Mala project.
- Fair Compensation will be paid as per LARR Act 2013 and Assam LARR Rules 2015 and Resettlement Framework.

Consultation Attendance Sheet

6No.: A-15 max M_11 F-03 Supervisor R. S. Shete tion 3 No . Railway Name of the Participants RAMCHANDRA SHE'S 9764875163 SANTOSH KR. SINGH BIZ4055425 MAHATA BUDDIN. HHEMAD KAISHMA KANTA HAZARIM FOOZGI 53 70 5 Md Fith All 60003993399 য়া সুইল प्रदर्भ व्य 6900228402 य बारीय जिल्ल Rajib Ali JAKIR AL ------Khalah Harin 7086722207 Ithe soilie II. Mr. Nachyan Mehal 9823358560 12 Simu All 13 Nozma Hutter व्यक्ती अस्ति Ani Nath ভগদি মাগ্দ 拡 37. IE. 29.









Date	19.09.2020
Venue	Kamarbandha Thana Ali
Number of Stakeholders Attended	Female - 14
Stakeholder Category	Women consultation

Queries and feedback of Participants and Response from Consultant

Issues Discussed

- Women need medical facilities in the village, street lights and police out post at the proposed road
- Roads should be well constructed and maintained.
- Most of women are working but they are not paid equal to men.
 Women are taking loan from Self Help Group and repay the loan in weekly instalment.
- They are also looking forward for any skill development program for themselves.

- The requirement of street light, police post and medical facilities will be informed to the project authorities.
- Road will construct as per IRC and monitor by PWRD for proper maintenance.
- As part of the project a Gender Action Plan will be prepared for the upliftment of the condition/ status of the women. Women will get equal pay for equal work.
- The Resettlement Framework is under preparation. It will specify the provisions of skill development. The framework will be shared with all concerned as soon as it is ready

	Com	suitation Attendence Sheet	
Voject N	une: Axonomaia Road Project		
boad No.	AME/A-IE	Road Distance	# 42.6 % W.
Participal	m.		
	Supervisor		
	Constitution: Year (SANSON TO GNA NO.	10.T	
3, Mo	News of the Participants	Promi Number	Signature
1	milyanii Grey Great	AOVOEZ DEOD	Michael Joset .
1	क्रिकेट विकास राज्य	5054375630	Perder.
1.	Grister sand set		15 Puntrate
4	本のよれずいかり		AND Francis VI
3.	क्षी श्रीचा व्यक्तिय	1284C2 PP # 10	क्ष्मी स्थान
-8.	ज्यो कार्ज जाती, जातू,	A0010 32593	ব্যায়-
χ.	ज्ञानमा मानातु व्याप	DI RADICOJAMEZ	রাগ্রান্
	पश्च अधावका	7678452081	SHAMME.
1.	ज्यात्मल मुख्यका	8676005661	311=107 = 120 m
35.	对鬼帝 (二)的时	9854218802	
11.	PROMILA SAINIA	8876005661	FRANCICA STINE
12.	Cheny Gram	7002325624	Chen Con
13.	RIKUL MICH	01ct274431	(R)
		7002325639	AlBackin
14.			
15.	Aning Saskia	2170-3-2-3-1	A. GARAPSE S.







Date	02.09.2020
Venue	Golaghat Pancholi
Number of Stakeholders Attended	Males - 15
Stakeholder Category	Commercial Affected Consultations

Queries and feedback of Participants and Response from Consultant

Issues Discussed

- As shops are located in the market area, compensation should be more if any shop/structure being affected.
- In City portion, people are demanding for the bridge/ bypass road because of crowd on the market day, accident occurs frequently.
- Apart from compensation for land, structure and other assets, what other benefits and support will be provided under the project

- All care will be taken to minimize the impact on land, structures and trees.
 Wherever acquisition will happen, fair compensation will be paid as per LARR Act 2013 and Assam LARR Rules 2015 and Resettlement Framework.
- The request will be forwarded and the design team will update accordingly.
 Proper safety measure will be considered while designing of road.
 Hence, after construction accident prone area will decrease.
- The government of Assam is preparing a Resettlement Framework which will have provisions for other benefits and support. The document will be shared with all concerned as soon as it is finalized. This activity will be completed before any acquisition under the project

	(bern)	Partie and other land	
Popul N	Mary Andrews Part Proper		
Rood Na.	AMF-A-15	Read Division	= 2.8+400
-	- M-19		
		to the same	
	HIMME PRANCE	MITTOG	
Mana y FG	tedge low immore	Gagerin meeting	mm 2:09-25
200	STREET, STREET, STREET, ST.	The Same Same	Zalenge Lea
1.	Hausele Angel	-	He, Aca Phil
. K	Relative Subgros		Charles Support
	Titor And	-	QD-4
	treuchi Kultu-		rality_
	Hidden Post	-	Interior Day
	Marrier, Alm	7+17935704	nD.
8	MD tak	9889922220	MBbal
	traduct listance	255566073	a.k.
	Dahibe Geogra	+	Experies.
16.	Minimum Tanasak		Mintound Come
- 11	They Ker Bealtin		Wide Wiles
14.	Cabal Fee		St. Flate
38	PEAHIN DOWN	-	Pauline .
16.	Eighal stech	-	Bishal Meri
16.	Poración Historia		T. Hozarino
16	L. H. Strate Co., Line Co., Line	-	T. J. P. D. S. WHIELD
171			
16			
- IX			
- 10			_







Date	18.09.2020
Venue	Temple (Namghar), Bongaon
Number of Stakeholders Attended	Male - 14
Stakeholder Category	Common Property Resources

Queries and feedback of Participants and Response from Consultant

Issues Discussed

- Namghar is religious and prestigious place for the villagers.
 Which part of Namghar will get affected?
- Will temple get compensation for impacting the Boundary wall? Or Govt will reconstruct the wall after improvement of road?
- Namghar committee is willing to give the land if it is being affected and adequately compensated.

- Only the compound wall and Iron Gate is getting impacted. No impact on any other part of the structure is envisaged.
- The Government will appoint a contractor for reconstruction of government and common properties, which are getting affected.
- Adequate and fair compensation will be paid as per LARR Act 2013 and Assam LARR Rules 2015 and Resettlement Framework.

and the	A-IS / AROM MI - RELEGIOUS ARUP EI		- 42.6°0
		COMMITTEE 1	4.0
Linetyte	A R 10 B		Con Inc.
-		ACTORES PARC	HENDRA SHETE
ten ett	2 No. 580	WEADNO DOWN	March 18/09/24
3.56	Raise of the Partition in	From Northell	Elgamer .
1.	propper poles have	DS1634348	proper ple Son
1	Binance Bess	99595es.829	GRb
- 1	Simenia Benthakir	JOLE 11 79 7 8	Spare B. Gard to
- 6	Money Appli.	Proprietts	Mary Hom
	HAPPEN CO.	1117 277 24	图1列数20
- 6	Barren Pormani	6102155957	*propri
	क्रीनेन लगा है।	N/A	明 七年 かはませ
8.	POLIV NEOF	The second second second	BYNOD MEN
9.	Midest Bares.	70021354CI	Springer
. 11	Edwa branda Smissia		المنتقبطة.
11.	attentioned in this	Yoursens:5	300
31.	Atth Borman		259
25	Ramchandon She	Se with	
34	PRANISE BUTTA		p Julio
15.			
16.			
18.7			







Date	31.08.2020
Venue	Masjid, Golagahat
Number of Stakeholders Attended	Males - 07
Stakeholder Category	Common Property Resources

Queries and feedback of Participants and Response from Consultant

Issues Discussed

- How much portion of the Masjid will get affected due to road improvement project?
- Due to no. of curves and no speed breakers, frequent accidents occur in this area.
- Committee is happy to hear about the road improvement. They are ready to give the land, if needed and requested to start the road construction as soon as possible.

- Compound wall and Main wall of Masjid are getting impacted.
- Curve will be improved with proper angle and provision for speed breaker and signages will be incorporated in the road design
- Government is very positive for the Axom Mala project and the road construction will start as soon as possible.









Annexure 13

Sample Grievance Registration Form



Consultancy Services for Preparation of Detailed Project Report for Improvement and Upgradation of SH & MDRs under Axom Mala– Kamargaon to Kamarbandha – A15 (L:42.094 Km) District: Golaghat – Social Impact Assessment & Resettlement Action Plan Report (Draft)



Annexure 13-: Sample Grievance Registration Form

(To be available in Assamese)

- 1. The Asom Mala Program welcomes complaints, suggestions, queries, and comments regarding project implementation. We encourage persons with grievance to provide their name and contact information to enable us to get in touch with you for clarification and feedback.
- 2. Should you choose to include your personal details but want that information to remain confidential, please inform us by writing/typing *(CONFIDENTIAL)* above your name.

Date	Place of Reg	Place of Registration						
Contact Information/Po	ersonal Details							
Name:		Gender: MaleFe	male Age:					
Home Address								
Village / Town								
District								
Phone no.								
E-mail								
Complaint/Suggestion/Comment/Question Please provide the details (who, what, where and how) of yourgrievance below: If included as attachment/note/letter, please tick here:								
How do you want us to reach you for feedback or update on your comment/grievance? FOR OFFICIAL USE ONLY								
Registered by: (Name of	Official registering grievance)						
Verified through:	Note/Letter	E-mail	Verbal/Telephonic					
Reviewed by: (Names/Positions of Official(s) reviewing grievance)								
Action Taken:								
Whether Action Taken	Disclosed:	Yes	No					
Means of Disclosure:								





Annexure 14

Terms of Reference for Monitoring and Evaluation Consultants



A. Introduction

The PWRD intends to hire the services of an independent consultant to monitor and evaluate implementation of the RP being carried out by the PIU with the support of the Implementation Agencies deployed. Monitoring and evaluation will include, but will not be limited to, (i) the progress and effectiveness of the implementation of the RP; and (ii) the evaluation of income restoration and post-resettlement conditions of the displaced persons (DPs) and affected communities, including host communities.

B. Objectives and Requirements of Monitoring and Evaluation

The objectives of the M&E consultancy services are (i) to assess the implementation of the RP; (ii) to monitor the schedules and the achievement of targets; and (iii) to evaluate whether the outcomes of social development objectives of the project are being achieved. The objectives of monitoring and evaluation are to assess whether the LARP is implemented on schedule and within budget and whether the goals and principles of the LARP are achieved. Specifically, monitoring and evaluation will focus on the following aspects of the DPs' situation and the resettlement process.

- > Social and economic situation prior to and after land acquisition and/or resettlement;
- > Timely disbursement of funds;
- > Functioning of the grievance redress mechanism
- Environmental conditions;
- Social adaptability after resettlement;
- ➤ Rehabilitation of vulnerable groups
- > Special items related to the vulnerable groups;
- Conditionand quality of land land users:
- Measures taken to restore affected livelihoods; and,
- Living conditions and economic status of DPs following resettlement in comparison to the "without project" scenario.

C. Scope of Services

The Consultant will undertake to do the following assignments:

- Undertake the supervision of RP implementation to ensure the delivery of entitlements to DPs inaccordance with the provisions and procedures of R&R Policy;
- ii. Advise and guide the RP Implementation Agency to implement the RP in accordance with theirTerms of Reference;
- iii. Assist the PIU and field units to oversee the implementation of RP;
- iv. Participate in periodical meetings held between PIU and RP Implementation Agency/district administration to assist the PIU for successful outcomes of the meetings;
- v. Undertake reviews on behalf of PIU of all documents and reports related to land acquisition and resettlement received from the RP Implementation Agency and



consultants and advise the PIU for taking appropriate decisions on such reports;

- vi. Assist the PIU to respond to the World Bank on any matters related to the implementation of RAP and related matters;
- vii. Provide certification prior to invitation of bid of the milestone confirming the completion of land acquisition, payment of compensation, mitigation of resettlement impacts and reconstruction of community properties in the respective stretches;
- viii. Ensure synchronization of R&R implementation with civil works timetable to avoid time and cost over runs. This should be done in close co-ordination with the construction supervision consultants;
- ix. Assist PIU in reviewing any additional reports submitted by the consultants or RAP Implementation Agency during the implementation;
- x. Prepare annual reports on the implementation of Resettlement Plan including land acquisition and payment of compensation;
- xi. Organization of periodical training in the implementation of RP and delivering of entitlements, consultations etc. to PIU staff and RP Implementation Agency as necessary.

Monitoring and evaluation will include (i) the verification or establishment of a socioeconomic baseline of the DPs prior to actual {land acquisition, physical displacement/relocation, loss of assets or disruption of businesses (as relevant)}; (ii) verification of internal monitoring data and reports; (iii) the regular monitoring of their {resettlement or displacement/relocation (as relevant)} and adjustment during Project implementation; and (iv) evaluation of their situation for a period of {one or two years} after land acquisition or displacement or relocation (as relevant)}. In addition, qualitative and quantitative evaluation will be made on the sustainability of living conditions of DPs. Investigation will include consultations and observations with DPs, IAs, local officials, village leaders, as well as a quantitative sample survey of at least 20% of displaced households. Focus group discussion will be conducted with male and female DPs, and vulnerable groups.

If the findings of the EM indicate significant compliance gaps, the EM will work with the EA and PIU to prepare a separate corrective action plan (CAP) in cooperation with the relevant stakeholders, to address pending or new LAR impacts. The EM will monitor and report on the implementation of the CAP.

The consultant will carry out impact assessment four times during the contract period, one at the end of each year of the contract period. Each evaluation will cover all AFs who have spent more than 6 months after receiving compensation or assistance or both.

For concurrent Impact Evaluation the M& E Consultant shall:

- i. Verify whether the objectives of resettlements have been realized, particularly the changes inthe in the living standards;
- ii. Impact assessment is to be compared with the baseline values for key socioeconomic as given in the RP. If such information is not available information based on the same time of survey, has to be collected on recall basis;





- iii. to assess whether the compensation is adequate to replace the loss assets;
- iv. to assess how the compensation has been utilized;
- v. assess the perceived benefits and losses of resettlement
- vi. Assess the level of satisfaction of the various assets provided as part of R&R implementation;
- vii. Based on the impact assessment, suitable remedial measure is to be proposed for anyshortcomings and;
- viii. Remedial measure if DPs are not able to improve their living standards.

D. Monitoring Indicators

Monitoring will include process, output and outcome indicators. The monitoring framework and formatsstipulated in the RPF and RP will be adopted. The following general indicators will be covered.

- i. Disbursement of entitlements to DPs and enterprises/businesses: compensation, relocation, housing, cultivated farmland, and employment as specified in the LARP.
- ii. Provision of relocation options: the displaced persons must move into chosen resettlement/ housing option at least one month before physical displacement/relocation; for those opting for self-construction, payment of compensation and provision of housing sites should be completed at least three months before physical displacement/relocation; the compensation for construction of houses should be equivalent to the replacement cost; the DPs must receive their entitlements and allowances on time.
- iii. Development of economic productivity: re-allocation of cultivated land, land restoration, job opportunities available to DPs, number of DPs employed or unemployed.
- iv. Standard of living: Throughout the implementation process, the trends in standards of living will be observed and the potential problems in the way of restoration of standards of living will be identified and reported. The Monitor will carry out a comprehensive socio-economic survey after the completion of resettlement implementation to document the standards of living and the conditions of the DPs after resettlement. The survey will be updated annually.
- v. Restoration of civic infrastructure: all necessary infrastructure should be restored at the resettlement sites at least up to a standard equal to the standard at the original location; the compensation for all infrastructure should be sufficient to reconstruct it to the same quality
- vi. Effectiveness of Resettlement Planning. Adequacy of assets measurement, entitlements, sufficiency of budget, and timeliness of mitigation measures.
- vii. Level of satisfaction of DPs: level of satisfaction of DPs with various aspects of the resettlement program; the operation of the mechanisms for grievance redress will be



reviewed and the speed and results of grievance redress measures will be monitored.

- viii. Social adaptability and cohesion: impact on children, indigenous peoples/ethnic minorities and other vulnerable groups, public participation, DPs' attitudes and reaction to post resettlement situation, number of complaints and appeal procedures, implementation of preferential policies, income restoration measures, and improvements in women's status in villages.
- ix. Other Impacts. The monitor will verify if there are unintended environmental impacts and impacts on employment and incomes.

E. Special Considerations

Special attention will be paid to women, indigenous peoples/ethnic minorities/groups, as well as the poor and vulnerable groups during monitoring; these include:

- i. The status and roles of women: Closely monitor any change in women's status, function and situations. At least 40% of DPs surveyed will be women.
- ii. Differential impacts on indigenous peoples/ethnic minority groups. Closely monitor the socio- economic status of indigenous peoples to ensure that they have not been further marginalized. Monitoring indicators should to the extent possible be disaggregated by gender and ethnicity.
- iii. Care and attention to vulnerable groups: Closely monitor living conditions of the poor, the elderly, the handicapped, female headed households and other vulnerable groups after resettlement, to ensure that their livelihood is improved.
- iv. Monitoring and evaluation will provide information on the utilization and adequacy of resettlement funds.

F. Reporting

The Consultant shall submit the following reports:

- i. Inception Report with mobilization details
- ii. Quarterly Monitoring Reports
- iii. Evaluation Reports(four)
- iv. Annual progress Reports
- v. Final Completion Report containing implementation experience and lessons learned. All reports should be submitted in hard copy and soft copy in MS Word for easy transmission.

G. Methodology

As a part of the proposal, the consultants will propose the methodology to carry out the assignment. Themethodology shall describe briefly (3-5 pages) the approach the consultant will adopt in carrying out the assignment and realize the objectives of the assignment.





H. Time line

The Consultant shall be hired for the period of project implementation that is 3 years.

I. Team for the Assignment

The Consultant shall deploy a team of which the positions and minimum qualification are stated in the following, with least one woman professional:

Team Leader: S/he should be a post-graduate in social sciences with at least 10 years of experience in the field of social development and projects requiring land acquisition. (Experience in land Acquisition is mandatory) S/he should have monitoring and evaluation experience of more than 5 projects, and should have held responsible positions in the previous assignments including as team leader. S/he should have adequate managerial skill and should be conversant with the region and the regional language.

Sub-Professional I: S/he should be a graduate in social sciences with at least 7 years of experience in the field of social development and participating rural appraisal. S/he should adequate knowledge of computers and should be conversant with the region and the regional language.

Sub-Professional II: S/he should be a graduate in statistics with good knowledge of computerized database development and management and should be conversant with the region and the regional language.

Sub-Professional III: S/he should be a graduate in civil engineering with at least 7 years of experience in construction/maintenance of infrastructure projects. S/he should good knowledge of land measurement and should be conversant with the region and the regional language.

Support Staff: There should be an adequate number of support staff. They should be able to perform as asked be the members of the team. There should be a good mix of women and men.

J. Location of office

The Consultant is required to have an office in Guwahati.

K. Payment Schedule

The payment schedule will be made against outputs as decided by the PMU.



Annexure 15 Revenue Circle Rate





1. Bokakhat circle rates (District -Golaghat)

mete of Village	Mouza	Trade	site (I)	Trade	site (III)	Trade	e site (III)	n'arth	AT A PARTIE WAS	7					
26-		Prevailing	Proposed	Prevailing	Proposed	Prevailing	Proposed		ntial site (I)		ntial site (II)		ntial site (III)	· Agrica	iture
Numaligar Tawn	Bokaknat	Nil	25 Lakh to 30 Lakh	Nil			15 Lakh to 20 Lakh	Prevailing	Proposed 10 Lakh to 15 Lakh	Prevailing 5 Nil	Proposed 8 Lakh to 10 Lakh	Prevailing 5 Lakh to 6	Proposed	Prevailing	Proposed
Numoligor pothar	Bokakhat	Nil	Nil	Nil	Nil	Nil	Nil	Nil	Nil	Nil	Nil	Lakh 1 Lakh to 1.5			3 Lakh to 4 Lakh to 1.2
Rouduwar Gaon	Bokakhat	Nil	25 Lakh to 40 Lakh	Nil	15 Lakh to 20 Lakh		8 Lakh to 10	Nil	6 Lakh to 8	Nil	Nil	Lakh 4 Lakh to 5 Lakh	no recommende a serie	h 1 Lakh to 1.2 Lakh	CORM
Kalioni Block	Bokakhat	Nil	20 Lakh to 25 Lakh	Nil	15 Lakh to 20 Lakh	10 Lakh to 12 Lakh	10 Lakh to 15 Lakh	Nil	8 Lakh to 10		Nil	6 Lakh to 8	4 Lakh to 5 Lakh		2 Lakh to 4 L
Numoligar N.C	Bokakhat	Nil	Nil	Nil	Nil	Nil	Nil	Nil	Nil	Nil	Nil	Lakh 2 Lakh to 3 Lakh	6 Lakh to 8 Lakh		4 Lakh to 5 La
Mikirchang Bagisa	Bokakhat	Nil .	Nil	Nil *	Nil	Nil *	Nil	Nil *	Nil	Nil .	NII	2.5 Lakh to 3 Lakh	2 Lakh to 3 Lakh 2.5 Lakh to 3 Lakh		
Bihora Bagisa	Bokakhat	Nil	Nil	Nil	Nil	6 Lakh to 7 Lakh	6 Lakh to 7 Lakh	Nil	Nil	NK	Nil	2.5 Lakh to 3 Lakh			1 Lakh
Borchapori Bagisa Gaon	Bokakhat	Nil	Nil	Nil	8 lakh to 10 Lakh	5 Lakh to 6 Lakh	08 Lakh to 9 Lakh	Nil	6 Lakh to 8	3 Lakh to 4	6 Lakh to 7	2 Lakh to 3 Lakh		1 Lakh to 2 Lakh	
Kuruwabahi Hatra	Bokakhat	Nil	Nil	Nil	Nil	Nil	Nil	2 Lakh- 3 Lakh	2 Lakh	Nil	Nil	1.5 Lakh- 2 Lakh	4 Lakh to 5 Lakh	1.5 Lakh	2 Lakh-3 La
Naobhangi	Bokakhat				-				2 00	1500	1411	Lakn	1.5 Lakh	80000- 1.2 Lakh	80000.00
BudhBari Gaon Boraikhowa	Mohura	Nil	Nil	Nil.	Nil	1 Lakh to 2 Lakh	6 Lakh to 7 Lakh	Nil	3 Lakh to 5 Lakh	90000 to 1.5	2.5 lakh to 3.5 Lakh	80000 to 1.8 Lakh	2 folds to 2.5 (olds	50000	1.5 lakh to
Chapori	Bokakhat		Nil		Nil		Nil		Nil		1.2 Lakh	40000-60000		50000 to 1.2 Lakh	Lakh
Dhudang Gaon	Mohura	Nil	Nil	Nil	7 lakh to 9 Lakh	1.2 Lakh to 3 Lakh	5 Lakh to 6 Lakh +	Nil	3 Lakh to 4 Lakh *	1 Lakh to 1.25 Lakh	2.5 Lakh to 3.5	80000 to 2 Lakh	1 Lakh 2 lakh to 2.5 Lakh	30000-50000	_1.5 lakh to :
Bordihingia Gaon	Mohura .	Nit	Nil -	3 Lakh to 4 Lakh	12 Lakh to 15 Lakh	2 Lakh to 3 Lakh	7 Lakh to 8 Lakh	Nil	6 Lakh to 7 Lakh	1.5 Lakh to 2.5 Lakh	5 Lakh to 6	90000 to 2			Lakh
parghat Gaon	Mohura	Nii *	Nil	* Nil	7 lakh to 8 Lakh	1 5 Lakh to 3.5 Lakh	6 Lakh to 8 Lakh	- Nil	6 Lakh to 7 Lakh	1.20 Lakh to	S Lakh to G	90000 to 2	_	60000 to 1.5 Lakh	-
Karonihula Gaon	Mohura	Nil	Nil	3 Lakh to 4 Lakh	12 Lakh to 15 Lakh	2 Lakh to 3 Lakh	5 Lakh to 8 Lakh	Nil	6 Lakh to 7 Lakh	1.5 Lakh to 2.8 Lakh	Lakh 5 Lakh to 6 Lakh	90000 to 2		60000 to 1.5 Lakh	
Rongagora Gaon	Mohura	NI,	_ Nil	Nil	5 lakh	2 Lakh to 2.5 Lakh	3 Lakh to 4 Lakh		2.5 lakh to 3	Nil Nil	2 Lakh to 2.5		* 2000 NO 1	60000 to 1.5 Lakh	2 lakh to 3 Lai
Goria Gaon	Mohura	Nil	Nil	NII	Nil	2 Lakh to 2.5 Lakh	4 Lakh to 5 Lakh	Nil	3 lakh	Nil	Lakh 2.5 Lakh to 3	1.5 Lakh	2 Lakh	80000-1 Lakh	1.5 lakh
Ongagora Grant Gaon	Mohura	Nil	Nil	Nil	Nit	2 Lakh to 2.5 Lakh	4 Lakh to 5 Lakh	Nil	3 lakh	Nil	2.5 lakh to 3	1 Lakh	2 lakh	85000- 1.2 Lakh	1,5 lakh
Dihingiya Gaon	Mol-ura	Nil	Nil	Nil U	ا Lakh to 8 کر Lakh	3 Lakh to 4	6 Lakh to 7	F.0.11	& Lakh to 6	Nil	lakh to 5	1.5 Lakh	2 Lakh	85000- 1.2 Lakh	1.5 lakh



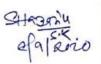


2. Khumtai Circle rates (District- Golaghat)

VILLAGE WISE ZONAL VALUE OF KHUMTAI REV. CIRCLE (PER BIGHA) IN THE YEAR OF 2018-19 Lot No :- 6, Mouza – Khumtai

SINo.	Village	Mouza	Existing Trade Site-(1) 2015-16	Proposed Trade Site (1) 2018-19	Existing Trade Site-(2) 2015-16	Proposed Trade Site-(2) 2018-19	Existing Trade Site-(3) 2015-16	Proposed Trade Site (3) 2018-19	Existing Residential (1) 2015-16	Proposed Residential (1) 2018-19	Existing Residential - (2) 2015-16	Proposed Residential (2) 2018-19	Existing Residential - (3) 2015-16	Proposed Residential (3) 2018-19	Existing Agriculture 2015-16	Proposed Agriculture 2018-19	Proposed Agriculture (within 100mtrs. of both side of N.H.37) 2018-19	Remarks
1	2	3	4	5	6	7	- 8	18.86					ш				× 00	
1	Leteku	Khumtai	4,00,000/-	4,50,000/-	3,50,000/-			9	10	. 11	12	13	14	15	16	17	18	19
_	Chapori		,	4,50,000/-	3,30,000/-	3,50,000/-	2,50,000/-	3,00,000/-	1,20,000/-	2,50,000/-	80,000/-	2,00,000/-	70,000/-	1,75,000/-	70,000/-	1,50,000/-	N/A	
2	No 1 Potia Pathar	Khumtai	2,50,000/-	4,00,000/-	1,50,000/-	3,00,000/-	1,00,000/-	2,50,000/-	1,20,000/-	2,50,000/-	90,000/-	2,00,000/-	70,000/-	1,75,000/-	75,000/-	1,75,000/-	N/A	
3	No 2 Potia Pathar	Khumtai	2,50,000/-	4,00,000/-	1,50,000/-	3,00,000/-	1,00,000/-	2,50,000/-	1,20,000/-	2,50,000/-	95,000/-	2,00,000/-	70,000/-	1,75,000/-	75,000/-	1,75,000/-	N/A	
4	Dabidubi	Khumtai	3,00,000/-	5,00,000/-	1,75,000/-	3,00,000/-	1,00,000/-	2,50,000/-	1.50.0001							1,15,000	WA	
5	Butolikhowa	Khumtai	2,50,000/-	3,00,000/-	2,00,000/-		110000000000000000000000000000000000000		1,50,000/-	2,50,000/-	1,20,000/-	2,00,000/-	75,000/-	1,75,000/-	80,000/-	2,00,000/-	N/A	-
	Tup		2,50,000	3,00,000/-	2,00,000/-	2,50,000/-	90,000/-	2,00,000/-	1,20,000/-	1,75,000/-	1,00,000/-	1,50,000/-	90,000/-	1,25,000/-	80,000/-	1,00,000/-	N/A	
6	No 2 Butolikhowa	Khumtai	2,00,000/-	4,00,000/-	1,50,000/-	3,00,000/-	1,00,000/-	2,50,000/-	1,00,000/-	2,50,000/-	80,000/-	2,00,000/-	70,000/-	1,75,000/-	75,000/-	2,00,000/-	N/A	-
2	No 1 Butolikhowa	Khumtai	2,50,000/-	4,00,000/-	1,50,000/-	3,00,000/-	1,00,000/-	2,50,000/-	1,00,000/-	2,50,000/-	80,000/-	2,00,000/-	60,000/-	1,75,000/-	75,000/-	2,00,000/-	N/A	
8	No 49 Khumtai Grant	Khumtai	4,50,000/-	4,00,000/-	4,00,000/-	3,00,000/-	2,00,000/-	2,50,000/-	1,75,000/-	2,50,000/-	1,00,000/-	2,00,000/-	80,000/-	1,75,000/-	95,000/-	1,75,000/-	N/A	
8	Bogorioni	Khumtai	2,50,000/-	3,00,000/-	1,50,000/-	2,50,000/-	1,00,000/-	2,00,000/-	1,00,000/-	1,75,000/-	75 0001	1.50.005						
10	Leteku		4,00,000/-		3,50,000/-				the last section of the section of t		75,000/-	1,50,000/-	50,000/-	1,25,000/-	50,000/-	1,00,000/-	N/A	
	Chapori		1,000,000/-	3,00,000/-	3,30,000/-	2,50,000/-	2,50,000/-	2,00,000/-	1,20,000/-	1,75,000/-	80,000/-	1,50,000/-	70,000/-	1,25,000/-	70,000/-	1,00,000/-	N/A	-







1								Lot No	:- 5, Mou	ıza – Khur	ntai							
SINo.	Village	Mouza	Existing Trade Site-(1) 2015-16	Proposed Trade Site (1) 2018-19	Existing Trade Site-(2) 2015-16	Proposed Trade Site-(2) 2018-19	Existing Trade Site-(3) 2015-16	Proposed Trade Site (3) 2018-19	Existing Residential (1) 2015-16	Proposed Residential (1) 2018-19	Existing Residential - (2) 2015-16	Proposed Residential (2) 2018-19	Existing Residential - (3) 2015-16	Proposed Residential (3) 2018-19	Existing Agriculture 2015-16	Proposed Agriculture 2018-19	Agriculture (within 100mtrs. of both side of N.H.37) 2018-19	Remarks
1	2	3	4	5	6	7	8	9	10	11	12	13	14	15	16	17	18	19
1	Khumtai	Khumtai	5,00,000/-	8,00,000/-	3,75,000/-	7,00,000/-	2,50,000/-	6,00,000/-	1,50,000/-	4,00,000/-	90,000/-	3,00,000/-	60,000/-	THE PERSON NAMED IN COLUMN	45,000/-	2,00,000/-	N/A	.,,
2	Na-gaon	Khumtai	5,00,000/-	8,00,000/-	3,75,000/-	7,00,000/-	2,50,000/-	6,00,000/-	1,50,000/-	4,00,000/-	90,000/-	3,00,000/-	60,000/-	2,50,000/-	45,000/-	2,50,000/-	N/A	

Circle Office! Imse Khumtal Revenue! Imse Khumtal

SHOOP!

Helosijan Caon Ca				-		~	~	2.5	22							-			
2 3 4 5 6 7 8 9 10 11 12 13 14 15 16 17 18 200 2000 2000 200 200 200 200 200 200		Village		8	9 at ==	Existing Trade Site-(2 2015-16	Proposed Trade Site-(2 2015-19	Existing Trade Site(3) 2015-16	Proposed Trade Site (3) 2018-19	Existing Residential (1) 2015-16	Proposed Residential (1) 2018-19	Existing Residential - (2) 2015-16	oposed dential (5 E 3	Proposed Residential (3) 2018-19	Existing Agriculture 2015-16	Proposed Agriculture 2018-19	Proposed griculture (within mirs. of both side. NJL37) 2018-19	Remaris
Soukona gaon Khumtai 3,00,000/- 4,00,000/- 2,90,000/- 2,00,000/- 2,00,000/- 2,00,000/- 2,50,000/- 2,50,000/- 2,50,000/- 2,50,000/- 2,50,000/- 2,50,000/- 2,50,000/- 2,50,000/- 2,50,000/- 2,50,000/- 2,50,000/- 2,50,000/- 1,75,000/- 1,75,000/- 1,50,000/-		2	3	4	5	6	2			1.6		The same	1001	ATT				- 0	
Helosijan Chumtai 2,00,000/- 3,00,000/- 1,75,000/- 2,50,000/- 2,50,000/- 2,50,000/- 2,50,000/- 2,50,000/- 2,50,000/- 2,50,000/- 2,50,000/- 2,50,000/- 1,50,00			Khumtai	3,00,000/-	4,00,000/-,	2,90,000/-	3.00.000/-	2.00.0004		* 1		46.34		14	15	16	17	18	1
No. 68 Khumtai Cann Ca		To 1 (100) (1) (1)	225 27 57 77 77		A CONTRACTOR OF THE PARTY OF TH		12/20/20/20	2,00,000	2,50,000/-	3,00,000/-	3,50,000/-	2,75,000/-	3,00,000/-	2,00,000/-	2,50,000/-	2,00,000/-	2,50,000/-	N/A	-
No. 68 Khumtai Grant Sungihula Khumtai	-		Khumtai	2,00,000/-	3,00,000/-	1,75,000/	2,50,000/-	1,50,000/-	2.00.000/-	2.50.000/	2 50 0001	77 22 22 22 22 22 22 22 22 22 22 22 22 2	-200	-			Presentation.	1800.00	
Crant Cran	-	the best of the contract of th	Whymatai			1,		1.000.000.000		21,50,000	2,50,000/-	1,90,000/-	2,00,000/-	1,50,000/-	1,75,000/-	1,00,000/-	1,50,000/-	N/A	
Horuakhat Khumtai 3,00,000/- 4,00,000/- 2,90,000/- 3,00,000/- 2,50,000/- 3,00		Khumtai	remaintai		****	****	****		****	2,50,000/-	2,50,000/-	2,00,000/-	2,00,000/-	1,50,000/-	1,75,000/-	1,20,000/-	1,50,000/-	N/A	_
Horuakhat Khumtai 3,00,000/- 4,00,000/- 2,90,000/- 3,00,000/- 2,50,000/- 3,00,000/- 3,00,000/- 3,00,000/- 3,00,000/- 2,75,000/- 2,75,000/- 2,75,000/- 2,75,000/- 2,75,000/- 2,75,000/- 2,75,000/- 3,75	-	Sungihula	Khumtai	****	****	1 (44)		-	1							C140-01000-0110	700000000000000000000000000000000000000	5000000	
3,00,000/- 2,50,000/- 3,00,000/- 3,00,000/- 2,75,000/- 2		Horuakhat	Khumtai	3,00,000/	the think had been	-				1,50,000/	2,50,000/-	1,20,000/-	2,00,000/-	1,00,000/-	1,75,000/-	1.00.000/-	1.50.000/		
			10000000	Aledia Alebania	1 11000	2,90,000	- 3,00,000/	2,00,000/-	2,50,000/	3,00,000/	-\000,000/-	2,75,000/-	2,75,000/-	STREET, Street, and constructive plants of publications	The second section of the second	THE PERSON NAMED IN COLUMN TWO IS NOT THE OWNER.	The second secon		-



Stalkore




	100						,	Lot No	:- 2, Mou	iza – Khui	ntai	GHA) IN	THE YEA	R OF 201	8-19		1000	
	Village	Мекл	Existing Trade Site-(1) 2015-16	Proposed Trade Site (1) 2018-19	Existing Trade Site-(2) 2015-16	Proposed Trade Site-(2) 2018-19	Existing Trade Site-(3) 2015-16	Proposed Trade Site (3) 2018-19	Existing Residential (1) 2015-16	Proposed Residential (1) 2018-19	Existing Residential - (2) 2015-16	Proposed Residential (2) 2018-19	Existing Residential - (2) 2015-16	Proposed Residential (2) 2018-19	Existing Agriculture 2015-16	Proposed Agriculture (Within 100mtrs, of both side of N.H.37) 2018-19	Proposed Agriculture (Outside 100mtr. of both side of N.H.37) 2018-19	Remarks
1	2	3	4	5	6	7		0			1200						` =	
1	Bongaon	Khumtai	8,00,000/-	9,00,000/-	7,00,000/-	8,00,000/-		or manufacture and	10	H	12	13	14	15	16	17	18	19
		C CHOCOMANN		2,100,1000	7,00,000/-	8,00,000/-	6,00,000/-	7,00,000/-	4,50,000/-	6,00,000/-	3,50,000/+	4,50,000/-	3,00,000/-	3,00,000/-	2,50,000/-	2,75,000/-	2,60,000/-	- 22
2	Boruah Gaon	Khumtai	8,00,000/-	9,00,000/-	7,00,000/-	8,00,000/-	6,00,000/-	7,00,000/-	4,50,000/-	4,50,000/-	3,50,000/-	4,00,000/-	3,00,000/-	3,00,000/-	2,50,000/-	2,75,000/-	2,60,000/-	
r	Kachupathar	Khumtai	6,00,000/-	6,00,000/-	4,50,000/-	4,50,000/-	3,50,000/-	3,50,000/-	3,25,000/-	3,50,000/-	3,00,000/-	3,00,000/-	2,25,000/-	2,50,000/-	2,00,000/-	2,50,000/-	N/A	

Knumtal Knumtal

=19382 4 518.

	Village	Mouza	Existing Trade Site-(1) 2015-16	Proposed Trade Site (1) 2018-19	Existing Trade Site-(2) 2015-16	ProposedTrade Site-(2) 2018-19	Existing Trade Site-(3) 2015-16	Proposed Trade Site (3) 2018-19	Existing Residential (1) 2015-16	Proposed Residential (1) 2018-19	Existing Residential - (2) 2015-16	Proposed Residential (2) 2018-19	Existing Residential - (2) 2015-16	Proposed Residential (2) 2018-19	Existing Agriculture 2015-16	Proposed Agriculture (Within 100mtr., of both side of N.H.37) 2018-19	Proposed Agriculture (Outside 100mtr. of both side of N.H.37)	Remarks Remarks
1	2	3	4	5	6	7	8	9	10	11	12	13	14	15	16	17	18	19
-	Kamargaon	Khumtai	8,00,000/-	9,00,000/-	4,50,000/-	6,50,000/-	3,00,000/-	3,50,000/-	2,50,000/-	6,00,000/-	2,00,000/-	3,00,000/-	1,50,000/-	2,50,000/-	1,20,000/-	2,50,000/-	2,00,000/-	
2	Thengal Gaon	Khumtai	8,00,000/-	9,00,000/-	4,50,000/-	6,50,000/-	3,00,000/-	3,00,000/-	2,50,000/-	6,00,000/-	2,00,000/-	3,00,000/-	1,50,000/-	2,00,000/-	1,20,000/-	1,50,000/-	1,30,000/-	
3	Sunari Gaon	Khumtai	8,00,000/-	8,00,000/-	4,50,000/-	5,00,000/-	3,00,000/-	3,00,000/-	2,50,000/-	3,00,000/-	2,00,000/-	2,50,000/-	1,50,000/-	2,00,000/-	1,20,000/-	1,50,000/-	N/A	
1	Chaukona Gaon	Khumtai	3,00,000/-	4,00,000/-	2,50,000/-	3,00,000/-	1,50,000/-	2,50,000/-	1,50,000/-	2,00,000/-	1,20,000/~	1,50,000/-	1,00,000/-	1,00,000/-	1,00,000/-	1,00,000/-	N/A	







2				VILLAG	E WISE Z	ONAL V	ALUE OF	KHUMT Lot No	AI REV. :- 7, Mou	CIRCLE (PER BIG	HA) IN	THE YEAR	R OF 2018	3-19			
N IX	Village	Moura III-esa-II-esa-III	3 T	Proposed Trade Site (1) 2018-19	Existing Trade Site-(2) 2015-16		Existing Trade Site-(3) 2015-16	Proposed Trade Site (3) 2018-19	Existing Residential (1) 2015-16	Proposed Residential (1) 2018-19	Existing Residential - (2) 2015-16	Proposed Residential (2) 2018-19	Existing Residential - (3) 2015-16	Proposed Residential (3) 2018-19	Existing Agriculture 2015-16	Proposed Agriculture 2018-19	Proposed Agriculture (within 100mex, of both side of N.H.37) 2018-19	Remarks
1	2	3	4	5	6	7	8	9	10	11	12	13	14	15	16	17	18	19
١	Habichowa	Khumtai	***********	4,00,000/-		3,50,000/-		3,00,000/-	1,00,000/-	3,00,000/-	80,000/-	2,50,000/-	60,000/-	2,00,000/-	80,000/-	2,00,000/-	N/A	
2	No 24 Hautoli Grant	Khumtai	2,00,000/	4,00,000/	1,50,000/-	3,50,000/-	1,00,000/-	3,00,000/-	1,00,000/-	3,00,000/-	80,000/-	2,50,000/-	60,000/-	2,00,000/-	80,000/-	1,75,000/-	N/A	
3	No 1 Hautoli Habi	Khumta		4,00,000/		3,50,000/-	********	3,00,000/-	80,000/-	3,00,000/-	70,000/-	2,50,000/-	50,000/-	2,00,000/-	60,000/-	1,50,000/-	N/A	





		1	1					Little	ITAI REV o :- 8, Mo	uza – Knu	mtai							
A DI	W.	Мошя	Existing Trade Site-(1) 2015-16	Proposed Trade Site (1) 2018-19	Existing Trade Site-(2) 2015-16	Proposed Trade Site-(2) 2018-19	Existing Trade Site-(3) 2015-16	Proposed Trade Size (3) 2018-19	Existing Residential (1) 2015-16	Proposed Residential (1) 2018-19	Existing Residential . (2) 2015-16	Proposed Revidential (2) 2018-19	Existing Residential . (5) 2015-16	Proposed Residential (5) 2018-19	Existing Agriculture 2015-16	Prepased Agriculture 2018-19	Proposed Agriculture (within Dimen, of both side of NULLI) 2018-19	Remis
1	2	3	4	5	6	7	8		10	11	12	13					=	
1	Hautoli	Khumtai	2,00,000/-	4,00,000/-	1,50,000/-	3,00,000/-	1,00,000/-	2,50,000/-	1,50,000/-	2,50,000/-	1,00,000/-	2,00,000/-	80,000/-	1,75,000/-	16	17	18	11
	***************************************	1	The second second			Total Committee	150726000		.,,	ada afacaca.	1,00,000	2,00,000	au,000/-	1,73,000/-	1,00,000/-	1,75,000/-	NIA	
-	No 27 Hautoli Grant	Khumtai	2,00,000/-	4,00,000/-	1,50,000/-	3,00,000/-	1,00,000/-	2,50,000/-	1,50,000/-	2,50,000/-	1,00,000/-	2,00,000/-	80,000/-	1,75,000/-	1,00,000/-	1,75,000/-	N/A	
3	Melamora	Khumtai	2,00,000/-	5,00,000/-	1,50,000/-	4,00,000/-	1,00,000/-	3,50,000/-	1,50,000/-	3,50,000/-	1,00,000/-	3,00,000/-	80,000/-	2,50,000/-	1,00,000/-	1,75,000/-	N/A	







3. Golaghat circle rates (District - Golaghat)

SI. No	Name of Circle	Name of Mouza	Area	Class of Land	Bigha Rate of the land (in takhs) (propose value)	Remarks Earlier value (in lakhs)
1	2	3	4	5	6	7
1	Golaghat	Moukhowa	Golaghat Municipality area:- Kushal Konwar Hospital road side area, Tokani Park area, Thana Chariali to Main Bazar, Central Hotel area and Main Bazar area, Alupatty area etc.	Trade Site :1	Rs.80,00,000/- To Rs.1,30,00,000/-	Rs.50,00,000/ To Rs.80,00,000/
2	Golaghat	Moukhowa	Bengenakhowa Chariali area to Loka Bora Guest House, Arrengapara Chariali area, Kumarpatty Railway Gate area, Court Road side, Hindi School Road side area etc.	Trade Site:-2	Rs.50,00,000/- to Rs.90,00,000/-	Rs.30,00,000, To Rs.50,00,000
3	Galaghat	Moukho	Mission Tiniali, College Tiniali road side, Panch Ali Road side, Tapon Nagar road side area etc.	Trade Site:-3	Rs.40,00,000/- to Rs.80,00,000/-	Rs.30,00,000, To Rs.40,00,000
4	Golaghat	Moukhowa	Road side area of Golaghat Law College & H.P.B. Girls' College area, nearest area of D.R. College & Commerce College area, Chandfmari area, Phonidhar Bordoloi School, Amulapatty (New) Tenpur, Topan nagar Road side, Santipur Kumarpatty Road side, Bagicha All road side, Jonaki Nagar Tiniali area, Chandan Nagar road side, Kumarpatty road side, Old Amulapatty, Dhruba Nagar road side, Nagabungla Road side area etc.	Residential:	Rs.30,00,000/- to Rs.65,00,000/-	Rs.25,00,000 To Rs.30,00,000
5	Golaghat	Moukhowa	Far from Main Road of Tenpur, Topan Nagar, College Tiniali, Kumarpatty, bengenakhowa Chariali, Panch Ali, Arrengapara Chariali, New & Old Amulapatty, Jibon Tamuly Path Road side, Santipur, Bagicha ali, Jonaki Nagar Tiniali, Subhash Clony, Phonidhar Bordoloi School road side area etc.	Residential: 2	Rs.25,00,000/- To Rs.50,00,000/-	Rs.10,00,00 To Rs.15,00,00
6	Golaghat	Mouldrawa	Krishna Nagar, Srimanta Nagar, Hamdoi pul area, Nora gaori, Jonaki Nagar, Jyoti Nagar, Salmora Tiniali area etc.	Residential: 3	Rs.20,00,000/- To Rs.30,00,000/-	Rs.12,00,00 To Rs.20,00,0
7	Golaghat	Moukhowa	Within Residential areas and far from 2 Kms. Of Main Bazar etc.	Agric (A)Tea-Class (B)Fong Bam-aloties Da-Alotia Jolatok	Rs. 8,00,000/- To Rs. 12,00,000/	Rs.3,00,00



1			Trade	side (I)	Trade sid	de (II)	Trade sid	e (III)	R. side	e (I)	R. sid	e (II)	R. side	(111)	Agricu	lture	
10.	Name of Village	Mouza 3	Proposed value	Earlier value	Proposed value	Earlier value 2015-16	Proposed value	Earlier value 2015-16	Proposed value	Earlier value 20/5-18	Proposed value	Earlier value	Proposed value	Earlier value 20/3-16	Proposed value	Earlier value	Re
1	BOSA GAON	KOCHARIHAT	Nil	Nil	NII	Nii	Nil	Nil	Nil	11 Nil	12 Nil	13 Nit	2.50 to	2 to 5 Lakh	2. to 4 lakh	1.5 to 3	
2	BOKOTIAL	KOCHARIHAT	Nil	Nil	Nil	Nil	Nil	Nit	Nil	Nil	Nil	Nil	6 Lakh 2,50 to 6 Lakh	2 to 5 Yakh	2. to 4 lakh	1.5 to 3	
3	KHARJAN	KOCHARIHAT	Nil	Nil	Nil	Nil	Mil	Nil	Nil	Nil	Nil	Nil	2.20 to 5.50 takh	2 to 5 lakh	2. to 3.50	1.5 to 3	
1	MAOUT GAON	KOCHARIHAT	Nil	Nil	Nil	NII	Nil	Nil	Nil	Nil	Nil	NII	2,50 to 6 Lakh	2 to 5 lakh	2. to 4 lakh	1.5 to 3 lakh	
5	BOKOLAI	KOCHARIHAT	Nil	Nil	Nil	Nil	Nil	(Nil)	Nil	NII	Nii	Nil	2.50 to 6 Lakh	2 to 5 lakh	2. to 4 lakh	1.5 to 3	
6	KOPOHOWATING	KOCHARIHAT	Nil	Nil	Nil	Nil	Nil	Nil	Nil	Nil	Nil	Nil	2.20 to 5.50 Lakh	2 to 5 lakh	2. to 3.50 lakh	1.5 to 3 lakh	200
7	DA-BOAHI	KOCHARIHAT	Nil	Nil	Nil	Nit	Nil	Nil	Nil	Nil	Nil	Nil	2.50 to 6 Lakh	2 to 5 lakh	2. to 4 lakh	1.5 to 3 takh	Appendix
8	NA-PAMUWA	KOCHARIHAT	Nil	Nil	Nil	Nil	Nil	Nil	Nil	Nil	NB .	Nil	2.50 to 6 Lakh	2 to 5 lakh	2. to 4 lakh	1.5 to 3 lakh	
9	KUMARGAON	KOCHARIHAT	Nil -	Nil	NII	NH	Nd	Nil	Nit	Nil	Nii	Nil	2.50 to 6 Lakh	2 to 5 lakh	2. to 4 lakh	1.5 to 3	
10	KOCHARIHAT	KOCHARIHAT	Nil	Nil	17 to 22 lakh	15 to 20 lakh	7.5 to 11 lakh	7.5 to 11 lakh	Nil	Nil	7 to 10 lakh	5 to 7lakh	5.5 to 8 Lakh	5 to 7lakh	3.5 to 6 lakh	1.5 to 3 lakh	が出る
11	RAIDONGIA	KOCHARIHAT	Nil	Nil	17 to 22 lakh	15 to 20 lakh	7.5 to 11 lakh	7.5 to 11 lakh	Nil	Nil	7 to 10 lakh	S to 7lakh	S.S to 8 Lakh	S to 7lakh	3.5 to 6 lakh	1.5 to 3	光 恒
12	Gonain Gaon	KOCHARIHAT	Nil	Nii	17 to 22 lakh	15 to 20 lakh	8 to 12 lakh	7.5 to 11 lakh	Mil	Nil	7 to 10 lakh	S to 7lakh	5.5 to 8 Lakh	S to 7lakh	3.5 to 6 lakh	1.5 to 3 lakh	
1 3	GOLAMPATTY	MOUKHOWA	RIL	NIL	NIL	NIL	13 to 16 LAKH	7 to 1.10 LAKH	10 to 23 Lakh	NIL	7 TO 10 LAKH	5 TO 10 LAKH	7 TO 9 LAKH	5 TO 7 LAXH	3 TO 5 LAKH	1.5 TO 3 LAKH	
14	CHELENGI	MOUKHOWA	NIL	NIL	NIL	NIL	NIL	NIL	10 to 12 Lakh	NIL	9 TO 10 LAKH	NIL	7 TO 9 LAKE	5 TO 7 LAKH	3 TO 5 LAKH	1.5 TO 3 LAKH	
15	GOLAGHAT GRANT	MOUKHOWA	NE	NIL	NIL	NIL	NIL	NIL	10 to 12 lakh	NIL	9 TO 10 LAKH	NIL	7 TO 9 LAKE	5 TO 7	2 TO 4 LAKH	1.5 TO 3 LAKH	
16	EOGARIJENG	MOUKHOWA	NIL	NIL	NIL	NIL	13 to 16 LAKH	Z TO 10 LAKH	10 to 13 Lakh	NIL	7 TO 10 LAKH	5 TO 7 LAKH	7 TO 9 LAKE	S TO 2	3 TO 5 LAKH	1.5 TO 3 LAKH	100
17	PADUMANI	MOUKHOWA	NIL	NIL	NIF	NII.	13 to 16 LAKH	7 TO 10 LAKH	10 to 13 takh	NIL	7 TO 10 LAKH	5 TO 7 LAKH	7 TO 9 LAK	S TO 7 LAKH	2 TO 4 LAKE	LAKH	1000
18	BHOGA GAON	MOUKHOWA	NIL	NIL	NIE	NII.	13 to 16	7 TO 10 LAKH	10 to 13 tash	NIL	10 TO 15	S TO 7 LAKE	7 TO 10	5 TO 7	3 TO S LAKE	1.5 TO 3	





	A Secretary		Trade	side (I)	Trade si	de (II)	Trade sid	e (m) T	R. side	111	R. sid	e (II)	R. side	(111)	Agricu		77
	Name of Village	Mouza	Proposed value	Earlier value	Proposed value	Earlier value	Proposed value	Earlier value	Proposed value	Earlier value	Proposed value	Earlier	Proposed value	Earlier value	Proposed value	Earlier value	Remark
- 2	2	3	4	5	6	7	8	9	10	11	12	13	14	15	7013.70	2015-16	18
.9	KACHU GAON	MOUKHOWA	NIL	NIL	NIL	NIL	12 TO 16 LAKH	5 TO 7	10 to 12 Lakh	NIL	770.0	127	5 TO 7 LAKH	3 TO 5	3 TO 5 LAKH	2 TO 3 LAKH	topic it
6	KABARU GAON	MOUKHOWA	NIL	NIL	NIL	NIL	12 TO 16 LAKH	5 TO 7 LAKH	10 to 12 Lakh	NIL	77010	5 TO 7 LAKH	5 TO 7 LAKH	3 TO 5 LAKH	3 TQ 5 LAKH	2 TO 3 LAKH	
21	TARFAT GAON	MOUKHOWA	NIL	NIL	NIL	NIL	16 TO 17 LAKH	5 TO 7 LAKH	15 to 16 Lakh	NIL	10 TO 15 LAKH	7 TO 10 LAKH	7 TO 9 LAKH	5 TO 7 LAKH	1.5 TO 3	1.5 TO 3 LAKH	4
22	CHINATOLI	MOUKHOWA	NIL	NIL	17 TO 22 LAKH	10 TO 15 LAKH	15 TO 20 LAKH	7 TO 10 lakh	11 TO 16 LAKH	8 TO 12 LAKH	10 TO 15 LAKH	7 TO 10 LAKH	7 TO 11 LAKH	5 TO 7 LAKH	5 TO 10 LAKH	1.5 TO 3 LAKH	9.
23	BONGAON	MOUKHOWA	NIL	NIL	NIL	NIL	10 TO 15 LAKH	7 TO 10 lakh	10 TO 15 LAKH	8 TO 12 LAKH	10 TO 15 LAKH	7 TO 10 LAKH	7 TO 9 LAKH	S TO 7 LAKH	3 TO 5 LAKH	1.5 TO 3 LAKH	
24	AMULAPATTY	MOUKHOWA	20 O 25 LAKH	10 TO 15 LAKH	16 TO 20 LAKH	10 TO 15 LAKH	15 TO 16 LAKH	7 TO 10 lakh	12 TO 15 LAKH	8 TO 12 LAKH	10 TO 12 LAKH	7 TO 10 LAKH	7 TO 9 LAKH	5 TO 7	3 TO 5 LAKH	1.5 TO 3 LAKH	1
25	BENGENAKHOWA	MOUKHOWA	15 TO 20 LAKH	10 TO 15 LAKH	16 TO 20 LAKH	10 TO 15 LAKH	15 TO 16 LAKH	7 TO 10 lakh	12 TO 15 LAKH	8 TO 12 LAKH	10 TO 12 LAKH	7 TO 10 LAKH	7 TO 9 LAKH	5 TO 7 LAKH	3 TO 5 LAKH	1.5 TO 3 LAKH	
26	BENGENAKHOWA GRANT	MOUKHOWA	20 TO 25 LAKH	10 TO 15 LAKH	16 TO 20 LAKH	10 TO 15 LAKH	15 TO 16 LAKH	7 TO 10 lakh	12 TO 15 LAKH	8 TO 12 LAKH	10 TO 12 LAKH	7 TO 10 LAKH	7 TO 9 LAKH	5 TO 7 LAKH	3 TO 5 LAKH	1.5 TO 3	0.00
27	BÖRPHUKAKHAT	MOUKHOWA	10 TO 15 LAKH	NIL	15 TO 20 LAKH	10 TO 15 LAKH	8 to 10 Lakh	NIL.	5 to 8 Lakh	NIL	3 to 5 Lakh	NIL	1.5 TO 3	NIL	1.5 TO 3	NIL	
18	KATKOTIA	MOUKHOWA	NIL	NIL	NIL	NIL	NIL	NIL	5 to 7 Lakh	NIL	3 to . 5 Lakh	NIL	1.5 TO 3 LAKH	NILL	80 THOUSEND TO 1.5 LAKH	NIL -	
9	КАТНКОТІА	DHEKIAL	NIL	NIL	10 Lakh	Nil	5 LAKH	2.5 Lakh	4 Lakh	Nil	2.5 TO 3 LAKH	Nil	2 TO 2.5 LAKH	1.5 Lakh	1 TO 2 LALH	80 Thousand	kiyy
0	DHEKIAL	DHEKIAL	NIL	NIL	10 Lakh	Nil	5 Lakh	2.5 Lakh	4 takh	Nil	2.5 to 3 LAKH	Nil	Z TO 2.5 LAKH	1.75 Lakh	1 TO 2 LALH	1 Lakh	7
1	KAKOTI GAON	DHEKIAL	NIL	NIL	NiL	NIL	NIL	NIL	3.5 Lakh	Nil	2.5 to 3 Lak	h Nil	2 to 2.5 Lakh	80 Thousand	1 TO 2 LAUH	70 Thousand	
2	SARINGIA	DHEKIAL	NIL	NIL	NIL	NIL	NIL	NIL	3.5 LAKH	NK	2.5 TO 3 LAKH	Nil	2 TO 2.5 LAKH	80 Thousan	1 TO 2 LALF	70 Thousand	
3	HANDIQUE GAON	DHEKIAL	NIL	NIL	NIL	NIL	NIL	NIL	3.5 LAKH	Nil	2.5 TO 3 LAKH	Nit	2 TO 2.5 LAKH	75 Thousan	1 TO 1.5	65 Thousand	
4	NARA KONWAR	-: DHEKIAL	MIL	NIL	NIL 1	NIL	NIL	NIL	3.5 LAKH	Nil.	3 Lakh	. Nit	2.5 Lakh	1.2 Lak	1 TO 1.5	The second State of	d

11/09/2020 Parking

Lorde Control Code





			Trade s	ide (I)	Trade si	de (II)	Trade sid	e (III)	R. side	(1)	R. side	(11)	R. side	(m)	Agricult	ture	
	Name of Village	Mouza	Proposed value	Earlier value	Proposed value	Earlier value	Proposed value	Earlier value	Proposed value	Earlier value	Proposed value	Earlier value	Proposed value	Earlier value	Proposed .	Earlier value	Rema
4	2	3	Δ	5	6	7	8	9	10	11	12	13	14	15	10KJ16-	2017/16	12.00
35	NARA GAON	DHEKIAL	NIL	NIL	NIL	NIL	NIL	NIL	3.5 LAKH	NIL	2.5 TO 3 LAKH	Nil	2 TO 2.5 LAKH	810 Thousand	1 TO 1.5 LAKH	70 Thousand	A CONTRACTOR
36	JUGIBARI	DHEKIAL	NIL	NIL	NIL	NIL	NIL	NIL	3.5 LAKH	NIL	2.5 TO 3 LAKH	Nil	2 TO 2.5 LAKH	810 Thousand	1 TO 1.5 LAKH	70 Thousand	
37	HABIAL GAON	DHEKIAL	NIL	NIL	NIL	NIL	NIL	NIL	4 Lakh	Nil	3 TO 3.5 LAKH	Nil	2 TO 3 LAKH	80 Thousand	1 TO 1.5 LAKH	70 Thousand	
38	HALUA GAON	DHEKIAL	NIL	NIL	NIL	NIL	NIL	NIL	3.5 Lakh	Nil	2.5 TO 3 LAKH	Nit	2 TO 2.5 LAKH	80 Thousand	1 TO 1.5 LAKH	70 Thousand	
39	AKA GAON	DHEKIAL	NIL	NIL	NIL	NIL	NIL	NIL	3.5 Lakh	Nil	2.5 TO 3 LAKH	Mil	1.5 TO 2 LAKH	90 THOUSAN	1 TO 1.5 LAKH	70 Thousand	
40	DOLAKHORIA	DHEKIAL	NIL	NIL	NIL	NIL	NIL	NIL	3.5 Lakh	Nil	2.5 TO 3 LAKH	Nil	1.5 TO 2 LAKH	90 THOUSAN D TO 1.5	1 TO 1.5 LAKH	70 Thousand	
41	NO-1 SENCHOWA	DHEKIAL	NIL	NIL	NIL	NIL	NIL	NIL	3.5 Lakh	Nil	2.5 TO 3 LAKH	reit	1.5 TO 2 LAKH	50 THOUSAN D TO 1.5	1 TO 1.5 LAXH	70 Thousand	+ 1
42	MOLUAHABI	DHEKIAL	NIL	NIL	NIL	NIL	NIL	NIL	3.5 Lakh	Nil	2.5 TO 3 LAKH	Nil	1.5 TO 2 LAKH	80 Thousand	1 TO 1.5 LAKH	60 Thousand	
43	DHANSRIPAR	DHEKIAL	NIL	NIL	NIL	NIL	NIL	NIL	4 LAKH	Nil	3 TO 3.5 LAKH	Ni	2.5 TO 3 LAKH	1.5 takh	1 TO 2 LAKH	1 Lakh	13
44	GOHAIN SATRA	DHEKIAL	10 TO 15 LAKH	Nil	NIL	NIL	5 Lakh	2.5 Lakh	4 Lakh	Nil	3 TO 3.5 LAKH	Nil	2.5 TO 3 LAKH	1.5 takh	1 TO 2 LAKH	1 Lakh	7
45	SALMARA MAHKHOTI	DHEKIAL	NIL	NIL	NIL	NIL	5 Lakh	2.5 Lakh	4 Lakh	Nil	3 TO 3.5 LAKH	Nil	2.5 TO 3	1.5 Lakh	1 TO 2 LAKH	1 Lakh	
46	NA-PAMUA	DHEKIAL	NIL	NIL	NIL	NIL	NIL	NIL	3.5 LAKH	Nil	2.5 TO 3 LAKH	Nil	2 TO 2.5 LAXH	1.25 Lakh	1 TO 2 LAKH	1 Lakh	1
47	NO-2 SENCHOWA	DHEKIAL	FAIL	MIL	NIL	NIL	MIL	NIIL	3.5 LAKH	Nil	2.5 TO 3 LAKH	Nil	2 TO 2.5 LAKH	1 Lakh	1 TO 2 LAKE	1 Lash	
48	- BHULAGURI	DHEKIAL	NIL	NIL	NIL	NIL	· NIL	NIL	3.5 LAKH	Nid	2.5 TO 3 LAKH	N.I	2 TO 2.5 LAK	n 1 takh	2 TO 2 LAKE	SO Thousand	
19	MOLIKHOWA GRANT	DHEKIAL	NIL	NIL.	. NIL	NIL	NIL -	NIL	4 Lakh	Nil	3 TO 3.5	Nil	2.5 TO 3 LAN	1.5 Lkh	1702 LAKE	Tlash	1









	4 0		Trade s	ide (I)	Trade si	de (II)	Trade sic	ie (III)	R. side	(1)	R. sid	e (II)	R. side	(m)	Agricu	ture	护工 电路
	me of Village	Moeza	Proposed	Earlier	Proposed	Earlier	Proposed value	Earlier value	Proposed value	Earlier value	Proposed value	Earlier value	Proposed value	Earlier value	Proposed value	Earlier value	Remar
	2	3	value 4	value 5	value 6	value 7	8	9	10	11	12	13	14	15	16,0	2015-16	18
10	GARANGA GRANT	DHEKIAL	NIL	. NIL	NIL	NIL	ML	NIL	3.5 LAKH	Nil	2.5 TO 3 LAKH	Nil	2 TO 2.5 LAKH	1.5	1 TO 2 LAKH	80 Thousand	
	SALMARA GRANT	DHEKIAL	NIL	NXL	NIL	NIL	NK	NIL	4 Lakh	Nil	3 TO 3.5 LAKH	Nil	2.5 TO 3 LAKH	1.5 Lakh	1 TO 2 LAKH	1 Lakh	TANK!
2	DALAKHORIA	DAKHINHENGRA	NiL	NIL	NX	NIL	NIL	NIL	4 Lakh	Nif	3 TO 3.5 LAKH	Nil	2.5 TO 3 LAKH	1.5 Lakh	1 TO 2.5 LAKH	1 Lakh	
3	BAMUN GAON	DAKHINHENGRA	NV	NIL	NIL	NIL	4,5 LAKH	Nil	3.5 Lakh	Nit	2.5 TO 3 LAKH	Nil	2 TO 2.5 LAKH	1.2 Laklı	1 TO 2 LAKH	80 Thousand	
4	NAMCHONIA	DAKHINHENGRA	NIL	NIL	NIL	NIL	4.5 LAKH	2.5 Lakh	4 Lakh	Nil	3 TO 3.5 LAKH	Nil	2 TO 3 LAKH	1.6 Lakh	1 TO 2 LAKH	1 Lakh	
5	GOHAIN GAON	DAKHINHENGRA	NIL	NIL	NIL	NIL	4.5 LAKH	2.5 Lakh	4 LAKH	Nil	3 TO 3.5 LAKH	Nil	2 TO 3 LAKH	1.5 Lakh	1 TO 2 LAKH	1 Lakh	- 4
6	CHETIA GAON	DAKHINHENGRA	NIL	NIL	NIL	NIL	NIL	NIL	4 LAKH	Nil	3 TO 3.5 LAKH	Nil	2 TO 3 LAKH	1.2 Lakh	1 TO 2 LAKH	1 Lakh	
7	SENCHOWA	DAKHINHENGRA	NIL	NIL	NIL	NIL	NIL	NIL	4 LAKH	Nil	3 TO 3.5 LAKH	Nil	2 TO 3 LAKH	1.2 Lakh	1 TO 2 LAKH	1 Lakh	+10
8	BORTING NOWSAUA	DAKHINHENGRA	NIL	NIL	NIL	NIL	NIL	NIL	3.5 LAKH	Nil	2.5 TO 3 LAKH	Nd	1.5 TO 2.5 LAKH	1 Lakh	1 TO 1.5 LAKH	80 Thousand	
9	BON GAON	DAKHINHENGRA	ML	NIL	NIL	NIL	NIL	NIL	4 LAKH	Nil	3 TO 3.5 LAKH	Nil	1.5 TO 3 LAKH	1.2 Lakh	1 TO 1.5 LAKH	80 Thousand	-55
50	книмтаг	DAKHINHENGRA	NIL	NIL	NIL	WK	NIL	NIL	4 LAKH	Nil	3 TO 3.5 LAKH	Nil	1.5 TO 3 LAKH	1.2 Lakh	1 TO 1.5 LAKH	80 Thousand	
51	SIALEKHATI	DAKHINHENGRA	NIL	NIL	NIL	NIL	NIL	NIL	4 LAKH	Nil	3 TO 3.5	Nil	1.5 TO 3 LAKH	1.2 Lakh	1 TO 1.5 LAKH	80 Thousand	10
52	ATHABARI	DAKHINHENGRA	NIL	NIL	NIL	NIL	4 Lakh	2.5 Lakh	3.5 LAKH	Nil	2.5 TO 3 LAKH	Nil	1.5 TO 2.5 LAKH	1 Lakh	1 TO 1.5 LAKH	90 THOUSAN D	
53	MAIDAMONI	DAKHINHENGRA	NIL	NIL	NIL	NIL	NIL	MIL	3.5 LAKH	Nil	2.5 TO 3 LAKH	Nit	1.5 TO 2.5 LAKH	1 Lakh	1 TO 1.5 LAKH	90 Thousand	
+		DAKHINHENGRA	NKL	NIL	NIL	NIL	NIL	NIL	3.5 LAKH	Nil	2.5 TO 3	Nil	1.5 TO 2.5	1 Lakh	1 TO 1.5	90 Thousand	

Q 5, 2020





3	451	C4 TEST 15 TEST	Trade s	side (II)	Trade si	de (III)	Trade si	de (III)	R. sid	e (I)	R. sid	e (II)	R. side	2 (111)	Agricu		- 10
	ame of Village	Mouza	Proposed value	Earlier value	Proposed value	Earlier value	Proposed value	Earlier value	Proposed value	Earlier value -	Rem						
	2	3	4	5	6	7	8	9	10	11	12	13	14	15	200 420	41.5100	1
1	BHULUKITING	DAKHINHENGRA	NIL	NIL	NIL	NIL	MIL	NIL	3.5 LAKH	NIL	2.5 TO 3 LAKH	NIL	1,5 TO 2.5 LAKH	1 Lakh	1 TO 1.5 LAKH	810 Thousand	
5	NO 1 SAKITING	DAKHINHENGRA	NIL	NIL	NIL	NIL	NIL	NIL	3.5 LAKH	NIL	2,5 TO 3 LAKH	NIL	1,5 TO 2.5 LAKH	90 Thousand	1 TO 1.5 LAKH	85 Thousand	
7	NO 2 SAKITING	DAKHINHENGRA	NIL	NIL	NIL	NIL	NIL	NIL	3.5 LAKH	NIL	2.5 TO 3 LAKH	NIL	1.5 TO 2.5 LAKH	90 Thousand	1 TO 1.5 LAKH	85 Thousand	
8	CHUTIA GAON	DAKHINHENGRA	NIL	NIL	NIL	NIL	NIL	NIL	3.5 LAKH	NIL	2.5 TO 3 LAKH	ML	1.5 TO 2.5 LAKH	1 Lakh	1 TO 1.5 LAKH	95 Thousand	- 1
9	KANU GAON	DAKHINHENGRA	NIL	NIL	NIL	NIL	NIL	NIL	3.5 LAKH	NIL	2.5 TO 3 LAKH	NIL	1.5 TO 2.5 LAKH	90 Thousand	1 TO 1.5 LAKH	85 Thousand	
0	CHUTAJAN KATHONI PATHAR	DAKHINHENGRA	NK	NiL	NIL	NIL	4,5 LAKH	2.5 LAKH	4 LAKH	NIL	3 TO 3.5 LAKH	NIL	2 TO 3 LAKH	1 Lakh	1 TO 2 LAKH	90 Thousand	
1	NAOWHOUA PATHAR	DAKHINHENGRA	N/L	NIL	NIL	NIL	4 LAKH	2.5 LAKH	3.5 LAKH	NIL	2.5 TO 3 LAKH	NIL	2 TO 2.5 LAKH	95 Thousand	1 TO 2 LAKH	70 Thousand	
2	NO 2 BORJAN	DAKHINHENGRA	NIL	NIL	NIL	NIL	4 LAKH	2.5 LAKH	3.5 LAKH	NIL	2.5 TO 3 LAKH	NIL	2 TO 2.5 LAKH	95 Thousand	1 TO 2 LAKH	85 Thousand	170
3	NO 82 GRANT	DAKHINHENGRA	NIL	NIL	NIL	NIL	4 LAKH	2.5 LAKH	3.5 LAKH	NIL	2.5 TO 3 LAKH	NIL	2 TO 2.5 LAKH	1.2 Lakh	1 TO 2 LAKE	95 Thousand	
	NO S7 GRANT	DAKHINHENGRA	NIL	NIL	NIL	NIL	NILL	NILL	4 LAKH	Nil	3 TO 3.5 LAKH	NIL	2 TO 3 LAKH	1.2 Lakh	1 TO 2 LAKE	95 Thousand	5
1	NO 1 BORJAN	DAKHINHENGRA	NIL	NIL	NIL	NIL	4 LAKH	2.5 Lakhi	3.5 LAKH	Peil	2.5 TO 3 LAKH	NIL	2 TO 2.5 LAKH	90 Thousand	1 TO 2 LAK	70 Thousand	d
	BHATOWBARI	DAKHINHENGRA	NIL	NIL	NIÉ	NIL	NIL	NIL	3.5 LAKH	Nd	2.5 TO 3	NIL	2 TO 2.5 LAKH	90 Thousan	1 TO 2 LAK	H Thousan	d

CO 12020





Annexure 16

List of Titleholders





Sl. No.	Side	Name of village	Daag No.	Land use type	Affected Area (Sqm)	Name of Owner	Subordinate TH	Use	Social Category
1	Right	Karani Hula	111	D - I -	1212 57	Hemanta Hazarika	0	Comm	ST
2	Left	Karani Hula	111	Ba-Ja	1312.56	Tonuj Saikia	0	Comm	ST
3	Left	Karani Hula	28	Ba-Ja	1687.37	Bijoy Kr Saikia	0	Comm	ST
4	Both	Karani Hula	No dag no.	-	128.18	-	-	Open Land	-
5	Both	Karani Hula	179	-	618.44	-	-	Open Land	-
6	Both	Karani Hula	No dag no.	-	297.78	-	-	Open Land	-
7	Both	Karani Hula	29	Ba-Ja	1047.89	Pabitra Bora	3	Open Land	ST
8	Both	Karani Hula	30	Ba-Ja	923.42	Vodreshwar Sonowal	10	Open Land	ST
9	Both	Karani Hula	31	Fong	1168.19	Khirud Saikia	6	Open Land	ST
10	Both	Karani Hula	32	Ba-Ja	751.06	Kukeshwar Saikia	0	Open Land	ST
11	Both	Karani Hula	33	Ba-Ja	1290.97	Bapukon Sonowal	2	Open Land	ST
12	Both	Karani Hula	No dag no.	-	1591.91	-	-	Open Land	-
13	Both	Karani Hula	51	Fong	986.48	Dangorma Sonowal	0	Open Land	ST
14	Both	Karani Hula	No dag no.	-	163.81	-	-	Open Land	-
15	Both	Karani Hula	No dag no.	-	25.27	-	-	Open Land	-
16	Both	Karani Hula	63	Fong	2073.64	Tileshwar Saikia	4	Agriculture Land	GEN
17	Both	Karani Hula	66	Fong	282.32	Indreswar Goswami	4	Agriculture Land	ST
18	Both	Karani Hula	65	Fong	563.45	Maloti Sonowal	0	Open Land	ST
19	Both	Karani Hula	67	Fong	1329.58	Santanu Goswami	4	Agriculture Land	OBC
20	Both	Karani Hula	68	Fong	26.28	Naren Saikia	4	Open Land	OBC
21	Both	Karani Hula	61	Fong	1005.26	Indreswar Goswami	4	Agriculture Land	OBC
22	Both	Karani Hula	70	Ba-Ja	401.19	Bhoben Sonowal	9	Open Land	ST
23	Both	Karani Hula	85	Ta-Ba	1125.02	Pramud Saikia	0	Agriculture Land	OBC
24	Both	Karani Hula	86	BARI	191.87	Bubul Saikia	0	Agriculture Land	OBC
25	Both	Karani Hula	89	-	13.53	-	-	Agriculture Land	-
26	Both	Karani Hula	90	Та-Ва	1544.49	Jayanta Phukon	1	Agriculture Land	OBC
27	Both	Karani Hula	92	-	825.71	-	-	Open Land	-
28	Both	Parghat gaon	163	Ba-Ja	10.85	Boluram Saikia	0	Open Land	OBC
29	Both	Parghat gaon	164	Ba-Ja	180.99	Boluram Saikia	0	Open Land	OBC
30	Right	Sonari gaon				Ramesh Borthakur		Open Land + Bw	GENERAL
31	Right	Sonari gaon	7	Ta-Ba	205.79	Anuj Borua	3	Open Land + Bw	OBC
32	Right	Sonari gaon				Jiten Hazarika		Open Land + Bw	SC





Sl. No.	Side	Name of village	Daag No.	Land use type	Affected Area (Sqm)	Name of Owner	Subordinate TH	Use	Social Category
33	Right	Sonari gaon	5	Ta-Ba	867.57	Anteshwar Saikia	2	Open Land + Bw	ST
34	Right	Sonari gaon	8	Та-Ва	74.73	Suni Das	0	Open Land + BW	SC
35	Right	Sonari gaon	14	Ba-Ja	42.0273	Arun Kumar Baruah	4	Pond + BW	OBC
36	Right	Sonari gaon	14	Da-Ja		Bipul Ahom	4	Open Land + BW	OBC
37	Right	Sonari gaon	15	Та-Ва	8.54	Pramod Barua	8	Open Land + BW	OBC
38	Right	Sonari gaon				Purnanda Phukan		Open Land +BW	OBC
39	Right	Sonari gaon	19	Do Io	1.51	Biraj Phukan	2	Open Land +BW	OBC
40	Right	Sonari gaon	19	Ba-Ja	1.51	Sunil Phukan		Open Land + BW	OBC
41	Right	Sonari gaon				Subhash Phukan		Comm + BW	OBC
42	Right	Sonari gaon	20	Dowi	11.46	Miridapaban Phukan	2	Open Land + BW	OBC
43	Right	Sonari gaon	20	Bari	11.46	Biren Phukan	2	Comm + BW	OBC
44	Right	Sonari gaon	28	Та-Ва	11.45	Lalit Goswami	2	Open Land + BW	GENERAL
45	Right	Sonari gaon	78	Bari	74.96	Lt.Bipin Saikia	2	Open Land	GENERAL
46	Right	Sonari gaon	38	Bari	282.27	Achyot Gooswami	0	BW	GENERAL
47	Right	Sonari gaon				Dilip Gayari		Open Land + BW	ST
48	Right	Sonari gaon	420	Fong	47.81	Dilip Pamika	0	Open Land + BW	OBC
49	Right	Sonari gaon				Debobrata Phukan		Open Land + BW	OBC
50	Right	Sonari gaon	50	Da-Al	1134.78	Manoj Datta	5	Comm + BW	GENERAL
51	Right	Sonari gaon				Bhabesh Dutta		Open Land + BW	GENERAL
52	Right	Sonari gaon	68	Da-Al	531.65	Lt.Bipin Saikia] 1	Comm	GENERAL
53	Right	Sonari gaon	00	Da-Al	551.05	Atul Saikia	1	Open Land + BW	GENERAL
54	Right	Sonari gaon				Bitopan Dutta		Comm	GENERAL
55	Right	Sonari gaon	74	Eona	105.38	Jaduram Dutta	5	Open Land + BW	GENERAL
56	Right	Sonari gaon	/4	Fong	105.38	Prabin Dutta	5	Open Land + BW	OBC
57	Right	Sonari gaon	77	Bari	39.11	Tileshwar Saikia	3	Open Land + BW	GENERAL
58	Right	Sonari gaon	87	Та-Ва	17.10	Ajit Saikia	2	Open Land + BW	GENERAL
59	Right	Sonari gaon	2	Ta-Ba	498.67	Sri Jogeshwar Goswami	2	Open Land	OBC
60	Right	Sonari gaon	9	Bari	12.96	Kuladhan Phukan	0	Open Land	OBC
61	Right	Sonari gaon	419	Bari	236.03	Harichandra Goswami	2	Open Land	OBC
62	Right	Sonari gaon	46	Fong	69.38	Dimbeshwar Dutta	0	Open Land	GENERAL
63	Right	Sonari gaon	49	Ba-Ja	190.33	Dimbeshwar Dutta	0	Open Land	GENERAL
64	Right	Sonari gaon	62	Da-Al	1133.40	Trailukya Dutta	3	Open Land	GENERAL
65	Right	Sonari gaon	67	Ba-Al	182.77	Sontok Das Panika	0	Open Land	OBC



Sl. No.	Side	Name of village	Daag No.	Land use type	Affected Area (Sqm)	Name of Owner	Subordinate TH	Use	Social Category
66	Right	Sonari gaon	71	Fong	365.13	Majani Kalita	5	Open Land	ST
67	Right	Sonari gaon	76	Da-Al	96.77	Dondiram Kalita	6	Open Land	ST
68	Right	Sonari gaon	88	Bari	3.47	Dhiren Saikia	3	Open Land	GENERAL
69	Both	Kamargaon	2	NA	3140.40	Durgeshwar Sonowal	NA	Resi Cum Comm	ST
70	Left	Kamargaon	2	NA	3140.40	Bulbali Panika	INA	Resi	OBC
71	Left	Kamargaon	284	Ba-Al	345.26	Ajoy Phukan	0	Open Land + BW	OBC
72	Left	Kamargaon	291	Ba-Sa	31.42	Manashjyoti Gogoi	1	Open Land + BW	OBC
73	Left	Kamargaon	290	Ba-Al	52.35	Sarusun Gogoi	1	Open Land + BW	OBC
74	Left	Kamargaon	296	Bari	248.03	Nareshwar Phukan	1	Open Land + BW	OBC
75	Left	Kamargaon	299	Dowi	T 4 4 C	Rupeshwar Gogoi	1	Open Land + BW	OBC
76	Left	Kamargaon	299	Bari	54.46	Ananta Gogoi	1	Open Land + BW	OBC
77	Left	Kamargaon	550	Tokola	428.21	Kachila Panika	0	Open Land + BW	OBC
78	Left	Kamargaon	385	Bari	349.45	Shyam Chandra Sahu	0	Resi + BW	OBC
79	Left	Kamargaon	534	-	193.88	Ananda Sharma	N	Parking Shed	GENERAL
80	Left	Kamargaon	386	Bam-sa	560.35	Lt. Suryaprasad Sahu	0	Resi + Temple + BW	OBC
81	Left	Kamargaon	389	Bam-sa	430.95	Manoranjan Phukan	0	Open Land + BW	OBC
82	Left	Kamargaon	No dag no.	-	124.34	Jagyeshwar Dutta	N	Open Land + BW	GENERAL
83	Left	Kamargaon	461	Ba-Al	448.87	Biman Dutta	1	Open Land + BW	GEN
84	Left	Kamargaon	467	Ba-Sa	347.3479	Prasanta Hazarika	0	Resi	GEN
85	Left	Kamargaon	467	Ba-Sa	347.3479	Bijit Saikia		Open Land + BW	GEN
86	Left	Kamargaon	518	Та-Ва	109.01	Bakul Dutta	0	Comm	GEN
87	Left	Kamargaon	519	Bari	97.11	Kushal Dutta	3	Open Land + BW	OBC
88	Left	Kamargaon	522	Bari	87.81	Jiten Saikia	2	Open Land + BW	GEN
89	Left	Kamargaon	523	Bari	221.70	Noren Saikia	1	Open Land + BW	GEN
90	Left	Kamargaon	524	Bari	263.47	Jugeshwan Saikia	0	Open Land + BW	GEN
91	Left	Kamargaon	527	Bari	67.27	Bhodreshwar Dutta	0	Open Land + BW	GEN
92	Left	Kamargaon	F21	Eana	04.4257	Sarumai Dutta	0	Open Land + BW	GEN
93	Left	Kamargaon	531	Fong	94.4357	Anupama Dutta	0	Open Land + BW	GEN
94	Left	Kamargaon	287	Ta-Ba	54.99	Probin Gogoi	0	Open Land	OBC
95	Left	Kamargaon	293	bari	124.07	Kul Phukan	1	Open Land	OBC
96	Left	Kamargaon	No Dag No.	-	30.97	-	-	Open Land	-
97	Left	Kamargaon	380	-	56.76	-	-	Open Land	-



Sl. No.	Side	Name of village	Daag No.	Land use type	Affected Area (Sqm)	Name of Owner	Subordinate TH	Use	Social Category
98	Left	Kamargaon	458	Bari	1190.63	Ijoni Dutta	0	Open Land	GENERAL
99	Left	Kamargaon	459	Ba-Al	910.37	Mukunda Sharma	0	Open Land	OBC
100	Left	Kamargaon	460	Ba-Al	257.29	Biman Dutta	0	Open Land	GENERAL
101	Left	Kamargaon	463	Ba-Al	424.84	Tolokiya Dutta	0	Open Land	GENERAL
102	Left	Kamargaon	464	Ba-Al	503.62	Tolokiya Dutta	0	Open Land	GENERAL
103	Left	Kamargaon	466	Ba-Sa	227.26	Sunaswar Saikia	0	Open Land	ST
104	Left	Kamargaon	470	Bari	43.00	Numal Dutta	4	Open Land	GENERAL
105	Left	Kamargaon	469	Bari	95.99	Roman Dutta	1	Open Land	GENERAL
106	Left	Kamargaon	497	Tokola-Bari	145.26	Simanta Ranjan	0	Open Land	OBC
107	Left	Kamargaon	496	Bari	9.08	Simanta Ranjan	0	Open Land	OBC
108	Left	Kamargaon	498	Та-Ва	135.35	Rotanashwar Thangal	0	Open Land	OBC
109	Left	Kamargaon	499	Da-Sa	16.30	Manik Kokoti	9	Open Land	OBC
110	Left	Kamargaon	530	Da-Al	306.85	Dhoneram Kalita	0	Agriculture Land	OBC
111	Right	Choukona bill	5	Ba-Al	249.68	Sarupai Dutta	0	Comm	GENERAL
112	Right	Choukona bill	3	Da-Al	249.00	Bitu Chatnami	U	Open Land + BW	OBC
113	Right	Choukona bill	14	Ba-Al	203.94	Mridul Dutta	2	Open Land + BW	GENERAL
114	Right	Choukona bill	15	Da-sa	436.44	Nipen Hazarika	1	Open Land + BW	OBC
115	Right	Choukona bill				Phonidhar Hazarika		Open Land + BW	GENERAL
116	Right	Choukona bill	3	Da-Al	2155.98	Lt. Naladhar Sharma	7	Open Land + Temple	OBC
117	Right	Choukona bill	3	Da-Al	2133.96	Punyeshwari Raj Bonkhi(Kosari)	/	Open Land + BW	ST
118	Right	Choukona bill				Konwar Raj Bonshi		Open Land + BW	OBC
119	Right	Choukona bill	22	Foring	9.27	Jiuram Raj Bongshi	6	Open Land + BW	OBC
120	Right	Choukona bill	42	Ba-Al	2189.72	Jiten Bora	0	Open Land + BW	GENERAL
121	Right	Choukona bill	73	Та-Ва	279.95	Lt. Umakanta Thengal	1	Comm	ST
122	Right	Choukona bill	21	Bari	163.13	Dalimi Tamuli	0	Open Land	OBC
123	Right	Choukona bill	41	Ba-sa	19.59	Gauri Shankar Sahu	1	Open Land	OBC
124	Right	Choukona bill	50	Fong	1165.85	Girish Tamuli	1	Open Land	OBC
125	Right	Choukona bill	51	Fong	1190.40	Dalimi Tamuli	0	Open Land	OBC
126	Right	Choukona bill	303	Da-Al	317.01	Devkumar Lahon	5	Open Land	ST
127	Right	Choukona bill	64	Та-Ва	385.12	Keshab Konwar	7	Open Land	OBC
128	Right	Choukona bill	302	Fong	436.81	Kamala Sonowal	0	Open Land	ST





Sl. No.	Side	Name of village	Daag No.	Land use type	Affected Area (Sqm)	Name of Owner	Subordinate TH	Use	Social Category
129	Right	Choukona bill	65	Ba-Al	1338.45	Loha Kumar	2	Open Land	OBC
130	Right	Choukona bill	67	Da-Al	865.65	Rajib Gogoi	7	Open Land	ST
131	Right	Choukona bill	305	Ba-ja	60.69	Sikon Chandra Thengal	1	Open Land	ST
132	Left	Thengal gaon	1075	Da-Ja	162.39	Binanda Barua	0	Open Land + BW	OBC
133	Left	Thengal gaon	1000	Та Ра	736.13	Moheshwar Nath	0	Open Land + BW	OBC
134	Left	Thengal gaon	1080	Та-Ва	/30.13	Bipul Nath	0	Open Land + BW	OBC
135	Left	Thengal gaon				Kehu Nath		Open Land + BW	OBC
136	Right	Thengal gaon				Tularam Nath		Open Land + BW	OBC
137	Right	Thengal gaon	1086	Da-Al	1063.63	Jiban Nath	5	Comm + BW	OBC
138	Left	Thengal gaon	1000	Da-Al	1003.03	Gunram Nath	3	Open Land + BW	OBC
139	Left	Thengal gaon				Chandra Nath		Comm + BW	OBC
140	Left	Thengal gaon				Chandra Nath		Comm	OBC
141	Left	Thengal gaon	1090	Ba-Al	739.26	Maidhan Bora	0	Open Land + BW	GENERAL
142	Left	Thengal Gaon				Monuj Rajbhansi		Open Land + BW	ST
143	Left	Thengal Gaon	1271	Та-Ва	101.7041	Punindra Thegal Bora	0	Open Land	ST
144	Left	Thengal Gaon	12/1	I d-Dd	101.7041	Rajan Satnami	U	Open Land	OBC
145	Left	Thengal Gaon				Lilawati Saikia		Open Land + BW	ST
146	Left	Thengal Gaon				Phuleswar Bora		Open Land + BW	ST
147	Left	Thengal Gaon	1236	Ba-Al	210.16	Parkash Bora	4	Comm	ST
148	Left	Thengal gaon				Bhupen Bohra		Open Land	ST
149	Left	Thengal Gaon				Ubon Thengal		Open Land + BW	ST
150	Left	Thengal Gaon	1282	Ba-Al	22.5696	Padmeshwar Thengal	0	Open Land + BW	ST
151	Left	Thengal Gaon				Probin Bora		Open Land + BW	ST
152	Left	Thengal gaon	1061	Fong	541.4031	Prashanta Saikia	2	Open Land + BW	GENERAL
153	Left	Thengal gaon	1001	rong		Nabin Chandra Sarma	2	Open Land + BW	GENERAL
154	Left	Thengal Gaon	1054	BA-SA	93.31	Bichitra Dutta	4	Open Land	GENERAL
155	Left	Thengal Gaon	1068	Ta-Ba	144.06	Binondo Ch. Boruah	0	Open Land	OBC
156	Left	Thengal Gaon	1072	Ta-Ba	109.86	Binondo Ch. Boruah	0	Open Land	OBC
157	Left	Thengal Gaon	no.Daag.no	-	124.05	-	-	Open Land	-
158	Left	Thengal Gaon	1136	Ba-Al	250.93	Bipin Dutta	2	Open Land	GENERAL
159	Left	Thengal Gaon	1165	Ba-Al	392.57	Gobin Thengal	0	Open Land	ST
160	Left	Thengal Gaon	1237	Ba-Al	221.08	Gobin Thengal	5	Open Land	ST
161	Left	Thengal Gaon	1254	Ba-Al	24.14	Manikchandra Boruah	0	Open Land	OBC



Sl. No.	Side	Name of village	Daag No.	Land use type	Affected Area (Sqm)	Name of Owner	Subordinate TH	Use	Social Category
162	Left	Thengal Gaon	1255	Ba-Al	474.80	Manikchandra Boruah	0	Open Land	OBC
163	Left	Thengal Gaon	no.Daag.no	-	1450.68	-	-	Open Land	-
164	Left	Thengal Gaon	no.Daag.no	-	1463.82	-	-	Open Land	-
165	Left	ChowkanaBil Gaon 2nd part	150	Ba-ja	1194.86	Lt. Gangaram Kunwar	0	Open Land + BW	OBC
166	Left	ChowkanaBil Gaon 2nd part	150	Ба-ја	1194.00	Lt. Gangaram Kunwar		Open Land + BW	OBC
167	Right	ChowkanaBil Gaon 2nd part				Tepuram Gogal		Open Land	OBC
168	Right	ChowkanaBil Gaon 2nd part	144	Ва-Ја	918.88	Tepuran Gogoi	8	Open Land	OBC
169	Right	ChowkanaBil Gaon 2nd part				Lt. Bogai Phukan		Open Land + BW	OBC
170	Right	ChowkanaBil Gaon 2nd part	187	-	918.69	Jogeswar Bora	N	Open Land + BW	OBC
171	Left	ChowkanaBil Gaon 2nd part	186	D- 41	1700 47	Pranjunmp Baruali	4	Open Land + BW	OBC
172	Left	ChowkanaBil Gaon 2nd part	186	Ba-Al	1790.47	Danda Bora	4	Open Land	OBC
173	Right	ChowkanaBil Gaon 2nd part	237	Ba-Al	2930.11	Vodreshwar Neog	2	Resi + BW	OBC
174	Left	ChowkanaBil Gaon 2nd part	244	Ва-ја	1327.19	Gopal Sahu	2	Open Land	OBC
175	Left	ChowkanaBil Gaon 2nd part	286	Doni	692.44	Bhadreswar Bailung	0	Open Land	OBC
176	Left	ChowkanaBil Gaon 2nd part	286	Bari	692.44	Manoj Bailung	0	Open Land + BW	OBC
177	Right	ChowkanaBil Gaon 2nd part	287	T- D-	207.60	Jiten Bailung	1	Open Land	OBC
178	Left	ChowkanaBil Gaon 2nd part	287	Та-Ва	297.68	Tikeshwar Bailang /Dipak Baura	1	Comm + BW	SC
179	Right	ChowkanaBil Gaon 2nd part	288	Fong	307.5328	Late Ghanakanta Baiiung	1	Open Land + BW	OBC





Sl. No.	Side	Name of village	Daag No.	Land use type	Affected Area (Sqm)	Name of Owner	Subordinate TH	Use	Social Category
180	Right	ChowkanaBil Gaon 2nd part				Marry Gogai		Open Land	OBC
181	Both	ChowkanaBil Gaon 2nd part	105	Та-Ва	1109.07	Jibon Saikia	6	Open Land	ST
182	Both	ChowkanaBil Gaon 2nd part	106	Ba-Ja	745.85	Nabin Saikia	6	Open Land	ST
183	Both	ChowkanaBil Gaon 2nd part	149	Ba-Ja	339.97	Rumi Gogoi	0	Open Land	OBC
184	Both	ChowkanaBil Gaon 2nd part	189	Ba-Ja	1172.57	Gupal Sahu	0	Open Land	OBC
185	Both	ChowkanaBil Gaon 2nd part	191	Ba-Al	2232.27	Keshab ch. Boruah	2	Open Land	OBC
186	Both	ChowkanaBil Gaon 2nd part	229	Ba-Ja	786.49	Birahi Phukan	0	Open Land	OBC
187	Both	ChowkanaBil Gaon 2nd part	228	Fong	2014.07	Birahi Phukan	0	Open Land	OBC
188	Both	ChowkanaBil Gaon 2nd part	No Dag No.	-	302.15	-	-	Open Land	-
189	Both	ChowkanaBil Gaon 2nd part	243	Ba-Ja	1752.33	Sakhiram Mahatu	0	Open Land	SC
190	Right	Helosi jan	25	г	001.41	Chen Tamuli	0	Open Land	OBC
191	Right	Helosi jan	25	Fong	981.41	Chikan Tamuli	0	Open Land + BW	OBC
192	Right	Helosi jan				Monu Phukan		Open Land	OBC
193	Right	Helosi jan				Beauty Borgohain Gogoi		Open Land	OBC
194	Right	Helosi jan				Biswar Boruah		Resi Cum Comm + Bamboo House	OBC
195	Right	Helosi jan	12	Eang	334.04	Suren Borgohain	0	Open Land	OBC
196	Right	Helosi jan	12	Fong	334.04	Suren Borgohain	0	Open Land	OBC
197	Right	Helosi jan				Padmeshwar Borgohain		Open Land	OBC
198	Right	Helosi jan				Bhuben Chandra Borgohain		Comm	OBC
199	Right	Helosi jan				Bijobargohain		Comm	OBC
200	Right	Helosi jan				Lt.Larhidhar Gogoi		Comm	OBC
201	Right	Helosi jan	28	Ba-Al	18.44	Bipul Gogoi	0	Comm + BW	OBC





Sl. No.	Side	Name of village	Daag No.	Land use type	Affected Area (Sqm)	Name of Owner	Subordinate TH	Use	Social Category
202	Right	Helosi jan	1			Jitu Gogoi		Resi + BW	OBC
203	Right	Helosi Jan	13	Fong	610.94	Lakheshwar Tamuli	2	Open Land	OBC
204	Right	Helosi Jan	119	Fong	139.20	Rongai Tamuli	4	Open Land	OBC
205	Right	Helosi Jan	19	Ba-Al	300.88	Rongai Tamuli	6	Open Land	OBC
206	Left	Kosu Pathar				Dharmma Bhuyan		Open Land + BW	ST
207	Left	Songkola gaon	1			Jatin Borua		Comm	OBC
208	Left	Songkola gaon	651	Ba-Al	627.80	Bhadreshwar Neog	2	Resi Cum Comm + BW	OBC
209	Left	Songkola gaon	1			Bhadreshwar Neog		Comm	OBC
210	Left	Songkola gaon	674	Da-Al	8.94	Durgaprasad Mahatta	1	Open Land + BW	OBC
211	Left	Songkola gaon	1114	Da-Al	205 4670	Lt. Gandheshwar Konwar	4	Cattle Shed + BW	OBC
212	Left	Songkola gaon	1114	Da-Al	395.4679	Lt. Gandheshwar Konwar	4	Open Land + BW	OBC
213	Left	Songkola gaon	675	Fong	71.68	Lukeshwar Gohain	0	Open Land	OBC
214	Left	Songkola gaon	699	-	34.07	-	-	Open Land	-
215	Left	Songkola gaon	1265	-	945.26	-	-	Open Land	-
216	Left	Songkola gaon	No. Dag No.	-	52.74	-	-	Open Land	-
217	Left	Songkola gaon	1097	-	216.21	-	-	Open Land	-
218	Left	Songkola gaon	1109	Ta-Ba	663.25	Lashmania Bhuyan	1	Open Land	ST
219	Left	Songkola gaon	1111	Bha-Ba	578.95	Kamal Konwar	2	Open Land	OBC
220	Left	Songkola gaon	1112	BA-AL	241.21	Konia Mura	10	Open Land	ST
221	Right	Chungi Hula	17	Fong	70.30	Twinkal Konwar	0	Open Land + BW	OBC
222	Right	Chungi Hula	2	Fong	862.06	Kalia Mura	0	Open Land	ST
223	Right	Chungi Hula	3	Fong	61.72	Kalia Mura	0	Open Land	ST
224	Right	Chungi Hula	18	Fong	107.67	manikanta Konwar	0	Open Land	OBC
225	Right	Chungi Hula	19	Fong	43.56	Kamaleswar Gogoi	0	Open Land	OBC
226	Left	Nagaon				LT.Dembashor Gogoi		Open Land + BW	OBC
227	Left	Nagaon	559	Da-Al	1840.31	Dimbeswar Gogoi	0	Open Land + BW	OBC
228	Left	Nagaon]			Hemanta Gogoi		Resi	OBC
229	Right	Nagaon				Robin Gogoi		Comm	OBC
230	Right	Nagaon	461	Fong	190.32	Lt. Budhiram Gogoi	0	Resi Cum Comm	OBC
231	Right	Nagaon	1	S		Bipul Gogoi		Comm	OBC
232	Left	Nagaon	372	Ta-ba	581.49	Ranjit Gogoi	0	Open Land	OBC
233	Left	Nagaon	337	Da-al	2251.92	Mohinimala Gogoi	0	Open Land + BW	OBC



Sl. No.	Side	Name of village	Daag No.	Land use type	Affected Area (Sqm)	Name of Owner	Subordinate TH	Use	Social Category
234	Left	Nagaon				Sibeshwar Gogoi		Open Land + BW	OBC
235	Left	Nagaon				Renu Gogoi/Padmeshwar Gogoi		Open Land + BW	OBC
236	Left	Nagaon	340	Da-Al	119.62	Budeshwar Gogoi	2	Open Land + BW	OBC
237	Left	Nagaon	17	Fong	329.05	Moniram Gogoi	0	Open Land	OBC
238	Left	Nagaon	608	Ta-Ba	768.70	Joya Gogoi	5	Open Land	OBC
239	Left	Nagaon	338	Ba-Al	9.12	Debijini Gogoi	0	Open Land	OBC
240	Left	Nagaon	500	Fong	719.52	Kamleshwar Gogoi	0	Open Land	OBC
241	Left	Nagaon	362	Ta-Ba	32.80	Thogiram Gogoi	2	Open Land	OBC
242	Left	Nagaon	No dag no.	Та-Ва	32.80	Lakhi Gogoi	5	Open Land	OBC
243	Right	Nagaon	654	Fong	618.26	Kusum Gogoi	1	Open Land	OBC
244	Right	Nagaon	646	Da-Al	343.72	Dineshwar Gogoi	2	Open Land	OBC
245	Right	Nagaon	649	Foring	42.65	Sandharan Boruah	1	Open Land	OBC
246	Right	Nagaon	642	Bha-Ba	27.95	Babu Gogoi	1	Open Land	OBC
247	Right	Nagaon	629	Ba-Al	199.74	Boluram Gogoi	0	Open Land	OBC
248	Right	Nagaon	610	Da-Al	205.36	Dineswar Gogoi	0	Open Land	OBC
249	Right	Nagaon	589	DA-SA	535.57	Arun Gogoi	0	Open Land	OBC
250	Right	Nagaon	488	Fong	69.90	Rana Gogoi	0	Open Land	OBC
251	Right	Nagaon	487	Bha-Ba	111.44	Rana Gogoi	0	Open Land	OBC
252	Right	Nagaon	807	Ta-Ba	222.60	Khogendranath Bordoloi	5	Open Land	OBC
253	Right	Khumtai 1st part	374	Dowi	232.0945	Binod Rajkhowa	0	Open Land + BW	OBC
254	Right	Khumtai 1st part	3/4	Bari	232.0945	Chintu Gogoi		Open Land + BW	OBC
255	Right	Khumtai 1st part				LT. Hemakamta Gogoi		Open Land + BW	OBC
256	Right	Khumtai 1st part]			LT. Guluk Phukam		Open Land + BW	OBC
257	Right	Khumtai 1st part	382	Bari	358.4232	Sudarshan Gogoi	0	Open Land + BW	OBC
258	Right	Khumtai 1st part]			Balo Gogoi		Open Land + BW	OBC
259	Right	Khumtai 1st part				Balo Gogoi		Open Land + BW	OBC
260	Right	Khumtai 1st part	724	Da-Al	19.15	Upen Gogoi	7	Open Land + BW	OBC
261	Right	Khumtai 1st part	895	Ba-Al	261.42	Buddhajit Gogoi	0	Comm + BW	OBC
262	Right	Khumtai 1st part	898	Та-Ва	272.11	GHANASHYAM GOGOI	4	Comm + BW	OBC
263	Left	Khumtai 1st part	320	Fong	242.41	Bhodreshwar Rajkhowa	0	Open Land	OBC
264	Left	Khumtai 1st part	1552	Fong	50.79	Nityananda Gogoi	4	Open Land	OBC
265	Left	Khumtai 1st part	892	Ba-Al	557.23	Mukheshwar Gogoi	7	Open Land	OBC





Sl. No.	Side	Name of village	Daag No.	Land use type	Affected Area (Sqm)	Name of Owner	Subordinate TH	Use	Social Category
266	Left	Khumtai 1st part	886	Da-Al	27.58	Bapuram Ahom	2	Open Land	ST
267	Right	Khumtai 1st part	No dag no.	-	34.75	-	-	Open Land	_
268	Right	Khumtai 1st part	353	-	208.98	-	-	Open Land	-
269	Right	Khumtai 1st part	352	Da-Sa	554.23	Puwal Saikia	4	Open Land	ST
270	Right	Khumtai 1st part	355	-	313.32	-	-	Open Land	-
271	Right	Khumtai 1st part	356	-	232.07	-	-	Open Land	-
272	Right	Khumtai 1st part	377	Da-Sa	279.79	Indreswar Gogoi	3	Open Land	OBC
273	Right	Khumtai 1st part	378	Da-Al	186.31	Indreswar Gogoi	3	Open Land	OBC
274	Right	Khumtai 1st part	383	Fong	138.33	Nanuram Ahir	0	Open Land	SC
275	Right	Khumtai 1st part	717	Ta-Ba	391.73	Bikudar Gogoi	2	Open Land	OBC
276	Right	Khumtai 1st part	716	Ba-sa	971.69	Lalik Kurmi	4	Open Land	SC
277	Right	Khumtai 1st part	718	Da-Al	17.93	Khogendranath Bordoloi	5	Open Land	OBC
278	Right	Khumtai 1st part	719	Та-Ва	60.47	Bikudar Gogoi	3	Open Land	OBC
279	Right	Khumtai 1st part	726	Da-Al	87.14	Bhuriki Gogoi	8	Open Land	OBC
280	Right	Khumtai 1st part	731	Da-Al	546.67	Bhuriki Gogoi	0	Open Land	OBC
281	Right	Khumtai 1st part	729	Та-Ва	156.07	Muhiram Gogoi	5	Open Land	OBC
282	Right	Khumtai 1st part	730	Та-Ва	38.01	Siu Bhogoban Sharma	3	Open Land	GENERAL
283	Right	Khumtai 1st part	739	Da-Al	292.55	Bhuriki Gogoi	0	Open Land	OBC
284	Right	Khumtai 1st part	No dag no.	ı	38.05	-	-	Open Land	-
285	Right	Khumtai 1st part	899	Та-Ва	343.42	Bhuriki Gogoi	4	Open Land	OBC
286	Left	Khumtai gaon 2nd part	1374	Fong	120.00	Mohen Handique	0	Open Land + BW	OBC
287	Left	Khumtai gaon 2nd part	1635	Da-Al	2108.11	Lt.Rupen Nag	7	Resi + BW	OBC
288	Left	Khumtai gaon 2nd part	1647	D 41	1720 702	Gopi Agarwala	1	Comm	GENERAL
289	Left	Khumtai gaon 2nd part	1647	Ba-Al	1730.703	Lt. Putul Biver	1	Resi + BW	OBC
290	Left	Khumtai gaon 2nd part	1648	Fong	418.37	Phonidhar Boro	0	Comm + BW	ST
291	Left	Khumtai gaon 2nd part	1040	Fong	410.57	Phonidhar Boro	U	Resi + BW	ST





Sl. No.	Side	Name of village	Daag No.	Land use type	Affected Area (Sqm)	Name of Owner	Subordinate TH	Use	Social Category
292	Left	Khumtai gaon 2nd part	1610	Ba-Sa	71.98	Lt.Gajen Saikia	0	Open Land + BW	OBC
293	Left	Khumtai gaon 2nd part	1614	Та-Ва	139.23	Lt.Abdul Karim	0	Comm	GENERAL
294	Left	Khumtai gaon 2nd part	1621	Ba-Sa	185.63	Imran Hussain	5	Open Land	GENERAL
295	Left	Khumtai gaon 2nd part	1021	Ба-За	103.03	Nur Ali Hussain	3	Open Land	GENERAL
296	Left	Khumtai gaon 2nd part	1174	Fong	489.31	Kalia Gogoi	2	Open Land	OBC
297	Left	Khumtai gaon 2nd part	No Daag NO	-	79.69	-	-	Open Land	-
298	Left	Khumtai gaon 2nd part	1279	Ba-Al	22.35	Seniram Gogoi	0	Open Land	OBC
299	Left	Khumtai gaon 2nd part	1548	Та-Ва	111.20	Phonidar Gogoi	0	Open Land	OBC
300	Left	Khumtai gaon 2nd part	1549	Fong	65.58	Tapan Jyoti Baruah	0	Open Land	OBC
301	Left	Khumtai gaon 2nd part	1515	Bha-Ba	24.99	Gubindo Saikia	1	Open Land	OBC
302	Left	Khumtai gaon 2nd part	1550	Та-Ва	189.43	Foni Dhar Gogoi	4	Open Land	OBC
303	Left	Khumtai gaon 2nd part	1551	Ba-Sa	56.08	Nityananda Gogoi	3	Open Land	OBC
304	Left	Khumtai gaon 2nd part	1612	Ba-Al	109.61	Budheshwar Bhuyan	2	Open Land	SC
305	Left	Khumtai gaon 2nd part	1642	Da-Al	1282.71	Kunjalata Gogoi	2	Open Land	ST
306	Left	Khumtai gaon 2nd part	1643	Da-Al	470.61	Hamison Nisa	5	Open Land	GENERAL
307	Left	Khumtai gaon 2nd part	1644	Da-Al	210.52	Md. Rafiul Hussain	0	Open Land	GENERAL
308	Right	Khumtai gaon 2nd part	1709	Ba-Al	270.47	Daburam Gogoi	0	Open Land	ST



Sl. No.	Side	Name of village	Daag No.	Land use type	Affected Area (Sqm)	Name of Owner	Subordinate TH	Use	Social Category
309	Right	Khumtai gaon 2nd part	1281	Ba-Al	396.07	Kachani Gogoi	0	Open Land	ST
310	Right	Khumtai gaon 2nd part	1285	Ba-Al	491.43	Seniram Gogoi	0	Open Land	ST
311	Right	Khumtai gaon 2nd part	1354	-	495.55	-	-	Open Land	-
312	Right	Khumtai gaon 2nd part	1374	Fong	3.95	Gonga Gogoi	1	Open Land	ST
313	Right	Bogirioni	99	Fong	1842.07	Kamal Saikia	1	Comm + Shed + BW	OBC
314	Right	Bogirioni	141	Fong	186.12	Agricultural Science Centre	-	Open Land	-
315	Right	1 no. Batulikhowa	1	Ba-ja	94.09	Solumon Bhuyan	0	Open Land + BW	GENERAL
316	Right	1 no. Batulikhowa	13	Da-Al	258.67	Anjarsai Keut	5	Open Land	GENERAL
317	Right	1 no. Batulikhowa	18	NA	149.48	Man Bahadur Chubba	3	Open Land	ST
318	Right	1 no. Batulikhowa	19	Da-Al	169.84	Saraka Kurmi	0	Open Land	ST
319	Right	1 no. Batulikhowa	21	Da-Al	200.90	Setuwa Bhuyan	5	Open Land	SC
320	Right	1 no. Batulikhowa	24	Da-Al	266.63	Devlal Sainasi	5	Open Land	OBC
321	Right	1 no. Batulikhowa	25	Da-Al	83.70	Samari Bhuyan	0	Open Land	SC
322	Right	1 no. Batulikhowa	28	Fong	379.61	Ruben Christiar	0	Open Land	GENERAL
323	Right	1 no. Batulikhowa	3	Fong	141.35	Abhayjan Tea Company Pvt. Ltd.	-	Agriculture Land	-
324	Right	1 no. Batulikhowa	6	Fong	131.62	Abhayjan Tea Company Pvt. Ltd.		Agriculture Land	-
325	Right	1 no. Batulikhowa	15	Da-Al	149.32	Abhayjan Tea Company Pvt. Ltd.	-	Agriculture Land	-
326	Left	27 no. Sautoli grant				Lt. Hambel Nag		Open Land + BW	GENERAL
327	Left	27 no. Sautoli grant				Bijit Phukan		Open Land + BW	OBC
328	Left	27 no. Sautoli grant				Ramesh Nag		Open Land + BW	GENERAL
329	Left	27 no. Sautoli grant	14	Sa-tali	7771.6744	Ramesh Nag] NA	Open Land + BW	GENERAL
330	Left	t 27 no. Sautoli grant	14	Sa-tall	///1.0/44	Dipak Nag	NA	Open Land + BW	OBC
331	Left					Lt. Putul Biver		Resi + BW	OBC
332	Left	27 no. Sautoli grant				Umesh Nag		Comm + Pond	OBC
333	Left	27 no. Sautoli grant				Jyothish Nag		Resi + BF	OBC





Sl. No.	Side	Name of village	Daag No.	Land use type	Affected Area (Sqm)	Name of Owner	Subordinate TH	Use	Social Category
334	Left	27 no. Sautoli grant				Jyothish Nag		Open Land + BW	GENERAL
335	Left	27 no. Sautoli grant				Alina Kumar		Resi + Bamboo House + BW	OBC
336	Left	27 no. Sautoli grant				Jaya Nag		Resi Cum Comm + BW	OBC
337	Left	27 no. Sautoli grant				Sima Nag		Resi + BF	OBC
338	Left	27 no. Sautoli grant				Sima Nag		Comm	OBC
339	Left	27 no. Sautoli grant				Nagen Kurmi	NA	Resi + Bamboo House + Store Room	OBC
340	Right	27 no. Sautoli grant	No Daag NO	-	384.08	Mina Keot		Comm	SC
341	Left	27 no. Sautoli grant				Bijay Nag		Open Land + BW	OBC
342	Right	27 no. Sautoli grant				Sutu Sahu	NA	Resi + Bathroom + Toilet	OBC
343	Left	24 No. Satauli grant				Bimal Hazarika		Comm	OBC
344	Right	24 No. Satauli grant	7	Sah-tali	625.46	Babul Sahu	NA	Resi + Bathroom + Toilet	ОВС
345	Left	24 No. Satauli grant				Bijay Nag		Open Land + BW	OBC
346	Right	24 No. Satauli grant	182	Cala tal:	465.8831	Jayanta Gogoi	NA	Agriculture	OBC
347	Left	24 No. Satauli grant	182	Sah-tali	405.8831	Govt	INA INA	Comm + BW	GENERAL
348	Left	24 No. Satauli grant				Srimanta Gogoi		Resi + BW	OBC
349	Left	24 No. Satauli grant	181	Sah-tali	3007.0995	Gopal Chandra Bora	NA	Resi Cum Comm + BW	OBC
350	Left	24 No. Satauli grant	89	Fong	625.46	Firingia Turi	0	Open Land	OBC
351	Left	24 No. Satauli grant	18	-	911.16	-	-	Open Land	-
352	Left	24 No. Satauli grant	156	-	6217.00	-	-	Open Land	-
353	Right	24 No. Satauli grant	231	Bha-Bari	47.84	Md. Nazid Ahmed	1	Open Land	OBC
354	Right	24 No. Satauli grant	179	Sa-Tali	25.27	Bhoram Ahom	2	Open Land	OBC
355	Both	24 No. Satauli grant	127	Sa-Tali	321.23	Badulipara Ltd.	-	Agriculture Land	-
356	Left	24 No. Satauli grant	12	Sa-Tali	1815.27	Badulipara Ltd.	-	Agriculture Land	-
357	Left	24 No. Satauli grant	19	Sa-Tali	4070.63	Badulipara Ltd.	-	Agriculture Land	-
358	Left	24 No. Satauli grant	23	Sa-Tali	622.19	Badulipara Ltd.	-	Agriculture Land	-
359	Left	24 No. Satauli grant	24	Sa-Tali	37.27	Badulipara Ltd.	-	Agriculture Land	-





Sl. No.	Side	Name of village	Daag No.	Land use type	Affected Area (Sqm)	Name of Owner	Subordinate TH	Use	Social Category
360	Left	24 No. Satauli grant	25	Sa-Tali	204.21	Badulipara Ltd.	-	Agriculture Land	-
361	Left	24 No. Satauli grant	156	Sah-Tali	27.51	Badulipara T. Co. Limited	-	Agriculture Land	-
362	Left	24 No. Satauli grant	161	Sah-Tali	398.25	Badulipara T. Co. Limited	-	Agriculture Land	-
363	Left	24 No. Satauli grant	NO Daag NO	Sa-Tali	159.09	Badulipara Ltd.	-	Agriculture Land	-
364	Left	24 No. Satauli grant	NO Daag NO	Sa-Tali	520.36	Badulipara Ltd.	-	Agriculture Land	-
365	Left	24 No. Satauli grant	157	Sa-Tali	949.49	Badulipara Ltd.	-	Agriculture Land	-
366	Left	24 No. Satauli grant	158	Sah-Tali	97.02	Badulipara T. Co. Limited	-	Agriculture Land	-
367	Left	24 No. Satauli grant	159	Sah-Tali	170.25	Badulipara T. Co. Limited	-	Agriculture Land	-
368	Left	24 No. Satauli grant	NO Daag NO	Sa-Tali	104.12	Badulipara Ltd.	-	Agriculture Land	-
369	Left	24 No. Satauli grant	187	Sa-Tali	98.01	Badulipara Ltd.	-	Agriculture Land	-
370	Right	24 No. Satauli grant	16	Da-Ja	75.66	Badulipara T. Co. Limited	-	Agriculture Land	-
371	Right	24 No. Satauli grant	22	Da-Ja	1049.73	Badulipara T. Co. Limited	-	Agriculture Land	-
372	Right	24 No. Satauli grant	167	Da-Ja	6110.14	Badulipara T. Co. Limited	-	Agriculture Land	-
373	Right	24 No. Satauli grant	166	Da-Ja	1351.56	Badulipara T. Co. Limited	-	Agriculture Land	-
374	Right	24 No. Satauli grant	171	Da-Ja	354.32	Badulipara T. Co. Limited	-	Agriculture Land	-
375	Left	Garanga grant				Chaytyana Sahu		Agriculture + Pond	OBC
376	Left	Garanga grant				Ghanshyam Tossa		Pvt. Temple	GENERAL
377	Left	Garanga grant	50	Sah-tali	1425.67	Biren Bakti	NA	Open Land + BW	OBC
378	Left	Garanga grant				Lt. Bhagirat Kamar		Open Land	OBC
379	Left	Garanga grant				Monu Kalindi		Agriculture Land	OBC
380	Left	Garanga grant	8	-	1882.01	-	-	Agriculture Land	-
381	Left	Garanga grant	51	-	4163.35	-	-	Agriculture Land	-
382	Right	Garanga grant	NO.DAG.NO.	-	361.26	-		Agriculture Land	-
383	Left	Garanga grant	9	Sah-Tali	1458.01	Gilendersh	-	Agriculture Land	-
384	Left	Garanga grant	10	Sah-Tali	198.35	Gilendersh	-	Agriculture Land	-
385	Left	Garanga grant	11	Sah-Tali	1310.70	Gilendersh		Agriculture Land	-
386	Left	Garanga grant	14	Sah-Tali	13.00	Gilendersh		Agriculture Land	
387	Left	Garanga grant	49	Sah-Tali	308.38	Gilendersh	-	Agriculture Land	-
388	Left	Garanga grant	85	Sah-Tali	77.22	Gilendersh	-	Agriculture Land	-
389	Left	Garanga grant	86	Sah-Tali	172.94	Gilendersh	-	Agriculture Land	-





Sl. No.	Side	Name of village	Daag No.	Land use type	Affected Area (Sqm)	Name of Owner	Subordinate TH	Use	Social Category
390	Left	Garanga grant	83	Sah-Tali	542.16	Gilendersh	-	Agriculture Land	-
391	Left	Garanga grant	84	Sah-Tali	464.39	Gilendersh	-	Agriculture Land	-
392	Left	Garanga grant	82	Sah-Tali	237.87	Gilendersh	-	Agriculture Land	-
393	Left	Garanga grant	78	Sah-Tali	2120.07	Gilendersh	-	Agriculture Land	-
394	Left	Garanga grant	76	Sah-Tali	2120.07	Gilendersh	-	Agriculture Land	-
395	Right	Bhulagiri 1st part	1	Fong	241.91	Boluram Saikia	0	Open Land	OBC
396	Right	Bhulagiri 1st part	2	Fong	50.49	Boluram Saikia	0	Open Land	OBC
397	Right	Bhulaguri NO.3	215	Fong	138.55	Utpal Hazarika	0	Comm	OBC
398	Right	Bhulaguri NO.3	201	Та-Ва	202.16	Lt. Jagat Borthakur	1	Open Land + BW	GEN
399	Right	Bhulaguri NO.3	202	Ba-Al	636.1194	Rana Borthakur	4	Comm + BW	GEN
400	Right	Bhulaguri NO.3	202	Da-Al		Sanjib Borthakur	4	Open Land + BW	GEN
401	Right	Bhulaguri NO.3	204	Bha-Bari	263.66	Dimbeswar Borthakur	4	Pond	GEN
402	Right	Bhulaguri NO.3	211	Fong	179.99	Biman Saikia	3	Open Land + BW	OBC
403	Right	Bhulaguri NO.3	212	Fong	173.34	Lt. Chandradhar Kouch	5	Open Land + BW	GEN
404	Right	Bhulaguri NO.3	213	Та-Ва	302.21	Nabajyoti Bora	1	Resi Cum Comm	OBC
405	Right	Bhulaguri NO.3	214	Da-Al	347.34	Lt Bapuram Bora	11	Agriculture + Pond	OBC
406	Right	Bhulaguri NO.3	163	Ba-Al	154.97	Jitendra Saikia	3	Open Land	OBC
407	Right	Bhulaguri NO.3	205	Ba-Al	192.48	Dimbeswar Sharma Bordoloi	3	Open Land	OBC
408	Right	Bhulaguri NO.3	218	-	50.13	-	-	Open Land	-
409	Right	Bhulaguri NO.3	207	Da-Al	363.79	Benudhar Saikia	3	Open Land	ST
410	Right	Bhulaguri NO.3	226	Fong	244.22	Tiluram Bora	0	Open Land	OBC
411	Right	Bhulaguri NO.3	217	Special Fong	347.92	Benudhan Borthakur	4	Open Land	OBC
412	Left	Sensowa No 2	679	Ba-AL	136.03	Lt.Dhananidhan Baruah	1	Comm + BW	SC
413	Left	Sensowa No 2	617	Та-Ва	321.57	Ranjit Kumar Dutta	2	Open Land	OBC
414	Both	Sensowa No 2	486	Ta-Ba	74.54	Jiuram Saikia	0	Open Land	OBC
415	Both	Sensowa No 2	487	Ba-Sa	423.56	Lakhyra Barai	0	Open Land	ST
416	Both	Sensowa No 2	540	Та-Ва	436.39	Jipa Maji	1	Open Land	SC
417	Both	Sensowa No 2	551	Ba-Al	1798.51	Durgeshwar Mura	1	Open Land	ST
418	Both	Sensowa No 2	545	Ta-Ba	1141.94	Udayan Jyoti	1	Open Land	OBC
419	Both	Sensowa No 2	557	Ba-Al	495.76	Deban Sharma	2	Open Land	OBC
420	Both	Sensowa No 2	626	Da-Al	735.56	Dhuranidhar Boruah	1	Open Land	OBC
421	Both	Sensowa No 2	621	-	177.26	-	-	Open Land	-
422	Both	Sensowa No 2	622	Ta-Ba	655.87	Mohen Bora	8	Open Land	OBC





Sl. No.	Side	Name of village	Daag No.	Land use type	Affected Area (Sqm)	Name of Owner	Subordinate TH	Use	Social Category
423	Both	Sensowa No 2	623	Ba-Al	832.59	Maliram Keut	0	Open Land	SC
424	Both	Sensowa No 2	624	-	1256.43	-	-	Open Land	-
425	Left	Sensowa No 2	680	Fong	390.44	Hemen Bora	8	Open Land	OBC
426	Left	Sensowa No 2	632	Da-Al	76.64	Ganesh Bora	6	Open Land	OBC
427	Both	Sensowa No 2	483	Fong	5552.20	Gilendrach Arbutant & Co. Ltd.	-	Agriculture Land	-
428	Right	Na pamua gaon	4	Da-Al	483.68	Purnakanta Saikia	5	Comm + BW	GENERAL
429	Right	Na pamua gaon	73	Da-Sa	289.81	Anadar Saikia	3	Comm + BW	OBC
430	Right	Napamua gaon	158	Sesuk	66.43	Gojen Dutta	4	Open Land + BW	GENERAL
431	Right	Na pamua gaon				Lt. Dharmeshwar Saikia		Open Land + BW	OBC
432	Right	Na pamua gaon		D1	125 71	Lt. Dharmeshwar Saikia		Comm + BW	OBC
433	Right	Na pamua gaon	6	Da-al	135.71	Lt. Dharmeshwar Saikia	0	Open Land	OBC
434	Right	Na pamua gaon				Lt. Dharmeshwar Saikia		Comm + BW	OBC
435	Right	Na pamua gaon	72	Sesuk	105.09	Jugendranath Sarma	2	Open Land + BW	ST
436	Right	Napamua gaon	3	Bari	656.57	Deen Nath Tamuli	0	Open Land	OBC
437	Right	Napamua gaon	5	Та-Ва	109.54	Nanda Saikia	4	Open Land	GENERAL
438	Right	Napamua gaon	NO. DAG .NO.	-	73.04	-	-	Open Land	-
439	Right	Napamua gaon	154	Ba-Al	18.09	Mohen Dutta	12	Open Land	GENERAL
440	Right	Napamua gaon	157	Ba-Al	34.34	Hemdhar Bora	7	Open Land	OBC
441	Right	Napamua gaon	161	Da-Al	105.94	Lt.Bapu Ram Kotoky	2	Open Land + BW	GEN
442	Right	Napamua gaon	266	Da-Al	215.83	Lt Padmeshwar Saikia	0	Open Land + Pond	GEN
443	Right	Napamua gaon	274	Bha-ba	503.96	Kamala Kt. Saikia	2	Open Land + BW	OBC
444	Right	Napamua gaon	394	Sesuk	420.48	Charifat Ali	8	Comm	GEN
445	Right	Napamua gaon				Lt Malhalimuddin Ali		Open Land + BW	GEN
446		Napamua gaon				Machlimuddin Ali		Comm + BW	GEN
447	Right	Napamua gaon	395	Bari	327.87	Machalimuddin Ali	5	Resi Cum Comm + Bathroom + BW	GEN
448] [Napamua gaon				Lt Machalim Ali		Resi + BW	GEN
449	Right	Napamua gaon	599	Do ao	267.50	Lt. Najir Ali	0	Comm	GEN
450	Right	Napamua gaon	399	Da-sa	267.50	Lt. Najir Ali	0	Open Land + BW	GEN
451	Right	Napamua gaon				Lt. Najr Ali		Open Land + BW	GEN
452	Right	Napamua gaon	397	Ta-ba	166.77	Lt. Najir Ali	0	Comm	GEN
453	Right	Napamua gaon				Lt. Purna Bh. Bhujel		Comm	SC





Sl. No.	Side	Name of village	Daag No.	Land use type	Affected Area (Sqm)	Name of Owner	Subordinate TH	Use	Social Category
454	Right	Napamua gaon				Lt. Hukur Ali		Open Land	GEN
455	Right	Napamua gaon	1			Lt.Daud Ali		Comm + BW	GEN
456	Right	Napamua Gaon	262	NA	373.50	-	NA	Open Land	-
457	Right	Napamua Gaon	276	NA	52.30	-	NA	Open Land	-
458	Right	Napamua Gaon	596	NA	163.96	-	NA	Open Land	-
459	Right	Napamua gaon	400	Da-sa	228.78	Sri Budheswar Bora	1	Open Land	OBC
460	Left	Gosaisatra			Lt Lakshidhar Saikai Dadul Saikai		Open Land + BW	OBC	
461	Left	Gosaisatra				Dadul Saikai		Open Land + BW	OBC
462	Left	Gosaisatra	45	Da-al	109.22	Dadul Saikai	2	Comm	OBC
463	Left	Gosaisatra	45		109.22	Dadul Saikai	3	Open Land + BW	GENERAL
464	Left	Gosaisatra				Lt. Nanda Bora		Comm + Cowshed + BW	OBC
465	Left	Gosaisatra	1	-	160.47	-	-	Open Land	-
466	Left	Gosaisatra	2	-	57.54	-	-	Open Land	-
467	Left	Gosaisatra	3	-	29.69	-	-	Open Land	-
468	Left	Gosaisatra	63	Da-al	29.05	Gulap Ch. Saikia	4	Open Land	OBC
469	Left	Gosaisatra	212	Do al	F44.21	Lt; Bomborudharshkia	2	Pond	OBC
470	Left	Gosaisatra	212	Da-al	544.21	Lt Sonaram Bora	2	Agriculture Land	OBC
471	Left	Gosaisatra	1174	Industrial	196.48	Firoj Ali	0	Resi Cum Comm + Shed + Godown + Cattle Shed	Gen
472	Left	Gosaisatra				Manuhar Ali		Resi + BW	GEN
473	Left	Gosaisatra	N 1	NTA	247.02	Manuhar Ali	NI A	Resi + BW	GEN
474	Left	Gosaisatra	No dag no.	NA	347.82	Manuhar Ali	NA	Resi + Godown	GEN
475	Left	Gosaisatra				Manuhar Ali		Resi + BW	GEN
476	Left	Gosaisatra	212	m D	776.20	Lt. Harifuddin	2	Resi + BW	GEN
477	Left	Gosaisatra	213	Ta-Ba	776.39	Manu Aali	2	Resi + BW	GEN
478	Left	Gosaisatra	216	Та-Ва	864.62	Lt. Majibatddin	3	Resi + BW	GEN
479	Left	Gosaisatra	219	Fong	100.70	M. Moniruddin	3	Open Land	GEN
480	Left	Gosaisatra	1156	Fong	9.00	Sri Moheswar Bora	1	Open Land	OBC
481	Left	Gosaisatra	220	Da-Al	83.52	Sri Dipamoni Bora	0	Open Land	OBC
482	Left	Gosaisatra	225	Ta-Ba	147.62	Smt. Dipali Saikia	3	Open Land	OBC
483	Left	Gosaisatra	227	Fong	60.49	Halmora T- Estate	0	Open Land	-





Sl. No.	Side	Name of village	Daag No.	Land use type	Affected Area (Sqm)	Name of Owner	Subordinate TH	Use	Social Category
484	Left	Gosaisatra	NO.DAG NO	NA	344.39	-	NA	Open Land	-
485 486	Right Right	Salmora Mohkhuti Salmora Mohkhuti	203	Da-Al	707.14	Bitu Ali Manu Ali	- 5	Comm + BW Open Land + BW	GEN GEN
487	Right	Salmora Mohkhuti	237	Bari	248.86	Babatu Ali	4	Open Land + BW	GEN
488	Right	Salmora Mohkhuti	224	Bari	392.42	Sri Mohmad Kismat Ali	1	Open Land	OBC
489	Right	Salmora Mohkhuti	227	Da-Al	274.99	Sri Bosir Mohmad	1	Open Land	GEN
490	Right	Salmora Mohkhuti	229	Bari	420.28	Sri Abdul Aziz	1	Open Land	OBC
491	Right	Salmora Mohkhuti	362	Bari	277.51	Md. Faribuddin	1	Open Land	GEN
492	Right	Salmora Mohkhuti	231	Bari	405.91	Md. Azimuddin	1	Open Land	GEN
493	Right	Salmora Mohkhuti	238	Та-Ва	46.85	Md. Bodiruddin	1	Open Land	GEN
494	Right	Salmora Mohkhuti	279	Sah-Tali	717.25	Bagsah Industries Pvt. Ltd. Salmora Mukh T. Estate.	0	Agriculture Land	-
495	Right	Salmora Mohkhuti	281	Da-Al	162.68	Bagsah Industries Pvt. Ltd. Salmora Mukh T. Estate.	0	Agriculture Land	-
496	Right	Salmora Mohkhuti	280	Fong	1575.23	Bagsah Industries Pvt. Ltd M.S. Salmora Mukh T. Estate.	0	Agriculture Land	-
497	Right	Salmora Mohkhuti	285	Bari	545.21	Bagsah Indrudtries Pvt. Ltd.	0	Agriculture Land	-
498	Right	Salmora Mohkhuti	286	Fong	2978.63	Bagsah Indrudtries Pvt. Ltd.	0	Agriculture Land	-
499	Left	Shalomora Grant	56	Sa-Tali	106.38	Salmora State T. Ltd.	-	Agriculture Land	-
500	Left	Shalomora Grant	73	Sa-Tali	324.00	Salmora State T. Ltd.	-	Agriculture Land	-
501	Left	Shalomora Grant	57	Sa-Tali	244.17	Salmora State T. Ltd.	-	Agriculture Land	-
502	Left	Shalomora Grant	63	Sa-Tali	1625.89	Salmora State T. Ltd.	-	Agriculture Land	-
503	Right	Dhansiri par Gaon 1st part	1	Fong	540.54	Dhuyoti Boruah	6	Open Land	SC
504	Right	Dhansiri par Gaon 1st part	2	Fong	21.57	Tangkeshwar Tamuli	3	Open Land	OBC
505	Right	Dhansiri par Gaon 1st part	3	Ba-Al	180.55	Tangkeshwar Tamuli	3	Open Land	OBC
506	Right	Dhansiri par Gaon 1st part	4	Bari	122.30	Tanka Tamuli	1	Open Land	OBC
507	Right	Dhansiri par Gaon 1st part	88	NA	667.45	-	NA	Open Land	-





Sl. No.	Side	Name of village	Daag No.	Land use type	Affected Area (Sqm)	Name of Owner	Subordinate TH	Use	Social Category
508	Both	Dhansiri par Gaon 1st part	32	Fong	404.08	Traprasad Hazarika	1	Open Land	GEN
509	Both	Dhansiri par Gaon 1st part	34	Cha	463.22	Dipamoni Bora	1	Open Land	OBC
510	Both	Dhansiri par Gaon 1st part	31	Та-Ва	30.28	Kkhob Ch. Bora	5	Open Land	OBC
511	Both	Dhansiri par Gaon 1st part	NO.DAG NO.	NA	598.21	-	NA	Open Land	-
512	Both	Dhansiri par Gaon 1st part	36	Sha	1431.26	Dipamoni Bora	9	Agriculture Land	OBC
513	Both	Dhansiri par Gaon 1st part	37	Da-Al	3187.40	Moheswar Bora	1	Open Land	OBC
514	Both	Dhansiri par Gaon 1st part	352	Da-Al	1252.10	Moheswar Bora	1	Open Land	OBC
515	Both	Dhansiri par Gaon 1st part	169	Da-Al	1537.34	Baapkon Dutta	4	Open Land	GEN
516	Both	Dhansiri par Gaon 1st part	170	Da-Al	70.92	Srun Bharali	1	Open Land	ST
517	Both	Dhansiri par Gaon 1st part	168	Da-Al	1479.95	Jibeswar Bora	6	Open Land	OBC
518	Both	Dhansiri par Gaon 1st part	186	Da-Al	2416.91	Joganath Dutta	0	Open Land	GEN
519	Both	Dhansiri par Gaon 1st part	184	Da-Al	1229.39	Birbahadur Ray	0	Open Land	OBC
520	Both	Dhansiri par Gaon 1st part	225	NA	1119.63	-	NA	Open Land	-
521	Both	Dhansiri par Gaon 1st part	227	Da-Al	1357.59	Kula Prasad Sharma	5	Open Land	GEN
522	Both	Dhansiri par Gaon 1st part	217	Da-AL	261.58	Kula Prasad Sharma	5	Open Land	GEN
523	Both	Dhansiri par Gaon 1st part	NO.DAG NO.	NA	235.02	-	NA	Open Land	-
524 525	Left Left	MOUKHUWA GRANT MOUKHUWA GRANT	282	1st class Resi	1079.81	Pritam Boruah Pankaj Keot	- 24	Comm + GODOWN Comm	GEN OBC



Sl. No.	Side	Name of village	Daag No.	Land use type	Affected Area (Sqm)	Name of Owner	Subordinate TH	Use	Social Category
526	Left	MOUKHUWA GRANT				Yadev Sharma		Comm	GEN
527	Left	MOUKHUWA GRANT	284	1st class Resi	987.42	Bishwa Bijoy Bora (Land Owker Pritonsharna)	8	Comm	OBC
528	Left	MOUKHUWA GRANT				Hariprasad Gowala		Varanda	OBC
529	Left	MOUKHUWA GRANT				Raju Chetry		Comm	GEN
530	Left	MOUKHUWA GRANT				Soni Urang		Comm	OBC
531	Left	MOUKHUWA GRANT	200	1-4-l D:	F2F (0	Nipen Telenga		Comm	OBC
532	Left	MOUKHUWA GRANT	288	1st class Resi	535.68	Nipen Telenga	0	Comm	GEN
533	Left	MOUKHUWA GRANT				Nipen Telenga		Comm	OBC
534	Left	MOUKHUWA GRANT	283	1st class Resi	217.21	Sri Hemo Boruah, S/O Lt. Nandeswar.	1	Residential Land	OBC
535	Left	Golam Patti	No dag no.	Fong	21.84	Yatin Kurmi	NA	Comm	OBC
536	Left	Golam Patti	93	NA	473.12	Ajit Nath	NA	Resi Cum Comm + BW	GEN
537	Left	Golam Patti				Kapil Barhman		Temple + BW	GEN
538	Both	Golam Patti				Govt. Railway		Resi	OBC
539	Left	Golam Patti	80	Da-Al	181.94	Anjana Kalita	0	Open Land + BW	OBC
540	Left	Golam Patti				Lt. Reboti Kalita		Comm + BW	GEN
541	Left	Golam Patti				Ghunucha Dutta		Open Land + BW	GEN
542	Left	Golam Patti				Lt. Deba Gogoi		Open Land + BW	OBC
543	Left	Golam Patti	78	Bari	621.98	Jyoti Das	9	Comm	SC
544	Left	Golam Patti	70	Dall	021.90	Jyoti Das		Open Land + BW	SC
545	Left	Golam Patti				Dipa Dutta		Comm	GEN
546	Left	Golam Patti				Nikhil Bora		Resi Cum Comm	OBC
547	Left	Golam Patti	76	Bari	167.44	Lt. Dharmalal Singh	0	Comm + BF	GEN
548	Left	Golam Patti				Prodip Kumar Saikia		Resi Cum Comm	GEN
549	Left	Golam Patti	No dag no.	NA	170.05	Omakumar Singh	NA	Resi + Cow Shed + BW	GEN
550	Left	Golam Patti				Mridul Dutta		Comm + BW	GEN
551	Left	Golam patti				Govt.		Open Land + BW	OBC
552	Left	Golam patti	81	sa-tali	635.5621	Kartik Ghosh	NA	Comm	OBC
553	Left	Golam Patti				Boysnobe Naheka		Comm	OBC





Sl. No.	Side	Name of village	Daag No.	Land use type	Affected Area (Sqm)	Name of Owner	Subordinate TH	Use	Social Category
554	Left	Golam Patti	107	Da-Ba	4.22	Sri Bhopen Ghosh, S/O Lt. Rupen.	0	Open Land	GEN
555	Left	Golam Patti	NO Daag NO	NA	85.65	-	NA	Open Land	-
556	Left	Golam Patti	42	Sah-Tali	2.88	Salmora Estate T. Pvt. Ltd	0	Agriculture Land	-
557	Right	Dhanshiripar 2nd part				Hirananda Bora		Resi + BW	OBC
558	Right	Dhanshiripar 2nd part	249	Fong	413.35	Tutu Upadhya	0	Open Land	GEN
559	Right	Dhanshiripar 2nd part				Dilabahadur Biswakarma		Resi Cum Comm	OBC
560	Right	Dhanshiripar 2nd part	272	NA	360.09	Mangra Panika	NA	Resi Cum Comm	GEN
561	Right	Dhanshiripar 2nd part	247	Fong	1915.70	Mr. Chidananda Bora	20	Open Land	OBC
562	Right	Dhanshiripar 2nd part	265	Fong	111.97	Salmora Tea Estate Pvt. Ltd.	0	Agriculture Land	-
563	Right	Dhanshiripar 2nd part	NO. DAG NO.	NA	35.28	-	NA	Open Land	-
564	Right	Dhanshiripar 2nd part	NO. DAG NO.	NA	311.06	-	NA	Open Land	-
565	Right	Golaghat town 16th part	4795	3rd Class Resi	43.77	Abdul Banik S/O Jaynal	0	Open Land	OBC
566	Right	Golaghat town 1st part				Abdul Jelil		Open Land + BW	GEN
567	Right	Golaghat town 1st part				Govt. Land		Comm	GEN
568	Right	Golaghat town 1st part	5	2nd class Resi	1663.87	Govt. Land	2	Comm	GEN
569	Right	Golaghat town 1st part				Abdul Mazid		Resi Cum Comm + BW	GEN
570	Right	Golaghat town 1st part				Abdul Malik		Comm	GEN



Sl. No.	Side	Name of village	Daag No.	Land use type	Affected Area (Sqm)	Name of Owner	Subordinate TH	Use	Social Category
571	Right	Golaghat town 1st part				Abdul Hannan		Open Land + BW	GEN
572	Right	Golaghat town 1st part				Davinder Singh Rai		Resi	GEN
573	Right	Golaghat town 1st part				Harendra Prasad Gupta		Open Land + BW	ОВС
574	Right	Golaghat town 1st part				Simon Xalxo		Open Land + BW	OBC
575	Right	Golaghat town 1st part				Raju Urang		Resi + BW	OBC
576	Right	Golaghat town 1st part				Shadufta Ruhi		Resi + BW	GEN
577	Right	Golaghat town 1st part				Jesmima Rohman Bora		Open Land + BW	GEN
578	Right	Golaghat town 1st part	122	2nd class Resi	544.5188	Rumina Begum	8	Resi + BW	GEN
579	Right	Golaghat town 1st part				Sajid Hussain		Resi + BW	GEN
580	Right	Golaghat town 1st part				Derajuddin Ahmed		Open Land + BW	GEN
581	Right	Golaghat town 1st part				Chirajul Islam		Resi + BW	GEN
582	Right	Golaghat town 1st part				Jubeda Begum		Resi Cum Comm + BW	GEN
583	Right	Golaghat town 1st part				Sajid Hussain		Comm + BW	GEN
584	Right	Golaghat town 1st part	8534	2nd Class Resi	98.14	Md. Sajid Hussain, S/O Md. Akhtar Hussain.	0	Open Land	GEN
585	Right	Golaghat town 1st part	No dag no.	NA	985.28	-	NA	Open Land	-
586	Left	Golaghat town 15th part	4525	2nd Class	06.12	Abed Ali	7	Open Land + BW	GEN
587	Left	Golaghat town 15th part	4527	Resi	86.12	Firoz Rohman	7	Open Land + BW	GEN



Sl. No.	Side	Name of village	Daag No.	Land use type	Affected Area (Sqm)	Name of Owner	Subordinate TH	Use	Social Category
588	Left	Golaghat town 15th part				Siddika Khhatun		Resi Cum Comm + BW	GEN
589	Left	Golaghat town 15th part	4530	2nd Class Resi	405.37	Ujagar Singh Rai	6	Open Land + BW	GEN
590	Left	Golaghat town 15th part				Abhima Ahmed		Open Land + BW	GEN
591	Left	Golaghat town 15th part	4538	Da-Al	405.03	Wahida Khan	0	Resi Cum Comm	GEN
592	Left	Golaghat town 15th part	4330	Da-Ai	403.03	Jakir Ali		Resi	GEN
593	Right	Golaghat town 15th part				Let Abdul Alim		Comm	GEN
594	Left	Golaghat town 15th part	4574	1st Class	4.79	Ambia Begum	3	Comm	GEN
595	Left	Golaghat town 15th part	43/4	Resi	4.79	Sehiur Rahman	3	Comm	GEN
596	Left	Golaghat town 15th part	4613	NA	E0.0E	Sirajul Haque	NA NA	Comm	GEN
597	Left	Golaghat town 15th part	4013	INA	50.05	Sirajul Haque	NA NA	Comm	GEN
598	Left	Golaghat town 15th part	4573	1st class Resi	412.06	Lt. Huzibur Rahman	7	Comm	GEN
599	Left	Golaghat town 15th part	NO. DAG NO.	NA	149.13	-	NA	Open Land	-
600	Left	Golaghat town 15th part	4505	Da-Al	376.41	Secred Heart School, Golaghat	0	Open Land	-
601	Left	Golaghat town 15th part	4506	Da-Al	422.10	Prinipal Sacred Hearth Connent School, Golaghat	0	Open Land	-
602	Left	Golaghat town 15th part	4507	2nd Class Resi	170.82	Prinipal Sacred Hearth Connent School, Golaghat	0	Open Land	-
603	Left	Golaghat town 15th part	NO. DAG NO.	NA	70.46	-	NA	Open Land	-
604	Left	Golaghat town 15th part	4513	NA	53.62	-	NA	Open Land	-





Sl. No.	Side	Name of village	Daag No.	Land use type	Affected Area (Sqm)	Name of Owner	Subordinate TH	Use	Social Category
605	Left	Golaghat town 15th part	4527	Da-Al	17.78	-	NA	Open Land	-
606	Left	Golaghat town 15th part	8550	NA	1.35	-	NA	Open Land	-
607	Left	Golaghat town 15th part	4531	Da-Al	82.26	Sri Sheikh Akonti, S/O Lt. Rohim Boks,	14	Open Land	OBC
608	Left	Golaghat town 15th part	4535	Da-Sa	109.46	Sri Habibur Rahman, S/O Lt. Khairul	7	Open Land	GEN
609	Left	Golaghat town 15th part	4536	Da-Al	360.48	Sri Habibur Rahman, S/O Lt. Khairul	2	Open Land	GEN
610	Left	Golaghat town 15th part	NO. DAG NO.	NA	63.02	-	NA	Open Land	-
611	Left	Golaghat town 15th part	4539	Da-Al	140.58	Sri Soyed Tofzul Hussain, S/O Lt. Abdul Sattar.	0	Open Land	GEN
612	Left	Golaghat town 15th part	NO. DAG NO.	NA	71.96	-	NA	Open Land	-
613	Left	Golaghat town 15th part	8575	3rd Bosti	65.32	Sri Ashok Borkokoki. S/O Lt. Bhobanisoron Borkotoki	1	Open Land	SC
614	Right	Golaghat town 2nd part	372	NA	395.14	Lt. Ar Alam	NA	Comm	GEN
615	Right	Golaghat town 2nd part	386	1st class resi	78.47	Vttam Das	12	Resi	OBC
616	Right	Golaghat town 2nd part	389	1st class resi	56.83	Sabita Medak	2	Open Land + BW	GEN
617	Right	Golaghat town 2nd part	389	TSUCIASS FEST	50.83	Lt.Snehalata Paul	3	Comm Shed	GEN
618	Right	Golaghat town 2nd part				Krishanpa Sahu		Open Land + BW	OBC
619	Right	Golaghat town 2nd part	390	1st Class Buss	201.24	Lt.Romaesschandra Robi Das	4	Resi + BW	OBC
620	Right	Golaghat town 2nd part				Ashok Verma		Comm	GEN
621	Right	Golaghat town 2nd part	632	1st Class Buss	35.75	Sajib Thakur	1	Resi	OBC





Sl. No.	Side	Name of village	Daag No.	Land use type	Affected Area (Sqm)	Name of Owner	Subordinate TH	Use	Social Category
622	Right	Golaghat town 2nd part				Badrinath Thakur		Comm	OBC
623	Right	Golaghat town 2nd part	631	1st Class Buss	49.91	Nilupal Saikia	0	Comm	GEN
624	Right	Golaghat town 2nd part				Bhogeshwar Dutta		Comm	GEN
625	Right	Golaghat town 2nd part				Lt. Lachi Devi		Comm	GEN
626	Right	Golaghat town 2nd part				Manish Gupta & Ratan Lal Gupta		Comm	GEN
627	Right	Golaghat town 2nd part				Dhakaputti Masjid		Comm	GEN
628	Right	Golaghat town 2nd part	405	1st Class	140.89	Dhakaipoti Mosjid Committee	0	Comm	GEN
629	Right	Golaghat town 2nd part	405	Buss	140.89	Dhakaipoti Mosjid Committee	0	Comm	GEN
630	Right	Golaghat town 2nd part				Dhaka Potti Masjid		Comm	GEN
631	Right	Golaghat town 2nd part				Nurul Hassan		Comm	GEN
632	Right	Golaghat town 2nd part				Dhakaipoti Maszid Comitee		Comm	GEN
633	Right	Golaghat town 2nd part				Raghunath Jaiswal		Resi + BW	GEN
634	Right	Golaghat town 2nd part	397	1st class	F 71(0	Lt. Dwarika Prasad Jaiswal	0	Resi Cum Comm	GEN
635	Right	Golaghat town 2nd part	397	business	5.7169	Lt. Dwarika Pr Jaiswal	0	Resi	GEN
636	Left	Golaghat town 2nd part				Satyanarayan Jaiswal	1	Comm	GEN
637	Right	Golaghat town 2nd part	652	NA	6.39	-	NA	Open Land	-
638	Right	Golaghat town 2nd part	366	1st Class Bari	32.21	Kalinath Sarkar	8	Open Land	GEN





Sl. No.	Side	Name of village	Daag No.	Land use type	Affected Area (Sqm)	Name of Owner	Subordinate TH	Use	Social Category
639	Right	Golaghat town 2nd part	NO.DAG NO.	NA	18.34	-	NA	Open Land	-
640	Right	Golaghat town 2nd part	685	1st Class Resi	19.92	Deepak Sarkar	0	Open Land	GEN
641	Right	Golaghat town 2nd part	NO.DAG NO.	NA	10.58	-	NA	Open Land	1
642	Right	Golaghat town 2nd part	NO.DAG NO.	NA	13.53	-	NA	Open Land	-
643	Right	Golaghat town 2nd part	NO.DAG NO.	NA	16.62	-	NA	Open Land	-
644	Right	Golaghat town 2nd part	NO.DAG NO.	NA	14.91	-	NA	Open Land	-
645	Right	Golaghat town 2nd part	NO.DAG NO.	NA	44.49	-	NA	Open Land	-
646	Right	Golaghat town 2nd part	369	1st Class Resi	154.41	Bidhan Chandra Dey	6	Open Land	OBC
647	Right	Golaghat town 2nd part	370	1st Class Resi	85.71	Debabrat Dey	1	Open Land	OBC
648	Right	Golaghat town 2nd part	371	1st Class Resi	71.33	Bijoy Kr. Medok	6	Open Land	ST
649	Right	Golaghat town 2nd part	8390	1st Class Resi	30.14	Smt. Probha Gupta	0	Open Land	GEN
650	Right	Golaghat town 2nd part	377	2nd Class Resi	28.02	Monuj Kr, Pal	12	Open Land	OBC
651	Right	Golaghat town 2nd part	378	2nd Class Resi	14.13	Ashok Barma	1	Open Land	OBC
652	Right	Golaghat town 2nd part	NO.DAG NO.	NA	7.83	-	NA	Open Land	-
653	Right	Golaghat town 2nd part	NO.DAG NO.	NA	7.68	-	NA	Open Land	-
654	Right	Golaghat town 2nd part	403	1st Class Buss	1.79	Bakalal Kanu	2	Open Land	ST
655	Left	Golaghat town 4th part	1279	2nd Class Be-Thai	60.85	Munindra Chanra Dey	3	Resi Cum Comm	GEN





Sl. No.	Side	Name of village	Daag No.	Land use type	Affected Area (Sqm)	Name of Owner	Subordinate TH	Use	Social Category
656	Left	Golaghat town 4th part				Shymal Dey		Comm	GEN
657	Left	Golaghat town 4th part	1278	2nd Class Be-Thai	9.37	Anjali Rani Dev	0	Comm	GEN
658	Left	Golaghat town 4th part	1277	2nd Class Be-Thai	17.30	Sitangshu Bhushan Ain	0	Comm + BW	GEN
659	Left	Golaghat town 4th part	1283	2nd Class Be-Thai	7.16	Bharat Bhushan Gupta	4	Resi Cum Comm + BW	GEN
660	Left	Golaghat town 4th part	1280	2nd Class Be-Thai	8.70	Kushal Verma / Sakuntala Devi	1	Resi	SC
661	Left	Golaghat town 4th part				Asha Verma		Resi	SC
662	Left	Golaghat town 4th part	1285	2nd Class Be-Thai	10.90	Ritupon Saikia	2	Resi	GEN
663	Left	Golaghat town 4th part				Monoj Kumar Shakia		Comm	ST
664	Left	Golaghat town 4th part				Lt. Omprakash Gupta		Comm	GEN
665	Left	Golaghat town 4th part				Khuku Chnda		Comm	GEN
666	Left	Golaghat town 4th part				Sanjib Ghos		Open Land	OBC
667	Left	Golaghat town 4th part				Noni Ghosh		Comm	ОВС
668	Left	Golaghat town 4th part	1287	Da-sa	32.06	Lt. Ramdas Rabidas	14	Temple	ОВС
669	Left	Golaghat town 4th part				Sudama Pandit		Comm	GEN
670	Left	Golaghat town 4th part				Binod Gupta		Comm	GEN
671	Left	Golaghat town 4th part				Manoj Gupta		Comm	GEN
672	Left	Golaghat town 4th part				Lt. Mukadeo Prasad Jaiswal		Resi	GEN





Sl. No.	Side	Name of village	Daag No.	Land use type	Affected Area (Sqm)	Name of Owner	Subordinate TH	Use	Social Category
673	Left	Golaghat town 4th part				Harishkumar Gupta		Comm	GEN
674	Left	Golaghat town 4th part				Hiralal Sah		Comm	GEN
675	Left	Golaghat town 4th part	1296	2nd class Be-	27.43	Tetari Devi	2	Resi Cum Comm + BW	GEN
676	Left	Golaghat town 4th part	1296	thai	27.43	Jamuna Rabidas	2	Comm + BW	OBC
677	Left	Golaghat town 4th part				Ramdas Rabidas(Jiban Rabi Das)		Comm	OBC
678	Left	Golaghat town 4th part				Chirandi Robidas		Comm	SC
679	Left	Golaghat town 4th part				Lt Parashoram Rabidas		Comm	SC
680	Left	Golaghat town 4th part	1298	2nd Class Be-Thai	41.57	Bijay Kumar Das	2	Comm	SC
681	Left	Golaghat town 4th part				L.T Ram Avtar Rabidas		Comm	SC
682	Left	Golaghat town 4th part				Chiranji Robidas		Comm + BW	SC
683	Left	Golaghat town 4th part	1299	2nd Class Be-Thai	54.08	Gureharan Singh	1	Comm	GEN
684	Left	Golaghat town 4th part	1300	1st class resi	6.45	Gauri Rabi Das	4	Comm + BW	SC
685	Left	Golaghat town 4th part				Sanjay Shukla		Comm	GEN
686	Left	Golaghat town 4th part	1301	2nd Class Be-Thai	71.16	Jangali Prashad Kahar	0	Comm	OBC
687	Left	Golaghat town 4th part				Lt. Shiv Ratun Kanu		Comm	OBC
688	Left	Golaghat town 4th part	1306	1st class Be- thai	23.46	Pramila Jaiswal	0	Open Land	GEN
689	Left	Golaghat town 4th part	1302	1st class Be- thai	58.39	Biswanath Kanv	0	Comm	GEN





Sl. No.	Side	Name of village	Daag No.	Land use type	Affected Area (Sqm)	Name of Owner	Subordinate TH	Use	Social Category
690	Left	Golaghat town 4th part				Bishwanath Gupta		Comm	ST
691	Left	Golaghat town 4th part				Nandlal Gupta		Comm	GEN
692	Left	Golaghat town 4th part				Dhananjay Jaiswal		Resi	GEN
693	Left	Golaghat town 4th part	1607	1st class Be- thai	68.41	Manish Swarnakar	3	Comm	GEN
694	Left	Golaghat town 4th part				Kaushalya Pande		Comm + BW	GEN
695	Left	Golaghat town 4th part	1339	1st class Be- thai	148.1878	Lt Indira Jaiswal	0	Comm	GEN
696	Left	Golaghat town 4th part	1276	2nd Class Be-Thai	20.01	Sri Ram Sankar Prasad Kaluwan	1	Open Land	OBC
697	Left	Golaghat town 4th part	1275	2nd Class Be-Thai	14.01	Sri Sudhir Kumar Mitra	2	Open Land	GEN
698	Left	Golaghat town 4th part	1281	2nd Class Be-Thai	9.09	Sri Sudhir Kumar Mitra	0	Open Land	GEN
699	Left	Golaghat town 4th part	1282	2nd Class Be-Thai	10.15	Sri Sudhir Kumar Mitra	3	Open Land	GEN
700	Left	Golaghat town 4th part	1284	2nd Class Be-Thai	10.99	Sri Gojendra Kumar	4	Open Land	GEN
701	Left	Golaghat town 4th part	1303	1st Class Be- Thai	18.32	Sri Siuratan Kanu	0	Open Land	ST
702	Left	Golaghat town 4th part	6706	1st Class Be- Thai	29.91	Sirafuddin Mohmad	0	Open Land	OBC
703	Left	Golaghat town 4th part	6709	1st Class Be- Thai	22.30	Sri Paban Kumar Ladhan	5	Open Land	ST
704	Left	Golaghat town 4th part	1304	1st Class Be- Thai	24.92	Smt. Pramila Jaysuwal	0	Open Land	OBC
705	Left	Golaghat town 4th part	1324	1st Class Be- Thai	49.70	Congrese Commity Secretary Golaghat	NA	Open Land	-
706	Right	Golaghat town 3rd part	759	1st class Be- Thai	97.84	Lt Gopi Krishna Binnani	27	Comm	GEN





Sl. No.	Side	Name of village	Daag No.	Land use type	Affected Area (Sqm)	Name of Owner	Subordinate TH	Use	Social Category
707	Right	Golaghat town 3rd part				Dwarka Prasad Maheshwari And Brothers		Comm	GEN
708	Right	Golaghat town 3rd part				Lt. Dhanraj Binnani		Comm	GEN
709	Right	Golaghat town 3rd part	808	1st class Be- Thai	48.00	Sunil Mandal	23	Comm	OBC
710	Left	Golaghat town 3rd part	807	2nd class Be- thai	78.55	Manoj Kumar Chandak	28	Comm	GEN
711	Right	Golaghat town 3rd part	806	1st class Be- thai	72.42	Tapan Borthakur	3	Comm	GEN
712	Right	Golaghat town 3rd part	805	1st class Be- Thai	69.83	Subhashrai Chaudhuri	4	Resi	GEN
713	Right	Golaghat town 3rd part				Bimal Gosh		Comm	GEN
714	Right	Golaghat town 3rd part	822	1st class Be- thai	136.21	Bimal Ghosh	2	Comm	GEN
715	Right	Golaghat town 3rd part				Anath Gosh		Comm	GEN
716	Left	Golaghat town 3rd part				Jalal Ahmed		Comm	GEN
717	Left	Golaghat town 3rd part				Takib Ahmed		Comm	GEN
718	Left	Golaghat town 3rd part	000	1st class Be-	240.62	Jalal Ahmed		Comm	GEN
719	Left	Golaghat town 3rd part	809	Thai	310.63	Lt. Ramesh Ch. Rabidas	- 3	Resi + BW	SC
720	Right	Golaghat town 3rd part				Nobojyoti Kotoky	-	Comm	GEN
721	Right	GOLAGHAT town 3rd				Govt		Comm	ОВС
722	Left	Golaghat town 3rd part	007	1st class Be-	44506	Tapan Bora (Owner)		Comm	GEN
723	Left	Golaghat town 3rd part	827	Thai	115.36	Jayanta Gogoi	- 8	Resi + BW	OBC





Sl. No.	Side	Name of village	Daag No.	Land use type	Affected Area (Sqm)	Name of Owner	Subordinate TH	Use	Social Category
724	Left	Golaghat town 3rd part				Horen Saikia		Comm + BF	OBC
725	Left	Golaghat town 3rd part	755	NA	11.60	-	NA	Open Land	-
726	Left	Golaghat town 3rd part	756	NA	27.86	-	NA	Open Land	-
727	Right	Golaghat town 3rd part	890	1st Class Be- Thai	301.58	Sri Robindra Nath Baruah	8	Open Land	OBC
728	Right	Golaghat town 3rd part	803	1st Class Buss	45.10	Sub- Divisional Office Assam Electricity Board, Golaghat	NA	Open Land	-
729	Right	Golaghat town 3rd part	811	1st Class Buss	37.85	Smt. Geeta Devi Sihota	3	Open Land	ST
730	Right	Golaghat town 3rd part	824	1st Class Be- Thai	79.13	Sri Robindra Nath Baruah	5	Open Land	ОВС
731	Right	Golaghat town 3rd part	823	1st Class Resi	177.36	Sri Shiraprasad Dutta	3	Open Land	GEN
732	Left	Golaghat town 3rd part	826	Da-Ja	144.62	Smt Poribala W/O Lt Kanti Kumar Das	1	Open Land	OBC
733	Left	Golaghat town 3rd part	830	1st Class Resi	36.09	Sri Kushol Chandra Saikia	8	Open Land	ОВС
734	Left	Golaghat town 3rd part	831	1st class Be- Thai	14.68	Sri Sukhder Dutta	5	Open Land	GEN
735	Left	Golaghat town 3rd part	845	1st Class Resi	6.78	Sri Rajendrs Nath Boruah	17	Open Land	ОВС
736	Left	Golaghat town 3rd part	864	1st Class Resi	3.95	Smt Nandita Bhugan	0	Open Land	ST
737	Left	Golaghat town 3rd part	No.DAG NO	NA	3.29	-	NA	Open Land	-
738	Left	Golaghat town 3rd part	No.DAG NO	NA	8.45	-	NA	Open Land	-
739	Left	Golaghat town 3rd part	914	1st class Be- Thai	86.58	Sri Dhameshwar Saikia	19	Open Land	OBC
740	Left	Golaghat town 3rd part	NO.DAG NO	NA	14.96	-	NA	Open Land	-





Sl. No.	Side	Name of village	Daag No.	Land use type	Affected Area (Sqm)	Name of Owner	Subordinate TH	Use	Social Category
741	Left	Golaghat town 3rd part	905	1st Class Resi	37.46	Sri Robindra Nath Baruah	2	Open Land	OBC
742	Left	Golaghat town 3rd part	906	1st Class Resi	76.21	Sri Robindra Nath Baruah	5	Open Land	OBC
743	Left	Golaghat town 3rd part	907	1st Class Be- Thai	75.68	Sri Robindra Nath Baruah	2	Open Land	OBC
744	Left	Golaghat town 3rd part	909	1st Class Be- Thai	180.09	Sri Robindra Nath Baruah	5	Open Land	OBC
745	Right	Golaghat town 18th part				Dipak Sahu		Comm	OBC
746	Right	Golaghat town 18th part	5611	1st class resi	215.63	Niraj Sahu	2	Comm	OBC
747	Right	Golaghat town 18th part				Dipak Sahu		Comm + BF	OBC
748	Right	Golaghat town 18th part	5614	1st class resi	48.49	Shachindra Debnath	4	Resi + BF	OBC
749	Right	Golaghat town 18th part	5612	2nd class Be- thai	158.41	Rabindra Debnath	6	Resi	GEN
750	Right	Golaghat town 18th part	5633	Daio	27.91	Satyjit Duwara	1.4	Comm	OBC
751	Right	Golaghat town 18th part	5055	Da-ja	27.91	Satyajit Duara	- 14	Comm	OBC
752	Right	Golaghat town 18th part	5636	1st class resi	62.01	Sabyasachi Barman	15	Comm	GEN
753	Right	Golaghat town 18th part	5030	1st class resi	62.01	Bimala Devi Khandelwal	15	Comm	GEN
754	Right	Golaghat town 18th part	5.50	1st class be-	4.60	Ranjit Paul	0	Comm	GEN
755	Right	Golaghat town 18th part	5650	Thai	4.60	Govt	- 8	Comm	GEN
756	Right	Golaghat town 18th part	5610	2nd Class Be-Thai	105.19	Sri Ramesh Saikia	0	Open Land	OBC
757	Right	Golaghat town 18th part	5613	1st Class Resi	94.28	Smt. Arpona Das	4	Open Land	GEN



Sl. No.	Side	Name of village	Daag No.	Land use type	Affected Area (Sqm)	Name of Owner	Subordinate TH	Use	Social Category
758	Right	Golaghat town 18th part	5615	1st Class Resi	47.64	Sri Joy Narayan Goswami	10	Open Land	SC
759	Right	Golaghat town 18th part	5623	1st Class Resi	34.17	Sri Subir Saha	17	Open Land	OBC
760	Right	Golaghat town 18th part	5624	1st Class Resi	67.38	Smt. Surmoti Gopta	5	Open Land	GEN
761	Right	Golaghat town 18th part	5638	Da-Al	52.19	Smt. Anu Devi	5	Open Land	ОВС
762	Right	Golaghat town 21th part				Joyjyoti Goswami Sharma		Open Land + BW	GEN
763	Right	Golaghat town 21th part	6533	Ba-al	310.75	Deep Saliha	21	Comm	OBC
764	Right	Golaghat town 21th part				A. Gogoi		Open Land + BW	GEN
765	Right	Golaghat town 21th part	6534	1st class	11.0181	Government	10	Comm	SC
766	Right	Golaghat town 21th part	6458	1st Class Buss	23.73	Sri Rajita Gohain	4	Open Land	OBC
767	Right	Golaghat town 21th part	NO.DAG NO.	NA	207.09	-	NA	Open Land	-
768	Right	Golaghat town 21th part	6457	1st Class Resi	544.86	(1) Sri Rajita Gohain, S/O Lt. Thaneshwar Gohain,	16	Open Land	OBC
769	Right	Golaghat town 21th part	6595	1st Class Resi	192.45	(1) Sri Mintu Gogoi, S/O Lt. Debeshwar Gogoi,	3	Open Land	GEN
770	Right	Golaghat town 21th part	6535	1st Class Resi	39.79	(1) Smt. Jimi Phukan, S/O Lt. Anil Phukan,	4	Open Land	GEN
771	Right	Golaghat town 21th part	6536	1st Class Resi	34.73	(1) Sri Robindra Nath Boruah, S/O Lt. Debandra Nath Boruah,	8	Open Land	OBC
772	Right	Golaghat town 21th part	6537	1st Class Bari	20.42	(1) Sri Pranab Boruah, S/O Lt. Ronju Boruah,	2	Open Land	OBC
773	Left	Golaghat town 7th part	2491	2nd Class Be-Thai	17.48	Jyoti Hazarika	0	Comm + BW	OBC





Sl. No.	Side	Name of village	Daag No.	Land use type	Affected Area (Sqm)	Name of Owner	Subordinate TH	Use	Social Category
774	Left	Golaghat town 7th part	2492	1st class resi	204.03	LT.Dugdha Saikia	0	Open Land + BW	OBC
775	Left	Golaghat town 7th part	2493	1st class resi	96.9903	Bora Bornali	2	Comm + BW	OBC
776	Left	Golaghat town 7th part	2493	1st class resi	90.9903	Government	Z	Comm	OBC
777	Left	Golaghat town 7th part	2615	1st class resi	107.49	Smt. Joyajyoti Gogoi	4	Open Land	GEN
778	Right	Golaghat town 8th part	8326	1st Class Resi	61.28	Aslim Kumar Das	1	Comm	OBC
779	Right	Golaghat town 8th part				Lt. Bimala Borua		Comm	GEN
780	Right	Golaghat town 8th part	2701	1st Class Resi	49.25	Sanib Baruah	36	Open Land + BW	GEN
781	Right	Golaghat town 8th part				Surabhi Baruah		Open Land + BW	GEN
782	Left	Golaghat town 8th part	2647	1st class bari	85.32	Lt. Ajit Barooah	0	Comm + BF	SC
783	Right	Golaghat town 8th part	2656	2nd Class Resi	270.93	Chenimai Kalita	NA	Open Land + BW	GEN
784	Left	Golaghat town 8th part	2654	1st Class Resi	11.29	Jyootilakshmi Baruah	7	Resi + BW	GEN
785	Right	Golaghat town 8th part	2657	3rd Class Resi	380.72	Bodhen Bora	5	Comm	OBC
786	Right	Golaghat town 8th part				Lt. Ibrahim Baruah		Resi + Pond + BW	GEN
787	Right	Golaghat town 8th				Zakir Hussain	1	Comm	GEN
788	Right	GOLAGHAT town 8th part	2659	3rd Class Resi	674.16	Govt. On Road	0	Comm	GEN
789	Right	GOLAGHAT town 8th part				Govt. Land	1	Comm	GEN
790	Right	GOLAGHAT town 8th part				Govt. Land	1	Comm	GEN



Sl. No.	Side	Name of village	Daag No.	Land use type	Affected Area (Sqm)	Name of Owner	Subordinate TH	Use	Social Category
791	Right	Golaghat town 8th part	3008	3rd Class	33.74	Suman T Singh	1	Comm + BW	GEN
792	Right	Golaghat town 8th part	3008	Resi	33./4	Nabin Mahanta	1	Open Land + BW	GEN
793	Right	Golaghat town 8th part	2660	3rd Class Resi	21.88	Md. Poziruddin Ahemed	12	Comm	GEN
794	Left	Golaghat town 8th part	8113	1st Class Be- Thai	61.43	Smt. Latika Duwarah	3	Open Land	OBC
795	Left	Golaghat town 8th part	8112	1st Class Be- Thai	52.45	Smt. Bonti Duwarah, S/O Lt. Pra	2	Open Land	OBC
796	Left	Golaghat town 8th part	3006	1st Class Be- Thai	247.73	Sri Sodanada Duwarah	20	Open Land	OBC
797	Left	Golaghat town 8th part	2600	1st Class Be- Thai	643.24	Smt. Gayatri Das	19	Open Land	GEN
798	Left	Golaghat town 8th part	2611	NA	73.17	-	NA	Open Land	-
799	Left	Golaghat town 8th part	2611	1st Class Resi	417.86	Sri Sameen Chandra Saha	0	Open Land	GEN
800	Left	Golaghat town 8th part	2614	1st Class	165 2045	Tokhen Gogoi	4	Comm	OBC
801	Right	Golaghat town 8th part	2614	Resi	165.3945	Tokhen Gogoi	4	Comm	OBC
802	Left	Golaghat town 8th part	2615	1st Class Resi	115.09	Smt. Joyajyoti Gogoi	4	Open Land	OBC
803	Left	Golaghat town 8th part	2634	1st Class Resi	19.84	Smt. Binai Gohain	3	Open Land	OBC
804	Left	Golaghat town 8th part	2635	1st Class Resi	79.32	Smt. Bornali Boruah	1	Open Land	OBC
805	Left	Golaghat town 8th part	2636	1st Class Resi	262.52	Sri Premdakanta Gogoi	5	Open Land	OBC
806	Left	Golaghat town 8th part	2638	1st Class Bari	183.46	Sri Akhim Boruah	0	Open Land	GEN
807	Left	Golaghat town 8th part	2646	Da-Ja	206.16	Sri Akhim Boruah	0	Open Land	GEN



Sl. No.	Side	Name of village	Daag No.	Land use type	Affected Area (Sqm)	Name of Owner	Subordinate TH	Use	Social Category
808	Left	Golaghat town 8th part	8828	1st Class Bari	163.07	Sri Akhim Boruah	0	Open Land	GEN
809	Left	Golaghat town 8th part	2650	1st Class Resi	6.57	Smt. Silpi Boruah	1	Open Land	GEN
810	Left	Golaghat town 8th part	8829	1st Class Bari	37.67	Sri Akhim Boruah	0	Open Land	GEN
811	Left	Golaghat town 8th part	2651	1st Class Resi	47.13	Sri Probudh Borkakoti	2	Open Land	ST
812	Right	Golaghat town 8th part	2700	1st Class Resi	147.23	Smt. Malati Das, W/O Lt. Prafulla Das,	6	Open Land	GEN
813	Right	Golaghat town 8th part	2696	1st Class Resi	130.35	Sri Prabhat Ch. Boruah	2	Open Land	GEN
814	Right	Golaghat town 8th part	3027	1st Class Resi	114.93	Sri Apurba Boruah	0	Open Land	GEN
815	Right	Golaghat town 8th part	3004	3rd Class Resi	7.99	Sri Bhubeneshwar Dowarah, S/O Lt. Gulak Ch. Dowarah	1	Open Land	OBC
816	Right	Golaghat town 8th part	3009	3rd Class Resi	5.20	Smt. Nabanita Boruah, W/O Sri Sushanta Sahu	0	Open Land	OBC
817	Right	Golaghat town 8th part	NO Daag NO	NA	8.63	-	NA	Open Land	-
818	Right	Golaghat town 8th part	3022	NA	0.68	-	NA	Open Land	-
819	Right	Golaghat town 9th part				Hariprasad Gogoi		Comm + BW	OBC
820	Right	Golaghat town 9th part	1068	Da-ja	247.02	Malaya Dutta Bora	8	Open Land + BW	OBC
821	Right	Golaghat town 9th part				Rupa Gogoi		Comm + BW	OBC
822	Right	Golaghat town 9th part	2071	D - A1	141.10	Bikhupon Chaliha	0	Open Land + BW	GEN
823	Right	Golaghat town 9th part	3071	Da-Al	141.18	Tara Pr. Goswami	0	Open Land + BW	GEN
824	Right	Golaghat town 9th part	3073	Da-Al	108.99	Ganesh Bortamully	9	Open Land + BW	OBC





Sl. No.	Side	Name of village	Daag No.	Land use type	Affected Area (Sqm)	Name of Owner	Subordinate TH	Use	Social Category
825	Right	Golaghat town 9th part	3074	1st Class Resi	248.70	Rina Bordoloi	13	Comm + BW	GEN
826	Right	Golaghat town 9th part	3077	Da-Al	114.22	Syed Tyabur Rohman	14	Comm	GEN
827	Right	Golaghat town 9th part	3079	Da-Al	160.89	Ghanakanta Bora	16	Open Land	OBC
828	Right	Golaghat town 9th part	3079		100.09	Naren Das	10	Comm + BW	SC
829	Right	Golaghat town 9th part	3205	3rd Class Resi	86.26	(1) Smt. Ira Borthakur, S/O Lt. Sri Amulya Borthakur,	8	Open Land	OBC
830	Right	Golaghat town 9th part	8177	1st Class Resi	61.96	Sri Bidyut Kumar Boruah, S/O Lt. Moheswar Boruah	0	Open Land	GEN
831	Right	Golaghat town 9th part	3206	2nd Class Resi	151.54	(1) Smt. Nandita Chaliha, W/O Lt. Sakti Prasad Chaliha,	15	Open Land	OBC
832	Right	Golaghat town 9th part	3075	Da-Al	149.94	Sri Makhan Bordoloi, S/O Sri Hemakanta Bordoloi	0	Open Land	OBC
833	Right	Golaghat town 9th part	3207	1st Class Resi	136.74	(1) Sri Sanjib Jyoti Saikia, S/O Sri Indranath Saikia,	12	Open Land	OBC
834	Right	Golaghat town 9th part	3076	Da-Al	174.08	Sri Bed Prasad Chaliha, S/O Sri Hariprasad	0	Open Land	OBC
835	Right	Golaghat town 9th part	3078	Da-Al	84.15	(1) Sri Gunindra Nath Dutta, S/O Lt. Dineshwar Dutta,	4	Open Land	GEN
836	Right	Golaghat town 9th part	3080	Da-Al	101.46	Sri Amar Hati Boruah, S/O Lt. Gondhoram Hati Boruah.	0	Open Land	GEN
837	Left	Golaghat town 10th part	3349	1st class Resi	238.64	Lt.Anadar Rajkhowa	4	Open Land + BW	OBC
838	Left	Golaghat town 10th part	3345	1st class Resi	169.05	Gautam Prasad Borah	12	Open Land + BW	OBC
839	Left	Golaghat town 10th part	3351	Ba-Al	77.53	Rekha Rajkhowa	4	Comm	OBC
840	Left	Golaghat town 10th part	3408	Da-Al	100.98	Lt. Dimbo Dhar Bordoloi	2	Open Land + BW	GEN
841	Left	Golaghat town 10th part	3410	Da-Al	453.19	Gunakanta Bora	4	Comm + BW	OBC



Sl. No.	Side	Name of village	Daag No.	Land use type	Affected Area (Sqm)	Name of Owner	Subordinate TH	Use	Social Category
842	Left	Golaghat town 10th part				Probin Saikia		Open Land + BW	ST
843	Left	Golaghat town 10th part	8699	2nd Class Bari	176.30	Hemanta Saikia	0	Open Land	OBC
844	Left	Golaghat town 10th part	3426	1st class Be- Thai	738.54	Gulema Hussain	2	Open Land + BW	GEN
845	Left	Golaghat town 10th part	3427	Da-Al	75.89	Ajit Sharma	11	Comm + BW	GEN
846	Left	Golaghat town 10th part	820	1st Class	265.73	Rajib Saikia	15	Open Land + BW	GEN
847	Left	Golaghat town 10th part	820	Resi	203.73	Reba Kanta Saikia	15	Comm	GEN
848	Left	Golaghat town 10th part	0022	D1	22450	Amiya Devi	0	Comm + BW	GEN
849	Left	Golaghat town 10th part	8833	Da-al	234.58	Dhiren Acharya	0	Comm	GEN
850	Left	Golaghat town 10th part	3356	3rd Class Resi	217.65	Sri Amitlal Gogoi S/O Lt Dhoniram Gogoi	1	Open Land	GEN
851	Left	Golaghat town 10th part	3353	Ba-Al	51.84	Sri Birbhoirab Gogoi, S/O Sri Ghanashyam Gogoi	0	Open Land	GEN
852	Left	Golaghat town 10th part	3406	Da-Al	444.18	Sri Krishna Narayan Dutta, S/O Dineshwar Dutta,	2	Open Land	GEN
853	Left	Golaghat town 10th part	3407	Da-Al	673.25	Smt. Lili Devi, W/O Lt. Jugendra Nath Sharma,	2	Open Land	GEN
854	Left	Golaghat town 10th part	3409	1st Class Resi	242.06	Sri Prasanta Bora, S/O Lt. Joy Nath Bora,	2	Open Land	OBC
855	Left	Golaghat town 10th part	8551	Da-Al	163.80	Sri Saket Garodai, S/O Sri Omprakash Garodia.	0	Open Land	SC
856	Left	Golaghat town 10th part	3429	3rd Class Resi	221.02	Sri Satyaranjan Ghosh, S/O Sri Sarat Chandra Das,	3	Open Land	GEN
857	Left	Golaghat town 10th part	NO. DAG NO.	NA	124.16	-	NA	Open Land	-
858	Left	Bongaon	94	Bari	142.87	Benu Kalita	3	Open Land + BW	GEN
859	Left	Bongaon	No dag no.	NA	59.37	Biren Rajkhowa	NA	Open Land + BW	OBC



Sl. No.	Side	Name of village	Daag No.	Land use type	Affected Area (Sqm)	Name of Owner	Subordinate TH	Use	Social Category
860	Left	Bongaon	706	Da-al	106.79	Riashiraj Achary	1	Open Land + BW	GEN
861	Left	Bongaon	587	Da-al	179.85	Atul Bora	8	Open Land	OBC
862	Left	Bongaon	592	Da-al	116.61	Prabin Chandra Sharma	0	Open Land + BW	OBC
863	Left	Bongaon	601	Da-al	700.07	Padma Kanta Das	4	Comm	SC
864	Left	Bongaon	622	Fong	446.61	Jogeshwar Saikia	1	Comm	OBC
865	Left	Bongaon				Jagat Ch. Bora		Comm	OBC
866	Left	Bongaon	(24	To be	F (7 O F	Jagat Chandra Bora		Open Land + BW	OBC
867	Left	Bongaon	624	Ta-ba	567.05	Babul Bora	0	Open Land + BW	OBC
868	Left	Bongaon				Rajat Bora		Comm	OBC
869	Left	Bongaon	No dog no	NA	55.99	Anuraj Zaman	NA	Open Land + BW	GEN
870	Left	Bongaon	No dag no.	NA	55.99	Asroful Zaman	INA	Open Land + BW	GEN
871	Left	Bongaon	626	Fong	181.68	Bijita Gour Sona	1	Resi + WT + BW	GEN
872	Left	Bongaon	020	Fong	101.00	LT.Gojen Tanti	1	Open Land + BW	OBC
873	Left	Bongaon				Putu Datta		Comm	GEN
874	Left	Bongaon				Indreshwar Datta		Open Land + BW	GEN
875	Left	Bongaon	1548	bari	806.21	Padma Datta	0	Open Land + BW	GEN
876	Left	Bongaon				Jagannath Dutta		Open Land + BW	GEN
877	Left	Bongaon				LT.Kuladhor Bahadur		Comm + BW	ST
878	Left	Bongaon	1551	Bha-ba	418.15	LT.Jantiram Borthakur	1	Open Land + BW	GEN
879	Left	Bongaon	1551	DIIa-Da	416.15	LT.Mohan Sarmah	1	Comm + BW	GEN
880	Left	Bongaon	2131	Bha-ba	152.75	Pranab Goswami	0	Open Land + BW	GEN
881	Left	Bongaon	1552	Bha-ba	346.62	LT.Purneshwar Bardoloi	0	Comm + BW	GEN
882	Left	Bongaon	1559	Ta-ba	450.84	Punann Bandalai	3	Open Land + BW	GEN
883	Left	Bongaon				Dilipkumar Pandit		Comm	GEN
884	Left	Bongaon	1561	Bari	442.99	Avijit Sabha Pandit	2	Comm	GEN
885	Left	Bongaon	1501	Dall	442.99	Abhijeet Sabha Pandit		Comm	GEN
886	Left	Bongaon				Jatindranath Pandit		Comm	GEN
887	Left	Bongaon				Ganesh Ch. Acharaya		Open Land + BW	GEN
888	Left	Bongaon				Atul Acharaya		Open Land + BW	GEN
889	Left	Bongaon	1575	Bha-ba	698.26	Lt. Manik Acharya		Open Land + BW	GEN
890	Left	Bongaon	15/5	DIId-Dd	098.20	Lt. Jogennath Acharya	0	Comm	GEN
891	Left	Bongaon				Lt. Jogennath Acharya		Open Land	GEN
892	Left	Bongaon				Lt. Jogennath Acharya		Comm	GEN





Sl. No.	Side	Name of village	Daag No.	Land use type	Affected Area (Sqm)	Name of Owner	Subordinate TH	Use	Social Category
893	Left	Bongaon	4550		004.50	Ashok Borthakur	_	Comm	GEN
894	Left	Bongaon	1573	Da-sa	834.70	Kalia Saikia	7	Comm + BW	OBC
895	Left	Bongaon				Jodumoni Dutta		Comm + BW	OBC
896	Left	Bongaon	1			Naren Hazarika		Comm + BW	GEN
897	Left	Bongaon	1624	Dawi	227.71	Lila Dutta		Comm	GEN
898	Left	Bongaon	1624	Bari	336.61	Lt. L.A. Dutta	0	Comm	GEN
899	Left	Bongaon	1			Lila Dutta		Comm	GEN
900	Left	Bongaon				Jina Dutta		Comm	GEN
901	Left	Bongaon	1631	Bari	331.67	L.T. Mokabul Hussain	2	Parking Shed	GEN
902	Left	Bongaon	1631	Bari	331.07	Hemakanta Saikia		Comm	GEN
903	Left	Bongaon				Sayed Nazrul Islam		Open Land	GEN
904	Left	Bongaon	1633	Ta-ba	191.97	Sayed Faizur Rahman	0	Open Land + BW	GEN
905	Left	Bongaon				Hobiban Nahar		Open Land + BW	GEN
906	Left	Bongaon				Lt. Rafik Ali		Open Land + BW	GEN
907	Left	Bongaon	1636	NA	20.27	Lt. Kamal Ali	NA	Open Land + BW	GEN
908	Left	Bongaon				Lt. Rangai Ali		Comm + BW	GEN
909	Left	Bongaon	1898	Da-sa	131.41	Atika Hussain	2	Resi + BW	GEN
910	Left	Bongaon	1900	Bari	61.20	Lt Syed Hafizvr Hussain	0	Comm + BW	GEN
911	Left	Bongaon	1900	Dall	01.20	Mohd Kadir Hussain	U	Resi	GEN
912	Left	Bongaon	1908	Bari	28.56	Lt.Ismaile Ali	2	Open Land	OBC
913	Left	Bongaon	1908	Dall	20.50	Lt Sahabuddin	2	Comm + BW	GEN
914	Left	Bongaon	1921	Bari	25.32	Rosiraiddin Ahmed	2	Open Land + BW	OBC
915	Left	Bongaon	1921	Dall	23.32	Chafik Ali	2	Comm	OBC
916	Left	Bongaon				Syed Wakilur Rohman		Open Land + BW	GEN
917	Left	Bongaon				Sahjahan Ali		Resi	GEN
918	Left	Bongaon	1922	Bari	53.34	Lt. Nazir Ali	0	Open Land + BW	GEN
919	Left	Bongaon	1922	Dall	33.34	Lt. Sarfat Ali		Resi + BW	GEN
920	Left	Bongaon				Lt. Khalilur Rehman		Open Land	GEN
921	Left	Bongaon				Babi Hussain		Open Land + BW	OBC
922	Left	Bongaon	1923	Bari	16.23	Syed Mustakim Hoss	2	Comm	GEN
923	Left	Bongaon	1923	Daii	10.23	Samsul Haque	<u> </u>	Resi + BW	GEN
924	Left	Bongaon	1924	Bari	16.33	Lt. Nurul Hussain	- 8	Comm + BW	GEN
925	Left	Bongaon	1724	Dali	10.33	Aanuwar Hussain	U	Resi + Toilet	GEN





Sl. No.	Side	Name of village	Daag No.	Land use type	Affected Area (Sqm)	Name of Owner	Subordinate TH	Use	Social Category
926	Left	Bongaon				Samsul Huda		Open Land + BW	GEN
927	Left	Bongaon	674	Bari	15.42	Lt.Derajuddin		Comm	GEN
928	Left	Bongaon	0/4	Dall	15.42	Lt.Derajuddin	0	Open Land + BW	GEN
929	Left	Bongaon				Lt. Khalilur Reheman		Open Land	OBC
930	Left	Bongaon	1928	Ta-ba	32.94	Lt.Sorfat Ali	1	Comm	GEN
931	Left	Bongaon	1928	ra-ba	32.94	Labalu Hussain	1	Open Land + BW	GEN
932	Left	Bongaon	1929	Bari	15.63	Lt.Yusuf Ali	2	Resi Cum Comm	OBC
933	Left	Bongaon	1930	Bari	16.63	Sanujam Ali	2	Open Land	OBC
934	Left	Bongaon				Mofizul Hussain		Comm	OBC
935	Left	Bongaon	1931	Bari	31.91	Tutu Ali	2	Comm	OBC
936	Left	Bongaon				Lt.Mohiroddin Ahmed		Comm	OBC
937	Left	Bongaon	1932	Bha-bari	28.23	Lt.Babu Ali	6	Bathroom + BW	GEN
938	Left	Bongaon				Lt Rafiuddin Hussain		Comm	GEN
939	Left	Bongaon	1939	bari	62.55	Nur Hussian	2	Resi	GEN
940	Left	Bongaon				Samsul Ali		Comm	GEN
941	Left	Bongaon				Rafikul Hussain		Open Land	OBC
942	Left	Bongaon	1934	Bari	26.70	Lt Eajan Nisa	1	Open Land	GEN
943	Left	Bongaon				Md. Robiul Hussain		Open Land	OBC
944	Left	Bongaon	1935	BaRI	40.95	Anowar Haque	4	Open Land	GEN
945	Left	Bongaon				Ratul Ali		Open Land	GEN
946	Left	Bongaon	2017	Bari	50.53	Mubark Ali	3	Open Land + BW	GEN
947	Left	Bongaon				Lt Alaudddin Hussain		Open Land + BW	OBC
948	Left	Bongaon	2010	Dowi	40.41	Md Jamaluddin	2	Open Land + BW	OBC
949	Left	Bongaon	2018	Bari	49.41	Lt. Amiruddin Ali		Open Land + BW	OBC
950	Left	Bongaon				Lt Abull Hussain		Comm	GEN
951	Left	Bongaon	2019	Bari	114.50	Monuara Begum	0	Open Land	OBC
952	Left	Bongaon				Abdul Motin		Resi + BW	OBC
953	Left	Bongaon	2022	Dl l	60.04	Lt. Abdul Kahar	0	Comm + BW	OBC
954	Left	Bongaon	2023	Bha-ba	68.94	Bulumai Begam	0	Open Land + BW	GEN
955	Left	Bongaon				Inamul Hussain		Resi + BW	GEN
956	Left	Bongaon	2024	Ta-ba	62.52	Inamul Hussain	0	Open Land + BW	GEN
957	Left	Bongaon	2024	ra-ba	62.53	Inamul Hussain	0	Open Land + BW	GEN
958	Left	Bongaon				Hussain Ali		Open Land + BW	GEN





Sl. No.	Side	Name of village	Daag No.	Land use type	Affected Area (Sqm)	Name of Owner	Subordinate TH	Use	Social Category
959	Left	Bongaon				Rusna Begum		Open Land	GEN
960	Left	Bongaon	2025	Bari	285.81	Kamal Bora	0	Comm	GEN
961	Left	Bongaon	2023	Dall	203.01	Russia Husain	U	Open Land + BW	GEN
962	Left	Bongaon				Afatar Husain		Open Land	GEN
963	Left	Bongaon	93	Da-Sa	130.73	Sri Debananda Tamuli, S/O Lt. Konram Tamuli	5	Open Land	ОВС
964	Left	Bongaon	705	Da-Al	175.45	Sri Manik Ch. Sharma, S/O Lt. Rataneshwar Sharma,	3	Open Land	GEN
965	Left	Bongaon	583	Da-Al	286.98	Sri Atul Bora, S/O Lt. Bhim Bora,	2	Open Land	GEN
966	Left	Bongaon	584	Da-Al	73.36	Sri Guperam Phukon, S/O Lt. Malbhog Phukon.	0	Open Land	OBC
967	Left	Bongaon	15	Та-Ва	135.37	Smt. Ranu Bora, W/O Babul Bora,	6	Open Land	GEN
968	Left	Bongaon	16	Fong	140.47	Sri Bitul Gogoi, S/O Banudhar Gogoi,	2	Open Land	OBC
969	Left	Bongaon	591	Da-Al	272.49	Sri Moina Chandra Sharma, S/O Lt. Rotaneswar Sharma,	1	Open Land	OBC
970	Left	Bongaon	590	Da-Al	280.61	Sri Saneram Dutta, S/O Lt. Chandrakanta,	1	Open Land	GEN
971	Left	Bongaon	597	Da-Al	518.78	Smt. Probha Goswami, W/O Lt. Photik Goswami.	3	Open Land	ОВС
972	Left	Bongaon	604	Da-Al	1165.01	Sri Gonesh Sharma, S/O Lt. Hiraswar Sharma.	0	Open Land	GEN
973	Left	Bongaon	NO Daag NO	NA	87.36	-	NA	Open Land	-
974	Left	Bongaon	621	NA	50.72	-	NA	Open Land	-
975	Left	Bongaon	625	Bari	639.16	Sri Hore Moni Tanti, S/O Lt. Bhabakanta Tanti,	6	Open Land	OBC
976	Left	Bongaon	2268	Da-al	296.42	Padmeshwar Dutta, S/O Lt. Purna Dutta	0	Open Land	GEN
977	Left	Bongaon	2130	NA	73.63	-	NA	Open Land	-





Sl. No.	Side	Name of village	Daag No.	Land use type	Affected Area (Sqm)	Name of Owner	Subordinate TH	Use	Social Category
978	Left	Bongaon	2128	Bha-Ba	82.77	Pradip Ch. Goswami, S/O Lt. Bokuntha Nath Goswami.	0	Open Land	OBC
979	Left	Bongaon	1557	Та-Ва	92.11	Kacharihat Sonaton Dharma Mondir.	0	Open Land	-
980	Left	Bongaon	1560	Bari	363.08	Smt. Aite Koibata, W/O Lt. Paniram Koibata,	2	Open Land	ST
981	Left	Bongaon	1570	Bha-Ba	462.76	Sri Manik Ch. Sharma, S/O Lt. Rotaneshwar Sharma,	3	Open Land	GEN
982	Left	Bongaon	NO Daag NO	NA	42.66	-	NA	Open Land	-
983	Left	Bongaon	NO Daag NO	NA	20.11	-	NA	Open Land	-
984	Left	Bongaon	1574	Та-Ва	247.24	Horendra Kumar Sharma, S/O Lt. Jugdau Sharma,	1	Open Land	GEN
985	Left	Bongaon	NO Daag NO	NA	85.57	-	NA	Open Land	-
986	Left	Bongaon	1662	Та-Ва	65.27	Atul Dutta. S/O Lt. Baluram.	0	Open Land	GEN
987	Left	Bongaon	1623	Bari	117.39	Sri Khatakheswar Bharali, S/O Lt. Khogeswar Bharali,	3	Open Land	ST
988	Left	Bongaon	1628	Da-Sa	264.13	Sri Atul Dutta, S/O Lt. Boluram Dutta.	0	Open Land	GEN
989	Left	Bongaon	1629	Da-Sa	321.50	Sri Khatakheswar Bharali, S/O Lt. Khogeswar Bharali,	3	Open Land	GEN
990	Left	Bongaon	1632	Bari	187.77	M. Rofe, S/O Lt. Mohmad Soke,	2	Open Land	OBC
991	Left	Bongaon	1634	Та-Ва	239.95	Smt. Patale Keot, S/O Lt. Punaram Keot,	4	Open Land	GEN
992	Left	Bongaon	1899	Da-Sa	37.18	Jafir Hussain, S/O Lt. Mohmad Kajim	0	Open Land	ST
993	Left	Bongaon	1925	Bari	19.16	Sikh Rafikuddin , S/O Bapkanuddin.	0	Open Land	GEN
994	Left	Bongaon	1926	Bari	12.57	Sikh Eishak Ali, S/O Lt. Basariatuddin Ali	1	Open Land	GEN
995	Left	Bongaon	NO Daag NO	NA	23.55	-	NA	Open Land	-



Sl. No.	Side	Name of village	Daag No.	Land use type	Affected Area (Sqm)	Name of Owner	Subordinate TH	Use	Social Category
996	Left	Bongaon	2029	Bari	100.90	Kamroj Jamal, S/O Bokhta Jamal,	1	Open Land	OBC
997	Left	Bongaon	2030	Bari	115.34	Firju Jamal, S/O Lt. Mahmad Hussain.	1	Open Land	GEN
998	Left	Bongaon	2038	Bha-Ba	403.74	Smt. Abada Khatun, C/O Airon Nisa,	1	Open Land	GEN
999	Left	Bongaon	NO Daag NO	NA	63.79	-	NA	Open Land	-
1000	Left	Bongaon	220	NA	7.86	-	NA	Open Land	-
1001	Right	Sinatoli	222	Sesuk	129.34	Profulla Saikia	3	Resi Cum Comm + BW	OBC
1002	Right	Sinatoli				Nitul Saikia		Comm	GEN
1003	Right	Sinatoli				Lt.Mukuta Bordoloi		Comm	GEN
1004	Right	Sinatoli	226	Bari	414.42	Sishoram Hazarika	0	Comm	GEN
1005	Right	Sinatoli	220	Dall	414.42	Jogen Hazarika	U	Comm	GEN
1006	Right	Sinatoli				Jugal Bordoloi		Comm Shed + BW	GEN
1007	Right	Sinatoli	No dag no.	NA	209.53	Duduram Rajbongshi	NA	Comm + BW	OBC
1008	Right	Sinatoli	No dag ilo.	NA	209.55	Nikunja Devi	IVA	Resi + BW	GEN
1009	Right	Sinatoli	230	Sha	205.76	Dipak Bordoloi	0	Comm + Pond + BW	GEN
1010	Right	Sinatoli	230	Sila	205.76	Ponaram Saikia	U	Resi Cum Comm + BW	OBC
1011	Right	Sinatoli	261	NA	36.18	Durgeswar Bora	NA	Open Land + BW	OBC
1012	Right	Sinatoli	263	NA	77.03	Rubul Saikia Punashar Saikia	NA	Comm	OBC
1013	Right	Sinatoli	264	Ta-ba	133.75	Syes Mukibur Hussain	0	Resi Cum Comm + BW	GEN
1014	Right	Sinatoli				Bijoya Saikia		Resi Cum Comm	GEN
1015	Right	Sinatoli	286	bari	139.70	Syed Ashadullah	7	Resi + BW	GEN
1016	Right	Sinatoli]			Gokol Borah	1	Comm + BW	GEN
1017	Right	Sinatoli	287	Fong	60.97	Lt. Aman Rahman	1	Comm + BW	GEN
1018	Right	Sinatoli	692	Da-al	132.77	Saroj Sarmah	0	Open Land + BW	GEN
1019	Right	Sinatoli	314	Da-al	553.43	Minoti Devi	0	Temple + BW	OBC





Sl. No.	Side	Name of village	Daag No.	Land use type	Affected Area (Sqm)	Name of Owner	Subordinate TH	Use	Social Category
1020	Right	Sinatoli				Anowar Hussain		Open Land + BW	GEN
1021	Right	Sinatoli				Forid Ali		Comm + BW	GEN
1022	Right	Sinatoli				Momina Baegum		Comm + BW	GEN
1023	Right	Sinatoli				Amirul Islam, Nazirul Houk		Open Land + BW	GEN
1024	Right	Sinatoli				Rejina Begum		Comm	GEN
1025	Right	Sinatoli				Marjina Begum		Open Land	GEN
1026	Right	Sinatoli	701	Da-al	56.90	Asif Iquebal Ali	8	Comm + BW	GEN
1027	Right	Sinatoli	701	Da-ai	30.90	Marjina Begum	0	Open Land + BW + Wt	OBC
1028	Right	Sinatoli				Mina Begum		Resi	OBC
1029	Right	Sinatoli	705	Da-al	48.85	Dilobar Rahman	3	Open Land + BW	GEN
1030	Right	Sinatoli	706	Do al	42.40	Rafiul Hussain	0	Open Land + BW	GEN
1031	Right	Sinatoli	706	Da-al	42.40	Amir Ali	0	Open Land + BW	GEN
1032	Right	Sinatoli				Manjur Ali		Open Land + BW	OBC
1033	Right	Sinatoli	904	Da-al	35.84	Hemid Ali	2	Resi	GEN
1034	Right	Sinatoli	904	Da-ai	33.04	Isha Begum		Open Land + BW	GEN
1035	Right	Sinatoli				Chirajul Hussain		Resi	GEN
1036	Right	Sinatoli	905	Da-al	20.5011	Rofikul Hussain	1	Comm	OBC
1037	Right	Sinatoli	905	Da-ai	20.5011	Rofikul Hussain	1	Comm	OBC
1038	Right	Sinatoli	221	Da-Al	37.64	Bhodeswar Phukon, S/O Lt. Holiram Phukon	3	Open Land	GEN
1039	Right	Sinatoli	262	NA	83.36	-	NA	Open Land	-
1040	Right	Sinatoli	288	Da-Al	51.14	Sri Utpal Sharma, S/O Lt. Padmakanta Sharma,	1	Open Land	GEN
1041	Right	Sinatoli	289	Fong	44.72	Smt. Kusum Devi, W/O Padmakanta	0	Open Land	GEN
1042	Right	Sinatoli	NO Daag NO	NA	4.56	-	NA	Open Land	-
1043	Right	Sinatoli	695	Bari	128.98	Sri Jiten Saikia, S/O Lt. Rongai Saikia.	0	Open Land	OBC
1044	Right	Sinatoli	696	Ba-Al	135.36	Sri Jiten Saikia, S/O Lt. Rongai Saikia.	0	Open Land	OBC





Sl. No.	Side	Name of village	Daag No.	Land use type	Affected Area (Sqm)	Name of Owner	Subordinate TH	Use	Social Category
1045	Right	Sinatoli	700	Da-Al	105.16	Sri Moina Saikia, S/O Lt. Kukeshwar Saikia	12	Open Land	OBC
1046	Right	Sinatoli	906	Da-Al	6.28	Sri Hondheram Saikia, S/O Lt. Patua Saikia	0	Open Land	OBC
1047	Right	Kacharihat	2	Ba-Al	96.92	Jorjina Begum	2	Open Land + BW	GEN
1048 1049	Right Right	Kacharihat KACHARIHAT	350	Ta-ba	63.61	Rakib Shah Rakib Shah	- 0	Comm Comm	GEN GEN
1050	Right	Kacharihat	351	Bha-ba	100.76	Lt. Sehudur Rohman	0	Open Land	GEN
1051	Right	Kacharihat	355	Ta-ba	35.89	Asif Shah	5	Open Land + BW	GEN
1052	Right	KACHARIHAT	358	Ta-ba	44.62	Babu Hussain	2	Open Land + BW	GEN
1053	Right	KACHARIHAT				Lt Jamched Ali		Comm	GEN
1054	Right	KACHARIHAT	359	Ta-ba	61.87	Lt Jamshed Ali	4	Open Land	GEN
1055	Right	KACHARIHAT				Lt Amehed Ali		Open Land + BW	GEN
1056	Right	KACHARIHAT	360	Ta-ba	43.96	Kichamat Ali	5	Comm + BW	GEN
1057	Right	KACHARIHAT	552	Bari	54.87	Saleha Ahmed	0	Resi + BW	GEN
1058	Right	Kacharihat	553	Bari	36.80	Hayatun Misad	0	Open Land + BW	GEN
1059	Right	KACHARIHAT	555	Fong	66.52	Late Tamizuddin Ahmed	5	Comm + BW	GEN
1060	Right	Kacharihat	559	Bari	182.23	Rafil Ali	4	Comm + BW	GEN
1061	Right	Kacharihat	339	Dall	162.23	Imtiaz Ali	4	Comm + BW	GEN
1062	Right	Kacharihat	565	Eona	13.74	Lt Sultan Khan	2	Comm	GEN
1063	Right	Kacharihat	303	Fong	13.74	Lutfur Rohman		Open Land + BW	GEN
1064	Right	Kacharihat	566	Ta-ba	6.15	Taufique Ali	3	Open Land + BW	GEN
1065	Right	Kacharihat	567	Bari	147.31	Abdul Wajid	0	Open Land + BW	GEN
1066	Right	Kacharihat	580	Ta-ba	96.23	Julfik Ahmed	4	Resi Cum Comm + BW	GEN
1067	Right	Kacharihat				Sarafat Ali		Open Land + BW	GEN
1068	Right	Kacharihat	F01	D - A1	00.42	Yakat Ali	4	Open Land + BW	GEN
1069	Right	Kacharihat	581	Ba-Al	99.42	Mushique Ali	4	Open Land + BW	GEN
1070	Right	Kacharihat	584	Bari	87.56	Abdul Ali	10	Comm	GEN
1071	Right	Kacharihat				Zakir Hussain		Shed + BW	GEN
1072	Right	Kacharihat	587	Da-al	477.62	Chariful Haque	12	Resi Cum Comm + BW	GEN
1073	Right	Kacharihat				Md. Amirul Hussain		Open Land + BW	GEN





Sl. No.	Side	Name of village	Daag No.	Land use type	Affected Area (Sqm)	Name of Owner	Subordinate TH	Use	Social Category
1074	Right	Kacharihat	1505	Bha-ba	154.87	Wajul Haque	1	Resi Cum Comm + BW	GEN
1075	Right	Kacharihat	591	Bari	352.19	Jehiruddin Ahmed	2	Open Land + BW	GEN
1076	Right	Kacharihat	391	Dall	332.19	Lt.Tabizuddin Hazarika	2	Open Land + BW	GEN
1077	Right	Kacharihat	1402	Ba-Al	127.18	Lt Mukut Hussain	1	Comm + BW	GEN
1078	Right	KACHARIHAT				Lt. Khairuddin Ahmed		Resi + BW	GEN
1079	Right	KACHARIHAT	584	Bari	277.10	Rukeya Goney	8	Open Land + BW	GEN
1080	Right	KACHARIHAT				Rodiul Hussain		Comm + BW	GEN
1081	Right	KACHARIHAT				Lt. Aftab Sussain Bormulla		Open Land + BW	GEN
1082	Right	Kacharihat	593	Bari	170.97	Samsul Hussain Bormullah	4	Open Land + Dug Well + BW	GEN
1083	Right	KACHARIHAT	1526	Ta-ba	180.91	Lt. Altab Hussain Bormulla	0	Comm + BW	GEN
1084	Right	KACHARIHAT				Atanu Bora		Water Tank	GEN
1085	Right	KACHARIHAT	1421	Da-sa	174.44	Lt. Bohnur Hussain	3	Open Land + BW	GEN
1086	Right	Kacharihat	1421	Da-sa	1/4.44	Numal Bora	3	Open Land + BW	OBC
1087	Right	Kacharihat				Putul Hazarika		Open Land + BW	GEN
1088	Right	Kacharihat				Tilak Bora		Open Land + BW	GEN
1089	Right	Kacharihat	925	Bari	10.68	Gunia Bora	4	Open Land	GEN
1090	Right	Kacharihat				Robin Bora		Open Land + BW	OBC
1091	Right	Kacharihat	941	Fong	156.55	Lt. Nandeswar	0	Open Land + BW	GEN
1092	Right	Kacharihat	942	Bari	247.13	Nandeshwar Saikia	0	Open Land + BW	OBC
1093	Right	Kacharihat				Lt Bhula Deka		Open Land + BW	OBC
1094	Right	KACHARIHAT	964	Sesuk	127.08	Dandadhar Dhukan	0	Resi + BW	OBC
1095	Right	KACHARIHAT				Kumud Saikia		Comm	OBC
1096	Right	KACHARIHAT	3	Ba-Sa	28.53	Smt. Jozirna Begum, W/O Lt. Toyeb Ali,	2	Open Land	GEN
1097	Right	KACHARIHAT	4	Bari	48.81	Sri Anwar, S/O Mohmmad Hussain,	1	Open Land	OBC
1098	Right	KACHARIHAT	5	Та-Ва	71.12	Sri Keshab Chandra Gogoi, S/O Lt. Khogeshwar Gogoi.	0	Open Land	OBC
1099	Right	KACHARIHAT	7	Fong	39.53	M. Hismat Ali, S/O Lt. Serajuddin,	3	Open Land	GEN





Sl. No.	Side	Name of village	Daag No.	Land use type	Affected Area (Sqm)	Name of Owner	Subordinate TH	Use	Social Category
1100	Right	KACHARIHAT	8	Fong	17.67	Smt. Jozirna Begum, W/O Lt. Toyeb Ali,	2	Open Land	GEN
1101	Right	KACHARIHAT	347	Fong	90.73	Sheikh Tomizur Rahman, S/O Sheikh Smile	1	Open Land	OBC
1102	Right	KACHARIHAT	349	Bha-Ba	108.08	Sheikh Tomizur Rahman, S/O Sheikh Smile	0	Open Land	SC
1103	Right	KACHARIHAT	352	Та-Ва	67.18	Sri Hamid Sah, S/O Mohmmad,	3	Open Land	OBC
1104	Right	KACHARIHAT	356	Fong	38.07	Sri Mohmmad Saki, S/O Nur,	1	Open Land	GEN
1105	Right	KACHARIHAT	357	Fong	16.77	Sri Kaijuddin, S/O Ajimat.	2	Open Land	GEN
1106	Right	KACHARIHAT	361	Ba-Sa	201.45	Sri Sehidur Rahman, S/O Ajijur Rahman.	0	Open Land	OBC
1107	Right	KACHARIHAT	362	Bari	207.98	Sri Sehidur Rahman, S/O Ajijur Rahman.	0	Open Land	SC
1108	Right	KACHARIHAT	363	Da-Al	592.21	M. Manik Rahman, S/O Lt. Habibur Rahman	5	Open Land	GEN
1109	Right	KACHARIHAT	368	Та-Ва	107.69	Sri Bohnur Ali, S/O Hachmat Ali,	5	Open Land	GEN
1110	Right	KACHARIHAT	361	Ba-Sa	275.26	Sri Sehidur Rahman, S/O Ajijur Rahman.	0	Open Land	OBC
1111	Right	KACHARIHAT	560	Bari	53.21	Sri Mohmmad Jidaul Majid, S/O Mohmmad Abdul Majid.	0	Open Land	OBC
1112	Right	KACHARIHAT	561	Bari	60.31	M. Fosnur Ali, S/O M. Gulapuddin Ahmed.	0	Open Land	GEN
1113	Right	KACHARIHAT	562	Та-Ва	49.61	Sri M. Najiruddin Ahmed, S/O Lt. Mohmmad Ali,	1	Open Land	OBC
1114	Right	KACHARIHAT	564	Та-Ва	84.83	M. Najiruddin Ahmad, S/O Lt. Mohmmad Ali.	0	Open Land	GEN
1115	Right	KACHARIHAT	569	Da-Al	50.70	Sri Purnakanta Kalita, S/O Lt. Nalia Kalita.	0	Open Land	GEN
1116	Right	KACHARIHAT	582	Da-Sa	21.10	Sri Amnatuddin, S/O Lt. Mainur Bhala	1	Open Land	GEN
1117	Right	KACHARIHAT	583	Da-Sa	25.35	Sri Amnatuddin, S/O Lt. Mainur Bhala	1	Open Land	SC



Sl. No.	Side	Name of village	Daag No.	Land use type	Affected Area (Sqm)	Name of Owner	Subordinate TH	Use	Social Category
1118	Right	KACHARIHAT	585	Ва-Ва	48.05	Sri Mohmmad Amirul Hussain. S/O Lt. Azimuddin,	14	Open Land	OBC
1119	Right	KACHARIHAT	586	Da-Sa	166.24	M. Babul Hussain, S/O Lt. Azimuddin,	8	Open Land	OBC
1120	Right	KACHARIHAT	1525	Da-Sa	127.74	M. Jumaruddin Ahmed, S/O Lt. Ajimuddin.	0	Open Land	GEN
1121	Right	KACHARIHAT	635	Ba-Al	46.63	Sri M. Jalalur Rahman, S/O Lt. Khairur Rahman,	1	Open Land	GEN
1122	Right	KACHARIHAT	1523	Da-Al	75.65	Sri Vodrokanta Sharma Bordoloi, S/O Lt. Harakanta.	0	Open Land	ОВС
1123	Right	KACHARIHAT	1511	Ba-Al	41.55	Sri Nilutpal Mahanta, S/O Sri Kamalakanta Mahanta.	0	Open Land	GEN
1124	Right	KACHARIHAT	912	Da-Sa	175.10	M. Anwar Hussain, S/O Lt. Abdur Rohman,	1	Open Land	GEN
1125	Right	KACHARIHAT	1527	Bari	49.32	M. Abdul Sobhan, S/O Lt. Rukub Ali.	0	Open Land	ОВС
1126	Right	KACHARIHAT	952	Ba-Al	39.91	Smt. Tekeli Chutiani, W/O Lt. Goluwa Chutia,	1	Open Land	GEN
1127	Right	KACHARIHAT	965	Bari	85.03	Sri Jayanti Chutia, S/O Lt. Sovaram Chutia	0	Open Land	ОВС
1128	Left	Koboru gaon	1684	Da-sa	1138.03	Lt. Kishore Shah	4	Open Land + BW	GEN
1129	Left	Koboru gaon				Asrafum Ahamed		Comm + BW	GEN
1130	Left	Koboru gaon	1683	Bha-bari	410.15	Gijachuddin Ahmed	0	Resi Cum Comm + Cowshed	GEN
1131	Left	Koboru gaon				Rafiqul Hussain		Comm	GEN
1132	Left	Koboru gaon	1995	Fong	250.77	Mahachen Ali	0	Comm + Store Room	GEN
1133	Left	Koboru gaon	1996	Bari	260.98	Lt. Abdul Ali	6	Resi	GEN
1134	Left	Koboru gaon	1990	Dall		Lt. Abdul Ali		Resi Cum Comm	GEN
1135	Left	Koboru gaon	126	Fong	152.19	Md.Arif Hussain	3	Open Land + BW	GEN
1136	Left	Koboru gaon	1997	Bari	76.58	Anuwar Hussain	0	Comm + BW	GEN
1137	Left	Koboru gaon	1777	Dari	7 0.50	Anuwar Hussain		Comm	GEN



Sl. No.	Side	Name of village	Daag No.	Land use type	Affected Area (Sqm)	Name of Owner	Subordinate TH	Use	Social Category
1138	Left	Koboru gaon				Syed Somsay Alam		Resi Cum Comm + BW	GEN
1139	Left	Kabora Gaon				Govt.		Comm	ST
1140	Left	Khiyale khati				Govt.		Comm	ST
1141	Left	Koboru gaon	1682	1st Class RESI	146.68	Sri Hemid Sah. S/O Lt. Mohomad Sah,	1	Open Land	OBC
1142	Left	Koboru gaon	1897	Da-Sa	646.36	M. Sadik Sah, S/O Lt. Keisar Sah	4	Open Land	GEN
1143	Left	Koboru gaon	1962	Da-Sa	212.54	M. Sadik Sah, S/O Lt. Keisar Sah	4	Open Land	GEN
1144	Left	Koboru gaon	1963	Bari	12.30	Sri Najir Ali, S/O Sri Borkot Ali,	2	Open Land	GEN
1145	Left	Koboru gaon	1964	Bha-Ba	22.00	Sri Najir Ali, S/O Sri Borkot Ali,	2	Open Land	GEN
1146	Left	Koboru gaon	2119	Bari	88.72	Miss Rukia Begum, S/O Lt. Nijamuddin,	2	Open Land	OBC
1147	Left	Koboru gaon	128	Bari	157.04	Sri Arun Chandra Saikia, S/O Sri Moheswar	0	Open Land	OBC
1148	Left	Koboru gaon	NO Daag NO	NA	64.61	-	NA	Open Land	-
1149	Left	Koboru gaon	1992	2nd Class Resi	99.85	Sri Dharmaprasad Saikia, S/O Lt. Tangkeshwar Saikia	0	Open Land	OBC
1150	Left	Khiyale khati	1193	Ta-ba	76.6436	Soyeda Afifa Begam	1	Comm	GEN
1151	Left	Khiyale khati	1193	I a-Da	70.0430	Soyeda Afifa Begam	1	Comm	GEN
1152	Left	Khiyale khati]			Govt.		Comm	OBC
1153	Left	Khiyale khati]			Govt.		Comm	OBC
1154	Left	Khiyale khati]			Lt Abul Hussain		Comm	GEN
1155	Left	Khiyale khati	1195	Fong	111.02	Lt Abul Hussain	3	Comm	OBC
1156	Left	Khiyale khati		i ong	111.02	Lt Abul Hussain		Comm	GEN
1157	Left	Khiyale khati	1			Lt Abul Hussain		Comm	GEN
1158	Left	Khiyale khati]			Lt.Abdul Hussain		Comm	GEN
1159	Left	Khiyale khati				Lt Abul Hussain		Comm	GEN
1160	Left	Khiyale khati	1199	Da-al	105.54	Kamalur Rahman	4	Comm + BW	GEN





Sl. No.	Side	Name of village	Daag No.	Land use type	Affected Area (Sqm)	Name of Owner	Subordinate TH	Use	Social Category
1161	Left	Khiyale khati				Mizjur Rahman		Open Land	GEN
1162	Left	Khiyale khati				Rakib Shah		Open Land + BW	GEN
1163	Left	Khiyale khati	1201	Da-al	461.44	Rekibuddin Ahmed	1	Open Land + BW	GEN
1164	Left	Khiyale khati				Rekib Ahmed		Open Land + BW	GEN
1165	Left	Khiyale khati				Firdus Ali		Open Land + BW	GEN
1166	Left	Khiyale khati				Mukidul Hussain		Open Land + BW	GEN
1167	Left	Khiyale khati	1206	Bari	394.61	Syed Wakidul Hussain	0	Open Land + BW	GEN
1168	Left	Khiyale khati				Lt.Soriful Hussain		Resi Cum Comm + BW	GEN
1169	Left	Khiyale khati	1210	Bha-ba	218.15	Lt.Hafizul Hussain	2	Resi Cum Comm + BW	GEN
1170	Left	Khiyale khati				Naziruddin Ahmed		Open Land + BW	GEN
1171	Left	Khiyale khati	1217	Da-al	326.19	Naziruddin Ahmed	2	Open Land + BW	GEN
1172	Left	Khiyale khati				Naziruddin Ahmed		Comm	GEN
1173	Left	Khiyale khati	1218	Bari	131.70	Chajahan Ali	4	Comm	GEN
1174	Left	Khiyale khati	1210	Dari	131.70	Shajahan Ali Ahmed	4	Open Land + BW	OBC
1175	Left	Khiyale khati	1220	Bari	242.55	Sahjahan Ali Ahmed	5	Open Land + BW	GEN
1176	Left	Khiyale khati	1220	Dari	242.55	Md. Abid Ali	3	Open Land	GEN
1177	Left	Khiyale khati				Lt. Tamizuddin Ahmed		Open Land + BW	GEN
1178	Left	Khiyale khati	1223	Bari	247.11	Lt. Tamizuddin Ahmed	4	Open Land + BW	GEN
1179	Left	Khiyale khati				Lt. Tamizuddin Ahmed		Comm + BW	GEN
1180	Left	Khiyale khati	1222	Bari	172.99	Lt. Samsher Ali	9	Comm + BW	GEN
1181	Left	Khiyale khati	1363	Bari	433.78	Samsher Ali And Brothers	2	Comm + BW	GEN
1182	Left	Khiyale khati	1364	Bari	408.12	Lt Abdul Ali	0	Comm + BW	GEN
1183	Left	Khiyale khati	1367	Bari	195.15	Aftab Ali And Brother	0	Open Land + BW	GEN
1184	Left	Khiyale khati	1375	Ba-Al	141.05	Amanuddin Ali	4	Comm	OBC
1185	Left	Khiyale khati	1536	Fong	104.27	Safique Ali	5	Resi Cum Comm + BW	GEN
1186	Left	Khiyale khati				Lt.Joris Ali		Comm Shed + BW	GEN
1187	Left	Khiyale khati	1537	Bari	263.71	Dorsad Ali	3	Open Land + BW	GEN
1188	Left	Khiyale khati	1541	Da-al	102.40	Rodiul Hussain	0	Comm	OBC
1189	Left	Khiyale khati	1543	Da-al	342.68	Mohan Bora	5	Comm	OBC
1190	Left	Khiyale khati	1549	Da-al	1250.38	Aftabur Rahman	2	Open Land + BW	GEN





Sl. No.	Side	Name of village	Daag No.	Land use type	Affected Area (Sqm)	Name of Owner	Subordinate TH	Use	Social Category
1191	Left	Khiyale khati	1208	Та-Ва	306.34	Syed Abdul Waris	2	Resi	GEN
1192	Left	Khiyale khati	1198	Da-Al	92.21	Sri Faizuddin, S/O Lt. Mohmad Fozil.	0	Open Land	OBC
1193	Left	Khiyale khati	1725	Bari	181.63	Mofirdusur Ali, S/O Moghani	0	Open Land	OBC
1194	Left	Khiyale khati	1202	Da-Al	148.00	Sri Faizuddin, S/O Lt. Mohmad Fozil.	2	Open Land	GEN
1195	Left	Khiyale khati	1219	Bari	176.80	Sri Fatei Mohmad, S/O Lt. Barpucha,	8	Open Land	GEN
1196	Left	Khiyale khati	1229	Da-Al	214.99	Sri Abdul Jalil, S/O Lt. Ushaf,	5	Open Land	GEN
1197	Left	Khiyale khati	1365	Та-Ва	189.10	Sri Tojmul Hussain, S/O Lt. Poruaj Ali.	0	Open Land	OBC
1198	Left	Khiyale khati	1366	Bari	224.41	Na	NA	Open Land	-
1199	Left	Khiyale khati	1370	Bari	226.75	Mrs. Rofika Begum, S/O Lt. Jolil Ahmed.	0	Open Land	OBC
1200	Left	Khiyale khati	1371	Та-Ва	474.69	Sri Fazuddin,	0	Open Land	OBC
1201	Left	Khiyale khati	1372	Ba-Sa	206.30	Sri Fazuddin,S/O Lt. Mohmad Fozil.	0	Open Land	GEN
1202	Left	Khiyale khati	1373	Ba-Sa	137.13	Mohmad Sulaman, S/O Lt. Mohmad Ali.	0	Open Land	GEN
1203	Left	Khiyale khati	1374	Da-Al	99.87	Sri Abidur Rahman, S/O Lt. Amir Hussain,	7	Open Land	OBC
1204	Left	Khiyale khati	1376	Ba-Sa	223.10	Sri Soriful Hussain, S/O Lt. Ali Hussain,	4	Open Land	GEN
1205	Left	Khiyale khati	1377	Da-Al	139.39	Sri Soriful Hussain, S/O Lt. Ali Hussain,	4	Open Land	GEN
1206	Left	Khiyale khati	1540	Bha-Ba	107.15	Sri Hemidur Rohman, S/O Lt. Mizazur,	5	Open Land	GEN
1207	Left	Khiyale khati	1542	Da-Al	103.49	Md. Abdul Majid, S/O Lt. Gulkhore	0	Open Land	OBC
1208	Left	Khiyale khati	1544	Da-Al	480.17	Sri Mahendra Nath Bora, S/O Lt. Durgeshwar Bora.	0	Open Land	GEN
1209	Right	Raidongia	1749	Da-sa	91.13	Lt. Maheshwar Saikia	1	Open Land + BW	OBC
1210	Right	Raidongia	1/47	Da-8a	91.13	Umakanta Bora	1	Comm + BW	OBC





Sl. No.	Side	Name of village	Daag No.	Land use type	Affected Area (Sqm)	Name of Owner	Subordinate TH	Use	Social Category
1211	Right	Raidongia	139	Eong	395.07	Chebanachandra Saikia	1	Open Land + BW	OBC
1212	Right	Raidongia	139	Fong	395.07	Chebanachandra Saikia	1	Comm	OBC
1213	Right	Raidongia				Thaneshwar Nath		Comm	OBC
1214	Right	Raidongia				Diganta Nath		Comm	OBC
1215	Right	Raidongia				Diganta Nath		Open Land + BW	OBC
1216	Right	Raidongia				Prabin Nath		Resi Cum Comm + BW	OBC
1217	Right	Raidongia	12	Fong	599.21	Lt. Guluchandra Nath	0	Open Land + BW	OBC
1218	Right	Raidongia				Ritamoni Nath		Open Land + BW	OBC
1219	Right	Raidongia				Ritamoni Nath		Resi + BW	OBC
1220	Right	Raidongia	1			Lt. Galok Nath]	Comm	OBC
1221	Right	Raidongia				Lt. Gulukchandra Nath		Comm	OBC
1222	Right	Raidongia				Dimbeshwar Nath		Comm + BW	OBC
1223	Right	Raidongia	15	D	541.85	Lt. Bhula Tamuly	1	Open Land + BW	OBC
1224	Right	Raidongia	15	Da-sa	541.85	Arunchandra Tamuli	1	Resi + Toilet + BW	OBC
1225	Right	Raidongia				Gopal Ch. Mahanta		Open Land + BW	GEN
1226	Right	Raidongia	26	Fong	224.25	Krishna Kanta Mahanta	3	Comm	GEN
1227	Right	Raidongia				Lt. Chandra Mahanta		Comm + BW	GEN
1228	Right	Raidongia	28	Ta-ba	134.68	Harendra Nath Bora	2	Open Land + BW	OBC
1229	Right	Raidongia	20	ra-ba	134.00	Mohen Bora	2	Comm	OBC
1230	Right	Raidongia	31	Fong	151.11	Lt. Tankeswar Saikia	0	Open Land + BW	OBC
1231	Right	Raidongia	35	Ta-ba	71.67	Lt. Plaruddin Ahmed	2	Comm	GEN
1232	Right	RAIDONGIA	37	Ta-ba	5.58	Ikram Hussain	1	Comm + BW	OBC
1233	Right	RAIDONGIA	38	Eona	40.69	Someser Ali	0	Comm + BW	OBC
1234	Right	RAIDONGIA	38	Fong	40.69	Papul Ali		Open Land + BW	GEN
1235	Right	RAIDONGIA	39	Ta-ba	43.07	Lt. Chahabuddin Ali	0	Comm	OBC
1236	Right	RAIDONGIA	39	ra-ba	43.07	Lt Chamebuddin Ali] 0	Open Land + BW	OBC
1237	Right	RAIDONGIA	40	Ta-ba	45.13	Bahid Ali	- 0	Open Land + BW	GEN
1238	Right	RAIDONGIA	40	ra-ba	45.13	Wazid Ali] ^U	Comm + BW	GEN
1239	Right	RAIDONGIA	41	Ta-ba	89.37	Lt.Abdul Washim	1	Comm + BW	OBC
1240	Right	RAIDONGIA	40	m - 1	F0.50	Md. Salauddin Ali	0	Open Land + BW	GEN
1241	Right	RAIDONGIA	42	Ta-ba	50.56	Lutafur Rahman	0	Comm	OBC
1242	Right	RAIDONGIA	43	Bari	278.01	At Aminul Hague	0	Comm + BW	GEN



Sl. No.	Side	Name of village	Daag No.	Land use type	Affected Area (Sqm)	Name of Owner	Subordinate TH	Use	Social Category
1243	Right	RAIDONGIA				Lt. Rob Ali		Open Land + BW	GEN
1244	Right	RAIDONGIA				Mira Begam		Open Land + BW	OBC
1245	Right	RAIDONGIA	45	Dani	239.49	Nachir Ali	2	Open Land + BW	GEN
1246	Right	RAIDONGIA	45	Bari	239.49	Mahmud Husain]	Comm + BW	GEN
1247	Right	RAIDONGIA				Mahmud Husain		Open Land + BW	GEN
1248	Right	RAIDONGIA				Lt-Majibuddin Hussaini		Comm + BW	GEN
1249	Right	RAIDONGIA				Lt-Subal Tanit		Comm + BW	OBC
1250	Right	RAIDONGIA	50	Ta-ba	510.58	Lt Jagali Tanti	1	Open Land + BW	OBC
1251	Right	RAIDONGIA				Kamal Tanti		Comm + BW	OBC
1252	Right	RAIDONGIA	52	Sa-tali	153.03	Pawan Bora	3	Comm	OBC
1253	Right	RAIDONGIA	65	1st Class Buss	105.63	Lt. Rosheswar Bora	0	Resi Cum Comm + BW	OBC
1254	Right	Raidongia				Prafulla Saikia		Comm	OBC
1255	Right	Raidongia				Dimbeswar Gogoi		Comm	OBC
1256	Right	Raidongia	66	Ba-Al	177.71	Prafulla Saikia	0	Comm	OBC
1257	Right	RAIDONGIA				Lt Hemakanta		Comm	OBC
1258	Right	RAIDONGIA				Kartik Saikia		Comm	OBC
1259	Right	Raidongia				Ghanakanta Tamuli		Open Land + BW	OBC
1260	Right	Raidongia	121	Bha-Ba	708.1728	Ghanakanta Tamuli	4	Comm + BW	OBC
1261	Right	Raidongia				Bhabesh Tamuli		Open Land + BW	OBC
1262	Right	Raidongia	1756	D - A1	22.0707	Hafijur Rahman	0	Comm + BW	GEN
1263	Right	Raidongia	1756	Da-Al	32.8797	Rejaia Begum	0	Comm	OBC
1264	Right	RAIDONGIA	140	Bari	35.08	Sri Lohit Ch. Saikia, S/O Lt. Jogora Saikia	1	Open Land	OBC
1265	Right	RAIDONGIA	3	Da-Sa	622.33	Sri Gombhiram Saikia, S/O Lt. Amburam Saikia,	1	Open Land	OBC
1266	Right	RAIDONGIA	7	Ba-Sa	492.87	Smt. Dulumoni Saikia, W/O Lt. Dinesh Saikia	1	Open Land	OBC
1267	Right	RAIDONGIA	136	Fong	130.16	Smt. Dulumoni Saikia, W/O Lt. Dinesh Saikia,	1	Open Land	OBC
1268	Right	RAIDONGIA	9	Та-Ва	328.30	Sri Khogeshwar Saikia, S/O Lt. Kekhoram,	2	Open Land	OBC





Sl. No.	Side	Name of village	Daag No.	Land use type	Affected Area (Sqm)	Name of Owner	Subordinate TH	Use	Social Category
1269	Right	RAIDONGIA	10	Та-Ва	206.11	Sri Thanuram Katoni, S/O Lt. Mohai Katoni	0	Open Land	SC
1270	Right	RAIDONGIA	27	Bha-Ba	85.31	Sri Tarun Mahanta, S/O Lt. Bodhinath,	2	Open Land	SC
1271	Right	RAIDONGIA	29	Sesuk	155.51	Sri Podmeshwar Saikia, S/O Lt. Numal Ch. Saikia,	1	Open Land	GEN
1272	Right	RAIDONGIA	51	Bari	36.95	Sri Khogeswar Bora, S/O Sorupananda Bora.	0	Open Land	GEN
1273	Right	RAIDONGIA	55	Bari	97.73	Durnakanta Dutta, S/O Durga.	0	Open Land	GEN
1274	Left	Bamun Gaon 2nd part	1108	Da-al	123.60	Damborudhar Gogoi	0	Open Land + BW	OBC
1275	Left	Bamun Gaon 2nd part	1025	Da-al	851.05	Bhula Ali	3	Comm	OBC
1276	Left	Bamun Gaon 2nd part	1025	Da-ai	051.05	Lt Bhaula Ali	3	Open Land	GEN
1277	Left	Bamun Gaon 2nd part	1021	Davi	106.00	Ruplekha Bora	0	Open Land + Pond	OBC
1278	Left	Bamun Gaon 2nd part	1021	Bari	186.99	Ruplekha Bora	0	Comm	OBC
1279	Left	Bamun Gaon 2nd part	1020	Da-al	284.31	Lt. Rosheswar Saikia	11	Open Land + BW	OBC
1280	Left	Bamun Gaon 2nd part	1015	Da-al	269.97	Montu Das	12	Open Land + BW	OBC
1281	Left	Bamun Gaon 2nd part				Pratap Saikia		Comm	OBC
1282	Left	Bamun Gaon 2nd part	1013	Da-al	1070.63	Pratap Saikia	8	Open Land + BW	OBC
1283	Left	Bamun Gaon 2nd part				Madhusmita Saikia		Comm + Godown + Store Room	OBC
1284	Left	Bamun Gaon 2nd part	1012	Da-al	174.22	Siba Saikia	- 6	Comm + BW	OBC
1285	Left	Bamun Gaon 2nd part	1012	Da-al	1/4.22	Maheshwar Saikia	0	Open Land + BW	OBC





Sl. No.	Side	Name of village	Daag No.	Land use type	Affected Area (Sqm)	Name of Owner	Subordinate TH	Use	Social Category
1286	Left	Bamun Gaon 2nd part				Simonto Kumar Nath		Open Land + BW	OBC
1287	Left	Bamun Gaon 2nd part	1003	Ba-sa	510.91	Simonto Kumar Nath	0	Comm	OBC
1288	Left	Bamun Gaon 2nd part	1003	Da-Sa	310.91	Dip Saikia	U	Open Land + BW	ОВС
1289	Left	Bamun Gaon 2nd part				Moniram Saikia		Comm	OBC
1290	Left	Bamun Gaon 2nd part	1004	Da-al	672.26	Dipti Dutta	0	Open Land + BW	OBC
1291	Left	Bamun Gaon 2nd part	1001	Da-al	857.97	Lt. Nirmal Nath	2	Comm	OBC
1292	Left	Bamun Gaon 2nd part	1001	Da-ai	857.97	Lt. Mohiz Ali	2	Comm	OBC
1293	Left	Bamun Gaon 2nd part				Lt. Chemiuddin Ahmed		Open Land + BW	GEN
1294	Left	Bamun Gaon 2nd part	995	Bari	185.27	Lt. Sahabuddin Ahmed	4	Comm	GEN
1295	Left	Bamun Gaon 2nd part				Lt. Sahabuddin Ahmed		Comm	GEN
1296	Left	Bamun Gaon 2nd part	007	ъ :	120.05	Lt. Nitya Saikia	0	Resi + BW	OBC
1297	Left	Bamun Gaon 2nd part	996	Bari	128.85	Lt. Monsar Ali	9	Comm + BW	GEN
1298	Left	Bamun Gaon 2nd part	1107	Da-Al	51.80	Miss Merija Begum, S/O Lt. Faizur Rahman	0	Open Land	GEN
1299	Left	Bamun Gaon 2nd part	1027	Da-Al	218.04	M. Mofizuddin Ahmed, S/O Lt. Faizuddin.	1	Open Land	OBC
1300	Left	Bamun Gaon 2nd part	1079	Da-Al	70.32	Sri Mukunda Deka, S/O Lt. Suranda Deka,	1	Open Land	ОВС
1301	Left	Bamun Gaon 2nd part	1017	Та-Ва	312.37	Mdhmmed Chafirat, S/O Lt. Piyar Sheikh.	2	Open Land	GEN
1302	Left	Bamun Gaon 2nd part	1016	Та-Ва	288.87	Smt. Achiya Bibi, W/O Lt. Abdul	0	Open Land	OBC





Sl. No.	Side	Name of village	Daag No.	Land use type	Affected Area (Sqm)	Name of Owner	Subordinate TH	Use	Social Category
1303	Left	Bamun Gaon 2nd part	1007	Da-Al	440.10	Smt. Aijoni , W/O Sri Mumtaz Ali	3	Open Land	GEN
1304	Left	Bamun Gaon 2nd part	994	Bari	22.77	Sri Semirat, S/O Lt. Debabat,	1	Open Land	GEN
1305	Left	Bamun Gaon 1st part				Lt. Hareshwar Nath		Open Land + BW	OBC
1306	Left	Bamun Gaon 1st part	921	To be	248.04	Lt. Goldck Nath	1	Open Land	OBC
1307	Left	Bamun Gaon 1st part	921	Ta-ba	248.04	Nirmal Nath	1	Comm	OBC
1308	Left	Bamun Gaon 1st part				Lt. Guluck Nath		Open Land + BW	OBC
1309	Left	Bamun Gaon 1st part	920	Bari	346.43	Dhiren Saikia	3	Open Land + BW	OBC
1310	Left	Bamun Gaon 1st part	909	Da-ja	386.25	Jiban Tamuli	1	Open Land + BW	OBC
1311	Left	Bamun Gaon 1st part				Uttam Tamuli		Open Land + BW	OBC
1312	Left	Bamun Gaon 1st part	908	Da-ja	167.58	Lokeshwar Tamuli	0	Open Land	OBC
1313	Left	Bamun Gaon 1st part				Jaychandra Tamuly		Open Land	OBC
1314	Left	Bamun Gaon 1st part	902	Bari	258.49	Bhim Kanta Tamuli	0	Open Land + BW	OBC
1315	Left	Bamun Gaon 1st part	791	Bha-ba	568.46	Nandeshwar Bora	3	Resi + BW	GEN
1316	Left	Bamun Gaon 1st part	791	Dila-Da	300.40	Nandeshwar Bora	3	Comm	GEN
1317	Left	Bamun Gaon 1st part	1046	NA	214.29	Anil Saikia	NA	Open Land + BW	OBC
1318	Left	Bamun Gaon 1st part	1040	IVA		Ashim Kr. Saikia		Open Land + BW	OBC
1319	Left	Bamun Gaon 1st part	772	Ba-sa	365.88	Gautam Mahanta	2	Comm	OBC
1320	Left	Bamun Gaon 1st part	768	Ta-ba	240.30	Golap Saikia	0	Open Land + BW	OBC
1321	Left	Bamun Gaon 1st part	604	Bari	343.36	Lt. Chafirataddin Ahmed	0	Comm + BW	OBC
1322	Left	Bamun Gaon 1st part	004	Dall	343.30	Lt Safiruddin Ali	0	Open Land + BW	OBC
1323	Left	Bamun Gaon 1st part	598	Ta-ba	96.83	Md Jeshim Ahmed	3	Comm	GEN
1324	Left	Bamun Gaon 1st part	597	Ba-sa	250.63	Kacim Ali	0	Comm	GEN
1325	Left	Bamun Gaon 1st part	596	Ta-ba	287.44	Let Jehirun Nisa	2	Open Land + BW	GEN
1326	Left	Bamun Gaon 1st part	589	Ta-ba	132.63	Bahid Ali	0	Open Land + BW	GEN
1327	Left	Bamun Gaon 1st part				Bahid Ali		Comm	GEN
1328	Left	Bamun Gaon 1st part				Mauchumi Begum Lt Roshida Begum		Open Land + BW	GEN
1329	Left	Bamun Gaon 1st part	586	Bari	179.02	Let Putau Hussain	0	Open Land + BW	OBC
1330	Left	Bamun Gaon 1st part				Let Patau Hussain		Open Land + BW	OBC
1331	Left	Bamun Gaon 1st part				Lt. Potau Hussain		Open Land + BW	OBC
1332	Left	Bamun Gaon 1st part				Lt. Putao Hussain		Open Land + BW	OBC





Sl. No.	Side	Name of village	Daag No.	Land use type	Affected Area (Sqm)	Name of Owner	Subordinate TH	Use	Social Category
1333	Left	Bamun Gaon 1st part				Lt Putau Hussain	1	Open Land + BW	OBC
1334	Left	Bamun Gaon 1st part				Lt. Vula Ali		Open Land + BW	OBC
1335	Left	Bamun Gaon 1st part				Babu Ali		Comm + BW	OBC
1336	Left	Bamun Gaon 1st part	584	Ta-ba	376.41	Jamal Ali	0	Open Land + BW	GEN
1337	Left	Bamun Gaon 1st part				Lt. Putou Hussain		Open Land	OBC
1338	Left	Bamun Gaon 1st part				Manik Hussain		Open Land + BW	OBC
1339	Left	Bamun Gaon 1st part	910	Та-Ва	336.08	Sri Rupadhan Kuch, S/O Lt. Durga Kuch,	4	Open Land	OBC
1340	Left	Bamun Gaon 1st part	NO. DAG. NO.	NA	88.84	-	NA	Open Land	-
1341	Left	Bamun Gaon 1st part	NO. DAG. NO.	NA	165.35	-	NA	Open Land	-
1342	Left	Bamun Gaon 1st part	NO. DAG. NO.	NA	120.74	-	NA	Open Land	-
1343	Left	Bamun Gaon 1st part	903	Fong	43.53	Sri Aluk Saikia, S/O Lt. Konkeshwar Saikia	0	Open Land	OBC
1344	Left	Bamun Gaon 1st part	904	Bari	320.51	Sri Biren Saikia, S/O Lt. Thogiram,	2	Open Land	SC
1345	Left	Bamun Gaon 1st part	790	Da-Al	1191.21	Sri Sadananda Saikia, S/O Muhidhar Saikia,	1	Open Land	OBC
1346	Left	Bamun Gaon 1st part	783	Та-Ва	68.13	Sri Prafulla Chandra Rajkhowa, S/O Manik Rajkhowa.	0	Open Land	OBC
1347	Left	Bamun Gaon 1st part	778	Special Fong	181.01	Sri Padmeshwar Mahanta, S/O Lt. Rutneshwar Mahanta.	0	Open Land	ST
1348	Left	Bamun Gaon 1st part	774	Be-Thai	312.57	Sri Prafulla Tamuli, S/O,	1	Open Land	GEN
1349	Left	Bamun Gaon 1st part	771	Та-Ва	104.89	Sri Bhoriab Chandra Mahanta, S/O Lt. Debokanta Mahanta,	2	Open Land	GEN
1350	Left	Bamun Gaon 1st part	770	Та-Ва	104.23	Shri Bhairab Chandra Mahanta , (Father- Ndevakanta Mahanta)	3	Open Land	OBC
1351	Left	Bamun Gaon 1st part	609	Та-Ва	55.76	Sri Gulap Saikia, S/O Lt. Thireshwar Saikia,	0	Open Land	GEN





Sl. No.	Side	Name of village	Daag No.	Land use type	Affected Area (Sqm)	Name of Owner	Subordinate TH	Use	Social Category
1352	Left	Bamun Gaon 1st part	769	Та-Ва	173.12	Sri Tanuj Kumar Mahanta, S/O Nutsbananda,	1	Open Land	OBC
1353	Left	Bamun Gaon 1st part	608	Та-Ва	131.26	Sri Diganta Boruah, S/O Makhon Boruah,	1	Open Land	ОВС
1354	Left	Bamun Gaon 1st part	1078	Та-Ва	173.12	Sri Tanuj Kumar Mahanta, S/O Nutsbananda,	0	Open Land	GEN
1355	Left	Bamun Gaon 1st part	607	Та-Ва	187.84	Sri Khogen Bora, S/O Lt. Jaduram Bora,	1	Open Land	GEN
1356	Left	Bamun Gaon 1st part	606	Ba-Sa	238.35	Sheikh Maziruddin, S/O Lt. Serajat	2	Open Land	ОВС
1357	Left	Bamun Gaon 1st part	590	Та-Ва	196.14	Sri Sheikh Wahid Ali, S/O Lt. Majid Ali.	0	Open Land	GEN
1358	Left	Bamun Gaon 1st part	585	Bari	190.83	Sri Abul Ali, S/O Lt. Bhola Ali,	4	Open Land	OBC
1359	Left	Namsonia	113	Ta-ba	402.01	Nogendra Nath Borua	3	Open Land + BW	OBC
1360	Left	Namsonia	216	Da-al	102.03	Sarala Rajkhowa	1	Comm + BW	OBC
1361	Left	NAMSONIA	350	Da-al	156.24	Ranikit Bora	3	Comm	OBC
1362	Left	NAMSONIA	477	Da-al	66.05	Hamid Ali	0	Open Land + BW	GEN
1363	Left	NAMSONIA				Ratul Bora		Comm	OBC
1364	Left	NAMSONIA	478	Da-al	136.45	Robin Gogoi	3	Comm	OBC
1365	Left	NAMSONIA				Naren Tamuly		Comm	OBC
1366	Left	NAMSONIA	38	Та-Ва	223.05	Sri Purnananda Bora, S/0 Lt. Kewal,	2	Open Land	GEN
1367	Left	NAMSONIA	103	Fong	84.90	No Record	-	Open Land	-
1368	Left	NAMSONIA	104	Bari	122.09	Sri Purnananda Bora, S/0 Lt. Kewal,	2	Open Land	GEN
1369	Left	NAMSONIA	105	Bari	269.34	Sri Purnananda Bora, S/0 Lt. Kewal,	2	Open Land	GEN
1370	Left	NAMSONIA	108	Da-Al	125.42	Sri Purnananda Bora, S/0 Lt. Kewal,	2	Open Land	GEN
1371	Left	NAMSONIA	109	Fong	207.74	Sri Purnananda Bora, S/0 Lt. Kewal,	2	Open Land	GEN
1372	Left	NAMSONIA	114	Da-Sa	222.69	Sri Nagen Boruah, S/O Lt. Horumoina	3	Open Land	OBC





Sl. No.	Side	Name of village	Daag No.	Land use type	Affected Area (Sqm)	Name of Owner	Subordinate TH	Use	Social Category
1373	Left	NAMSONIA	115	Та-Ва	491.71	Sri Kamal Rahman, S/O Mizazur,	3	Open Land	GEN
1374	Left	NAMSONIA	116	Fong	110.60	Sri Mohiram Boruah, S/O Lt. Puwal.	0	Open Land	OBC
1375	Left	NAMSONIA	215	Da-Sa	113.91	Sri Mohiram Boruah, S/O Lt. Puwal.	0	Open Land	OBC
1376	Left	NAMSONIA	217	Da-Al	289.44	Sri Purnananda Bora, S/O Lt. Kewal,	2	Open Land	GEN
1377	Left	NAMSONIA	476	Be-Thai	123.60	Sri Amrit Bora, S/O Lt. Pradip Bora	0	Open Land	GEN
1378	Left	NAMSONIA	NO Daag NO	NA	86.89	-	NA	Open Land	-
1379	Left	NAMSONIA	579	Da-Al	137.84	Smt. Puneshwari Saikia, W/O Lt. Mahandra	3	Open Land	ОВС
1380	Left	NAMSONIA	576	Da-Al	130.99	Sri Kartik Saikia, S/O Lt. Bapu.	0	Open Land	OBC
1381	Left	NAMSONIA	642	Та-Ва	90.45	Sri Beauti Saikia. S/O Lt. Mahan Saikia,	9	Open Land	OBC
1382	Left	NAMSONIA	674	Da-Al	187.87	Sri Dijen Saikia, S/O Lt. Mahendra Nath.	0	Open Land	OBC
1383	Left	NAMSONIA	643	Da-Al	25.50	Sri Tarun Saikia, S/O Sri Atul Saikia	0	Open Land	GEN
1384	Left	NAMSONIA	NO Daag NO	NA	354.36	-	NA	Open Land	-
1385	Left	NAMSONIA	644	Be-Thai	202.81	Sri Fulen Saikia, S/O Lt. Mahendra Nath Saikia.	0	Open Land	ОВС
1386	Right	Gohain gaon	2	Da-sa	199.59	Lt. Hemokanta Saikia	6	Comm	OBC
1387	Right	Gohain gaon				Kartik Bora		Comm	OBC
1388	Right	Gohain gaon				Jiba Bora		Comm	OBC
1389	Right	Gohain gaon				Jiba Bora] [Comm	OBC
1390	Right	Gohain gaon	3	Da-al	441.39	Lt. Hemokanta Saikia	4	Comm	OBC
1391	Right	Gohain gaon				Lt. Hemokantasaikia		Comm	OBC
1392	Right	Gohain gaon				Pulin Saikia] [Comm	OBC
1393	Right	Gohain gaon				Lt. Hemokant Saikia		Comm	OBC





Sl. No.	Side	Name of village	Daag No.	Land use type	Affected Area (Sqm)	Name of Owner	Subordinate TH	Use	Social Category
1394	Right	Gohain gaon	1			Lt. Hemokant Saikia		Comm	OBC
1395	Right	Gohain gaon	1			Jiba Bora		Comm	OBC
1396	Right	Gohain gaon				Pulin Saikia		Comm	OBC
1397	Right	Gohain gaon				Poline Saikia		Comm	ST
1398	Right	Gohain gaon				Pulin Saikia		Comm + BW	OBC
1399	Right	GOHAIN GAON	6	Da-sa	112.48	Lt. Curna Kanta Saikia	0	Comm	OBC
1400	Right	GOHAIN GAON	-	D. al	100 171	Debojit Bora	0	Comm	OBC
1401	Right	GOHAIN GAON	- 5	Da-al	100.171	Govt.	0	Comm	SC
1402	Left	GOHAIN GAON	948	Da-al	449.33	Khogen Bona	0	Open Land	OBC
1403	Left	GOHAIN GAON				Tarun Saikia		Comm	GEN
1404	Left	GOHAIN GAON	45	NA	158.13	Tarun Saikia	NA NA	Comm	OBC
1405	Left	GOHAIN GAON	45	INA	156.15	Tarun Saikia	INA	Comm	OBC
1406	Left	GOHAIN GAON				Tarun Saikia		Comm	OBC
1407	Left	Gohain Gaon				Lt. Bashirutddin Ahmed		Comm	OBC
1408	Left	Gohain Gaon				Lt. Tanuj Saikia		Comm	OBC
1409	Left	Gohain Gaon				Lt. Bashirutddin Ahmed		Comm	OBC
1410	Left	Gohain Gaon				Lt.Bashiratddin Ahmed		Comm	GEN
1411	Left	Gohain Gaon	945	NA	1317.09	Lt.Muhibuddin Ahmed	0	Open Land	GEN
1412	Left	Gohain Gaon				Hemakanta Bora		Comm	OBC
1413	Left	Gohain Gaon				Hemakanta Bora		Comm	GEN
1414	Left	Gohain Gaon				Lt.Muhibuddin Ahmed		Open Land	GEN
1415	Left	Gohain Gaon				Hemkanta Bora		Comm	OBC
1416	Right	Gohain Gaon	7	Da-al	157.04	Lt. Durna Kanta Saikia	0	Comm	OBC
1417	Right	Gohain Gaon	8	Da-sa	281.30	Baharul Hussain	2	Comm + BW	GEN
1418	Right	Gohain Gaon	10	Da-al	391.33	Nazrul Islam	2	Comm	OBC
1419	Right	GOHAIN GAON	10	Da-ai		Nazrul Islam	L	Comm	OBC
1420	Left	Gohain Gaon	947	NA	545.47	Lt.Muhibuddin Ahmed	0	Open Land	GEN
1421	Right	GOHAIN GAON	11	Da-sa	131.16	Tosheswar Bora	0	Comm + BW	OBC
1422	Right	GOHAIN GAON	11	Da-Sa	131.10	Mrinal Bora	U	Comm	SC
1423	Right	GOHAIN GAON				Tosheswar Bora		Comm	OBC
1424	Right	GOHAIN GAON	12	Da-sa	110.58	Tosheswar Bora	0	Comm	OBC
1425	Right	Gohain Gaon				Tosheswar Bora		Comm	OBC
1426	Right	GOHAIN GAON	15	Bari	267.66	Rekibur Rahman	0	Comm + BW	GEN





Sl. No.	Side	Name of village	Daag No.	Land use type	Affected Area (Sqm)	Name of Owner	Subordinate TH	Use	Social Category
1427	Right	GOHAIN GAON	16	Bha-ba	89.38	Pulin Saikia	5	Comm	OBC
1428	Left	GOHAIN GAON				Biren Bora		Comm	GEN
1429	Left	GOHAIN GAON]			Biren Bora		Resi	GEN
1430	Left	GOHAIN GAON	949	Be-Thai	270.22	Biren Bora		Comm	OBC
1431	Left	GOHAIN GAON	949	Be-Thai	270.22	Biren Bora	0	Comm	OBC
1432	Right	GOHAIN GAON]			Deva Boraibrajo Bora		Resi Cum Comm	OBC
1433	Left	GOHAIN GAON]			Biren Bora		Comm	GEN
1434	Left	Gohain Gaon				Lt. Prabhat Sharma Tamuli		Comm + BW	GEN
1435	Left	Gohain Gaon	950	Dugingg	173.20	Miras Hussain	1	Comm	OBC
1436	Left	Gohain Gaon	950	Business	1/3.20	Miraj Hussain	1	Resi	OBC
1437	Left	Gohain Gaon				Rosheswer Bharali		Comm	OBC
1438	Right	GOHAIN GAON	17	Da-al	120.04	Deva Bora	2	Comm	OBC
1439	Right	Gohain goan				Government		Comm	GEN
1440	Right	Gohain goan				Government		Comm	OBC
1441	Right	Gohain goan				Government		Comm	OBC
1442	Right	Gohain Gaon	133	Fong	97.67	Gourishankar Nawaka	9	Comm	GEN
1443	Right	Gohain goan				Government		Comm	OBC
1444	Right	Gohain goan				Government		Comm	OBC
1445	Right	GOHAIN GAON				Govt.		Resi Cum Comm	OBC
1446	Left	Gohain Gaon	956	Business	24.89	Vipul Saikia	6	Comm	OBC
1447	Left	Gohain goan				Govt		Comm	SC
1448	Left	Gohain goan				Govt.		Comm	GEN
1449	Left	GOHAINGAON				Govt.		Comm	SC
1450	Left	GOHAINGAON				Govt.		Comm	OBC
1451	Left	Gohai Gaon.				Govt.		Comm	OBC
1452	Left	Gohain Gaon				Lt. Mridupaban Bora		Comm	OBC
1453	Left	Gohain Gaon	959	Business	75.26	Lt. Mridupaban Bora	0	Comm	OBC
1454	Left	Gohain Gaon]			Probin Bora		Comm	GEN
1455	Left	Gohain Gaon]			Pobin Bora		Comm	GEN
1456	Left	Gohain Gaon]			Pabin Bora		Comm	GEN
1457	Left	Gohain Gaon				Pobin Bora		Comm	OBC
1458	Left	Gohain Gaon]			Pobin Bora		Comm	OBC
1459	Left	Gohain Gaon				Pobin Bora		Comm	GEN



Sl. No.	Side	Name of village	Daag No.	Land use type	Affected Area (Sqm)	Name of Owner	Subordinate TH	Use	Social Category
1460	Left	Gohain Gaon				Dandiram Bora		Comm	SC
1461	Left	Gohain Gaon				Dandiram Bora		Comm	OBC
1462	Right	Gohain Gaon	140	Bari	1437.79	Bhari Devi	1	Open Land + BW	GEN
1463	Right	Gohain Gaon	965	Da-al	196.43	Purna Hazarika	3	Open Land	OBC
1464	Left	GOHAINGAON	966	Ba-sa	124.26	Govt	8	Comm	OBC
1465	Left	Gohain Gaon	900	Da-Sa	124.20	Khireshwar Borah	ō	Comm + BW	OBC
1466	Right	GOHAINGAON				Govt		Comm	ST
1467	Right	GOHAN GAON	143	Da-al	844.25	Govt	0	Comm	OBC
1468	Right	Gohain Gaon	143	Da-ai	044.23	Shibaprasad Barua		Comm + BW	GEN
1469	Right	Gohain Gaon				Nagen Borva		Comm	OBC
1470	Left	Gohain Gaon	1250	NA	38.76	Dristi Gogoi Bora	NA	Open Land	OBC
1471	Left	Gohain Gaon	1230	IVA	30.70	Durga Bora	INA	Comm	OBC
1472	Left	Gohain Gaon	976	NA	46.12	Anukul Bora	NA	Comm	OBC
1473	Right	Gohain Gaon	192	Ta-ba	235.97	Debajit Barua	0	Comm	OBC
1474	Right	Gohain Gaon	192	I a-Da	233.97	Negan Borua	U	Open Land + BW	OBC
1475	Right	Gohain Gaon	194	Fong	267.02	Nagen Borua	0	Comm	OBC
1476	Right	Gohain Gaon	154	rong	207.02	Nagen Borua	U	Comm	OBC
1477	Left	Gohain Gaon	979	NA	158.79	Sadananda Debnath	5	Open Land + BW	GEN
1478	Left	Gohain Gaon	992	Bari	592.38	Lt. Chakra Bora	0	Open Land	OBC
1479	Left	Gohain Gaon	992	Dall	392.30	Lt. Chakdhor Bora	U	Open Land + BW	OBC
1480	Left	Gohain Gaon				Lt. Cakdhor Bora		Open Land + BW	OBC
1481	Left	Gohain Gaon	996	Da-al	273.90	Lt Chakradhar Bora	1	Cowhsed + BW	OBC
1482	Left	Gohain Gaon				Lt. Chakradhar Bora		Open Land + BW	OBC
1483	Right	Gohain Gaon				Prafulla Bora		Open Land + BW	OBC
1484	Right	Gohain Gaon	196	Bari	307.09	Lt Bhozanath Hazarika	3	Open Land + BW	OBC
1485	Right	Gohain Gaon				Nilima Das		Open Land + BW	OBC
1486	Left	Gohain Gaon	1014	Ta-ba	317.11	Kanak Chandra Bora	0	Open Land + BW	OBC
1487	Right	Gohain Gaon	202	Da-al	328.10	Suren Baruah	0	Comm + BW	GEN
1488	Right	Gohain Gaon	202	Da-al	348.10	Uddip Khanikar	U	Water Tank + BW	OBC
1489	Right	Gohain Gaon	204	Ba-al	330.03	Satyaprasad Bora	2	Comm + BW	OBC
1490	Left	Gohain gaon	90	Fong	602.80	Lt. Chakradhar Bora	0	Open Land + BW	OBC
1491	Left	Gohain Gaon	1066	Da-al	726.09	Anindya Hiloidari	0	Comm + BW	OBC
1492	Left	Gohain Gaon	1000	Da-ai	/ 20.09	Anindya Hiloidari	U	Comm	OBC



Sl. No.	Side	Name of village	Daag No.	Land use type	Affected Area (Sqm)	Name of Owner	Subordinate TH	Use	Social Category
1493	Left	Gohain Gaon				Anindya Hiloi Dari		Comm	OBC
1494	Left	Gohain Gaon	1067	Fong	330.17	Lt. Deben Chandra Dutta	0	Open Land + BW	OBC
1495	Left	Gohain Gaon	1068	Fong	355.06	Durgadhar Dutta	0	Open Land + BW	OBC
1496	Left	Gohain Gaon				Amamdra Dutta		Open Land	OBC
1497	Left	Gohain Gaon				Nogen Dutta		Comm	OBC
1498	Left	Gohain Gaon				Nagen Dutta		Comm	OBC
1499	Left	Gohain Gaon	1071	Eona	589.12	Nogen Dutta	1	Comm + BW	OBC
1500	Left	Gohain Gaon	10/1	Fong	589.12	Ananda Ch. Dutta	1	Open Land + BW	OBC
1501	Left	Gohain Gaon				Nagen Dutta		Comm	OBC
1502	Left	Gohain Gaon				Nagen Dutta		Comm	OBC
1503	Left	Gohain Gaon				Dibajyoti Dutta		Comm + BW	OBC
1504	Left	Gohain Gaon				Juri Saikia		Comm	OBC
1505	Left	Gohain Gaon	1158	Da-al	605.14	Jugeshwar Saikia	0	Comm	OBC
1506	Left	Gohain Gaon				Jugeshwar Saikia		Comm	OBC
1507	Left	Gohain Gaon				Budhin Bora		Comm	OBC
1508	Left	Gohain Gaon	1165	Bari	53.47	Lt. Prafulla Dutta	1	Comm	OBC
1509	Left	Gohain Gaon				Bipul Bora		Comm	OBC
1510	Right	Gohain Gaon	314	Fong	158.24	Indreshwar Bora	4	Open Land + BW	OBC
1511	Right	Gohain Gaon	13	Da-Sa	90.15	Tutu Bora, S/O Lt. Puwal Ch. Bora,	4	Open Land	GEN
1512	Right	Gohain Gaon	NO. DAG NO.	NA	67.19	-	NA	Open Land	-
1513	Right	Gohain Gaon	134	Fong	230.03	Sri Binod Agarwala, S/O Lt. Gaurisankar Agarwala,	9	Open Land	OBC
1514	Right	Gohain Gaon	144	Bari	296.08	Kamarbandha H.S. School	0	Open Land	-
1515	Right	Gohain Gaon	195	Bari	191.10	Kamarbandha H.S. School	0	Open Land	
1516	Right	Gohain Gaon	205	Ba-Al	305.89	Smt. Dipali Bora, W/O Lt. Kekhoram Bora	2	Open Land	GEN
1517	Right	Gohain Gaon	210	Ba-Al	139.84	Smt. Dipali Bora, W/O Lt. Kekhoram Bora	2	Open Land	GEN
1518	Right	Gohain Gaon	211	Da-Sa	81.45	Sri Tilak Chandra Hazarika, S/O Lt. Singh Hazarika.	4	Open Land	GEN



Sl. No.	Side	Name of village	Daag No.	Land use type	Affected Area (Sqm)	Name of Owner	Subordinate TH	Use	Social Category
1519	Right	Gohain Gaon	291	Da-Al	18.59	Sri Tilak Chandra Hazarika, S/O Lt. Singh Hazarika.	4	Open Land	GEN
1520	Right	Gohain Gaon	292	Da-Al	18.35	Smt. Kiranmoni Dutta, W/O Sri Gunakanta Dutta,	2	Open Land	GEN
1521	Left	Gohain Gaon	957	Be-Thai	136.22	-	NA	Open Land	-
1522	Left	Gohain Gaon	1248	NA	59.34	Mr.Niraz Naoka S/O Prakash	0	Open Land	OBC
1523	Left	Gohain Gaon	991	Та-Ва	81.70	Sri Chatradhar Chutia S/O Madhu Chutia	0	Open Land	SC
1524	Left	Gohain Gaon	1010	Da-Al	159.12	Sri Nabin Hazarika S/0 Khageswar Hazarika	4	Open Land	GEN
1525	Left	Gohain Gaon	1020	DA-AL	1936.70	Sri Khagendra Nath Hazarika S/Moheswar Hazarika	1	Open Land	GEN
1526	Left	Gohain Gaon	1069	NA	52.15	-	NA	Open Land	-
1527	Right	Maut Gaon	7	Fong	39.63	Dhaniram Bora	3	Resi + BW	OBC
1528	Right	Maut Gaon	10	Fong	372.42	Dhoniram Bora	0	Open Land + BW	OBC
1529	Right	Maut Gaon	17	Da-sa	311.19	Hem Bora	1	Open Land + BW	OBC
1530	Right	Maut Gaon				Chatradhar Borah		Pond + BW	OBC
1531	Right	Maut Gaon	19	Da-sa	311.00	Khagen Bora	1	Open Land + BW	OBC
1532	Right	Maut Gaon				Joych Bora		Open Land + BW	OBC
1533	Right	Maut Gaon	22	Ta-ba	104.20	Prokash Bora	3	Open Land + BW	OBC
1534	Right	Maut Gaon	27	Ba-al	382.42	Rubul Bora	0	Comm	OBC
1535	Right	Maut Gaon	29	Da-al	54.31	Lt. Dhan Mohammad	15	Resi Cum Comm + BW	GEN
1536	Right	Maut Gaon	2	Da-Ja	405.13	Sri Nityananda Hiloidari Bora	3	Open Land	GEN
1537	Right	Maut Gaon	4	Da-Al	174.47	Sri Ghanashyam Bora	0	Open Land	GEN
1538	Right	Maut Gaon	6	Sesuk	361.31	Sri Dhon Mohmmad	0	Open Land	GEN
1539	Right	Maut Gaon	8	Fong	361.31	Sri Nabin Bora	1	Open Land	GEN
1540	Right	Maut Gaon	12	Bari	126.96	Sri Nabin Bora	0	Open Land	GEN
1541	Right	Maut Gaon	25	Da-Al	242.13	Sri Ghanashyam Bora	3	Open Land	GEN
1542	Right	Maut Gaon	26	Da-Al	159.98	Sri Nandeshwar Gogoi	0	Open Land	OBC
1543	Right	Maut Gaon	28	Da-Al	33.21	Sri Boluram Gogoi	2	Open Land	OBC
1544	Left	Chutia Gaon	1445	Special Fong	305.01	Banudhar Gogoi	0	Open Land + BW	OBC
1545	Left	Chutia Gaon	1440	Special Folig	303.01	Late Uma Bora	U	Open Land + BW	OBC





Sl. No.	Side	Name of village	Daag No.	Land use type	Affected Area (Sqm)	Name of Owner	Subordinate TH	Use	Social Category
1546	Left	Chutia Gaon				Nemaprabha Gogoi		Open Land + BW	OBC
1547	Left	Chutia Gaon				Pulin Bharali		Comm	OBC
1548	Left	Chutia Gaon				Pulin Bharali		Comm	OBC
1549	Left	Chutia Gaon				Lt.Mitharam Bora		Open Land + BW	OBC
1550	Left	Chutia Gaon	1482	Ta-ba	12.12	Lt. Someshwar Bora	0	Comm + BW	OBC
1551	Left	Chutia Gaon	1481	Fong	10.86	Lt.Ghanakanta Bora	0	Open Land + Pond + BW	OBC
1552	Left	Chutia Gaon	1487	Da-sa	107.5	Lt.Bhadeshwar Bora	2	Open Land + BW	OBC
155	Left	Chutia Gaon	1496	Da-al	58.42	Chatradhar Borah		Comm + Pond + BW	OBC
1554	Left	Chutia Gaon				Lt Konak Bora		Comm	OBC
1555	Left	Chutia Gaon				Lt Maniram Rupeswar Bharali		Comm + BW	OBC
1556	Left	Chutia Gaon	1555	Ba-al	708.90	Lt. Mamiram Bharali And Rupeshwar Bharali	1	Comm	GEN
1557	Left	Chutia Gaon	1502	D1	6.05	Dipak Dutta	F	Open Land + BW	GEN
1558	Left	Chutia Gaon	1582	Ba-al	6.95	Lt.Golap Kakoti	5	Open Land + BW	OBC
1559	Left	Chutia Gaon	158	Da-al	91.20	Lt Mohan Chandra Bora	0	Open Land + BW	GEN
1560	Left	Chutia Gaon				Arun Neog		Open Land + BW	OBC
1561	Left	Chutia Gaon				Lt.Deben Saikia		Comm	GEN
1562	Left	Chutia Gaon	1585	Fong	221.2	Lt Deben Saikai	0	Comm	OBC
156	Left	Chutia Gaon	1303	rung	221.2	Lt Deben Saikia	U	Comm + BW	GEN
156	Left	Chutia Gaon				Lt Monen Chandra Bora		Cattle Shed + BW	GEN
1565	Left	Chutia Gaon				Lt.Deben Saikia		Open Land + BW	GEN
1566	Left	Chutia Gaon	1596	Fong	28.81	Manik Saikia	0	Open Land + BW	GEN
1567	Left	Chutia Gaon				Lt Jadav Bordoloi	U	Comm	GEN
1568	Left	Chutia Gaon	179	Da-Sa	161.78	Smt. Mridusmita Chutia	0	Open Land	OBC
1569	Left	Chutia Gaon	186	Da-Sa	111.76	Sri Humeshwar Chutia	0	Open Land	OBC
1570	Left	Chutia Gaon	190	Da-Al	212.18	Sri Pitou Chutia		Open Land	OBC
1571	Left	Chutia Gaon	19	Da-Al	52.7	Sri Nabin Ch. Chutia	0	Open Land	OBC
1572	Left	Chutia Gaon	151	NA	150.	Na	NA	Open Land	-
157	Left	Chutia Gaon	1505	Fong	99.99	Sri Ananta Sharma	0	Open Land	GEN
157	Left	Chutia Gaon	1516	Da-Al	99.99	Sri Indrakanta Sharma		Open Land	GEN





Sl. No.	Side	Name of village	Daag No.	Land use type	Affected Area (Sqm)	Name of Owner	Subordinate TH	Use	Social Category
1575	Left	Chutia Gaon	No Daag No.	NA	17.60	-	NA	Open Land	-
1576	Left	Chutia Gaon	No Daag No.	NA	60.69	-	NA	Open Land	-
1577	Left	Chutia Gaon	1518	Fong	60.59	Smt. Susandi Devi Sharma	5	Open Land	GEN
1578	Left	Chutia Gaon	1517	Fong	50.69	Sri Hanuman Bok	0	Open Land	OBC
1579	Left	Chutia Gaon	156	Sa-Tali	98.18	Sri Kanak Bharali	2	Open Land	GEN
1580	Left	Chutia Gaon	155	Sa-Tali	9.52	Sri Kanak Bharali	2	Open Land	GEN
1581	Left	Chutia Gaon	No Daag No.	NA	2.05	-	NA	Open Land	-
1582	Left	Chutia Gaon	1570	NA	6.76	Na	NA	Open Land	-
158	Left	Chutia Gaon	1580	Ba-Al	18.29	Sri Nagendra Kakoti	6	Open Land	OBC
158	Left	Chutia Gaon	1581	Bari	58.59	Sri Nagendra Kakoti	6	Open Land	OBC
1585	Left	Chutia Gaon	159	Та-Ва	21.68	Sri Gethuram Kuch	0	Open Land	OBC
1586	Right	Bokolai				Pitambar Saikia		Resi + Pond + BW	OBC
1587	Right	Bokolai				Lt Suren Bordoloi		Open Land + BW	GEN
1588	Right	Bokolai	1	Bari	120.10	Rajib Bordoloi	0	Open Land + BW	GEN
1589	Right	Bokolai				Biman Saikia		Open Land + BW	GEN
1590	Right	Bokolai				Biman Saikia		Comm	GEN
1591	Right	Bokolai		Bari	22.90	Dilip Sarma	1	Comm + Pond + BW	GEN
1592	Right	Bokolai				Dilip Sarma		Comm	GEN
159	Right	Bokolai		Bari	11.96	Dilip Sarma		Comm	GEN
159	Right	Bokolai		вап	11.90	Mrinalsharma	0	Resi Cum Comm + BW	GEN
1595	Right	BOKOLAI	7	n l	1.0	Rebakanta Baruah	1	Comm	GEN
1596	Right	BOKOLAI	7	Ba-al	1.0	Rebakanta Baruah	1	Comm	OBC
1597	Right	BOKOLAI	9	Bari	295.21	Rebkantra Baruah	1	Open Land + BW	OBC
1598	Right	BOKOLAI	F0	D	05.22	Rebakanta Boruah	1	Comm + BW	OBC
1599	Right	BOKOLAI	50	Ba-sa	95.22	Reba Kanta Boruah	1	Open Land + BW	OBC
1600	Right	BOKOLAI	-	D	22.62	Dharmeswar Saikia	1	Open Land + BW	OBC
1601	Right	BOKOLAI	- 5	Da-sa	22.62	Pobeyra Bordoloi	1	Open Land + BW	GEN
1602	Right	Bokolai	101	Da-al	19.75	Lokeswar Bora	5	Comm	OBC





Sl. No.	Side	Name of village	Daag No.	Land use type	Affected Area (Sqm)	Name of Owner	Subordinate TH	Use	Social Category
160	Right	Bokolai	454	Da-ja	10.20	Jaan Ali		Open Land + BW	GEN
160	Right	Bokolai	151			Mernam Khatun		Comm	GEN
1605	Right	Bokolai	152	Da-al	87.96	Lt.Chukur Mohammad	5	Comm + BW	GEN
1606	Right	Bokolai	155	Bari	127.59	Wahind Ali		Open Land + BW	GEN
1607	Right	Bokolai	108	Da-Al	01.79	Probin Saikia	5	Comm	OBC
1608	Right	Bokolai	6	Ba-Al	125.26	Sri Lakhya Sharma	1	Open Land	GEN
1609	Right	Bokolai	7	Da-Al	22.21	Ghana Kaut	2	Open Land	OBC
1610	Right	Bokolai	56	Da-Sa	19.9	President Kopohuwating Majid Commiti	0	Open Land	-
1611	Right	Bokolai	No Daag No.	NA	15.61	-	NA	Open Land	-
1612	Right	Bokolai	57	Ba-Al	515.71	Sri Tilak Kuch	5	Open Land	OBC
161	Right	Bokolai	102	Fong	86.89	Sri Rinku Dutta	0	Open Land	OBC
161	Right	Bokolai	10	Ba-Al	8.12	Mohmmad Khijir	2	Open Land	GEN
1615	Right	Bokolai	10	Da-Al	275.72	Mohmmad Khijir	2	Open Land	GEN
1616	Right	Bokolai	105	Da-Al	.65	Smt. Maikon Kalita	1	Open Land	GEN
1617	Right	Bokolai	107	Da-Al	27.70	Sri Ramesh Bhuyan	2	Open Land	GEN
1618	Right	Bokolai	109	Da-Al	18.22	Sri Surendra Nath Tamuli	2	Open Land	GEN
1619	Right	Bokolai	110	Da-Al	1.10	Smt. Nagini Kuch	2	Open Land	OBC
1620	Right	Bokolai	111	Da-Al	227.29	Sri Jaguram Kuch	1	Open Land	OBC
1621	Right	Bokolai	115	Da-Al	718.12	Sri Rinku Dutta	0	Open Land	OBC
1622	Right	Bokolai	15	Ba-Al	51.2	Sri Ushot Ali	9	Open Land	GEN
162	Right	Bokolai	15	Da-Sa	25.87	Sri Rameshwar	7	Open Land	GEN
162	Right	Bokolai				Ratneswar Saikia		Open Land + BW	OBC
1625	Right	Bokolai	156	Bha-Ba	210.602	Lt. Chirajuddin Ahmed Hazarika	1	Open Land + BW	GEN
1626	Left	KANU GAON	122	Bari	158.62	Tulshi Bordoloi	1	Open Land + BW	GEN
1627	Left	KANU GAON	121	Ba-al	20.75	Putul Bordoloi	8	Open Land + BW	GEN
1628	Left	KANU GAON				Renu,Funu And Minu Dutta		Comm	GEN
1629	Left	KANU GAON	127		2.12	Lt Khetekeshwar Dutta		Comm	GEN
160	Left	KANU GAON		Ba-sa		Renu Das	0	Comm	GEN
161	Left	KANU GAON				Lt Loknath Dutta		Open Land + BW	GEN
162	Left	KANU GAON				Lt Loknath Dutta		Open Land + BW	GEN





Sl. No.	Side	Name of village	Daag No.	Land use type	Affected Area (Sqm)	Name of Owner	Subordinate TH	Use	Social Category
16	Left	KANU GAON	121	Bari	88.5	Lt. Umananda Dutta	6	Open Land + BW	GEN
16	Left	KANU GAON	10	Da-sa	2.68	Babula Bhuyan	2	Parking Shed	GEN
165	Left	KANU GAON	12			Lt Kumud Chandra Bhuyan	2	Open Land + BW	GEN
166	Left	Kanu Gaon	1250	Da-sa	80.99	Lt.Bapuram Kalita		Open Land + Shed + BW	GEN
167	Left	Kanu Gaon				Lt.Bapuram Kalita		Open Land + BW	GEN
168	Left	Kanu Gaon	125	Bari	191.59	Pramodhar Dutta	1	Open Land + BW	OBC
169	Left	Kanu Gaon	125	Bari	.57	Joynath Gogai		Comm + BW	OBC
160	Left	Kanu Gaon	1255	Bari	220.7	Joynath Gogai	0	Comm	OBC
161	Left	Kanu Gaon	1233			Joynath Gogai		Comm	OBC
162	Left	Kanu Gaon		Da-sa	81.89	Rikheshar Bora	2	Open Land + BW	OBC
16	Left	Kanu Gaon	1260			Jayaram Saikia		Open Land + BW	OBC
16	Left	Kanu Gaon	1260			Jayaram Saikia		Comm	OBC
165	Left	Kanu Gaon				Ratneswar Saikia		Open Land + BW	GEN
166	Left	Kanu Gaon	1261	Da-al	282.1	Amal Neog	0	Comm	GEN
167	Left	Kanu Gaon				Lt. Jadov Neog		Open Land + BW	OBC
168	Left	Kanu Gaon	1262	Ta-ba	72.6	Depan Neogg	0	Open Land	OBC
169	Left	Kanu Gaon				Lt.Jadav Neog		Comm	OBC
1650	Left	Kanu Gaon	126	Da-sa	10.02	Lt.Gaiti Bora	0	Open Land + BW	OBC
1651	Left	Kanu Gaon				Lt. Rvpram Bora		Comm	OBC
1652	Left	Kanu Gaon		Da-sa	121.06	Rubul Saikia	1	Comm	OBC
165	Left	Kanu Gaon				Honai Saikia		Open Land + BW	OBC
165	Left	Kanu Gaon	1269			Lt.Manik Saikia		Open Land + BW	OBC
1655	Left	Kanu Gaon	1209			Kusum Saikia Dutta		Open Land + BW	OBC
1656	Left	Kanu Gaon				Kusum Saikia Dutta		Comm	OBC
1657	Left	Kanu Gaon				Lt.Manik Saikia		Open Land + BW	OBC
1658	Left	Kanu Gaon				Bpin Kalita	0	Comm + BW	GEN
1659	Left	Kanu Gaon	1271	Bari	295.87	Sajid Ali		Open Land + BW	GEN
1660	Left	Kanu Gaon				Rekib Hussain		Open Land + BW	OBC
1661	Left	Kanu Gaon				Lateanowar Hussain (Usuf Ali)		Comm + BW	GEN
1662	Left	Kanu Gaon				Lal Hussain		Open Land + BW	GEN
166	Left	Kanu Gaon	No Daag No.	NA	0.86	-	NA	Open Land	-





Sl. No.	Side	Name of village	Daag No.	Land use type	Affected Area (Sqm)	Name of Owner	Subordinate TH	Use	Social Category
166	Left	Kanu Gaon	122	Da-Sa	602.01	Sri Naren Keut	6	Open Land	OBC
1665	Left	Kanu Gaon	128	Da-Al	17.70	Sri Hemokanta Sharma	5	Open Land	OBC
1666	Left	Kanu Gaon	129	Da-Sa	17.76	Sri Bherua Kuch		Open Land	OBC
1667	Left	Kanu Gaon	1200	Та-Ва	185.87	Smt. Popi Bordoli Dutta	1	Open Land	OBC
1668	Left	Kanu Gaon	No Daag No.	NA	7.86	-	NA	Open Land	-
1669	Left	Kanu Gaon	No Daag No.	NA	0.96	-	NA	Open Land	-
1670	Left	Kanu Gaon	1265	Bari	151.71	Sri Keshab Bora	2	Open Land	OBC
1671	Right	Kapuwahating	8	Bha-ba	9.25	Muhemur Rehman		Open Land + BW	GEN
1672	Right	Kapuwahating	6	Bari	18.1	M. Habibur Rahman, S/O Lt. Pojir.	0	Open Land	GEN
167	Right	Kapuwahating	8	Bari	2.2	M. Afasar Hazarika	2	Open Land	GEN
167	Right	Kapuwahating	8	Fong	79.8	Lt. Gijachuddin Hazarika	1	Open Land + BW	GEN
1675	Left	Chokiting	25	Sa-tali	100.87	Pankaj Handique	NA	Open Land + BW	OBC
1676	Left	Chokiting	12	Sa-tali	87.718	Muleswar Kalita	NA	Comm	OBC
1677	Left	Chokiting	11	Sa-tali	985.28	Moheshwar Kalita	NA	Resi Cum Comm + BW	GEN
1678	Left	Chokiting				Moaeshwar Kalita		Open Land	GEN
1679	Left	Chokiting		Sa-tali	251.12	Sangita Praja	NA	Open Land + BW	ST 1
1680	Left	Chokiting				Robin Proja		Open Land + BW	OBC
1681	Left	Chokiting				Chana Praja		Open Land + BW	ST 1
1682	Left	Chokiting	17			Aananta Bora		Resi	OBC
168	Left	Chokiting	17	Sa-tall		Chandrakant Bora		Resi + BW	OBC
168	Left	Chokiting				Hiralal Medhi		Open Land + BW	GEN
1685	Left	Chokiting				Bhadrakanta Bordoloi		Comm + BW	OBC
1686	Left	Chokiting				Bijoy Saikia		Open Land + BW	GEN
1687	Left	Chokiting	92	Sa-Tali	12.0	Assam Connected T. State Ltd.	0	Agriculture Land	-
1688	Left	Chokiting	2	Sa-Tali	162.2	Assam Connected T. State Ltd.	0	Agriculture Land	-
1689	Left	Chokiting	2	Sa-Tali	5.79	Assam Connected T. State Ltd.	0	Agriculture Land	-
1690	Left	Chokiting	26	Sa-Tali	5.79	Assam Connected T. State Ltd.	0	Agriculture Land	-
1691	Left	Chokiting	2	Sa-Tali	.5	Assam Connected T. State Ltd.	0	Agriculture Land	-
1692	Left	Chokiting	117	Sa-Tali	68.59	Assam Connected T. State Ltd.	0	Agriculture Land	-





Sl. No.	Side	Name of village	Daag No.	Land use type	Affected Area (Sqm)	Name of Owner	Subordinate TH	Use	Social Category
169	Left	Chokiting	29	Sa-Tali	111.9	Assam Connected T. State Ltd.	0	Agriculture Land	-
169	Left	Chokiting	20	Sa-Tali	12.16	Assam Connected T. State Ltd.	0	Agriculture Land	-
1695	Left	Chokiting	22	Sa-Tali	.9	Assam Connected T. State Ltd.	0	Agriculture Land	-
1696	Left	Chokiting	No Daag No.	NA	1.67	-	NA	Open Land	-
1697	Left	Chokiting	225	Sa-Tali	11.15	Assam Connected T. State Ltd.	0	Agriculture Land	-
1698	Left	Chokiting	158	Sa-Tali	27.88	Assam Connected T. State Ltd.	0	Agriculture Land	-
1699	Left	Chokiting	12	Sa-Tali	67.	Assam Connected T. State Ltd.	0	Agriculture Land	-
1700	Left	Chokiting	1	Sa-Tali	95.0	Assam Connected T. State Ltd.	0	Agriculture Land	-
1701	Left	Chokiting	1	Sa-Tali	129.98	Assam Connected T. State Ltd.	0	Agriculture Land	-
1702	Left	Chokiting	15	Sa-Tali	100.6	Assam Connected T. State Ltd.	0	Agriculture Land	-
170	Left	Chokiting	16	Sa-Tali	125.2	Assam Connected T. State Ltd.	0	Agriculture Land	-

